Edler, Alex R - DNR
"Jason Powell"
Edler, Alex R - DNR
Notice to Proceed - Korth Property - FPW revisions - Appleton, WI (03-45-002078)
Tuesday, January 10, 2017 10:23:00 AM
2017-01-10 Site Workplan.pdf

Hello Jason,

This email acts as my acknowledgement of receipt/notice to proceed with the Jaunuary 10, 2017 new scope of work updated with vapor sampling for the Korth Property site. All actions must comply with the ch. NR 700 rule series, Wis. Adm. Code, and all other applicable state statutes and administrative rules. This email does not represent a DNR approval.

To note:

• Please add vapor sampling locations with the next updated map.

Sincerely,

Alex Edler Phone: (920) 662-5149 alex.edler@wisconsin.gov

From: Jason Powell [mailto:jasonp@metcohq.com] Sent: Tuesday, January 10, 2017 9:24 AM To: Edler, Alex R - DNR Subject: Korth Property - FPW revisions - Appleton, WI (03-45-002078)

Alex, I made the changes to include the vapor sampling. Several of the pages changed so I have attached them all. If you need a hard copy of the changes let me know. Thanks,

Jason Powell

METCO - Staff Scientist jasonp@metcohq.com / 608.781.8879 709 Gillette Street - Suite 3, La Crosse WI 54603 www.metcohq.com



REGENTED JAN 09 2017 -> updasted up Vaper Info WIDNR-GREENBAY Vaper Info 01/10/17ANCE

Site Investigation Field Procedures Workplan

Korth Property **1629 W Washington Street Appleton**, Wisconsin

January 4, 2017 by METCO WDNR File Reference #: 03-45-002078 PECFA Claim #: 54914-3412-29



Excellence through experience™

This document was prepared by:

Tim J. Powell

Jason T. Powell Staff Scientist

uld ke

Ronald J. Anderson, P.G. Senior Hydrogeologist/Project Manager



Excellence through experience™

709 Gillette St., Ste 3 + La Crosse, WI 54603 + 1-800-552-2932 + Fax (608) 781-8893 Email: rona@metcohq.com +www.metcohq.com

January 4, 2017

WDNR BRRTS#: 03-45-002078 PECFA Claim #: 54914-3412-29

Robert Korth 820 W Weiland Avenue Appleton, WI 54914

Dear Mr. Korth,

Enclosed is our "Site Investigation Field Procedures Workplan" concerning the Korth Property site in Appleton, Wisconsin. This document outlines the procedures and the methods used to conduct such an investigation.

A copy of this workplan will be sent to the Wisconsin Department of Natural Resources for review.

We appreciate the opportunity to be of service to you on this project. Should you have any questions or require additional information, do not hesitate to contact our La Crosse office.

Sincerely,

The T. Prevell

Jason T. Powell Staff Scientist

C: Alex Edler – WDNR

Table of Contents

OBJECTIVES	1
INTRODUCTION	2
SITE BACKGROUND	3
SITE CONDITIONS	3
SCOPE OF WORK	4
METCO PROCEDURES AND METHODS	6
SCHEDULE FOR INVESTIGATION PROJECT	10
APPENDIX A/SITE MAPS	12
APPENDIX B/INVESTIGATION CHECKLIST	13
APPENDIX C/LUST SAMPLING GUIDELINES	14
APPENDIX D/WDNR DOCUMENTS	15
APPENDIX E/PROJECT DOCUMENTS	16
APPENDIX F/HEALTH AND SAFETY PLAN	17
APPENDIX G/QUALIFICATIONS	18
LIST OF ACRONYMS	19

OBJECTIVES

Requirements of the WDNR

A Site Investigation is required by the Wisconsin Department of Natural Resources (WDNR) by authority of Section 292.11 of the Wisconsin Statutes. According to the WDNR, any soil that tests over 10 ppm Gasoline Range Organics (GRO) or Diesel Range Organics (DRO) requires an investigation. Any soil that tests over the Chapter NR720 Groundwater RCLs, Direct Contact RCLs, or Soil Saturation Values an investigation and possible remediation. Any groundwater that tests over the Preventive Action Limits (PAL) or Enforcement Standards (ES) for compounds listed in Chapter NR140 of the Wisconsin Statutes requires an investigation and possible remediation. For a further explanation of WDNR rules and regulations, see Appendix D.

Requirements of the PECFA Program

According to rules adopted in May 2006, the maximum allowable cost for an initial Site Investigation shall be no more than \$20,000 unless pre-approved by PECFA. All consultant and commodity service costs must not exceed the PECFA Usual and Customary Charges.

Purpose of Document

This document briefly outlines all methods and procedures used by METCO personnel concerning "Site Investigations". These guidelines are strictly followed unless changed by managing personnel, site conditions, or project situations. All changes will be clearly noted.

All work conducted by METCO is undertaken in accordance with approved methods and regulations of the WDNR Bureau for Remediation and Redevelopment.

This document is site specific and will always be on-site during the project.

INTRODUCTION

Site Name

Korth Property

Site Address

1629 W Washington Street Appleton, Wisconsin

Legal Description

SW ¼, SW ¼, Section 27, Township 21 North, Range 17 East, Outagamie County

WTM Coordinates

645150, 422257

Please note that the WDNR RR sites map shows the site location to be on the adjacent property to the west. The above coordinates are the correct location.

Contact or Client

Robert Korth 820 W Weiland Avenue Appleton, WI 54914 (920) 470-1092

WDNR Project Manager

Alex Edler WDNR Northeast Region 2984 Shawano Avenue Green Bay, WI 54313 (920) 662-5149

Consultant

METCO Ronald J. Anderson, P.G. Jason T. Powell 709 Gillette Street, Suite 3 La Crosse, WI 54603 (608) 781-8879

SITE BACKGROUND

Facility

Schmidt Oil operated a bulk petroleum storage facility on the subject property from approximately the 1950s until the 1970s. A 1970 Sanborn Fire Insurance Map shows seven gasoline storage tanks and a pump house on the property. Korth Upholstery purchased the property in 1981 and built the exiting building. During construction of the building, a large fuel oil UST (est. 20,000-gallons) was removed from the subject property.

On April 20, 1995, Environmental Assessments, Inc. completed one soil boring in the area of a removed full UST. One soil sample was collected from the soil boring for GRO, DRO, PVOC, 1,2-DCA, and PAH analysis. The analytical results showed 196 ppm GRO, 123 ppm DRO, and several low level detects for PVOC and PAH compounds. The petroleum contamination was subsequently reported to the WDNR, who then required that a site investigation be conducted.

Numerous other LUST, ERP, and Spill sites exist within the City of Appleton. The closest of these, Aratex Services, Inc. (BRRTS# 03-45-001068), is located approximately 225 feet to the northeast of the subject property. In the 1980s, a petroleum storage tank was removed from the adjacent property to the west. The environmental status of this property is not known.

Potential Risks and Impacts

The subject property and surrounding properties are all served by the City of Appleton municipal water supply, which draws it's potable water from Lake Winnebago. METCO is not aware of any private water supply wells in the area, however neighboring properties will be inspected for private water supply wells during the site investigation.

METCO is not currently aware of any other impacts, receptors, risks, or local problems associated with the subject property.

SITE CONDITIONS

Topography

According to the USGS Hydrologic Atlas, Appleton is located in the central portion of the Fox-Wolf River Basin. This area is characterized by relatively flat plains with some generally north-south ridges. The topography and drainage of this area is controlled by the topography of the bedrock surface, and modified by glacial erosion and deposition.

The elevation of the site is approximately 810 feet above Mean Sea Level (MSL). See Appendix A for site location.

Geology

Native unconsolidated materials in this area generally consist of silt/clay. The unconsolidated materials are underlain by limestone/dolomite bedrock at approximately 25-75 feet below ground surface.

Hydrology

The nearest surface water is the Fox River, which exists approximately 1 mile to the southeast of the subject property.

Hydrogeology

Based on nearby LUST sites, groundwater is expected to exist at approximately 5 to 10 feet below ground surface. Local groundwater flow is expected to be toward the east to southeast.

SCOPE OF WORK

Site Investigation

An investigation consists of collecting samples of soil, groundwater, and vapor for analysis by a laboratory for compounds related to petroleum products. The WDNR requires that the investigation determine the degree and extent of contaminants in these mediums, which is commonly referred to as "defining the contaminant plume". Further background information will also be collected to assist in the investigation.

Geoprobe Project

METCO has proposed a 1-2 day Geoprobe Project. We propose 20 to 25 borings to 10-15 feet with soil and groundwater sampling. The Geoprobe will be used to collect soil samples at various depths in order to determine the general extent of contaminants in the subsurface environment.

The goal of the Geoprobe Project is to complete the following:

- 1. Determine general subsurface geotechnical characteristics.
- 2. Determine general extent of the contaminants in the unconsolidated deposits.

- 3. Determine the general extent of contaminants in groundwater, if applicable.
- 4. Determine if contaminants have migrated to competent rock, if applicable.

This data will either completely define the extent of contamination or be used to guide the Drilling Project if required.

Vapor Sampling Project

METCO has proposed to install 3 sub slab vapor sampling ports within the footprint of the on-site building. These sampling ports along with one indoor air sample will then be sampled by collecting an air sample using a suma canister and submitted to a certified laboratory for Method TO-15 (PVOC and Naphthalene) analysis.

Drilling Project (if required)

METCO has proposed 8 to 10 boreholes to be completed on/off site. METCO has also proposed 6 to 8 monitoring wells to be installed on/off site. Based on the results of the Geoprobe project, we will be able to determine how many monitoring wells will need to be installed.

The goal of the Drilling Project is to complete the following:

- 1. Collect a soil sample for field analysis every 2.5 feet of boring.
- 2. Collect at least two soil samples for laboratory analysis in every boring.
- 3. Verify, through sampling, the horizontal and vertical extent of soil contamination, including smear zones.
- 4. Install monitoring wells in an arrangement that fully defines the horizontal and vertical extent of groundwater contamination.
- 5. Develop the monitoring wells.
- 6. Collect at least two rounds of groundwater samples from the monitoring wells.
- 7. If conditions warrant, perform slug tests on at least one monitoring well.

Report Preparation

The final report, prepared by METCO, will include background information, observations, procedures, methods, field data, laboratory analysis, site maps, data analysis, risk assessment, conclusions, and recommendations concerning

all activities conducted for this project. This report will be submitted to the client and the WDNR for review and discussion.

METCO PROCEDURES AND METHODS

Geoprobe

The Geoprobe consists of a truck mounted, hydraulically driven unit that advances 1-inch diameter, 3 or 4-foot long, stainless steel rods into the subsurface. At desired depths, either a soil or water sample can be collected.

A 4-foot or 5-foot long, $\frac{1}{2}$ or 1-inch diameter soil sampler is advanced to the sampling location. At desired depths, a soil sample is collected and brought to the surface for analysis.

All Geoprobe holes are properly abandoned to ground level using bentonite clay and a surface seal.

Vapor

The sub-slab vapor sampling port will be constructed by drilling a ½-inch pilot hole through the concrete slab and several inches into the sub slab material with a hammer drill. A 1½-inch outer hole is then drilled to depths ranging from ¾ -inch to 1-inch, depending on the concrete slab thickness. The hole will then be cleaned of dust and drilling debris using a shop-vac. A stainless steel vapor pin is then installed in the inner hole with a silicon sleeve to obtain an air tight seal with the concrete floor. The remainder of the hole is sealed with hydrated bentonite and a water dam test will be conducted to confirm that the seal is air tight.

Vapor samples will be collected by using a short length of Teflon tubing to connect the sampling port and a 6-liter Suma canister. The air sample is then collected using a Suma canister with a flow regulator that allows sub-slab vapor samples to be collected over a 30 minute period. Prior to collecting the sub-slab vapor samples, a shut in test is conducted to assure that the fittings between the sample probe and sampling container are air tight.

The indoor air sample will be collected using a Suma canister with a flow regulator that allows the air sample to be collected over a 24 hour period for VOC analysis.

Drilling

Drilling is conducted with a truck mounted auger drill rig. To penetrate any

2

unconsolidated materials, work is conducted in accordance with ASTM D-1452 "Soil Investigation and Sampling by Auger Boring". If bedrock is encountered and cannot be penetrated with auger boring, an accepted air-rotary drilling procedure will be used.

Sampling unconsolidated materials is done in accordance with ASTM D-1586 "Penetration Tests and Split-Barrel Sampling of Soils" using a 2-inch outside diameter (O.D.), 2.5 foot split spoon sampler. Using this procedure, a split spoon sampler is driven into the soil by a 140-pound weight falling 30-inches, and a soil sample collected.

All borings are properly abandoned to ground level using bentonite clay.

HNU Screening

Each of the samples, for headspace analysis, are placed in a clean, clear, plastic Ziploc bag. These containers are to be filled ½ full. All containers are the same size and filled to the same volume. The containers are then sealed.

Once collected and sealed, samples are shaken for 30 seconds to break apart soil clods. They are then allowed to establish headspace. The following table is used to determine headspace equilibration time.

Outside temperature Time to establish headspace

- <40 deg. F 40 minutes
- 41-55 deg. F 20 minutes
- 56-69 deg. F 10 minutes
- >70 deg. F 5 minutes

To take readings, the HNU probe is inserted into the plastic bag halfway between the sample and the highest meter response recorded. The samples are screened with a MODEL DL-102 HNU Meter equipped with a 10.6 eV lamp. Metered calibration is done at the beginning of each workday. Other notes taken are as follows:

- 1. Temperature and weather conditions.
- 2. Date of last factory calibration.
- 3. Field calibration gas used and concentration.
- 4. Date and time of last calibration.
- 5. Instrument gain setting.

- 6. Erratic instrument readings.
- 7. Cleaning or repairs performed in the field.
- 8. Sample moisture (saturated, wet, moist, damp, dry).
- 9. Petroleum odors or staining of samples.
- 10. Any instrument quenching.
- 11. Other relevant information.

Monitoring Wells

Groundwater monitoring well installations are completed under the direction of a METCO hydrogeologist and in accordance with Wisconsin Department of Natural Resources Chapter NR141, "Groundwater Monitoring Well Requirements." The monitoring wells are constructed of flush-threaded, two-inch inside diameter schedule 40 or 80 polyvinyl chloride (PVC) piping. Ten-foot well screens with 0.010-inch slots are installed approximately 5 to 6 feet into the watertable. A uniform washed sand is installed around the well screens to serve as a filter pack. Granular bentonite is used above the filter pack to provide a surface seal. Steel, locking protective well casings are cemented in at each well. Any variances from NR141 will be reported to the WDNR.

Each well is developed by alternately surging and purging with a clean polyethylene bailer for 20 to 30 minutes to remove fines from the well screen, after which ten well volumes are removed using a submersible pump.

Groundwater level measurements are obtained using an electronic water level indicator. All measurements are recorded to the nearest 0.01-foot. The probe is thoroughly washed between measurements.

At least two rounds of samples are collected using a bottom loading, disposable, polyethylene bailer and disposable polyethylene cord. Approximately four well volumes are purged from each well before collecting samples.

Depending on site conditions and groundwater sampling results, slug tests may be conducted on two or three of the monitoring wells to determine hydrogeologic parameters (hydraulic conductivity, transmissivity, and flow velocity). During the slug test, groundwater in a monitoring well is displaced using a solid plastic slug, while water levels are recorded using a transducer and data logger. Water levels are recorded until the water level in the well returns to equilibrium. Slug test data is evaluated using the Bouwer and Rice method.

1.1.0

Well Elevation Survey

All wells are surveyed to the nearest 0.01-foot MSL by a qualified surveying company.

Sample Analysis

Environmental samples are collected to minimize both soil disturbance and exposure of the sample to the air.

Field observations such as soil characteristics, petroleum odors, product sheens, and staining associated with the samples are continuously noted throughout sampling.

The amount of sample taken, the size of the container used, and the type of sample preservation used, will depend on the laboratory contracted and for which parameters the soil samples are analyzed. See Appendix C for LUST Sample Guidelines.

All collected samples are stored in a cooler that maintains a temperature of, at most, 4 degrees Celsius. The coolers are accompanied by a complete chain of custody and are delivered to the laboratory within two days of sampling.

The WDNR document, "LUST Analytical and Quality Assurance Guidance, July 1993" is referenced in determining what parameters in which the soil and water samples will be analyzed, and the amount of duplicates/blanks required.

Quality Assurance/Quality Control/Waste Management

All drilling and sampling equipment advanced into the subsurface is cleaned between sampling locations. This consists of washing with a biodegradable Alconox solution and rinsing with potable water. Wash and rinse water are disposed of atop an isolated area of asphalt for evaporation or discharged into a local storm sewer.

Drill cuttings, field screened as being contaminated, are contained in 55-gallon DOT barrels, characterized, and properly disposed of by METCO and/or client.

Development and purge waters are contained in 55 gallon DOT barrels, characterized, and properly disposed of by METCO and/or the client. Disposal options will depend on the amount of water, type of contaminants, and concentration of contaminants. All wastewater contaminants and disposal activities are recorded with complete documentation submitted to the WDNR.

Variances

We are not aware of any variances needed at this time.

SCHEDULE FOR INVESTIGATION PROJECT

The following is a checklist of activities that have been, or will be completed, concerning the Site Investigation, along with an estimated time frame. A typical Site Investigation takes approximately 2 to 6 months. The investigation may take up to 12 months if bedrock or groundwater is contaminated.

- 1) METCO submits a Site Investigation Project proposal to client (done).
- 2) Proposal acceptance by client. METCO notifies the WDNR that a consultant has been contracted (done).
- 3) Client obtains PECFA Packet and Site Eligibility Letter from PECFA (done).
- 4) METCO submits a Site Investigation Field Procedures Workplan to client and WDNR for review and approval (1/4/17).
- 5) METCO conducts Geoprobe Project (2-4 weeks). More than one field mobilization may be needed to complete project depending on complexity of the site and project (1 month to receive lab results).
- 6) METCO conducts Vapor Sampling Project during the Geoprobe Project.
- Depending on the results of the investigation, METCO prepares a brief summary report or final report and sends copies to client and WDNR (2 months after lab results are received).

NOTE: If groundwater is found to be impacted or suspected of being impacted by released contaminants, the WDNR will require a Drilling Project with monitoring wells.

- 8) METCO conducts Drilling Project (2 months). More than one field mobilization may be needed to complete project depending on complexity of the site and project (1 month to receive lab results).
- METCO develops/surveys the installed monitoring wells and collects. Round 1 groundwater samples for laboratory analysis (1 month to receive lab results).
- 10) METCO collects Round 2 groundwater samples for laboratory analysis (1 month to receive lab results).
- 11) METCO completes any additional work that is needed, such as slug tests (1 month).
- 12) METCO prepares a Site Investigation report that contains all collected data and submits to the client and WDNR (3-6 months).

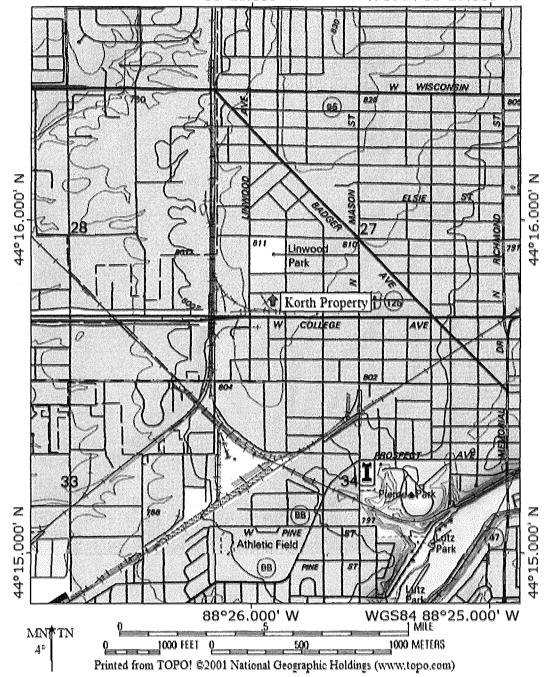
- 13) If no further investigation work is required, METCO will apply for "site closure" with the WDNR. Upon closure, METCO will complete the PECFA Application and submit for reimbursement (reimbursement takes 3 to 6 months).
- 14) If further investigation and/or remediation is required METCO will provide further assistance.

に落て

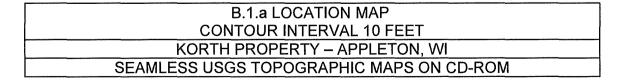
APPENDIX A/SITE MAPS

:

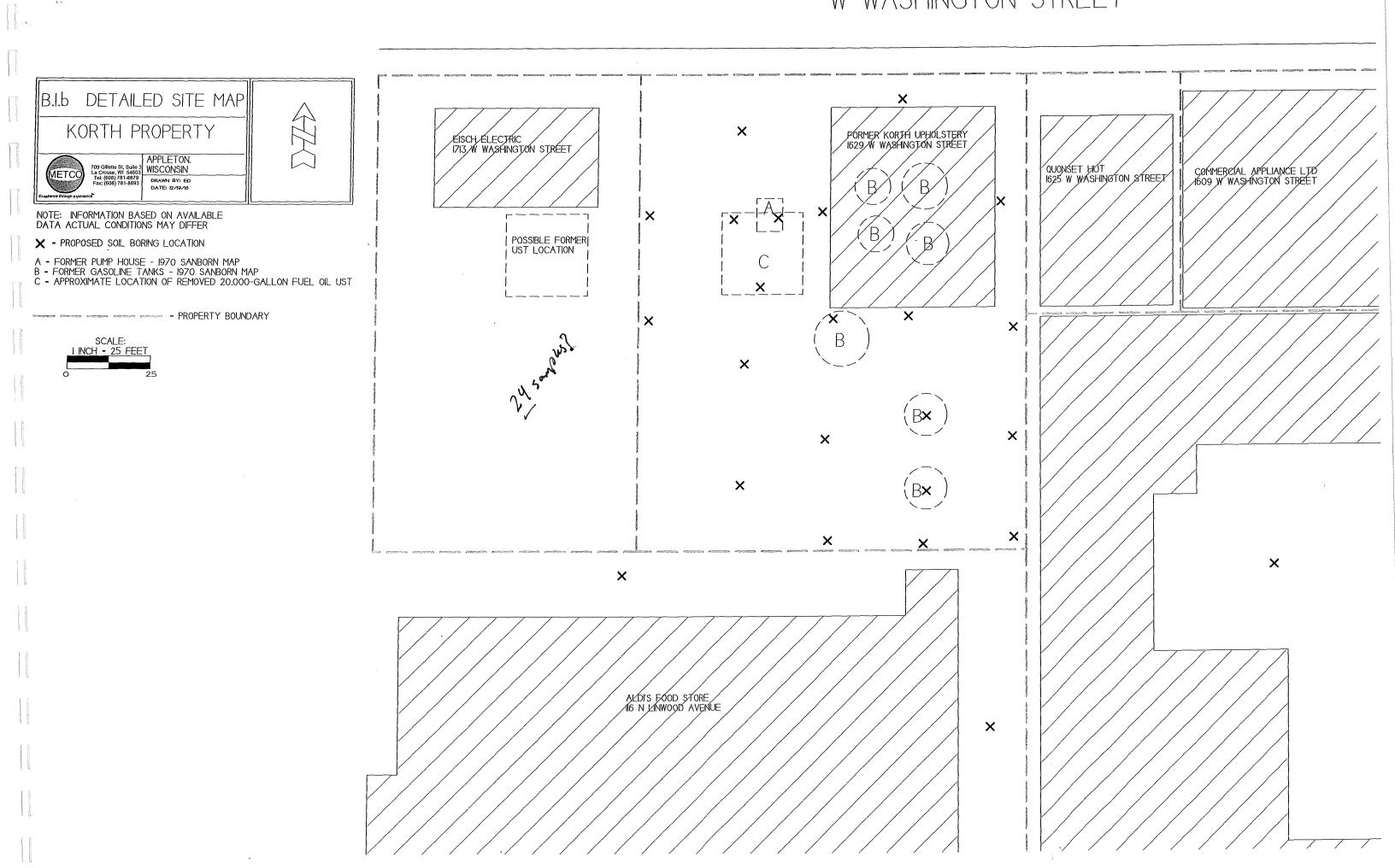
۰. ۲



TOPO! map printed on 12/19/16 from "Wisconsin.tpo" and "Untitled.tpg" 88°26.000' W WGS84 88°25.000' W



W WASHINGTON STREET



APPENDIX B/INVESTIGATION CHECKLIST

1.

SITE INVESTIGATION CHECKLIST Revised February 1992 PUBL-SW-115

This checklist was prepared by the Department of Matural Resources. It lists the necessary information to include in a site investigation report, for investigations conducted in accordance with guidelines prepared by the Emergency and Remedial Response Section, of the Bureau of Solid and Hazardous Waste Management, Wisconsin DNR. Sites include those where actions are conducted under the LUST, Spills and Environmental Repair programs. If some of this information is not submitted the report should clearly state why it is omitted. More complete information regarding site investigations is available in the Department's "Guidance on Conducting Environmental Response Actions".

The purpose of the site investigation is to 1) define the extent and degree of contamination and 2) to provide a basis for choosing a remedial action alternative. The narrative portion of the investigation report should clearly address these goals.

The Department strongly recommends that the site investigation report follow the sequence of information listed here. This will allow for a quick completeness check and more timely review of submittals. Incomplete reports will not be reviewed until all the necessary information has been received. The following information should be included in the site investigation, (as appropriate to each case):

ι. INTRODUCTION/COVER LETTER

- Project title
- Purpose of report and desired department action 2.
- 3. Client(s)
- Author(s), with signatures 4.
- 5. Scope of Services
- 6. Dates the work was performed
- 7. Date of report
- 8. Subcontractors employed by the consultant
- 11. GENERAL and BACKGROUND INFORMATION
- 1. General Information

٨. Identify the owner/operator and/or person(s) responsible: (include all applicable)

- 1. name
- 2. address
- 3. day phone number
- 4. contact person (name)
- 5. address
- 6. phone number
 - 7. verification of ownership: photocopy of deed or exact legal description of property
- В. Specify the site of contamination:
- 1. name
- 2. phone number
 - 3. specific location (street corner, miles from an intersection, etc)
 - legal address (street address if applicable, do not supply just a P.O. Box #) 8. ь. location of impacted properties by latitude and longitude, to an accuracy of seconds, at a minimum (preferred method) or State Plane coordinate system
 - location of impacted properties by quarter, quarter, section, township, range, c.
 - civil township, county, or other locational criteria if site(s) are not within the Public Land Survey system
 - type of operation: gas station, tank farm, private residence, manufacturer, etc. 4.
- с. Site Location Maps
 - 1. General Location Map
 - locate on a USGS topographic base map (include quadrangle name, series and scale) locate on a plat map, if applicable
 - 2, Local Base Map: the map must be drawn to scale and include the following items. Other features may also be needed:
 - bar scale a,
 - Ь. North arrow
 - c. legend
 - d. location of benchmark used
 - e. origin of horizontal grid system

3. Including Site Specific Features: more than one map may be appropriate, use the local map for the base map (These maps may be used for several purposes.) location of discharge on site or facility, for example, the location of (former) α. tank and pump islands and piping location of all buildings on site ь. locations of public utilities, appropriately marked c. d. property boundaries location of all soil borings and Wells (monitoring Wells and potable Wells) e. f. location of soil vapor points locations of where field screenings and lab confirmation samples were taken g. h. nearby/neighboring structures and private wells (within 1200 feet) i. any nearby surface waters (within map scale) roads and paved areas, and other access areas i. k. known and potential sources of contamination ι. known and potential receptors limits of excavation m. 2. Site Background ٨. General Site Information site description, including features like: 1. - number of tanks/containers - volume/size of tanks/containers - tank/container contents, past and present tank/container age, installation dates - tank/container construction materials presence and type of leak detection - presence and type of secondary containment general site construction history 2. 3. any past reports of spills, or other incidents 4. periods of nonoperation 5. proximity of sensitive sites such as schools, homes, private or public wells, etc. в. ____ Description of Discharge Incident 1. type of hazardous substances discharged, known or suspected (released, spilled, lost, etc.)

- 2. approximate amounts discharged
- 3. location of impact
- 4. dates of discharge
- 5. local problems associated with discharge, e.g. vapors in homes, well contamination, etc.
- 6. known receptors

c. Impacts

- 1. existing impacts to human health, safety, welfare and the environment
 - 2. any impacts to adjacent or nearby buildings, wells or other structures
 - 3. names and addresses of owners of adjacent properties, if those properties have been adversely impacted by the hazardous substance discharge
- Ð. Past Activities, Monitoring and Testing
 - 1. dates of site activities, duration and type and potential amounts of discharges
 - description of emergency actions taken and of interim actions taken, including dates 2.
 - 3. record of activities conducted at the site which had potential to cause contamination
 - 4. inventory record system data 5.
 - summary of monitoring results, including:
 - product monitoring records according to ILHR 10
 - groundwater monitoring
 - surface water monitoring
 - soil monitoring
 - sediment monitoring
 - atmospheric monitoring
 - 6. records of testing, repair, removal or replacement, including dates
 - 7. tank/container/line integrity testing
 - method
 - testing firm dates
 - results

Ε. **Hazardous Waste Generation**

- 1. hazardous waste manifest
- 2. was hazardous waste ever generated or stored on site?

Description of Tank/Container and Soil Removal Activities F. description of soil conditions in the area of the tank/container excavation or in area of 1. discharge volume of (contaminated) soils removed from the excavation 2. 3. location of stockpiled contaminated soils type of impermeable base for stockpiled soils 4. type of impermeable cover for stockpiled soils 5. if excavation was backfilled, what was used as fill? 6. 7. final deposition of soil excavated, where and how were they used? (daily cover, backfill on/off site, roasted, buried, etc.) 8. condition of tanks, lines, pumps (corrosion, visible leaks, etc?) 9. product (other than petroleum) or waste delivery or storage systems G. Land Use Information current and past land uses of site and neighboring properties 1. 2. description of zoning of property and adjacent properties 3. Environmental Analysis Ά. Site Historical Significance impacts or potential impacts to significant historical or archeological features due to any 1. response activities or the discharge itself 2. presence of buildings greater than 50 years old on or next to discharge site 8. Presence of "Sensitive" Environmental Receptors wildlife habitat 1. state or federal threatened or endangered species 2. 3. sensitive or unique ecosystems or species 4. areas of special natural resource interest 5. other surface waters and wetlands, as appropriate Geology (use maps as appropriate) geologic origin, nature and distribution of bedrock 1. 2. geologic origin, nature and distribution of overlying soils 3. thicknesses of various strata (consolidated and unconsolidated) 4. depth to bedrock 5. geophysical characteristics 6. soil types and texture 7. soil descriptions to include: - structure mottling - voids layering lenses geologic origin - Unified Soil System Classification - grain size distribution, if applicable - evidence of secondary permeability - odor, if evident staining, if evident 8. bedrock descriptions, if impacted: - rock type grain size - bedding thickness presence of fractures orientation of fractures - sedimentary structures - secondary porosity/solutional features - other 9. topography 10. site hydrology, including - intermittent and ephemeral streams, - drain tile systems, surface waters - wetlands - location of floodway and floodplain (this may be best located on a site map) D. Hydrogeology 1. depth to water table 2. flow directions, seasonal variations

3

	3.	horizontal and vertical gradients
	4.	
	4.	hydraulic characteristics: (define as field test results or non-field estimates)
		hydraulic conductivity, variation
		transmissivity
		storativity
	5.	aquifer definition:
	2.	
		size
		Use .
		presence of aquitards
	6.	local and regional recharge or discharge area(s)
	7.	potentiometric surface
	8.	location, seasonal variation of groundwater divides
	9.	location and extent of perched groundwater
	10.	local and regional groundwater quality
	11.	hydraulic connection between aquifers
	12.	saturated thickness of aquifer
	13.	estimates of flow volume passing below the discharge site/facility (include calculations in
		the appendices)
	14.	drillers logs which indicated any abnormal drilling difficulties
	15.	isoconcentration maps
		•
	16.	other
111.	RESULTS	
•	Contoni	
1.	Containi	nant Migration Pathway and Receptor Assessment
۸.	Potenti	al Vapor and Product Higration Pathways (include depth of burial and construction material)
	1.	sewer lines
	2.	storm sewers
	3.	buried power cables
	4.	buried telephone lines
	5.	tile lines
	6.	more permeable soil lenses
	7.	water lines
	8.	road beds
······	9.	foundations
	10.	other
Β.	Potenti	al Receptors of Contamination (description of impacts or potential impacts, if applicable)
	1.	buildings on site
		•
	2.	neighboring basements/buildings
	3.	nearby wells (locations must be provided on a map)
	4.	nearby surface waters, including wetlands
	5.	critical habitats
	6.	endangered species
-		
	7.	outstanding resource waters
	8.	exceptional resource waters
	9.	sensitive or unique ecosystems
	10.	other
	•	
~	D	al Harlah Impanta
с.		al Health Impacts
	1.	danger of explosion
	2.	contaminated private wells
	3.	contaminated public water supply wells
	4.	exposure to vapors
	5.	dermal exposure
	6.	other
.2.		and Analysis Results (figures and tables should be used, but general trends and the overall
		on should be in narrative form) Provide Units of measurement for all results. Describe or
	provide	the following information for each media impacted:
		•
۸.	soil che	mistry results, per parameter, per location
	1.	field screening results with locations identified
	2.	laboratory (confirmation) sample results with locations identified
	3.	
	<u>ے</u>	any indication of contamination of soils encountered (staining, odor, etc.)
Β.		ater sample results, per parameter, per well, over time

2. trends analysis

A second s

p--2012/00000

1.14

Margani, Strengt, Strengt, Strengt,

And the second s

٠.

1	• 12 •			
		· ·	3.	compliance evaluation with NR 140 groundwater standards, if applicable
			'nstlaas	·
f.		c.	soit vap 1.	xor results (define type of survey used) by parameter
			2.	per location
		D.	sampling	results from other media impacted by the discharge
4 *			1.	parameters
			2.	locations
		3.	Sampling	Methods Used (for each media impacted, lists provided for soil and groundwater only)
é m		٨.	Soils:	
			1. 2.	description of sample collection method field screening or analytical instrument type used
				Lamp strength
				calibration
			3.	operating procedure sample container
	•		4.	temperature at which the sample was collected
			5.	time allowed for PID or FID samples to achieve at least 70° F, and location
the second s		8.	Groundwa	ter
	;		1.	method and instruments used to obtain sample
			2. 3.	any indication of contamination noticed in field whether the Well was purged or not, why and how, and amount removed
a finanza		<u> </u>	4.	drilling method used
				monitoring well construction features
			6.	abandonment methods a. boreholes
Sector and S				b. monitoring wells
			7	c. excavations
1 0				survey methods semple container size
		,		sample description
•				- turbid - clear
				- sheen
()			4.0	- free product
			10.	other
1 0		с.		mbient Air
				description of sample collection method field screening, if conducted
				sample container
1		4.	Quality	Control and Quality Assurance
			Conorol	04/05 (for all modio imported)
The second second		A.		QA/QC (for all media impacted) name and address of laboratory
		······································	2.	laboratory certification number
and a second second				number of blanks, with results: - field blanks
San				- trip blanks
				- Lab spikes
				- split samples - replicate spikes
				name and training of person collecting the samples (including certification, if applicable)
())		в.		strument Quality Control (for all media impacted)
- Andrewski - A				instrument make, model and lamp energy limitations of field screening instruments
1000 A				- temperature changes
1 A				- humidity changes
- the second sec				- other any repairs to the instrument
			4.	field instrument calibration measures conducted
			5. 6.	time and frequency or schedule of field instrument calibration composition of the calibration gas used (calibration product 7)
			7.	calibration curves used
	•			correction factor if one was used

•

.

Construction of the second seco

5

•

	9. results of any calibration checks
	10. i time of day and ambient temperature when calibrations, calibration curves or calibration
	checks were completed
	11. time and temperature that samples were equilibrated if the outside temperature is below
	60°F at the time of field analysis
с.	Field Sampling and Transportation Quality Control and Assurance (for all media impacted)
	1. sample type
	sample location and associated field and laboratory identification
	3. sampling technique used
	sampling techniques used to minimize exposure of samples to the atmosphere
. <u> </u>	5. date and time of sampling
	6. field preservation performed
	7. date and time of preservation or extraction
	8. decontamination procedures used during the site investigation
	 deviations from standard operating procedures shipping time and technique
	to, supprng the and technique
D.	Laboratory Receipt and Analysis (for all media impacted)
	1. chain of custody forms (4400-151)
	2. time and date of receipt of samples by the laboratory
	sample condition on receipt by the laboratory including
	- the temperature of the samples and
	- whether the samples were properly sealed
	4. time and date of analysis
	5. method of analysis
	6. laboratory detection limit
	7. sample results with units of measurement
	8. accuracy and precision of replicate spikes
	9. results or percent recovery of matrix spikes with every batch of samples not to exceed
	eight hours
5.	Investigative Wastes (for all media impacted, to include but which is not limited to contaminated water from excavations, borings, purge water, rinse waters from decontamination procedures, extra sample)
	A. analytical results (hazardous determination, if listed?)
	B. ultimate disposal
	C. other
IV.	SUMMARY AND EVALUATION OF RESULTS (Analysis of Degree and Extent of Contamination)
	1. degree and extent of soil contamination
	2. degree and extent of groundwater contamination
	degree and extent of contamination of other media impacted
	known or potential impacts to receptors, such as water supply wells
	4. vapor migration potential
	impacts from seepage into basements, utility lines, surface waters
	difficulties experienced during the investigation
	7. unanticipated or questionable results
	8. details needing emphasis
۷.	CONCLUSIONS
	source and type of release defined
	soil and groundwater contamination adequately defined?
	further study needed
	further remediation needed
	known or potential impacts from the release defined?
	clean site, ready for case closure
	other
	· · ·
VI.	RECOMMENDATIONS
1	Investigation Incomplete
1.	Investigation Incomplete
	continued monitoring
	additional investigation
2.	Remedial Action Alternatives (provide description of alternatives) e.g.:
	rementer merter merter the chief and the state of area indiated a state of a

_____ remediation method (to be) used for contaminated soil

x 0

÷

,

and the second s

-107002200230202000

for and the second

All and the second s

..

		soil removal, treatment and disposal
		soil venting
		product recovery
		groundwater extraction and treatment insitu biological treatment
		other actions (define)
	3.	Other
	<u> </u>	work plans for further action construction proposals for further action
	·	pilot study, other treatability studies
1		schedules for further actions
(· · · · · ·		required permits
	_	air quality Wastewater discharge
	VII.	FIGURES
		1. Site Maps
		- location maps (regional and local)
		- water table and/or potentiometric surface maps
		- isoconcentration maps - surface water depth maps
1 V ·		- bedrock and soil type and distribution maps
		2. Flow Cross Sections
		3. Extent of Contamination in Soil
		 Extent of Contamination in Groundwater (Isoconcentration) Locations of Potential Receptors
		6. Geologic Cross-Sections
	·	a. geologic setting
	-	b. boring location
1. 10	******	c. soil classification d. analytical sampling
		d. analytical sampling e. monitoring well locations
		f. water table
		g. extent of contaminant plume
		h. concentrations at referenced date and point
		i. sampling intervals (for soil and groundwater) j. of excavation walls showing location of field screening and/or analytical results,
		as appropriate
		7. Photographs (NO black and white photocopies)
	VIII.	TABLES
		1. Groundwater Chemistry Results
		2. Soil Chemistry Results
		 Analytical Methods Used Standards for Comparison and Compliance Determinations (Tables with compliance standards
		should be combined with analytical results for comparison)
		 Geologic and Hydrogeologic Results Groundwater Elevations
		7. Screening Results
	******	8. Other
	1X.	APPENDICES (up to the author)
and a second		 Table giving data for compounds found, such as: Chemical formula, Molecular weight, Ionic potential, Solubility, Vapor pressure, Henry's Law Constant, Kow
	·	2. References used to support methods or provide standards methods, including previous reports
And the second sec		 All raw data All documentation on forms: (DNR form number)
		 All documentation on forms: (DNR form number) a. soil boring logs (4400-122)
4 · · · · · · · · · · · · · · · · · · ·		b. monitoring well construction logs (4400-113A)
		c. soil boring/well abandonment forms (3300-58)
E.3	<u> </u>	d. chain of custody forms
1 C		e. lab/chemistry results f. groundwater monitoring well information form (4400-89)
		g. monitoring well development form (4400-1138)
		5. Variances (for well construction, hazardous waste storage requirements, etc.)

.

.

Y F

í

••

7

6. Well logs of all impacted wells and potentially impacted wells within 1200' of the discharge site (locate wells on a map)
 7. All calculations and assumptions

8. Landfill receipts for disposed soil

9. Regional hydrogeological information references used

Other information that may be needed includes:

- access

5.30

-- public information plan

- health and safety plan

. .

APPENDIX C/LUST SAMPLING GUIDELINES

Environmental Consulting, Fuel System Design, Installation and Service Page 14

LUST and Petroleum Analytical and QA Guidence July 1993 Revision

Petroleum Substance Discharged	Analysis of Samples Collected for UST Tank Closure Assessments	Solid Waste Program Requirements for Soils to be landfilled ⁵	Site Investigation, Pretreatment and Posttreatment Sample Analysis ¹¹
Regular Gasoline	GRO ²	Free Liquids ⁶ GRO Benzene ⁷ Pb ⁷ Haz. Waste Deter. ⁸	GRO VOC/PVOC ¹⁵ Pb ¹²
Unleaded Gasoline; Grades 80 100, and 100 LL (Low Lead) Aviation Fuel	GRO ²	Free Liquids ⁶ GRO Benzene ⁷ Pb ⁷ Haz. Waste Deter. ⁸	GRO PVOC
Diesel; Jet Fuels; and No's 1, 2, and 4 Fuel Oil	DRO ³	Free Liquids ⁶ DRO Benzene ⁷ Haz. Waste Deter. ⁸	DRO ³ PVOC PAH ^{13 14}
Crude Oil; Lubricating Oils; No. 6 Fuel Oil	DRO ³	Free Liquids ⁶ DRO Haz. Waste Deter. ⁸	DRO ³ PAH ¹³ ¹⁴
Unknown Petroleum	GRO ⁷ and DRO ^{3 4}	Free Liquids ⁶ GRO and DRO Pb, Cd ⁷ Haz. Waste Deter. ⁸ CN ¹⁹ S ^{2 10}	GRO and DRO ^{3 4} VOC/PVOC ¹⁵ PAH ^{13 14} Pb, Cd ¹²
Waste Oil	DRO ³	Free Liquids ⁶ DRO Pb, Cd ⁷ Haz. Waste Deter. ⁸ CN ¹⁹ S ^{2 10}	DRO ³ VOC/PVOC ¹⁵ PAH ^{13 14} PCBs ¹⁶ Pb, Cd ¹²

Abbreviations:

1.6

GRO - Gasoline Range Organics, Determined by the Wisconsin Modified GRO Method

DRO - Diesel Range Organics, Determined by the Wisconsin Modified DRO Method

VOC - Volatile Organic Compounds (See Section 11.1 for a list of VOC compounds)

PVOC - Petroleum Organic Compounds (See Section 11.2 for a list of PVOC compounds)

PAH - Polynuclear Aromatic Hydrocarbons (See Section 11.3 for a list of the PAH compounds)

PCBs - Polychlorinated Biphenyls

Pb - Lead

SYNERGY ENVIRONMENTAL LAB – Sample Bottle Requirements

10

TABLE 1 SAMPLE & PRESERVATION REQUIREMENTS FOR WATER and DRINKING WATER SAMPLES

Test	Original Sample Container	Preserved	Holding Time to Analysis
WET CHEMISTRY	and a second		and an
Alkalinity SM2320B/EPA 310.2	250 mL HDPE	} <u>4°C</u>	14 days
Ammonia EPA 350.1	250 mL HDPE	4°C, pH<2 with H ₂ SO ₄	28 days
BOD, cBOD SM5210B	500 ml HDPE	4°C	48 hrs.
COD EPA 410.4	500 ml HDPE	4°C, pH<2 with H ₂ SO ₄	28 days
Chloride EPA 300.0/EPA 325.2	250 mL HDPE	4°C	28 days
Cyanide SW846 9012A/SM4500-CN-C	1000 mL HDPE	4°C, pH>12 with NaOH	14 days
Flashpoint SW846 1010	250 mL HDPE	4°C	28 days
Fluoride EPA 300.0	250 mL HDPE	4°C	28 days
Hardness SW846 6010B	250 mL HDPE	4°C, pH<2 with HNO ₃	180 days
TKN EPA 351.2	1 Liter HDPE	4°C, pH<2 with H ₂ SO ₄	28 days
Nitrate EPA 300.0	250 mL HDPE	4°C	48 hours
Nitrate+Nitrite EPA 300.0	250 mL HDPE	4°C, pH<2 with H ₂ SO ₄	28 days
	250 mL HDPE	4°C	
Nitrite EPA 300.0			48 hours
Oil & Grease EPA 1664	1 Liter Glass	4°C, pH<2 with H₂SO₄	28 days
Organic Carbon SW846 9060/ EPA 415.1	40 ml Glass	4°C, pH<2 with H₂SO₄ or HCL	28 days
Phenol, Total EPA 420.1	1 Liter Glass	4°C, pH<2 with H ₂ SO ₄	28 days
Phosphorus, Total EPA 365.3	250 mL HDPE	4°C, pH<2 with H₂SO₄	28 days
Sulfate EPA 300.0	250 mL HDPE	4°C	28 days
Total Dissolved Solids EPA 160.1	250 ml HDPE	4°C	7 days
Total Solids EPA 160.3	250 ml HDPE	4°C	7 days
Total Suspended Solids EPA 160.2	250 mL HDPE	4°C	7 days
METALS			
Metals	250 mL HDPE	4°C, pH<2 with HNO₃	6 months
Mercury SW8467470/EPA 245.1	250 mL HDPE	4°C, pH<2 with HNO ₃	28 days
DRGANICS			<u></u>
JINGAINIOG	1 Liter amber glass,	<u> Alexandre a la contra de la con</u> La contra de la contr	<u>Geria de trade de Baserria de las</u>
Semivolatiles SW846 8270C	collect 2 for one of the samples submitted .	4°C	7 days extr. 40 days following extr
	1 Liter amber glass,		
PAH SW846 8270C	collect 2 for one of the	4°C	7 days extr.
1711011010 02700	samples submitted	10	40 days following extr
	1 Liter amber glass,		
PCB SW846 8082	collect 2 for one of the	4°C	7 days extr.
1 05 00040 0002	samples submitted.	10	40 days following extr
	1 Liter amber glass with		7 days extr.
DRO, Modified DNR Sep 95	Teflon lined cap	4°C, 5 mL 50% HCI	40 days following extr
VOC'S	(3) 40 mL glass vials with	4°C, 0.5 mL 50% HCl,	
SW846 8260B/EPA524.2	Teflon lined septum caps	No Headspace	14 days
	(4) 40 mL glass vials with	4°C, 0.5 mL 50% HCl prior to adding	
GRO/VOC	Teflon lined septum caps	sample to jar	14 days
	(2) 40 mL glass vials with	4°C, 0.5 mL 50% HCl prior to adding	
GRO, Modified DNR Sep 95	Teflon lined septum caps	sample to jar	14 days
	(2) 40 mL glass vials with	4°C, 0.5 mL 50% HCl prior to adding	
GRO/PVOC	Teflon lined septum caps	sample to jar	14 days
	(2) 40 mL glass vials with	4°C, 0.5 mL 50% HCl prior to adding	
PVOC	Teflon lined septum caps	sample to jar	14 days
	he appled to 4°C until 1		<u> </u>

•

All samples are to be cooled to 4°C until tested. HDPE = High Density Polyethylene.

SYNERGY ENVIRONMENTAL LAB – Sample Bottle Requirements

с е

Additional test test and the

TABLE 2 SAMPLE & PRESERVATION REQUIREMENTS FOR SOIL SAMPLES

	Original	· · · ·	Holding Times from Date and Time of Collection						
Test	Sample Container	Preserved	Solvent Addition	Shipping	Extraction	Analysis			
METALS									
Metals	2 oz glass or soil cup	4°C	NA	NA	NA	180 days			
Mercury SW846 7471	2 oz glass or soil cup	4°C	NA	NA	NA	28 days			
Chromium Hexavalent SM3500-Cr	2 oz glass or soil cup	4°C	NA	NA	NA	24 hours			
ORGANICS		8 8 19 19 19				and Find and the			
Any combinations of GRO, VOC, PVOC	1- tared VOC vial with 10 mls methanol, 13 grams of soil collected with syringe		Immediately	4 days	21 days	21 days			
DRO, Modified URO, Modified DRO, Modified collected with syringe jar		4°C, Hexane	10 days	4 days	47 days	47 days			
PAH, SW846 8270C	2 oz glass untared	4°C	NA	NA	14 days	40 days			
Semivolatile SW846 8270C	2 oz glass untared	4°C	NA	NA	14 days	40 days			
PCB SW846 8082	2 oz glass untared	4°C	NA	NA	14 days	40 days			

All samples are to be cooled to 4°C until tested.

APPENDIX D/WDNR DOCUMENTS

Environmental Consulting, Fuel System Design, Installation and Service Page 15

> 2 4

1: 6

<u>Residual Contaminant Levels Protective of Groundwater Quality</u> (Soil-to-Groundwater Scenario Results from: http://epa-prgs.ornl.gov/cgl-bin/chemicals/csl_search)

8 t		(
NR140 Substance	NR 140 CAS	Fed MCL (ug/l) (If Red, MCL>ES)	NR 140 ES (ug/l)	RCL-gw (mg/kg) DF=1	Use 2, or input the calculated 2.00 site-specific DF>	INPUT NUMERIC Site Flag E ≓ Data Max Individual (mg/kg) Exceedance!s	Type BRRTS No. Here (If Known). Assess groundwater levels separately.
Acelochlor	34256-82-1	-	7	5.58E-03	1.12E-02		
Acetone	67-64-1	-	9000	1.85E+00	3.69E+00		
Alachlor	15972-60-8	2	2	1.65E-03	3.30E-03		
Aldicarb	116-06-3	3	10	2.49E-03	4.99E-03		
Aluminum	7429-90-5		200	3.01E+02	6.01E+02		
Antimony	7440-36-0	6	6	2.71E-01	5.42E-01		
Anthracene	120-12-7	-	3000	9.84E+01	1.97E+02		
Arsenic	7440-38-2	10	10	2.92E-01	5.84E-01		
Atrazine, total chlorinated residues	1912-24-9	3	3	1.95E-03	3.90E-03		
Barium	7440-39-3	2000	2000	8.24E+01	1.65E+02		
Benlazon	25057-89-0	-	300	6.59E-02	1.32E-01		
Benzene	71-43-2	5	5	2.56E-03	5.12E-03		
Benzo(a)pyrene (PAH) Benzo(b)fluoranthene (PAH)	50-32-8 205-99-2	0.2	0.2 0.2	2.35E-01 2.40E-01	4.70E-01 4.80E-01	소리를 소스로운 한 전상과 역상 시간을 1943년 - 11일 - 전사가를 소문하였다.	
Beryllium	7440-41-7	4	4	3.16E+00	6.32E+00		
Boron	7440-41-7		1000	3.20E+00	6.40E+00		
Bromodichkoromethane (THM)	75-27-4	80	0.6	1.63E-04	- 3.26E-04		
Bromoform (THM)	75-25-2	80	4.4	1.17E-03	2.33E-03		
Bromomethane	74-83-9	-	10	2.53E-03	5.06E-03		
Butylate	2008-41-5	-	400	3.88E-01	7.76E-01		
Cadmium	7440-43-9	5	5	3.76E-01	7.52E-01		
Carbaryl	63-25-2	-	40	3.64E-02	7.27E-02		
Carbofuran	1563-66-2	40	40	1,56E-02	3.12E-02		
Carbon disulfide	75-15-0	-	1000	2.97E-01	5.93E-01		
Carbon tetrachloride	56-23-5	5	5	1.94E-03	3.88E-03	1.222, 214 2142, 214 2142, 214 214 	
Chloramben	133-90-4		150	3.63E-02	7.27E-02		
Chlorodifluoromethane	75-45-6	-	7000	2.89E+00	5.79E+00		
Chloroethane	75-00-3 67-66-3	- 80	400 6	1.13E-01 1.67E-03	2.27E-01 3.33E-03		
Chloroform (THM) Chlorpyrifos	2921-88-2	-	2	2.95E-02	5.90E-02		
Chloromethane	74-87-3		30	7.76E-03	1.55E-02		
Chromium (total)	7440-47-3	100	100	1.80E+05	3.60E+05	A BAR	e-assess if Cr-VI present
Chrysene (PAH)	218-01-9	-	0.2	7.25E-02	1.45E-01		
Cobalt	7440-48-4	-	40	1.81E+00	3.62E+00		
Copper	7440-50-8	1300	1300	4.58E+01	9.16E+01		
Cyanazine	21725-46-2	-	1	4.68E-04	9.37E-04	응답을 가장 가지가 한 명령 방법이 가장 실정한 프로 영향자 이가 가지 않는 것은 모두 가지 않는 것은 것을 하는 것을 수가 있다. 것을 수가 있는 것을 들었다. 이 같은 것을 하는 것을 수 있는 것을 수 있다. 것을 수 있는 것을 것은 것이 것을 것을 것을 수 있는 것을 수 있는 것을 것을 수 있는 것을 수 있는 것을 것을 수 있는 것을 수 있는 것을 수 있는 것을 수 있는 것을 것 같이 않는 것을 수 있는 것을 것을 수 있다.	
Cyanide, free	57-12-5	200	200	2.02E+00	4.04E+00		
Dacthal (DCPA)	1861-32-1	-	70	8.56E-02	1.71E-01		
1,2-Dibromoethane	106-93-4	0.05	0.05	1.41E-05	2.82E-05		
Dibromochloromelhane (THM) 1,2-Dibroma-3-chlorapropane (DBCP)	<u>124-48-1</u> 96-12-8	80 0.2	<u> 60 </u>	1.60E-02 8.64E-05	3.20E-02 1.73E-04	11.1.1.1.1.1.1.1.1.1.1.1.1.1.1.1.1.1.1	
Dibutyl phthalate	84-74-2	-	1000	2.52E+00	5.04E+00	新生活。如何不能是有些有些不能。 一般的人们的是不是有些不能。 在我们的人们的是不是有些不能。 在我们的人们的人们也是不是不是不是不是不是不是不是不是不是不是不是不是不是不是不是不是不是不是不	
Dicamba	1918-00-9	-	300	7.76E-02	1.55E-01		
1,2-Dichlorobenzene	95-50-1	600	600	5.84E-01	1.17E+00		
1,3-Dichlorobenzene	541-73-1	-	600	5.76E-01	1.15E+00		
1,4-Dichlorobenzene	106-46-7	75	75	7.20E-02	1.44E-01		
Dichlorodifluoromethane	75-71-8	-	1000	1.54E+00	3.08E+00		
1,1-Dichloroethane	75-34-3	-	850	2.42E-01	4.84E-01		
1,2-Dichloroethane	107-06-2	5	5	1.42E-03	2.84E-03		
1,1-Dichloroethylene	75-35-4	7	7	2.51E-03	5.02E-03		
1,2-Dichloroethylene (cis)	156-59-2	70	70	2.06E-02	4.12E-02		
.2-Dichloroelhylene (Irans)	156-60-5	100	100	2.94E-02 1.81E-02	5.88E-02		
2.4-Dehlerophenosyscelic acid (2.4-D)	94-75-7 78-87-5	70 5	70 5	1.66E-03	3.62E-02 3.32E-03		
1,2-Dichloropropane	542-75-6	5	0.4	1.43E-04	2.85E-04		
3-Dechloropropene (cistrans) (Telone)	117-81-7	6	6 .	1.44E+00	2.88E+00		
i (2-elhythexyl) phthalate)imethoate	60-51-5	-	2	4.51E-04	9.02E-04		
2,4-Dinitrotoluene	121-14-2	-	0.05	6.76E-05	1.35E-04		
2,6-Dinitrotoluene	606-20-2	-	0.05	6.88E-05	1.38E-04	C By Heat MA	
	25321-14-6	-	0.05	6.89E-05	1.38E-04		
inoseb	88-85-7	7	7	6.15E-02	1.23E-01		
r,4-Dioxane (p-dioxane)	123-91-1	-	3	6.18E-04	1.24E-03	· · · · · · · · · · · · · · · · · · ·	
Dioxin (2,3,7,8-TCDD)	1746-01-6	0	0	1.50E-05	3.00E-05	· · · · · · · · · · · · · · · · · · ·	
Codrin	72-20-8	2	2	8.08E-02	1.62E-01		
<u>'TC</u>	759-94-4		250	1.32E-01	2.64E-01		
lylbenzene	100-41-4	700	700	7.85E-01	1.57E+00		
Elhyl Elher (Dielhyl Elher)	60-29-7	•	1000	2.24E-01	4.47E-01		
Ethylene glycol	107-21-1	-	14000	2.82E+00	5.64E+00		
oranthene	206-44-0	-	400	4.44E+01	8.88E+01		
f prene (PAH)	86-73-7		400	7.41E+00	<u>1.48E+01</u>	4.我知道的时候,你们就能能能能能。"	

No RSL result for: Asbestos; Bacteria; 1,3-DCB; Hydrogen Sulfide; Nitrate/Nitrite; Tetrahydrofuran; Perchlorate.

Only use DAF=2 (or site-specific DAF) RCL after clearly defining gw plume. RCL < 0,0001 ppm is in "E" notation.

`

. . e

Residual Contaminant Levels Protective of Groundwater Quality (Soil-to-Groundwater Scenario Results from: http://epa-prgs.ornl.gov/cgi-bin/chemicals/csl_search)

NR140 Substance	NR 140 CAS	Fed MCL (ug/l) (If Red, MCL>ES)	NR 140 ES (ug/l)	RCL-gw (mg/kg) DF=1	Use 2, or input the calculated 2.00 site-specific DF 2.00 >	INPUT Type BRRTS No. NUMERIC Site Flag E = Here (If Known). Data Max Individual Assess groundwater (mg/kg) Exceedance! levels separately.
Fluoride	7782-41-4	4000	4000	6.01E+02	1.20E+03	
Fluorotrichloromethane	75-69-4	-	3490	2.23E+00	4.47E+00	
Formaldehyde	50-00-0	-	1000	2.02E-01	4.04E-01	
Heptachlor	76-44-8	0.4	0.4	3.31E-02	6.62E-02	
Heptachlor epoxide	1024-57-3	0.2	0.2	4.08E-03	8.16E-03	
Hexachlorobenzene	118-74-1	1	1	1.26E-02	2.52E-02	
n-Hexane	110-54-3	-	600	4.22E+00	8.44E+00	
Lead	7439-92-1	15	15	1.35E+01	2.70E+01	
Lindane	58-89-9	0.2	0.2	1.16E-03	2.32E-03	
Manganese	7439-96-5	-	300	1.96E+01	3.91E+01	
Mercury	7439-97-6	2	2	1.04E-01	2.08E-01	- A set a financial set of the
Methanol	67-56-1	-	5000	1.01E+00	2.03E+00	
Methoxychlor	72-43-5	40	40	2.16E+00	4.32E+00	
•	75-09-2	5	5	1.28E-03	2.56E-03	
Methylene chloride		5				
Methyl ethyl kelone (MEK)	78-93-3	-	4000	8.39E-01	1.68E+00	
Methyl isabulyl kelone (MIBK)	108-10-1	-	500	1.13E-01	. 2.26E-01	
dethyl tert-bulyl ether (MTBE)	1634-04-4	-	60.	1.35E-02	2.70E-02	
detolachior/s-Metolachior	51218-45-2	-	100	1.17E-01	2.34E-01	· · · · · · · · · · · · · · · · · · ·
Vetribuzin	21087-64-9	-	70	2.14E-02	4.28E-02	国際などの意味酸素
Volybdenum	7439-98-7	-	40	8.08E-01	1.62E+00	
Monochlorobenzene	108-90-7	100	100	6.79E-02	1.36E-01	
Naphthalene	91-20-3	-	100	3.29E-01	6.59E-01	
lickel	7440-02-0	+	100	6.50E+00	1.30E+01	
-Nitrosodiphenylamine (NDPA)	86-30-6	-	7	3.82E-02	7.64E-02	
entachtorophenol (PCP)	87-86-5	1	1	1.01E-02	2.02E-02	
henol	108-95-2	-	2000	1.15E+00	2.30E+00	
licloram	1918-02-1	500	500	1.39E-01	2.78E-01	
lychlorinated biphenyls (PCBs)	1336-36-3	0.5	0.03	4.69E-03	9.38E-03	
rometon	1610-18-0	•	100	4.75E-02	9.49E-02	
ropazine	139-40-2		10	8.86E-03	1.77E-02	
vrene (PAH)	129-00-0		250	2.72E+01	5.45E+01	
yridine	110-86-1	-	10	3.44E-03	6.87E-03	
elenium	7782-49-2	50	50	2.60E-01	5.20E-01	
liver	7440-22-4	-	50	4.25E-01	8.50E-01	
imazine	122-34-9	4	4	1.97E-03	3.94E-03	
lyrene	100-42-5	100	100	1.10E-01	2.20E-01	
	75-65-0	100	12	2.45E-03	4.90E-03	
tiary Butyl Alcohol (TBA)	630-20-6	-	70	2.67E-02	5.33E-02	
, 1,2-Tetrachloroethane		•	0.2	7.80E-05		
,2,2-Telrachloroelhane	79-34-5	-			1.56E-04	
rachloroethylene (PCE)	127-18-4	5	5	2.27E-03	4.54E-03	
trahydrofuran	109-99-9	-	50	1.11E-02	2.22E-02	2019년 2월 2월 2019년 1월 2019년 1월 1919년 1월 2019년 1월 2019
allium	7440-28-0	2	2	1.42E-01	2.84E-01	
luene	108-88-3	1000	800	5.54E-01	1.11E+00	
xaphene	8001-35-2	3	3	4.64E-01	9.28E-01	
4-Trichlorobenzene	120-82-1	<u>70</u>	70	2.04E-01	4.08E-01	
,1-Trichloroethane	71-55-6	200	200	7.01E-02	1.40E-01	
,2-Trichloroethane	79-00-5	5	5	1.62E-03	3.24E-03	
hloroethylene (TCE)	79-01-6	5	5	1.79E-03	3.58E-03	
(12 4 MA	93-72-1	50	50	2.75E-02	5.50E-02	
3-Trichloropropane	96-18-4	-	60	2.60E-02	5.20E-02	1、1997年1月2月1日(東京新潟) 1月1日日 - 日本市場市市市市市市市市市市市市市市市市市市市市市市市市市市市市市市市市市市市
fluralin	1582-09-8	-	7.5	2.48E-01	4.95E-01	
	3-6/108-67-8	-	480	6.90E-01	1.38E+00	
	7440-62-2			0.000 01	1.002.00	
yl chloride	75-01-4	2	0.2	6.90E-05	1.38E-04	
			1			
nes (m-, o-, p- combined)	1330-20-7	10000	2000	1.97E+00	3.94E+00	an Weith States

No RSL result for: Asbestos; Bacteria; 1,3-DCB; Hydrogen Sulfide; Nitrate/Nitrite; Tetrahydrofuran; Perchlorate. Only use DAF=2 (or site-specific DAF) RCL <u>after</u> clearly defining gw plume. RCL < 0.0001 ppm is in "E" notation. Residential setting. Not-To-Exceed D-C RCLs from web-calculator at: http://epa-prgs.ornl.gov/cgi-bin/chemicals/csl_search (Chicago as climatic zone). = cancer; nc = non-cancer; Csat = soil saturation concentration; ceiling = 10%.

-----> If web-calculator result or Csat exceeds 10% by weight (the ceiling limit concentration defined in RSL Users Guide), Not-to-Exceed D-C RCL defaults to 100,000 ppm.

1. Enter data in yellow cells. Numeric only values under "INPUT Site Data." For ND, use detection limit. Do not type '-', 'NA' nor 'space bar.' Leave purple cells "as is."

2. After completing data entry, See Summary in Row 872.

Site Name:

v é

Sample ID:

						disease distributions.	ENTRE NUMBER	Comparison / Hazard Index / Cumulative			
						a close of the second	全国投 法已经		Target CR used:		
	And the second second	1.2.2.2.2.3.2.1.				efficie altreation			1.00E-06		
and the second se		- 1 Stars-									
		NC RCL	CRCL	Not-To-Exceed	$\Phi_{11} = \Sigma_1$	INPUT Site Data	Flag E =	Quotient (HQ)	Cancer Risk (CR) from		
Contaminant	GAS Number	(mg/kg)	(mg/kg)	RCL (mg/kg)	Basis	(mg/kg)	Exceedance	from Data	Data		
Benzene	71-43-2	111	1.49	1.49	са		江南和政治会的政		(TRUE (PREMIERS)		
Ethylbenzene	100-41-4	4220	7.47	7.47	са						
Toluene	108-88-3	5300	-	818	Csat						
Xylenes	1330-20-7	890	-	258	Csat		2, 4, 576.03	是日朝國國國語	소설을 수 있었어?		
Methyl tert-Butyl Ether (MTBE)	1634-04-4	23800	59.4	59.4	са			的研究的研究			
Dichloroethane, 1,2-	107-06-2	46.7	0.61	0,61	са			E. Breder			
Dibromoethane, 1,2-	106-93-4	107	0.05	0.05	са		<u>Higher</u>	Provide and a			
Frimethylbenzene, 1,2,4-	95-63-6	89.8		89.8	nc			学习学习 法法			
Trimethylbenzene, 1,3,5-	108-67-8	782	-	182	Csat		1.5.7.7.7. M				
Vaphthalene	91-20-3	188	5.15	5.15	са		学校教育	· 是这些问题。			
Benzo[a]pyrene	50-32-8	- 	0.01	0.01	са						
cenaphthene	83-32-9	3440	-	3440	nc						
nthracene	120-12-7	17200		17200	nc			(注重的)()、周期)			
enz[a]anthracene	56-55-3	- 	0.15	0.15	ca						
enzo(j)fluoranthene	205-82-3		0.38	0.38	ca						
enzo[b]fluoranthene	205-99-2		0.15	0.15	ca						
enzo[k]fluoranthene	207-08-9		1.48	1.48	ca						
hrysene	218-01-9		14.8	14.8	са				Providence (Sec.		
ibenż[a,h]anthracene	53-70-3	1 T - 1	0.01	0.01	са			and the second se			
ibenzo(a,e)pyrene	192-65-4	ntee P	0.04	0.04	ca						
imethylbenz(a)anthracene, 7,12-	57-97-6	-	0	0	са		1.5.7.5.2		1.5 (PE), (PE),		
luoranthene	206-44-0 86-73-7	2290		2290 2290	nc				en de la constante de la const El constante de la constante de		
luorene	the second se	2290	-		nc		A CONTRACTOR OF THE		Contraction and the second		
ideno[1,2,3-cd]pyrene	193-39-5	4010	0.15 15.6	0.15	ca				<u></u>		
ethylnaphthalene, 1-	90-12-0 91-57-6	الأحيار بالمحموط والمعارية	13.0	15.6	Ca				A CONTRACTOR		
ethylnaphthalene, 2-	91-57-6 57835-92-4	229	0.38	229 0.38	nc		in the second second		THE REPORT		
ilropyrene, 4-	129-00-0	1720	0.36	1720	ca						
/rene	129-00-0	1720		1720	nc						
ead and Compounds	7439-92-1	400		400	nc		1990 - 1997 -				
au anu compounds	1403-32-1	100	a al anti-	100		,					
							aadense se s				
9-14-563925			Exceedance	e Count / Hazaro	f Index / Cur	mulative Cancer Risk:	<u>q</u>	0.00E+00	0.0 , E+00		
				T- D	data =1	eest oll these sets to the	Exceedance H	ll ≤Cu	mulative CR		
				io Pass,	uata must n	neet all these criteria:	Count = 0	1.00E+00	≤ 1e-05		
				Defferen (Service		0	Data Cata M				
				Bottom-Line:		Sc	il Data Entry N	eeaed!			

Site-specific

Resident Screening Levels (RSL) for Soil ca=Cancer, nc=Noncancer, ca* (Where nc SL < 100 x ca SL), ca** (Where nc SL < 10 x ca SL), max=SL exceeds ceiling limit (see User's Guide), sat=SL exceeds csat, Smax=Soil SL exceeds ceiling limit and has been substituted with the max value (see User's Guide), Ssat=Soil inhalation SL exceeds csat and has been substituted with the csat

Chemical	CAS Number	Mutagen?	VOC?	Ingestion SF (mg/kg-day) ⁻¹	SFO Ref	Inhalation Unit Risk (ug/m³) ⁻¹	IUR Ref	Chronic RfD (mg/kg-day)	Chronic RfD Ref	Chronic RfC (mg/m ³)	Chronic RfC Ref
Benzene	71-43-2	No	Yes	5.50E-02	l	7.80E-06	t	4.00E-03	1	3.00E-02	l
Dibromoethane, 1,2-	106-93-4	No	Yes	2.00E+00	l	6.00E-04	1	9.00E-03	l	9.00E-03	I
Dichloroethane, 1,2-	107-06-2	No	Yes	9.10E-02	1	2.60E-05	١	6.00E-03	S	7.00E-03	Ρ
Ethylbenzene	100-41-4	No	Yes	1.10E-02	С	2.50E-06	С	1.00E-01	1	1.00E+00	ł
Lead and Compounds	7439-92-1	No	No	-		-		-		-	
Methyl tert-Butyl Ether (MTBE)	1634-04-4	No	Yes	1.80E-03	С	2.60E-07	С	-		3.00E+00	I
Acenaphthene	83-32-9	No	Yes	-		-		6.00E-02	1	-	
Anthracene	120-12-7	No	Yes	-		-		3.00E-01	l	-	
Benz[a]anthracene	56-55-3	Yes	Yes	7.30E-01	W	1.10E-04	С	-		-	
Benzo(j)fluoranthene	205-82-3	No	No	1.20E+00	С	1.10E-04	С	-		-	
Benzo[a]pyrene	50-32-8	Yes	No	7.30E+00	1	1.10E-03	С	-		-	
Benzo[b]fluoranthene	205-99-2	Yes	No	7.30E-01	W	1.10E-04	С	-		-	
Benzo[k]fluoranthene	207-08-9	Yes	No	7.30E-02	W	1.10E-04	С	-		-	
Chrysene	218-01-9	Yes	No	7.30E-03	W	1.10E-05	С	-		-	
Dibenz[a,h]anthracene	53-70-3	Yes	No	7.30E+00	W	1.20E-03	С	-		-	
Dibenzo(a,e)pyrene	192-65-4	No	No	1.20E+01	С	1.10E-03	С	-		-	
Dimethylbenz(a)anthracene, 7,12-	57-97-6	Yes	No	2.50E+02	С	7.10E-02	С	-		-	
Fluoranthene	206-44-0	No	No	-		-		4.00E-02	ł	-	
Fluorene	86-73-7	No	Yes	-		-		4.00E-02	I	-	
Indeno[1,2,3-cd]pyrene	193-39-5	Yes	No	7.30E-01	W	1.10E-04	- C	-		-	
Methylnaphthalene, 1-	90-12-0	No	Yes	2.90E-02	Ρ	-		7.00E-02	A '	-	
Methylnaphthalene, 2-	91-57-6	No	Yes	-		-		4.00E-03	1	-	
Naphthalene	91-20-3	No	Yes	-		3.40E-05	5 C	2.00E-02	I	3.00E-03	3
Nitropyrene, 4-	57835-92-4	No	No	1.20E+00	С	1.10E-04	t C	-		-	
Pyrene	129-00-0	No	Yes	-		-		3.00E-02	ļ	-	
Toluene	108-88-3	No	Yes	-		-		8.00E-02	1	5.00E+0	1 C
Trimethylbenzene, 1,2,4-	95-63-6	No	Yes	-		-		-		7.00E-03	3 P
Trimethylbenzene, 1,3,5-	108-67-8	No	Yes	-		-		1.00E-02	S	-	
Xylenes	1330-20-7	No	Yes	-		-		2.00E-01	1	1.00E-01	1 1
										1	

Output generated 15JUN2016:11:20:47

4

Site-specific Resident Screening Levels (RSL) for Soil

ca=Cancer.nc=Noncancer, ca* (Where nc SL < 100 x ca SL), ca** (Where nc SL < 10 x ca SL), max=SL exceeds ceiling limit (see User's Guide), sat=SL exceeds csat, Smax=Soil SL exceeds ceiling limit and has been substituted with the max value (see User's Guide). Ssat=Soil inhalation SL exceeds csat and has been substituted with the csat

Chemical	GIABS	ABS F		Volatilization Factor (m³/kg)	Soil Saturation Concentration (mg/kg)	Particulate Emission Factor (m³/kg)	SL	Dermal SL TR=1.0E-6 (mg/kg)	SL	Carcinogenic SL TR=1.0E-6 (mg/kg)
Benzene	1	-	1	5.10E+03	1.82E+03	1.56E+09	1.26E+01	-	1.84E+00	1.60E+00
Dibromoethane, 1,2-	1	-	1	1.25E+04	1.34E+03	1.56E+09	3.48E-01	-	5.84E-02	5.00E-02
Dichloroethane, 1,2-	1	-	1	6.60E+03	2.98E+03	1.56E+09	7.64E+00	-	7.13E-01	6.52E-01
Ethylbenzene	1	-	1	8.18E+03	4.80E+02	1.56E+09	6.32E+01	-	9.19E+00	8.02E+00
Lead and Compounds	1	-	1	-	-	1.56E+09	-	-	-	~
Methyl tert-Butyl Ether (MTBE)	1	-	1	7.08E+03	8.87E+03	1.56E+09	3.86E+02	-	7.64E+01	6.38E+01
Acenaphthene	1	0.13	1	2.03E+05	-	1.56E+09	-	-	-	-
Anthracene	1	0.13	1	7.56E+05	-	1.56E+09	-	-	-	-
Benz[a]anthracene	1	0.13	1	6.37E+06	-	1.56E+09	2.10E-01	6.29E-01	5.85E+01	1.57E-01
Benzo(j)fluoranthene	1	0.13	1	-	-	1.56E+09	5.79E-01	1.58E+00	3.98E+04	4.24E-01
Benzo[a]pyrene	1	0.13	1	-	-	1.56E+09	2.10E-02	6.29E-02	1.44E+03	1.57E-02
Benzo[b]fluoranthene	1	0.13	1	-	-	1.56E+09	2.10E-01	6.29E-01	1.44E+04	1.57E-01
Benzo[k]fluoranthene	1	0.13	1	-	-	1.56E+09	2.10E+00	6.29E+00		1.57E+00
Chrysene	1	0.13	1	-	-	1.56E+09	2.10E+01	6.29E+01	1.44E+05	1.57E+01
Dibenz[a,h]anthracene	1	0.13	1	-	-	1.56E+09	2.10E-02	6.29E-02	1.32E+03	1.57E-02
Dibenzo(a,e)pyrene	1	0.13	1	-	-	1.56E+09	5.79E-02	1.58E-01	3.98E+03	4.24E-02
Dimethylbenz(a)anthracene, 7,12-	1	0.13	1	-	-	1.56E+09	6.13E-04	1.84E-03	2.23E+01	4.59E-04
Fluoranthene	1	0.13	1	-	-	1.56E+09	-	-	-	-
Fluorene	1	0.13	1	4.06E+05	-	1.56E+09	-	-	-	-
Indeno[1,2,3-cd]pyrene	1	0.13	1	-	-	1.56E+09	2.10E-01	6.29E-01	1.44E+04	
Methylnaphthalene, 1-	1	0.13	1	8.46E+04	3.94E+02	1.56E+09		6.55E+01	· •	1.76E+01
Methylnaphthalene, 2-	1	0.13	1	8.37E+04	-	1.56E+09		-	-	-
Naphthalene	1	0.13	1	6.69E+04	-	1.56E+09	-	-	5.52E+00	5.52E+00
Nitropyrene, 4-	1	0.13	1	-	-	1.56E+09		1.58E+00	3.98E+04	4,24E-01
Pyrene	1	0.13	1	3.43E+06	-	1.56E+09	-	-	-	-
Toluene	1	-	1	6.19E+03	8.18E+02	1.56E+09	-	-	-	-
Trimethylbenzene, 1,2,4-	1	-	1	1.14E+04	2.19E+02	1.56E+09	-	· -	-	-
Trimethylbenzene, 1,3,5-	1	-	1	9.54E+03	1.82E+02	1.56E+09	-	-	-	-
Xylenes	1	-	1	8.28E+03	2.60E+02	1.56E+09		-	-	-

Output generated 15JUN2016:11:20:47

Site-specific

Resident Screening Levels (RSL) for Soil

ca=Cancer, nc=Noncancer, ca* (Where nc SL < 100 x ca SL), ca** (Where nc SL < 10 x ca SL), max=SL exceeds ceiling limit (see User's Guide), sat=SL exceeds csat, Smax=Soil SL exceeds ceiling limit and has been substituted with the max value (see User's Guide), Ssat=Soil inhalation SL exceeds csat and has been substituted with the csat

	Ingestion SL Child THQ=1	Dermal SL Child THQ=1	Inhalation SL Child THQ=1	Noncarcinogenic SL Child THI=1	Ingestion SL Adult THQ=1	Dermal SL Adult THQ=1	Inhalation SL Adult THQ=1	Noncarcinogenic SL Adult THI=1	Screening Level
Chemical	(mg/kg)	(mg/kg)	(mg/kg)	(mg/kg)	(mg/kg)	(mg/kg)	(mg/kg)	(mg/kg)	(mg/kg)
Benzene	3.13E+02	-	1.60E+02	1.06E+02	3.34E+03	-	1.60E+02	1.52E+02	1160E+00.ca*1
Dibromoethane, 1,2-	7.04E+02	-	1.17E+02	1.00E+02	7.51E+03	-	1.17E+02	1.15E+02	5.00E-02 ca
Dichloroethane, 1,2-	4.69E+02	-	4.82E+01	4.37E+01	5.01E+03	-	4.82E+01	4.77E+01	6.52E-01 ca*
Ethylbenzene	7.82E+03	-	8.53E+03	4.08E+03	8.34E+04	-	8.53E+03	7.74E+03	8.02E+00.ca
Lead and Compounds	-	-	-	-	-	-	-	-	4:00E+02inc
Methyl tert-Butyl Ether (MTBE)	-	-	2.21E+04	2.21E+04	-	-	2.21E+04	2.21E+04	6.38E#01'ca
Acenaphthene	4.69E+03	1.52E+04	-	3.59E+03	5.01E+04	9.12E+04	-	· 3.23E+04	3.59E+03.nc*
Anthracene	2.35E+04	7.61E+04	-	1.79E+04	2.50E+05	4.56E+05	-	1.62E+05	1.79E+04.nc
Benz[a]anthracene	-	-	-	-	-	-	-	-	1.57E-01 ca
Benzo(j)fluoranthene	-	-	-	-	-	-	-	-	4.24E-01 ca
Benzo[a]pyrene	-	-	-	-	-	-	-	-	1.57E-02, ca
Benzo[b]fluoranthene	-	-	-	-	-	-	-	-	1.57E-01 ca
Benzo[k]fluoranthene	-	-	-	-	-	-	-	-	1.57E+00 ca:
Chrysene	-	-	-	-	-	-	-	-	1.57E+01.ca.
Dibenz[a,h]anthracene	-	-	-	-	-	-	-	· _	157E-02 ca
Dibenzo(a,e)pyrene	-	-	-	-	-	-	-	~	4.24E-02 ca
Dimethylbenz(a)anthracene, 7,12-	-	-	-	~	-	-	-	-	4.59E-04 ca
Fluoranthene	3.13E+03	1.01E+04	-	2.39E+03	3.34E+04	6.08E+04	-	2.15E+04	2.39E+03 nc /
Fluorene	3.13E+03	1.01E+04	-	2.39E+03	3.34E+04	6.08E+04	-	2.15E+04	2.39E+03 nc
Indeno[1,2,3-cd]pyrene	~	-	-	-	-	-	-	-	1.57E-01 ca
Methylnaphthalene, 1-		1.77E+04	~	4.18E+03	5.84E+04	1.06E+05	-	3.77E+04	1.76E+01 ca
Methylnaphthalene, 2-	3.13E+02	1.01E+03	-	2.39E+02	3.34E+03	6.08E+03	-	2.15E+03	2.39E+02 nc.
Naphthalene	1.56E+03	5.07E+03	2.09E+02	2 1.78E+02	1.67E+04	3.04E+04	2.09E+02	2 2.05E+02	5.52E+00 ca*
Nitropyrene, 4-	-	-	-	-	-	-	-	-	4.24E-01 ca
Pyrene	2.35E+03	7.61E+03	-	1.79E+03	2.50E+04	4.56E+04	1 -	1.62E+04	1.79E+03 nc
Toluene	6.26E+03	-	3.23E+04	4 5.24E+03	6.67E+04	-	3.23E+04	4 2.18E+04	5.24E+03.sat.
Trimethylbenzene, 1,2,4-	-	-	8.34E+0	1 8.34E+01	-	-	8.34E+0	1 8.34E+01	8.34E+01 nc
Trimethylbenzene, 1,3,5-	7.82E+02	-	-	7.82E+02	8.34E+03	-	-	8.34E+03	7.82E+02 sat
Xylenes	1.56E+04		8.64E+0	2 8.18E+02	1.67E+05	-	8.64E+0	2 8.59E+02	8 18E+02 sat

6

.:

Output generated 15JUN2016:11:20:47

NR 140.05

2012 No. 673.

 e^{-1}

326

(22) "Wastewater and sludge storage or treatment lagoon" means a natural or man-made containment structure, constructed primarily of earthen materials for the treatment or storage of wastewater or sludge, which is not a land disposal system. Wastewater of studge, which is not a faird disposal system. History: Cr. Register, September, 1985, No. 357, eff. 10–1–85; er. (1m), am. (7), (17) and (18), Register, October, 1988, No. 394, eff. 11–1–88; am. (6), er. (20h) and (20m), Register, March, 1994, No. 459, eff. 4–1–94; er. (1s), (10e), (10s), (20k), r. and reer, (12), (13), Register, August. 1995, No. 476, eff. 9–1–95; er. (14m), Register. October, 1996, No. 490, eff. 11–1–96; am. (20), Register, December, 1998, No. 516, eff. 1–1–99; correction in (9) made under s. 13,93 (2m) (b) 7. Stats, Register, April, 2001, No. 544; CR 02–134; er. (1u), (1w), (1y) and (20s) Register June 2003 No. 570 eff. 7–1–03; correction in (20) made under s. 13,92 (4) (b) 6, Stats, Register January 2012, No. 673. Subchapter II — Groundwater Quality Standards

NR 140.10 Public health related groundwater standards. The groundwater quality standards for substances of public health concern are listed in Table 1.

Note: For all substances that have carcinogenic, mutagenic or teratogenic proper-ties or interactive effects, the preventive action limit is 10% of the enforcement stan-dard. The preventive action limit is 20% of the enforcement standard for all other substances that are of public health concern. Enforcement is standard on an only action limits for additional substances will be added to Table I as recommendations are developed pursuant to ss. 160.07, 160.13 and 160.15, Stats.

Substance ¹	Enforcement Standard (micrograms per liter – except as noted)	Preventive Action Limit (micrograms per liter – except as noted)
Acetochlor	7	0.7
Acetochlor ethane sulfonic acid + oxanilic acid (Acetochlor - ESA + OXA)	230	46
Acetone	9 mg/1	1.8 mg/1
Alachlor	2	0.2
Alachlor ethane sulfonic acid (Alachlor – ESA)	20	4
Aldicarb	10	2
Aluminum	200	40
Ammonia (as N)	9.7 mg/l	0.97 mg/l
Antimony	6	1.2
Anthracene	3000	600
Arsenic	10	I
Asbestos	7 million fibers per liter (MFL)	0.7 MFL
Atrazine, total chlorinated residues	32	0.32
Bacteria, Total Coliform	03	03
Barium	2 milligrams/liter (mg/l)	0.4 mg/l
Bentazon	300	60
Benzene	5	0.5
Benzo(b)fluoranthene	0.2	0.02
Benzo(a)pyrene	0.2	0.02
Beryllium	4	0.4
Boron	1000	200
Bromodichloromethane	0.6	0.06
romoform	4.4	0.44
romomethane	10	1
utylate	400	80
admium	5	0.5
arbaryl	40	4
arbofuran	40	8
arbon disulfide	1000	200
arbon tetrachloride	5	0.5
hloramben	150	30
hlordane	2	0.2
hlorodifluoromethane	- 7 mg/l	0.7 mg/ł
loroethane	400	80
lloroform	6	0.6
horpyrifos	2	0.4
norpyrnos	30	3
aromium (total)	100	10
rysene	0.2	0.02

Published under s. 35.93, Stats. Updated on the first day of each month.	Entire code is always current. The Register date on each page
Register July 2015 No. 715	is the date the chapter was last published.

-

1 - 1-

DEPARTMENT OF NATURAL RESOURCES

NR 140.10

Substance	Enforcement Standard (micrograms per liter – except as noted)	Preventive Action Limit (microgram per liter – except as noted)
Cobalt	40	8
Copper	1300	130
Cyanazine	1	0.1
Cyanide, free ⁴	200	40
Dacthal	70	14
1,2-Dibromoethane (EDB)	0.05	0.005
Dibromochloromethane	60	6
1,2-Dibromo-3-chloropropane (DBCP)	0.2	0.02
Dibutyl phthalate	1000	100
Dicamba	300	60
1,2-Dichlorobenzene	600	60
1,3-Dichlorobenzene	600	120
1,4–Dichlorobenzene	75	15
Dichlorodifluoromethane	1000	200
1,1-Dichloroethane	850	85
I,2-Dichloroethane	5	0.5
I, I–Dichloroethylene	7	0.7
I,2-Dichloroethylene (cis)	70	7
I,2-Dichloroethylene (trans)	100	20
2,4-Dichlorophenoxyacetic Acid (2,4-D)	70	7
,2-Dichloropropane	5	0.5
,3-Dichloropropene (cis/trans)	0.4	0.04
Di (2–ethylhexyl) phthalate	6	0.6
Dimethenamid/Dimethenamid-P	50	5
Dimethoate	2	0.4
,4-Dinitrotoluene	0.05	0.005
,4-Dinitrotoluene	0.05	0.005
Dinitrotoluene, Total Residues ⁵	0.05	0.005
Dinoseb	7	1.4
,4-Dioxane	3	0.3
vioxin (2, 3, 7, 8–TCDD)	0.00003	0.000003
ndrin	2	0.4
РТС	250	50
	700	140
thylbenzene	1000	140
thyl ether		
hylene glycol	14 mg/l	2.8 mg/l
uoranthene	400 400	80
uorene		80
uoride	4 mg/l	0.8 mg/l
uorotrichloromethane	3490	698
ormaldehyde	1000	100
eptachlor	0.4	0.04
eptachlor epoxide	0.2	0.02
exachlorobenzene	1	0.1
Hexane	600	120
drogen sulfide	30	6
ad	15	1.5
ndane	0.2	0.02
inganese	300	60
rcury	2	0.2

Published under s. 35.93, Stats. Updated on the first day of each month. Entire code is always current. The Register date on each page is the date the chapter was last published. Register July 2015 No. 715

.

NR 140.10

ι⁻⁶

WISCONSIN ADMINISTRATIVE CODE

Pub	lable 1 – Continued	rds
	Enforcement Standard (micrograms	Preventive Action Limit (micrograms
Substance ¹	per liter – except as noted)	per liter → except as noted)
Methanol	5000	1000
Methoxychlor	40	4
Methylene chloride	5	0.5
Methyl ethyl ketone (MEK)	4 mg/l	0.8 mg/l
Methyl isobutyl ketone (MIBK)	500	50
Methyl tert-butyl ether (MTBE)	60	12
Metolachlor/s-Metolachlor	100	10
Metolachlor ethane sulfonic acid + oxanilic acid (Metolachlor – ESA + OXA)	1.3 mg/l	0.26 mg/l
Metribuzin	70	14
Molybdenum	40	8
Monochlorobenzene	100	20
Naphthalene	100	10
Nickel	100	20
Nitrate (as N)	10 mg/i	2 mg/l
Nitrate + Nitrite (as N)	10 mg/l	2 mg/l
Nitrite (as N)	1 mg/1	0.2 mg/l
V–Nitrosodiphenylamine	7	0.7
Pentachlorophenol (PCP)	I	0.1
Perchlorate	1	0.1
Phenol	2 mg/l	0.4 mg/l
Pictoram	500	100
Polychlorinated biphenyls (PCBs)	0.03	0.003
rometon	100	20
ropazine	10	2
yrene	250	50
yridine	10	2
elenium	50	10
ilver	50	10
imazine	4	0.4
tyrene	100	10
ertiary Butyl Alcohol (TBA)	12	1.2
1,1,2-Tetrachloroethane	70	7
1,2,2-Tetrachloroethane	0.2	0.02
etrachloroethylene	5	0.5
etrahydrofuran	50	10
nallium	2	0.4
luene	800	160
exaphene	3	0.3
2,4-Trichlorobenzene	70	14
, 1 – Trichloroethane	200	40
, r – Trichloroethane	5	0.5
ichloroethylene (TCE)	5	0.5
	50	5
l,5-Trichlorophenoxy-propionic acid 2,4,5-TP)		
,3-Trichloropropane	60	12
fluralin	7.5	0.75
methylbenzenes	480	96
1,2,4- and 1,3,5- combined)		
nadium	30	6

Table 1 – Continued Public Health Groundwater Quality Standards

Published under s. 35.93, Stats. Updated on the first day of each month. Entire code is always current. The Register date on each page is the date the chapter was last published.

1. 5

DEPARTMENT OF NATURAL RESOURCES

Table 1 - Continued Public Health Groundwater Quality Standards

Substance ¹	Enforcement Standard (micrograms per liter – except as noted)	Preventive Action Limit (micrograms per liter – except as noted)
Vinyl chloride	0.2	0.02
Xylene ⁶	2 mg/l	0.4 mg/l
1		

¹ Appendix 1 contains Chemical Abstract Service (CAS) registry numbers, common synonyms and trade names for most substances listed in T able 1.

² Total chlorinated atrazine residues includes parent compound and the following metabolites of health concern: 2-chloro-4-amino-6-isopropylamino-s-triazine (formerly deethylatrazine), 2-chloro-4-amino-6-ethylamino-s-triazine (formerly deisopropylatrazine) and 2-chloro-4,6-diamino-s-triazine (formerly diaminoa-trazine).

³ Total coliform bacteria may not be present in any 100 ml sample using either the membrane filter (MF) technique, the presence-absence (P-A) coliform test, the minimal medium ONPG-MUG (MMO-MUG) test or not present in any 10 ml portion of the 10-tube multiple tube fermentation (MTF) technique.

* Cyanide, free" refers to the simple cyanides (HCN, CN⁻) and /or readily dissociable metal-cyanide complexes. Free cyanide is regulatorily equivalent to cyanide quantified by approved analytical methods for "amenable cyanide" or "available cyanide".

³ Dinitrotoluene, Total Residues includes the dinitrotoluene (DNT) isomers: 2,3-DNT, 2,4-DNT, 2.5-DNT, 2,6-DNT, 3,4-DNT and 3,5-DNT.

"Xylene includes meta-, ortho-, and para-xylene combined.

History: Cr. Register, September, 1985, No. 357, eff. 10–1–85; am. table 1, Register, October, 1988, No. 394, eff. 11–1–88; am. table 1, Register, September. 1990, No. 417, eff. 10–1–90; ann. Register, January. 1992, No. 433, eff. 2–1–92; am. Table 1, Register, March, 1994, No. 459, eff. 4–1–94; am. Table 1, Register, August. 1995, No. 476, eff. 9–1–95; am. Table 1, Register, January. 1992, No. 433, eff. 2–1–92; am. Table 1, Register, December, 1998, No. 516, eff. 12–31–99; am. Table 1, Register, March, 2000, No. 531, eff. 4–1–90; CR 03–063; am Table 1, Register February 2004 No. 578, eff. 3–1–04; CR 02–095; am. Table 1, Register November 2006 No. 611, eff. 12–1–06; reprinted to correct errors in Table 1, Register January 2007 No. 613; CR 07–034; am. Table 1 Register January 2008 No. 625, eff. 2–1–08; CR 09–102; am. Table 1 Register December 2010 No. 660, eff. 1–1–11.

NR 140.12 Public welfare related groundwater standards. The groundwater quality standards for substances of public welfare concern are listed in Table 2.

Note: For each substance of public welfare concern, the preventive action limit is 50% of the established enforcement standard.

 Table 2

 Public Welfare Groundwater Quality Standards

Substance	Enforcement Standard (milligrams per liter – except as noted)	Preventive Action Limit (milligrams per liter – except as noted)
Chloride	250	125
Color	15 color units	7.5 color units
Foaming agents MBAS (Methylene-Blue Active Substances)	0.5	0.25
Iron	0.3	0.15
Manganese	0.05	0.025
Odor	3	1.5
	(Threshold Odor No.)	(Threshold Odor No.)
Sulfate	250	125
Zinc	5	2.5

History: Cr. Register, September, 1985, No. 357, eff. 10-1-85; am. table 2, Register, October, 1990, No. 418, eff. 11-1-90; am. Table 2, Register, March, 1994, No. 459, eff. 4-1-94.

NR 140.14 Statistical procedures. (1) If a preventive action limit or an enforcement standard for a substance listed in Table 1 or 2, an alternative concentration limit issued in accordance with s. NR 140.28 or a preventive action limit for an indicator parameter established according to s. NR 140.20 (2) is attained or exceeded at a point of standards application:

(a) The owner or operator of the facility, practice or activity at which a standard is attained or exceeded shall notify the appropriate regulatory agency that a standard has been attained or exceeded; and

(b) The regulatory agency shall require a response in accordance with the rules promulgated under s. 160.21, Stats. No response shall be required if it is demonstrated to the satisfaction of the appropriate regulatory agency that a scientifically valid determination cannot be made that the preventive action limit or enforcement standard for a substance in Table 1 or 2 has been attained or exceeded based on consideration of sampling procedures or laboratory precision and accuracy, at a significance level of 0.05.

(2) The regulatory agency shall use one or more valid statistical procedures to determine if a change in the concentration of a substance has occurred. A significance level of 0.05 shall be used for all tests.

(3) In addition to sub. (2), the following applies when a preventive action limit or enforcement standard is equal to or less than the limit of quantitation:

(a) If a substance is not detected in a sample, the regulatory agency may not consider the preventive action limit or enforcement standard to have been attained or exceeded.

(b) If the preventive action limit or enforcement standard is less than the limit of detection, and the concentration of a substance is reported between the limit of detection and the limit of quantitation, the regulatory agency shall consider the preventive action limit or enforcement standard to be attained or exceeded only if:

1. The substance has been analytically confirmed to be present in the same sample using an equivalently sensitive analytical method or the same analytical method, and

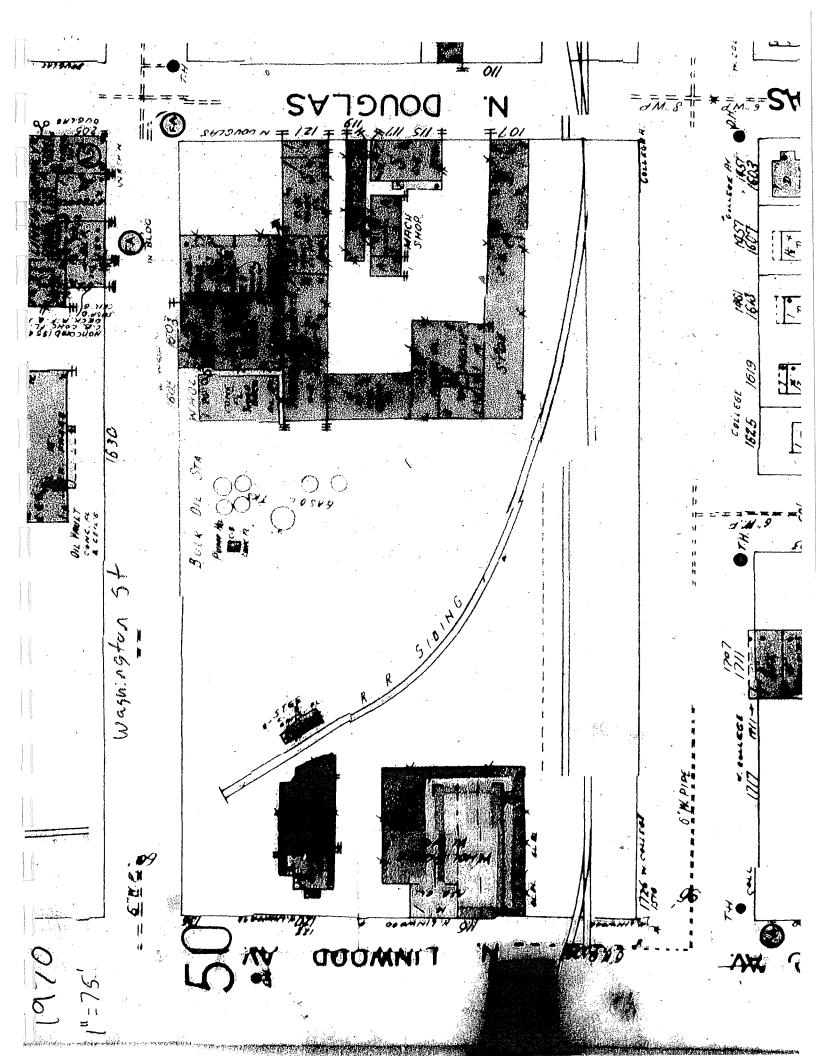
2. The substance has been statistically confirmed to be present above the preventive action limit or enforcement standard, determined by an appropriate statistical test with sufficient samples at a significance level of 0.05.

(c) If the preventive action limit or enforcement standard is between the limit of detection and the limit of quantitation, the regulatory agency shall consider the preventive action limit or

Published under s. 35,93, Stats. Updated on the first day of each month. Entire code is always current. The Register date on each page is the date the chapter was last published. Register July 2015 No. 715

APPENDIX E/PROJECT DOCUMENTS

Environmental Consulting, Fuel System Design, Installation and Service Page 16





May 5, 1995

Mr. Clarence Korth Korth Upholstery Co. 1629 W. Washington Street Appleton, Wisconsin 54914

RE: Summary of results from Soil Boring Investigation EA Project #: 10036000495

Dear Mr. Korth;

This letter is to inform you of the results of the soil boring investigation performed by Environmental Assessments, Inc. on April 20, 1995.

The observations that were made during the investigation are:

- Soil contamination was evident in the backfill material of the former tankpit. This backfill material consists of well graded sand. Contamination appears to extend from approximately three feet below grade to approximately fifteen below grade.
- Groundwater was encountered at approximately four to six feet below grade and appears to be impacted.
- Laboratory analytical results from the soil sample indicated that contamination was present above Wisconsin Department of Natural Resources (WDNR) guidelines for site investigations of 10 parts per million (ppm) but below guidelines for closure of 250 ppm. Analytical results are presented in Table I. Chain of Custody documentation and laboratory data sheets are located in Attachment 1.

Based on the results of the soil boring investigation, Environmental Assessments, Inc., recommends that a site investigation be conducted in order to define the degree and extent of contamination. Following completion of the investigation, a remedial action plan (RAP) will be developed and implemented to bring soil and groundwater contamination below WDNR preventative action limits (PALs).

page 2 Korth Upholstery May 5, 1995

	APRIL 20, 1995					
Sample Parameter	GP1-15	Method Detection Lúnit	NR 720 Residual Contaminant Level (ppb)	NR 722 Soil Closure Standard (ppm)		
Benzene	<25	9.0	5.5	NA		
1,2 Dichlorethane	<25	9.0	4.9	NA		
Ethylbenzene	92	4.5	2900	NA		
Tohiene	<25	4.2	1500			
Total Xylenes	<25	19	4100	NA		
DRO	123	6.9	NA	10		
GRO	196	0.9	NA	10		

TABLE ISOIL SAMPLING RESULTS

It is not yet known whether this site is eligible for clean-up funds from the state (PECFA). As per our conversation, I have included information which explains the steps we need to follow in order to confirm eligibility and to remain in compliance with NR 700 guidelines.

I will also be soliciting bids for consulting services at your site. Please retain copies of those bids, as well as ours, for your records. Enclosed you will find two original copies of our proposal for a Contamination Investigation and Remedial Action Plan. Please sign, date and send us on of the originals in the enclosed envelope.

If you have any further questions regarding this letter, please feel free to contact me at (414) 749-9746.

Sincerely, ENVIRONMENTAL ASSESSMENTS, INC

owers

Victoria Flowers, Hydrogeologist

enclosure

ROBERT E. LEE & ASSOCIATES, INC. LABORATORY SERVICES 2825 S. WEBSTER AVE. P.O. BOX 2100 GREEN BAY, WIS 54306 TELEPHONE NUMBER: (414) 336 – 6338 WISCONSIN CERTIFICATION NUMBER: 405043870 METHOD 8020. VOLATILE ORGANIC COMPOUNDS BY PURGE AND TRAP CAPILLARY COLUMN GAS CHROMATOGRAPHY WITH PHOTOIONIZATION DETECTOR.

CLIENT:	ENVIRONMENTAL ASSESSMENTS, INC.	DATE SAMPLED:	04/20/95
PROJECT:	KORTH UPHOLSTRY	DATE ANALYZED:	04/25/95
PROJECT NUMBER:	NA	REPORT DATE:	04/26/95 LH
SAMPLE:	GP 1-15	ANALYZED BY & GC NO.:	LH / GC#4
REL-SAMPLE NUMBER:	95REL006814	DILUTION:	NONE

	RESULT	MOL	PQL
ANALYTE	ug/kg	ug/kg	ug/kg
	,		
BENZENE	<25	9.0	32
ETHYLBENZENE	92	4.5	16
METHYL-TERT-BUTYL-ETHER	<25	22	77
TOLUENE	<25	4.2	15
1.2.4-TRIMETHYLBENZENE	146	9.9	36
1,3,5-TRIMETHYLBENZENE	73	10	37
m,p-XYLENE	<25	19	68
o-XYLENE	<25	9.0	30
1,2-DICHLOROETHANE	<25	13	44

Results are based on dry weight

FLUOROBENZENE SURROGATE RECOVERY (%).....

102

MDL = METHOD DETECTION LIMIT PQL = PRACTICAL QUANTITATION LIMIT • SURROGATE STANDARD PERCENT RECOVERY N/A = COMPOUND NOT ANALYZED

Andrew Werns ATTEST_

ROBERT E. LEE & ASSOCIATES, INC.

CLIENT: PROJECT: CHAIN NUMBER: ENVIRONMENTAL ASSESSMENTS, INC. KORTH UPHOLSTRY 26579

NARRATIVE

This narrative is relevant to sample GP 1-15.

The sample was analyzed for petroleum volatile organic compounds following SW-846 Method 8020.

The following is a summary of the quality control results:

- 1. The reported compounds were not detected in the method blank.
- 2. The precision between the matrix spike recovery and the matrix spike duplicate recovery was within laboratory limits for each of the four compounds spiked.
- 3. The matrix spike and matrix spike duplicate recoveries were within laboratory limits for each of the four compounds spiked.
- 4. The surrogate recovery was within laboratory limits.
- 5. The initial check standard verified the calibration curve for each of the reported compounds.
- 6. The results were confirmed by SW-846 Method 8260.

Andrew Wenzel

Laboratory Coordinator Ih

METHOD 8310, POLYNUCLEAR AROMATIC HYDROCARBONS.

ROBERT E LEE & ASSOCIATES, INC. L'ABORATORY SERVICES 2825 S. WEBSTER AVE. P.O. BOX 2100 GREEN BAY, WIS 54306 TELEPHONE NUMBER: (414) 336 - 6338 WISCONSIN CERTIFICATION NUMBER: 405043870

,

CLIENT:	ENVIRONMENTAL ASSESSMENTS, INC.	PROJECT:	KORTH UPHOLSTRY
DATE SAMPLED:	04/20/95	PROJECT NUMBER:	NA
DATE EXTRACTED:	04/27/95	REL JOB NUMBER:	95REL006814
DATE ANALYZED:	04/28/95	SAMPLE:	GP 1-15
ANALYZED BY:	TMS		

	1 			
ANALYTE		MDL ug/kg		RESULT ug/kg
		93	ND	
ACENAPHTHYLENE		39	ND	
ANTHRACENE		5.1	ND	
BENZO(A)ANTHRACENE	•	4.0	ND	
BENZO(A)PYRENE		3.6	ND	
BENZO(B)FLUORANTHE	NE	5.6	ND	
BENZO (G,H,I) PERYLENE		8.8	ND	Í
BENZO(K)FLUORANTHE	NE	3.6	ND	
CHRYSENE		3.5	ND	
DIBENZO (AH) ANTHRACE	NE	6.5	ND	
FLUORANTHENE		11	ND	
FLUORENE		11	104	
INDENO(1,2,3-CD)PYRE	NE	5.1	ND	
I-METHYLNAPHTHALEN	IE	15	141	
2-METHYLNAPHTHALEN	IE	19	ND	
NAPHTHALENE		38	ND	
PHENANTHRENE		5.6	ND	}
PYRENE		7.4	ND	
PHENANTHRENE		6.0	ND	

MDL and Results based on dry weight.

ND = COMPOUND NOT DETECTED MDL = METHOD DETECTION LIMIT D = COMPOUND DETECTED BUT BELOW MDL N/A = COMPOUND NOT ANALYZED

ATTEST_FMMen Wengel

÷

ROBERT E. LEE & ASSOCIATES, INC.

CLIENT: PROJECT: CHAIN NUMBER: ENVIRONMENTAL ASSESSMENTS, INC. KORTH UPHOLSTRY 26579

NARRATIVE

This narrative is relevant to sample GP 1-15.

The sample was analyzed for polynuclear aromatic hydrocarbons following SW-846 Method 8310.

The sample used for the matrix spikes was not included on this narrative. The following is a summary of the quality control results:

- 1. The reported compounds were not detected in the method blank.
- 2. The precision between the matrix spike recovery and matrix spike duplicate recovery was within laboratory limits for each of the reported compounds.
- 3. The matrix spike recovery was within laboratory limits for each of the reported compounds.
- 4. The matrix spike duplicate recovery was within laboratory limits for each of the reported compounds.
- 5. The surrogate recovery was within laboratory limits.
- 6. The initial and final check standards verified the calibration curve for each of the reported compounds.

Andrew Wenzel Laboratory Coordinator tms

ROBERT E. LEE & ASSOCIATES, INC. Wisconsin Certification NO: 405043870

1.11

- CERTIFICATE OF ANALYSIS -

Environmental Assessments, In PO Box 9127 Appleton WI 54911	n C .	Attn: Phone: Fax:	414-	coria Flo -749-9746 -749-9748	
		Custome	er Numb	er: 0014	35
Lab Number: 95REL006815 Sample ID : TRIP Matrix : SOLID		Chain M Report Sample	Date :	05/02/	
METHOD PARAMETER NAME	RESULT	UNITS	HOL	DATE	ВҮ
WI. HOD. GRO GAS RANGE ORGANICS	<0.9	MG/KG	0.9	04/24/1995	RLB1

Indrew la hanzel ATTEST:

1.5

-

ROBERT E. LEE & ASSOCIATES, INC. Wisconsin Certification NO: 405043870

- CERTIFICATE OF ANALYSIS -

Environmental Assessments, Inc.	Attn: Victoria Flowers
PO Box 9127	Phone: 414-749-9746
Appleton WI 54911	Fax: 414-749-9748
	Customer Number: 001435
Lab Number: 95REL006814	Chain Number: 26579

Lab Number: 95REL006814 Sample ID : GP 1-15 Matrix : SOLID

" ^{*} '

.'

e

.

Chain Number: 26579 Report Date : 05/02/1995 Sample Date : 04/20/1995

HETHOD	PARAMETER NAME	RESULT	UNITS	HOL	DATE	BY
WI. MOD. GRO	GAS RANGE ORGANICS	196	HG/KG	0.9	04/24/1995	RLB1
s₩846-8020	VOLATILE ORGANIC ANALYSIS	SEE ATTACHED			04/25/1995	LH
sw846-8310	PAH ANALYSIS	SEE ATTACHED			04/28/1995	TMS
WI. HOD. DRO	DIESEL RANGE ORGANICS	123	NG/KG	6.9	04/26/1995	TMS
SM-2540G	TOTAL SOLIDS	85.7	x	0.01	04/21/1995	DJN

.

.

Andrew Wengel ATTEST:

ROBERT E. LEE & ASSOCIATES, INC.

CLIENT: PROJECT: CHAIN NUMBER; ENVIRONMENTAL ASSESSMENTS, INC. KORTH UPHOLSTRY 26579

NARRATIVE

This narrative is relevant to sample GP 1-15.

The sample was analyzed for diesel range organics following Wisconsin Modified DRO Method.

The following is a summary of the quality control results:

- 1. The reported range of compounds were not detected in the method blank.
- 2. The precision between the recoveries of the replicate diesel component spikes was within method limits.
- 3. The recovery for each replicate diesel component spike was within method limits.
- 4. The soil spike recovery was within method limits.
- 5. This sample had a rise in baseline after the DRO window.
- 6. The initial and final check standards verified the calibration curve for DRO.

Andrew

Laboratory Coordinator tms

ROBERT E. LEE & ASSOCIATES, INC.

CLIENT: PROJECT: CHAIN NUMBER:

ENVIRONMENTAL ASSESSMENTS, INC. KORTH UPHOLSTRY 26579

NARRATIVE

This narrative is relevant to samples GP 1-15 and TRIP.

The samples were analyzed for gasoline range organics following the Wisconsin Modified GRO Method.

The following is a summary of the quality control results:

- 1. The reported range of compounds were not detected in the method blank.
- 2. The precision between the recoveries of the replicate gasoline component spikes was within method limits.
- 3. The recovery for each replicate gasoline component spike was within method limits.
- 4. The surrogate recovery was within laboratory limits for all samples.
- 5. The initial check standard verified the calibration curve for GRO.
- 6. The soil spike recovery was within method limits.
- 7. Sample GP 1-15 had peaks and a rise in baseline after the GRO window.

Andrew Wenzel

Laboratory Coordinator rlb Robert E. Lee & Associates, Inc.

1,

Providing scientifically defensible analytical data while setting a new standard for customer service.

Wisconsin Certification No: 405043870

2825 S. Webstor Ave. P.O. Box 2100 Green Bay, WI 54306-2100 414/336-6338 FAX 414/336-9141

REPORT DATE=====> 05/02/1995

CHAIN OF CUSTODY #==> 26579

CUSTOMER=====> 001435

Environmental Assessments, Inc. PO Box 9127 Appleton WI 54911

414-749-9746

CONTACT======>>	Victoria Flowers
PROJECT NO.=====>>	NONE
PROJECT NAME====>>	KORTH UPHOLSTRY
RECEIVED=====>	04/20/1995
SAMPLED====>	04/20/1995
COMMENTS:	

Indrewledenzel ATTEST:

Robert E. Lee & Associates, Inc. Engineering, Surveying, Laboratory Services 2825 S. Webster Ave. • Box 2100 • Green Bay, WI 54306-2100 Office 414.336.6338 • FAX 414.336.9141	WISCO	ONSI	N DI	NR CI	ERTIF		fion #	ŧ40504	4387(D			f cus 265	TODY RECORD	
client: Environmental Assessments Inc							es Re					Report To:		ctoria	Fivel
Project Name: Korth Upholsky Project Number:			ŀ	(N	ote spe	ecial de	etection	limits of	metho	ods)		Company:		A	
Project Address:							· .		-			Address:		« <u>\.</u>	
Telephone: Fax:												-		· <u>····································</u>	
PO #: Quote #:												Telephone	e:		
Environmental Program:	her											Fax:			
LUST SDWA WPDES RCRA OTHER	Air, Other		5									Invoice To	. F	-A-	
Requested Turnaround Time Check Delivery Method	Sludge, 2	n l	belov									Company			
Normal Rush	Stu	2	e key	F								Address:			
Data Naadad	Service		e (se	HODU					·						······································
Rushes accepted only w/prior	Type (Matrix):	No. of Containers	Preservation Type (see key below)	1 1						:		Telephon	e.		
notification Sampler:		Cont	rvatio	DUDC	AH AH	8	Q°					Fax:	<u> </u>		
Sample ID Date Time & Sample Det		No. of	Prese	J.	a	ā,	E.		}.	-		REI Sample	No	Remarks:	
GP 1 - 15 4-20-95 10:30 GP X 501	1 George	8	m	XI	χ^{+}	夶	\leftarrow	+		+		95006		Hemarks.	
Trio	-PIOR-	12	M	(<u> </u>	-5	$\overline{\langle }$	-					1815		
		-	+			+'	<u>, </u>	-					<u>v.</u>		
A P		1	1	1								1			
A P															
<u>A</u> P															
A		_	_								 	<u> </u>			
A P															
		_			ļ										
									ļ		1 1				
									· .						
Aplinquished by Date Time	>	Rec	eived	Ву				Date				Time		aboratory Receiv	ing Notes
1) 12 taior towers 4-20-95 4:00 m	P				·							A/P	1	ature of Contents:	Incl
2)							<u>.</u>					A/P		Seal Intact	-
Beneived by Lab Dun (A/hit 4720-95 4.()	/P. A				<u> </u>	~			+			A/P M P = PM	Sample	Condition	
										μ 	A		N = Nitrio	Preservation	Key Sodium Hydro:

÷

H = Hydrochloric Acid

Hydrochloric Acid U = Unpreserved

7

.

.

.



State of Wisconsin \ DEPARTMENT OF NATURAL RESOURCES

Lake Michigan District Headquarters Solid & Hazardous Waste Program 1125 N. Military Avenue, PO Box 10448

Green Bay, WI 54307-0448

TELEPHONE: (414)492-5916 TELEFAX: (414)492-5859

George E. Meyer, Secretary William R. Selbig, District Director

June 5, 1995

Mr. Clarence Korth 1629 W. Washington Street Appleton, WI 54914

> SUBJECT: Petroleum Contamination from Underground Storage Tank System Korth Upholstery, 1629 W. Washington Street, Appleton WDNR LUST ID #45-2078

Dear Mr. Korth:

On May 3, 1995, the Department of Natural Resources (DNR) was notified by Victoria Flowers of Environmental Assessments that petroleum contamination was discovered during a site assessment performed at the above-referenced location.

Based on the information received by the DNR, we believe you are responsible for restoring the environment at this site under Section 144.76, Wisconsin Statutes (hazardous substances spills law). This responsibility includes first investigating the extent of the contamination, then selecting and implementing the most appropriate remedial action. Enclosed is information to help you understand what you need to do to ensure your compliance with the spills law.

The purpose of this letter is threefold: (1) to describe your legal responsibilities; (2) to explain what you need to do to investigate and clean up the contamination; and (3) to provide you with information about cleanups, environmental consultants, and working cooperatively with the DNR.

Legal Responsibilities:

Your legal responsibilities are defined both in statute and administrative code. The hazardous substances spill law, Section 144.76(3) Wisconsin Statutes, states:

RESPONSIBILITY. A person who possesses or controls a hazardous substance which is discharged or who causes the discharge of a hazardous substance shall take the actions necessary to restore the environment to the extent practicable and minimize the harmful effects from the discharge to the air, lands, or waters of the state.

Wisconsin Administrative Codes NR 700 through NR 728 establish requirements for emergency and interim actions, public information, site investigations, design and operation of remedial action systems, and case closure. Chapter NR 708 include provisions for immediate actions in response to limited contamination. Wisconsin Administrative Code NR Mr. Clarence Korth - June 5, 1995

140 establishes groundwater standards for contaminants that reach groundwater.

Steps to Take:

The longer contamination is left in the environment, the farther it can spread and the more it may cost to clean up. Quick action may lessen damage to your property and to neighboring properties and reduce your costs in investigating and cleaning up the contamination. To ensure that your cleanup complies with Wisconsin's laws and administrative codes, you should hire a professional environmental consultant who understands what needs to be done. These are the first four steps to take:

- 1. By July 10, 1995, please submit <u>written</u> verification (such as a letter from the consultant) that you have hired an environmental consultant (we would like a contact name, mailing address and phone number). You will need to work quickly to meet this timeline.
- 2. By August 10, 1995, your consultant must submit a workplan and a schedule for conducting the investigation. The consultant must follow the Department's administrative codes and our technical guidance documents. Please include with your workplan a copy of any previous information that has been completed for your site (such as an underground tank removal report or a preliminary soil excavation report).
- 3. Please keep us informed of what is being done at your site. You or your consultant must provide us with a <u>brief</u> report at least every 90 days starting after your workplan is submitted. These quarterly reports should summarize the work completed since the last report. Quarterly reports need only include one or two pages of text, plus any relevant maps and tables. Should conditions at your site warrant, you may receive a letter requiring more frequent contacts with the Department. You will also receive an annual site status report form in February.
- 4. When the site investigation is complete, your consultant must submit a full report on the extent and degree of soil and groundwater contamination and a proposal for cleaning up the contamination.

Due to the number of contaminated sites and our staffing levels, we will be unable to respond to each report. To maintain your compliance with the spills law and chapters NR 700 through NR 728, do not delay the investigation and cleanup by waiting for DNR responses. We have provided detailed technical guidance to environmental consultants. Your consultant is expected to be familiar with our technical procedures and administrative codes and should be able to answer your questions on meeting Wisconsin's cleanup requirements.

Though a WDNR project manager has not been assigned to this case, your correspondence and reports regarding this site should be sent to the Department at the following address:

Wisconsin Department of Natural Resources Attn: Thomas Verstegen (414-424-7887) 905 Bayshore Drive, Box 2565 Oshkosh, WI 54903 Mr. Clarence Korth - June 5, 1995

Unless otherwise requested, <u>please send only one copy of all plans and reports</u>. Correspondence and reports should be identified with the assigned WDNR LUST ID number, which can be found on the first page of this letter.

Information for Site Owners:

Enclosed is a list of environmental consultants and some important tips on selecting a consultant. If you are eligible for reimbursement of costs under Wisconsin's PECFA program (see last paragraph), you will need to compare at least three consultants' proposals before hiring a consultant. Consultants and laboratories working in the PECFA program are required to carry errors and omissions insurance to help protect you against unsuitable work. Also enclosed are materials on controlling costs, understanding the cleanup process, and choosing a site cleanup method. This information has been prepared to help you understand your responsibilities and what your environmental consultant needs to do. Please read this information carefully.

If you are interested in obtaining the protection of limited liability under s. 144.76, Statutes, please contact Mark Giesfeldt (608-267-7562) or Darsi Foss (608-267-6713) in the DNR's Madison office for more information. The liability exemption under s. 144.765, Statutes, is available to persons who meet the definition of "purchaser" in s. 144.765(1)(c) and receive Department approval for the response actions taken at the property undergoing cleanup. The Department will determine eligibility for this program on a case-by-case basis, prior to the "purchaser" developing a scope of work for conducting a ch. NR 716 site investigation at the property.

Financial Information:

Reimbursement from the Petroleum Environmental Cleanup Fund (PECFA) is available for the costs of cleaning up contamination from eligible petroleum storage tanks. The fund is administered by the Department of Industry, Labor & Human Relations (DILHR). Please contact DILHR at (608) 266-2424 for more information on eligibility and regulations for this program.

Thank you for your cooperation. If you have any questions about this letter or your responsibilities, please call me at (414) 492-5878.

Sincerely,

anis DeBrock

Janis DeBrock, Program Assistant Leaking Underground Storage Tank Program

Enclosures

cc: Victoria Flowers, Environmental Assessments, PO Box 9127, Appleton, WI 54911

APPENDIX F/HEALTH AND SAFETY PLAN

Environmental Consulting, Fuel System Design, Installation and Service Page 17

Safety Plan Information

Site Information

Company Name: **METCO** Jason Powell Contact Information: 709 Gillette Street, Suite 3 La Crosse, WI 54603 (608) 781-8879 METCO Project #: C2521

Site Name: Site address:

County:

WDNR Contact:

Korth Property 1629 W Washington Street Appleton, WI 54914 Outagamie

Alex Edler 2984 Shawano Avenue Green Bay, WI 54313 (920) 662-5149

WDNR BRRTS Case #:

03-45-002078

Purpose of Activity (Check all that apply)

Petroleum Release Investigation	Х
Ag Chemical Release Investigation	
Install Soil Borings/Monitoring Wells	Х
Tank/Piping Removal	
Tank/Piping Closure Assessment	
Phase 1/Phase 2 Environmental Site Assessment	
Install Remedial System	
Other	

Environmental Consulting, Fuel System Design, Installation and Service

٠

Tank Information

Tank Size (Gallons)	Contents	Age
20,000	Fuel Oil	Removed (1981)

Potential Health and Safety Hazards (Check all that apply)

Handling/Transfer of Product (Fire, Explosions)		
General Construction (Electrical Hazards, Physical Injury)	Х	
Confined Space Entry (Explosions)		
Heavy Equipment	Х	-
Noise	Х	
Underground and Overhead Utilities	Х	
Site Traffic	X	
Oxygen Depletion		
Excavation (Cave Ins, Falls, Slips)		
Poisonous Plants		
Snakes, Insects, Rodents		
Heat, Cold	X	
Other		

Evaluation of Chemical Hazards

Name	Physical State	Route of Entry	TWA/STEL	Symptoms of Exposure
Gasoline	Vapor/Liquid	Inhalation/Skin	300/500 ppm	Irritation, Nausea, Vomiting, Dizziness, Unconsciousness
Diesel	Vapor/Liquid	Inhalation/Skin	100/None ppm	Irritation, Nausea, Vomiting, Dizziness, Unconsciousness

On-Site Personnel Responsibilities

	<u>Team Member</u>
1.	Ron Anderson
2.	Jason Powell
2	Eria Dahl

- Eric Dahl
 Jon Jensen
- 5. Matt Michalski
- 6. Bryce Kujawa
- Responsibility Senior Project Manager Site Project Manager Hydrogeologist Staff Scientist Hydrogeologist Hydrogeologist

Method to Control Potential Heath and Safety Hazards

Monitoring Instruments	
Photoionization Detector (PID)	Х
Flame Ionization Detector (FID)	
Combustible Gas Indicator	
Four Gas Meter	
Detector Tubes	

Action Levels 0-10% LEL (No Explosion Hazard) Oxygen Deficient (Less Than 21%) Oxygen Deficient (Less Than 19%) <u>Action</u> None Notify Health & Safety Officer Evacuate

Personal Protective Equipment

Minimum Requirements:

- 1. Hardhat
- 2. Safety Glasses/Goggles
- 3. Steel Toe Shoes or Boots
- 4. Flame Retardant Coveralls
- 5. Hearing Protection (Muffs or Ear Plugs)

Is additional PPE required? No

Additional Requirements

Uncoated Tyvek Coveralls	
Saranex Tyvek Coveralls	
Rubber Boots	
Overboots	
Surgical Inner Gloves	
Butyl Neoprine/Nitrile Outer Gloves	
Full Face Respirators	
Type of Cartridge:	
SCBA/SAR	
Other	

Level of Protection Designated: D

Environmental Consulting, Fuel System Design, Installation and Service

Site Control

Work Zones

Support Zone: Beyond a 25 foot radius of drilling or excavation and upwind of operation. Contamination Reduction Zone: Between 15 and 25 foot radius of drilling or excavation. Exclusion Zone: Within 15 foot radius of of drilling or excavation.

Site Entry Procedure: Obtain all approval and instructions from project manager.

Decontamination Procedures:

Personnel: Remove protective equipment and wash hands prior to eating. Equipment: Wash with brush and Alconox soap, rinse with fresh tap water.

Investigation Derived Material Disposal:

Stockpiling: The soils will be placed on and covered with plastic. The client will determine the stockpile location, but will have to be approved by the project manager. Soils will be disposed of by the most efficient and cost effective approved method.

DOT drums: Label drums as to content and date filled. Routinely inspect drums for leakage or spills. Place together in area where movement is at minimum.

Work Limitations: Daylight hours. No eating, drinking, or smoking in the exclusion zone or contamination reduction zone.

Employee Limitations:

Site Resources:

Shower

Water Supply

Contingency Planning

Emergency Contacts	Phone Number
Ambulance: Appleton	911
Hospital Emergency Room: St Elizabeth Hospital	(920)_738-2000
Poison Control Center: Milwaukee	(800) 222-1222
Police: Appleton	911
Fire Department: Appleton	911
Hazardous Waste Response Center: Wisconsin	(800) 943-0003
EPA	(800) 424-8802
Poison Control Center: Milwaukee Police: Appleton Fire Department: Appleton Hazardous Waste Response Center: Wisconsin	(800) 222-1222 911 911 (800) 943-0003

Location Address: 1629 W Washington Street, Appleton, WI 54914

Environmental Consulting, Fuel System Design, Installation and Service

<u>Hospital:</u>	St Elizabeth Hospital
	1506 S Oneida Street
	Appleton, WI 54915
	(920) 738-2000

Emergency Route:

- 1. Head east on W Washington St toward N Douglas St 325 ft
- 2. Turn **right** at the 1st cross street onto **N Douglas St -** 420 ft
- 3. Turn left at the 1st cross street onto W College Ave 0.5 mi
- 4. Turn right onto S Badger Ave 0.4 mi
- 5. Continue onto **W 6th St -** 0.3 mi
- 6. Turn left onto W Prospect Ave 0.1 mi
- 7. Turn right at the 1st cross street onto S Oneida St, Destination will be on the left 0.8 mi

Emergency Procedures:

If an emergency develops at the site, the discoverer will take the following course of action:

- Notify the proper emergency service (fire, police, etc.) for assistance.
- Notify other personnel on the site. Notify project manager.
- Contact METCO and the client representative to inform them of the incident as soon as possible.
- Prepare a summary report of the incident for METCO and the client representative.

On-Site Organization	Phone Numbers	
METCO Project Manager: Jason Powell	work cell	(608) 781-8879 (608) 385-1467
METCO Safety Officer: Brian Hora	work cell	(800) 236-0448 (608) 604-2933
METCO Corporate Contact: Paul Knower	work cell	(800) 236-0448 (608) 604-2931
Client Contact: Robert Korth		(920) 470-1092

Daily Safety Plan Check

1. Hard Hat

- 2. Visible Fire Extinguisher
- 3. Safety Glasses
- 4. Hearing Protection
- 5. No Smoking On Site
- 6. Safety Data Sheet
- 7. Route to Hospital
- 8. Barricades (Cones, Flags, Fences, Vehicle)
- 9. Emergency Phone Numbers
- 10. Know Where the Site Safety Plan Is

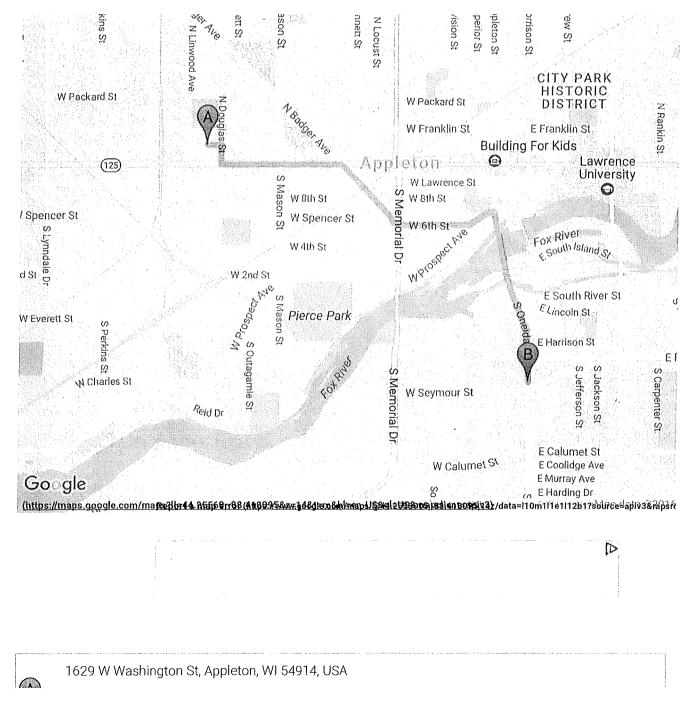
<u>US Hospital Finder (/)</u>™: Directions

From: 1629 W Washington St, Appleton, WI

To: St Elizabeth Hospital 1506 South Oneida Street Appleton, WI 54915-1397

PQRS survey from DSS

High response rates, experience, direction for improvement. Go to dssresearch.com



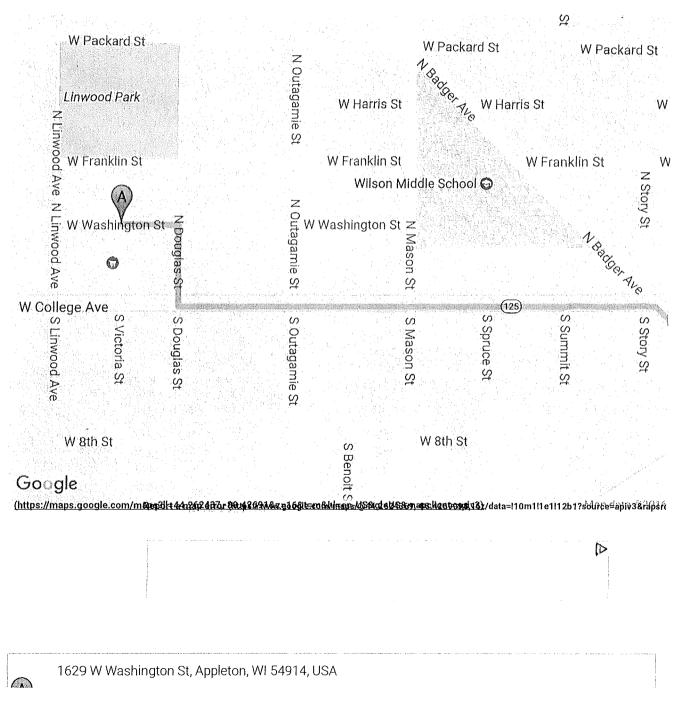
<u>US Hospital Finder (/)</u>™: Directions

From: 1629 W Washington St, Appleton, WI

To: St Elizabeth Hospital 1506 South Oneida Street Appleton, WI 54915-1397

PQRS survey from DSS

High response rates, experience, direction for improvement. Go to dssresearch.com



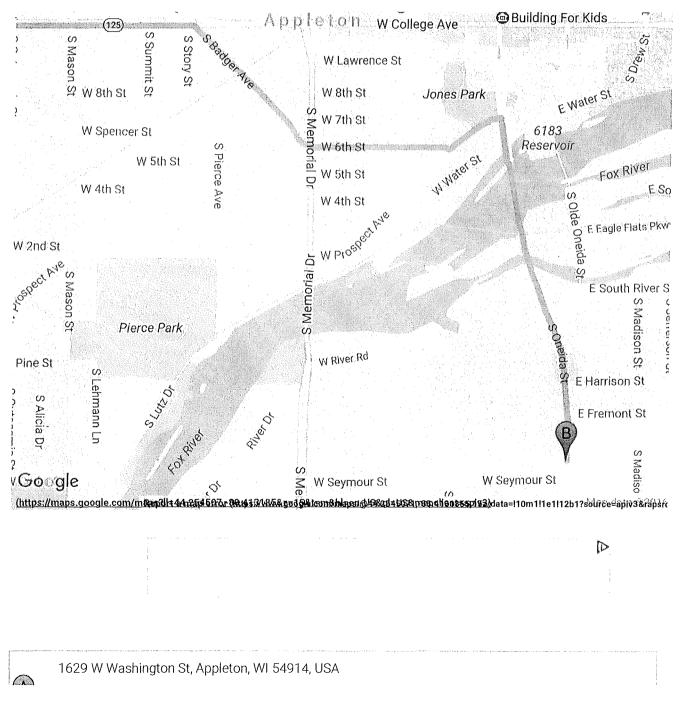
<u>US Hospital Finder (/)</u>™: Directions

From: 1629 W Washington St, Appleton, WI

To: St Elizabeth Hospital 1506 South Oneida Street Appleton, WI 54915-1397

PQRS survey from DSS

High response rates, experience, direction for improvement. Go to dssresearch.com



12/20/2016 10:08 AM

l of 2

APPENDIX G/QUALIFICATIONS

Ronald J. Anderson, P.G.

Professional Titles

- Senior Hydrogeologist
- Project Manager

Credentials

- Licensed Professional Geologist in Wisconsin
- Licensed Professional Geologist in Minnesota
- Recognized by the State of Wisconsin Department of Natural Resources (Chapter NR712) as a qualified Hydrogeologist
- · Certified by State of Wisconsin to conduct PECFA-funded LUST projects
- Certified tank closure site assessor (#41861) in Wisconsin
- Member of the Wisconsin Groundwater Association
- Member of the Minnesota Groundwater Association
- · Member of the Federation of Environmental Technologist, Inc.

Education

Includes a BA in Earth Science from the University of Minnesota-Duluth. Applicable courses successfully completed include Hydrogeology, Applied Hydrogeology, Environmental Geology, Geological Field Methods, Geology Field Camp, Geomorphology, Structural Geology, Stratigraphy/Tectonics, Mineralogy/Petrology, Glacial/Quaternary Geology, Geology of North America, Oceanography, General Chemistry, Organic Chemistry, and Environmental Conservation

Post-Graduate Education

Includes Personnel Protection and Safety, Conducting Comprehensive Environmental Property Assessments, Groundwater Flow and Well Hydraulics, Effective Techniques for Contaminated Groundwater Treatment, and numerous other continuing education classes and conferences.

Work Experience

Includes nine months with the Wisconsin Department of Natural Resources Leaking Underground Storage Tank Program regulating LUST sites and since June 1990, with METCO as a Hydrogeologist and Project Manager. Duties have included: managing, conducting, and reporting tank closure assessments; property assessment, LUST investigations; spill investigations; agricultural chemical investigations, dry cleaning chemical investigations, general geotechnical/environmental investigations; Geoprobe projects (soil, groundwater, soil gas sampling); drilling projects (soil boring and monitoring wells); and remedial projects. Since 1989, METCO has sampled/consulted over 1,465 environmental sites.

Jason T. Powell

Professional Title

Staff Scientist

Credentials

 Recognized by the State of Wisconsin Department of Natural Resources (Chapter NR712) as a qualified Scientist.

Education

Includes a BS in Groundwater Management from the University of Wisconsin- Stevens Point. Applicable courses successfully completed include Hydrogeology, Applied Hydrogeology, Environmental Geology, Hydrogeology-Groundwater Flow Modeling, Groundwater Management, Structural Geology, Mineralogy, Glacial Geology, Soils, Soil Physics, Hydrology, Geochemistry, Water Chemistry, Organic Chemistry, General Chemistry, Environmental Issues.

Post-Graduate Education

40-hour OSHA Hazardous Materials Safety Training course with 8-hour refresher course.

Work Experience

With METCO since May 1992 as a Geoprobe Assistant and Geoprobe Operator. In June 1995 to July 1996 as a Environmental Technician. In July 1996 as a Staff Scientist. Duties have included: LUST investigations; general geotechnical/environmental investigations; Geoprobe projects (soil, groundwater sampling); drilling projects (soil boring and monitoring wells); remedial projects (sampling, pilot tests, system operation/maintenance) and project management.

Eric J. Dahl

Professional Title

Hydrogeologist

Credentials

- Recognized by the State of Wisconsin Department of Natural Resources (Chapter NR712) as a qualified Hydrogeologist.
- Registered through the Wisconsin Department of Safety and Professional Services as a PECFA consultant (#823519).

Education

Includes B.S. in Geology from the University of Wisconsin-Eau Claire. Applicable courses successfully completed include Environmental Geology, Physical Hydrogeology, Chemical Hydrogeology, Computer Modeling in Hydrogeology, Aqueous Geochemistry, Field Geology I and II, Mineralogy and Petrology I and II, Sedimentology and Stratigraphy, Petroleum and Economic Geology, Earth Resources, Earth History, and Structural Geology.

Post-Graduate Education

40-hour OSHA Hazardous Materials Safety Training course with 8-hour refresher course.

Work Experience

With METCO since November 1999 as a Hydrogeologist. Duties have included: Site Investigations, Phase I and Phase II Environmental Site Assessments, Case Closure Requests/GIS Registry, Geoprobe projects (oversight, direction, and sampling), drilling projects/monitoring well installation (oversight, direction, and sampling), soil excavation projects (oversight, direction, and sampling), Geoprobe operation, and operation and maintenance of remedial systems.

Thomas P. Pignet, P.E.

Professional Titles

- Chemical Engineer
- Industrial Engineer

Credentials

Licensed Professional Engineer in Wisconsin

Education

Undergraduate: B.S. in Chemical Engineering from the University of Wisconsin. Applicable courses include the standard chemistry curriculum - basic, physical, organic, etc. - plus engineering transport phenomena, chemical unit operations (e.g. separations), fluid mechanics, etc.

Post-Graduate Education

Ph.D. in Chemical Engineering from the University of Minnesota - with applicable special training in absorption & catalysis; M.S. in Industrial Engineering from the University of Wisconsin - Milwaukee - with special emphasis on statistical techniques and data analysis. Applicable further training: continuing education, semester-length courses in [1] Understanding Environmental & Safety Regulation; [2] Hazardous & Toxic Waste Management; plus a number of 1-2 day workshops - Fire & Explosion Safety; Small Quantity Generations of Hazardous Waste.

Work Experience

Includes ten years as a research chemical engineer with a large chemical manufacturer; one year as process development engineer and demonstration-scale test analyst on a unique coal gasification project; ten years in association with UW-M, teaching and consulting to industry on energy efficiency, waste minimization and productivity improvement. One year working with a small engineering consulting firm on energy, environmental, and process improvement projects, including LUST Investigations and Remediations. With METCO since February 2000. Duties include Remedial Action Plan preparation, pilot test design and performance, remedial systems design and implementation, and general management of METCO's remedial projects.

Jon Jensen

Professional Title

Staff Scientist

Credentials

 Registered through the Wisconsin Department of Safety and Professional Services as a PECFA consultant (#1294924).

Education

Includes B.S. in Geography with and Environmental Science minor from University of Wisconsin – La Crosse: Applicable courses successfully completed include Interpretation of Aerial Photographs, Intro to GIS, Advanced Remote Sensing, Fundamentals of Cartography, Biogeography, and Conservation of Global Environments.

Work Experience

With METCO since July, 2014 as Staff Scientist. Duties include: soil and groundwater sampling, operation and maintenance of remedial systems, Geoprobe projects (oversight, direction, and sampling), site mapping, data reduction and analysis, and reporting.

Matthew C. Michalski

, i²

Professional Title

Hydrogeologist

Credentials

- Registered through the Wisconsin Department of Safety and Professional Services as a PECFA consultant (#1261443).
- Member of the Wisconsin Groundwater Association
- · Member of the Minnesota Groundwater Association
- Member of the National Groundwater Association
- · Member of the American Institute of Professional Geologist
- · Member of the Geological Society of America

Education

Includes B.S. in Geology with an emphasis in Hydrogeology and Water Chemistry from the University of Wisconsin-Eau Claire, completion of Western Michigan University's Hydrogeology Field Camp, a B.S. In Geography from the University of Wisconsin-La Crosse. Applicable courses successfully completed include Hydrogeology, Contaminant Hydrogeology, Aqueous Geochemistry, Geomorphology and Aerial Photograhy interpretation, Sedimentology and Stratigraphy, Structural Geology, Mineralogy and Petrology, Hazardous Waste Operation and Emergency Response, Surface Geophysics, Principles and Practices of Groundwater Sampling and Monitoring, Principles and Practices of Aquifer Testing, Principles of Well Drilling and Installation, Remediation Design and Implementation, Water Resources, Environmental Hazards and Land Use, and Advanced Map Design.

Post-Graduate Education

40-hour OSHA Hazardous Materials Safety Training course.

Work Experience

With METCO since May 2016 as a Hydrogeologist and from August 2012 to August 2014 as a Staff Scientist. Duties have included: soil and groundwater sampling, Site Investigations, Phase I and Phase II Environmental Site Assessments, Case Closure Requests/GIS Registry, Geoprobe projects (oversight, direction, and sampling), drilling projects/monitoring well installation (oversight, direction, and sampling), and operation and maintenance of remedial systems, site mapping, data reduction and analysis, and reporting.

Bryce Kujawa

Professional Title

Staff Scientist

Credentials

- Registered through the Wisconsin Department of Safety and Professional Services as a PECFA consultant (#17138).
- Member of the Geological Society of America

Education

Includes B.S. in Geology from the University of Wisconsin-Eau Claire. Applicable courses successfully completed include Hydrogeology, Contaminant Hydrogeology, Field Geology I and II, Mineralogy and Petrology I and II, Sedimentology and Stratigraphy, Petroleum and Economic Geology, Earth History, Physical Geology, Structural Geology, Computers in Geology, Geographic Informational Systems, Global Environmental Change, and General Chemistry.

Work Experience

With METCO since June, 2016 as Staff Scientist. Duties include: soil and groundwater sampling, operation and maintenance of remedial systems, Geoprobe projects (oversight, direction, and sampling), site mapping, data reduction and analysis, and reporting.

LIST OF ACRONYMS

AST - Aboveground Storage Tank

ASTM - American Society for Testing and Materials

Cd - Cadmium

DOT - Department of Transportation

DRO - Diesel Range Organics

ES - Enforcement Standards

gpm - gallons per minute

GRO - Gasoline Range Organics

HNU - brand name for Photoionization Detector

ID - inside-diameter

LAST - Leaking Aboveground Storage Tank

LUST - Leaking Underground Storage Tank

MSL - Mean Sea Level

MTBE - Methyl-tert-butyl ether

MW - Monitoring Well

NIOSH - National Institute for Occupational Safety & Health

NR - Natural Resources

OD - outside-diameter

PAH - Polynuclear Aromatic Hydrocarbons

PAL - Preventive Action Limits

Pb - Lead

PECFA - Petroleum Environmental Cleanup Fund

PID - Photoionization Detector

POTW - Publicly Owned Treatment Works

ppb ug/kg - parts per billion

ppm mg/kg - parts per million

psi - pounds per square inch

PVC - Polyvinyl Chloride

PVOC - Petroleum Volatile Organic Compounds

RAP - Remedial Action Plan

scfm - standard cubic feet per minute

SVE - Soil Vapor Extraction

USCS - Unified Soil Classification System

USGS - United States Geological Survey

UST - Underground Storage Tank

VOC - Volatile Organic Compounds

WDNR - Wisconsin Department of Natural Resources

WPDES - Wisconsin Pollutant Discharge Elimination System

Environmental Consulting, Fuel System Design, Installation and Service Page 18