Bureau of Land 1021 North Grand Avenue East P.O. Box 19276 Springfield, IL 62794-9276

IEPA/BOL/03-014

Nonhazardous Solid Waste Management and Landfill Capacity in Illinois



2002 Annual Report

- Waste disposed in landfills, 2000-2002
- Specification pages for 57 landfills, 99 transfer stations and 54 compost sites
- Waste handled by transfer stations, 2000-2002

- **Topics Covered**
- Remaining disposal capacity as of Jan. 1, 2002 and Jan. 1, 2003
- Waste generated and recycled, 2002
- Waste composted, 2000-2002

Nonhazardous Solid Waste Management And Landfill Capacity In Illinois: 2002

Reporting period for waste disposal: Jan. 1 to Dec. 31, 2002 Reporting date for landfill capacity: Jan. 1, 2003

This report has been prepared for the Governor of the State of Illinois and the General Assembly in accordance with Section 4 of the Illinois Solid Waste Management Act.

Illinois Environmental Protection Agency
Bureau of Land
Division of Land Pollution Control
Waste Reduction and Compliance Section

1021 North Grand Avenue East P.O. Box 19276 Springfield, IL 62794-9276 This page left intentionally blank

Additional Information and Acknowledgements

How to Obtain Additional Information

To learn more about municipal solid waste landfills, transfer stations or compost facilities in Illinois, please call 217-785-8604, or write to:

Illinois Environmental Protection Agency Division of Land Pollution Control Bureau of Land Waste Reduction and Compliance Section P.O. Box 19276 Springfield, IL 62794-9276

Our Internet address is http://www.epa.state.il.us

When using courier services (UPS, Airborne, etc.), please use the following street address and zip code:

1021 North Grand Avenue East Springfield, IL 62702

Acknowledgements

This document is produced by the Illinois Environmental Protection Agency, Renee Cipriano, Director, and is published by the Agency's Office of Public Information, Dennis McMurray, Manager. Primary Editor was Ellen Robinson of the Waste Reduction and Compliance Section.

The report is printed in the Agency's print shop. Many thanks to Tom Davis and Rusty Downs who provided publishing advice to the Primary Editor. Gary Steele provided editing. Excellent typing and design was provided by Judy Brubaker, the Section's clerical support. Photos were chosen by David Gambach, Ellen Robinson, Gary Steele and Robert Wiatrolik. Full length, foldout State of Illinois and Chicago Metropolitan area maps using GIS software, were designed by Ted Prescott.

Illinois EPA Bureau of Land personnel contributed their time and expertise to the development of this publication. Computer data calculation was provided by Darrel Watkins, ensuring better data accuracy throughout the report. Assistance with compost site permitting and inspecting was provided by Gary Cima and Gary Steele. Neelu Reddy and Jody Kershaw of the Remedial Project Management Section provided information about our abandoned landfill program. Jim Moore explained closure procedures for landfills.

The Agency also wishes to thank the 18 delegated counties, plus Ambraw Valley Solid Waste Agency and the City of Chicago who inspect and have first-hand knowledge of approximately 50 percent of the landfills, transfer stations and compost sites covered in this report. Our seven regional offices and their regional managers are responsible for inspecting all Agency-permitted pollution control facilities.

Photo Credits

Cover Photo: Photo of Livingston Landfill, Pontiac, provided by Michael Friend, R. Russell and Associates,

Pontiac and edited by Barbara Nowack of Andrews Environmental Engineering, Springfield

Region 1: Photo of Onyx Orchard Hills, Davis Junction, provided by Joy Bliton, Inspector, Ogle County

Solid Waste Management Department, Oregon

Region 2: Photo of McHenry County Sanitary Landfill, Crystal Lake, taken by Thomas Rivera,

Environmental Protection Specialist, Illinois Environmental Protection Agency, DesPlaines

Regional Office

Region 3: Photo of Peoria City/County Landfill #2, Brimfield, by John Tripses, Regional Manager, Illinois

Environmental Protection Agency, Peoria Regional Office

Region 4: Photo of Landfill 33 Ltd., Effingham, by Deanna Carlock, Environmental Protection Specialist,

Illinois Environmental Protection Agency, Champaign Regional Office

Region 5: Photo of Litchfield-Hillsboro Landfill, Litchfield, by Bill Gonet, Inspector, Montgomery County

Coordinated Services Office, Hillsboro

Region 6: Photo of Milam RDF, East St. Louis, by Chuck Schaeffer, Environmental Protection Program

Specialist, St. Clair County Health Department, Belleville

Region 7: Photo of Southern Illinois Regional Landfill, DeSoto, by Bart Hagston, Solid Waste Coordinator,

Jackson County Health Department, Murphysboro

Landfills

Appendices A-D: Photo of Laraway Recycling and Disposal Facility, Elwood, by David Hartke, Environmental

Enforcement Officer, Will County Land Use Department, Waste Services Division, Joliet

Transfer Stations

Appendices E-G: Photo of Marion Transfer Station, Marion, by Sheila Williams, Environmental Protection

Specialist, Illinois Environmental Protection Agency, Marion Regional Office

Compost Sites

Appendices H-J: Photo of Land and Lake #5 Compost Facility, Deerfield, by Ralph Pergams, Environmental

Protection Specialist, Lake County Health Department and Community Health Center,

Waukegan

Solid Waste Planning & Recycling

Appendices K-M: Photo of ribbon cutting at new "Recycled" Playground at Holy Family School, Granite City, by

Ann Linenfelser, Recycling Education Coordinator, Madison County Planning & Development

Department, Edwardsville

Preface

Ithough the capacity remaining in Illinois landfills declined slightly, the available space is still adequate and should serve our citizens for at least another 13 years. In this, the Agency's 16th annual report on landfill disposal and available landfill capacity in Illinois, we report to you not only the remaining capacity, but many other useful facts about landfills and pollution control facilities throughout the state.

Since its inception in 1970, the Illinois EPA has overseen the development and operation of a productive system of modern sanitary landfills. The Agency continues to ensure that these facilities meet the strictest disposal standards in history, and that they are engineered to be fully protective of human health and the environment, especially where it concerns any possibility of groundwater contamination.

In 2002, the number of active landfills in Illinois accepting waste was 51. Regional capacity, however, varied tremendously. The Chicago Metropolitan Region had only five years of landfill capacity remaining at the end of 2002 and Region 3, which includes Peoria and the Quad Cities, had about 44 remaining years.

New capacity is available in Southern Illinois at West End Disposal Facility, which opened for business in late 200 2. Some remaining landfills (Landfill 33, Effingham and ERC/Coles County Landfill, Charleston) constructed expansions in 2002; in both cases there was sufficient acreage available through previous local siting approval. Roxana Landfill Authority, Roxana and Southern Illinois Regional Landfill, DeSoto opened new cells, areas or phases for waste disposal.

In 2002, there were additionally 86 active transfer stations and 40 active compost facilities to help manage the waste generated in Illinois.

The State of Illinois, seeking to avoid potential crises, asked all Illinois counties to adopt and update at the five, ten and fifteen year point well-conceived plans to accommodate their future waste disposal needs.

Additionally, the Illinois EPA's seven regional offices and 18 counties, the Ambraw Valley Solid Waste Agency and the City of Chicago have been delegated the authority to inspect landfills, transfer stations and compost sites in their jurisdictions, providing a needed service to the citizens of Illinois.

The Illinois EPA hopes you will find this information useful and instructive and welcomes your comments and suggestions as to how it may be improved.

Renee Cipriano
Director
Illinois EPA



How to Use Illinois EPA's Landfill Capacity Report

Nonhazardous Solid Waste Management and Landfill Capacity in Illinois is Illinois EPA's annual report describing the management of nonhazardous municipal solid waste by the State's solid waste landfills, transfer stations and compost facilities. The report is divided into sections representing Illinois EPA's administrative regions. Region 1 includes Northwestern Illinois counties; Region 2 includes Chicago Metropolitan counties; Region 3 includes Peoria/Quad Cities area counties; Region 4 includes East Central Illinois counties; Region 5 includes West Central Illinois counties; Region 6 includes Metropolitan East St. Louis area counties; and Region 7 includes Southern Illinois counties.



Each regional section includes newly designed specification pages describing the chief physical characteristics of each landfill.

Provided are: its location and hours of operation, tipping fee, quantities of wastes received for the last three years, the landfill's certified remaining capacity (in gate cubic yards) for the last two reporting dates, solid waste management fees paid in 2002, the Agency regional field office or delegated local authority that inspects the facility, and the name, address and phone number of the landfill's owner and operator. Similar but scaled down specification pages are included for each transfer station. In all, this report includes details of 57 landfills, 99 transfer stations and 54 compost facilities. Those sites included accepted some waste in 2000, 2001 and/or 2002.

Landfill details are found in Appendices A through D; transfer station details are found in Appendices E through G; landscape waste compost facility information is found in Appendices H through J; the contact list for local (county) solid waste planning and recycling coordinators is found in Appendix K; in Appendix L information is found about updated local (county) solid waste plans; and found in Appendix M is information about local municipal waste generation and recycling.

Additionally, this 16th edition of the report contains a state map designed with GIS software showing locations of Illinois landfills. A Chicago Metropolitan area map also shows the locations of transfer stations in addition to the location of landfills.



Contents

Additional Information and Acknowledgements	iii
Photo Credits	iv
Preface	ν
How to Use Illinois EPA's Landfill Capacity Report	vi
Tables	viii
Executive Summary	xi
Introduction	1
Maps	17
Region One: Northwestern Illinois	R1.1
Region Two: Chicago Metropolitan	R2.1
Region Three: Peoria/Quad Cities	R3.1
Region Four: East Central Illinois	R4.1
Region Five: West Central Illinois	R5.1
Region Six: Metropolitan East St. Louis	R6.1
Region Seven: Southern Illinois	R7.1
Appendix A: Solid Waste Landfill's Owners and Operators: Alphabetic by Facility	A1
Appendix B: Solid Waste Landfill's Owners and Operators: Alphabetic by County	B1
Appendix C: Solid Waste Landfills Ranked by Wastes Received: 2002	C1
Appendix D: Solid Waste Landfills Ranked by Remaining Capacities; as of Jan. 1, 2003	D1
Appendix E: Solid Waste Transfer Station Owners and Operators: Alphabetic by Facility	E1
Appendix F: Solid Waste Transfer Station Owners and Operators: Alphabetic by County	F1
Appendix G: Solid Waste Transfer Stations Ranked by Wastes Received: 2002	G1
Appendix H: Landscape Waste Compost Facility Owners and Operators: Alphabetic by Facility	H1
Appendix I: Landscape Waste Compost Facility Owners and Operators: Alphabetic by County	11
Appendix J: Landscape Waste Compost Facilities Ranked by Wastes Received: 2002	J1
Appendix K: Contact List for Solid Waste Planning and Recycling: Alphabetic by County	K1
Appendix L: Adoption Dates and Updates of Solid Waste Management Plans: Alphabetic by County	L1
Appendix M: Municipal Waste Generation and Recycling: Alphabetic by County	M1

Maps and Tables

USA's Top Waste Management Companies: 2002	2
National Figures for 2001 Reported by USEPA	4
State of Origin of Wastes Received at Illinois Landfills in 2002	5
Illinois Landfills: Wastes Accepted in 2002 Versus 2001	5
Illinois Landfills: Remaining Capacities Jan. 1, 2003 Versus Jan. 1, 2002	6
Wastes Disposed and Landfill Capacity Per Capita; Landfill Life Expectancy	6
New Facilities Permitted to be Developed or Constructed	7
Statewide Landfill Capacity Is Abundant Despite Same Number of Facilities	7
Municipal Waste Management in Illinois: 2002	8
Municipal Wastes Generated & Recycled	9
Compost Facilities: Wastes Handled 2002	10
Transfer Stations: Wastes Handled 2002	11
Local Agencies Delegated to Inspect Pollution Control Facilities for the Illinois EPA (map)	17
Illinois Landfills, 2002 (map)	19
Landfills: Active, Closed, Under Development in 2002 (map)	21
Landfills Receiving Waste from Other States in 2002 (map)	23
Illinois Environmental Protection Agency Administrative Regions (map)	25
Region One: Landfills and Transfer Stations in 2002 (map depicting capacity gains or losses)	R1.1
Region One: Landfills: Wastes Accepted 2002; Remaining Capacities Jan. 1, 2003	R1.2
Region One: Transfer Stations: Wastes Handled 2002	R1.3
Region One: Compost Facilities: Wastes Accepted 2002	R1.4
Region One: Municipal Wastes Recycled	R1.4
Region Two: Chicago Metro Area Landfills and Transfer Stations 2002 (map)	R2.0
Region Two: Landfills and Transfer Stations in 2002 (map depicting capacity gains or losses)	R2.3
Region Two: Landfills: Wastes Accepted 2002; Remaining Capacities Jan. 1, 2003	R2.4
Region Two: Solid Waste Statistics	R2.4
Region Two: Transfer Stations: Wastes Handled 2002	R2.6
Region Two: Compost Facilities: Wastes Accepted 2002	R2.7
Region Two: Cook County's Inactive Compost Sites	R2.7
Region Two: Municipal Wastes Recycled	R2.8
Region Three: Landfills and Transfer Stations in 2002 (map depicting capacity gains or losses)	R3.1
Region Three: Landfills: Wastes Accepted 2002; Remaining Capacities Jan. 1, 2003	R3.2
Region Three: Transfer Stations: Wastes Handled 2002	R3.3
Region Three: Compost Facilities: Wastes Accepted 2002	R3.4
Region Three: Municipal Wastes Recycled	R3.4
Region Four: Landfills and Transfer Stations in 2002 (map depicting capacity gains or losses)	R4.1
Region Four: Landfills: Wastes Accepted 2002; Remaining Capacities Jan. 1, 2003	R4.2
Region Four: Transfer Stations: Wastes Handled 2002	R4.3
Region Four: Compost Facilities: Wastes Accepted 2002	R4.3
Region Four: Municipal Wastes Recycled	R4.4

Tables

Region Five: Landfills and Transfer Stations in 2002 (map depicting capacity gains or losses)	R5.1
Region Five: Landfills: Wastes Accepted 2002; Remaining Capacities Jan. 1, 2003	R5.2
Region Five: Transfer Stations: Wastes Handled 2002	R5.3
Region Five: Compost Facilities: Wastes Accepted 2002	R5.3
Region Five: Municipal Wastes Recycled	R5.4
Region Six: Landfills and Transfer Stations in 2002 (map depicting capacity gains or losses)	R6.1
Region Six: Landfills: Wastes Accepted 2002; Remaining Capacities Jan. 1, 2003	R6.2
Region Six: Transfer Stations: Wastes Handled 2002	R6.3
Region Six: Compost Facilities: Wastes Accepted 2002	R6.4
Region Six: Municipal Wastes Recycled	R6.4
Region Seven: Landfills and Transfer Stations in 2002 (map depicting capacity gains or losses)	R7.1
Region Seven: Landfills: Wastes Accepted 2002; Remaining Capacities Jan. 1, 2003	R7.2
Region Seven: Transfer Stations: Wastes Handled 2002	R7.3
Region Seven: Compost Facilities: Wastes Accepted 2002	R7.3
Region Seven: Municipal Wastes Recycled	R7.4

Executive Summary

HIS IS THE ILLINOIS EPA'S 16TH ANNUAL REPORT describing the management of nonhazardous municipal solid waste by the state's solid waste landfills, transfer stations and compost facilities.

The report is divided into sections representing Illinois EPA administrative regions. Each regional section includes specification pages describing the chief physical characteristics of each landfill.

Provided in this report are each facility's location and hours of operation, tipping fee, quantities of wastes received for the last three years (2000, 2001 and 2002), in both gate cubic yards and gate tons; the landfill's certified remaining capacity for the last two reporting dates Jan. 1, 2003 and Jan. 1, 2002, in gate cubic yards; solid waste management fees paid to the State in 2002; the Agency Regional office or delegated local authority that inspects the facility; and the name, address and phone number of the landfill's owner and operator.

Similar but scaled down specification pages are included for each transfer station and compost facility. In all, this report includes details of 57 landfills, 99 transfer stations and 54 compost facilities. Any landfill, transfer station or compost site that accepted waste in 2000, 2001 and/or 2002 is included in the report. The list of active pollution control facilities during 2002 includes 51 landfills, 86 transfer stations and 40 compost sites.

Illinois municipal solid waste landfills are required to report to the Illinois EPA the quantities of solid waste they receive each year, and to calculate and report the amount of remaining capacity on the first day of the following year.

During 2002, 51 landfills reported receiving a total of 54.6 million gate cubic yards almost (16.6 million gate tons) of waste. This volume was two million gate cubic yards more than the total received during 2001, a 3.8 percent increase.

As of January 1, 2003, 51 landfills reported having a combined remaining capacity of 700.9 million gate cubic yards (almost 212.4 million tons), or 16.8 million gate cubic yards less than on January 1, 2002, a slight reduction of 2.3 percent.

Dividing wastes disposed during 2002 by capacity remaining on January 1, 2003, indicates an overall landfill life expectancy in Illinois of 13 years, at 2002 disposal rates and barring capacity adjustments.

Areas to watch and monitor are the Chicago Metropolitan Area and East Central Illinois area with five and six years of capacity remaining.

Introduction

Nonhazardous Solid Waste Management And Landfill Capacity

2002

UNICIPAL SOLID WASTE IS THE TERM USED TO DESCRIBE the garbage discarded by America's households, stores, offices, factories, restaurants, schools and other institutions. "Discarded" most often in Illinois means disposed of in Agency-permitted landfills. Waste is also handled through other alternative means of solid waste management: recycling and composting, after it is collected.

The U.S. EPA's *Municipal Solid Waste in the United States: 2000 Facts & Figures* says that nationwide 55.3 percent of solid waste was landfilled, 30.1 percent was recycled or composted and 14.5 percent was incinerated. National figures for 2002 were not yet published when this report was printed.

In 2002, Illinois landfills accepted more than 54.7 million gate cubic yards of solid waste. Most Illinois waste was discarded in landfills within our borders. Wastes entering or leaving Illinois are not believed to noticeably affect this equation. Of all solid waste landfilled in Illinois in 2002, 10 percent, or about 5.8 million cubic yards or 1.8 million tons, came from 12 other states. We know this because Illinois landfills have reported these quantities to the Illinois EPA since 1992. However, waste haulers are not required to report how much Illinois waste they transport to landfills in other states or from which counties in Illinois waste is transported. Some local solid waste coordinators may have this information. Their contact information is found in Appendix K, of this report.

Almost 25 percent of municipal waste is recycled

Much of Illinois is rural and far from recycling markets. However, most local governments have attempted to continue recycling education efforts, and to collect recycling data from haulers as a necessary public service.

Local recycling coordinators in Illinois claim that 5.1 million tons of municipal waste were recycled in 2002. Total municipal waste generated is 22.1 million tons. Dividing the amount recycled (5.1 million tons) by the amount generated 22.1 million tons equals a 24.9 percent recycling rate.

Most of the counties in Chicago Metropolitan area voluntarily report recycling and waste generation figures annually. In this area, there are adequate recycling markets and public interest and recycling is high. In general, the most populated areas of the State voluntarily report waste generation and recycling data annually to the Illinois EPA.

What's happening in the solid waste industry in Illinois?

- 51 active landfills in 2002, most with larger capacities
- In Southern Illinois, one new landfill is open, one is under development, and two plan to expand
- Five years ago, the consolidation of waste management companies resulted in many changes in ownership and operation of Illinois landfills
- Continued private ownership and operation of Illinois' landfills
- Transfer of waste out of metropolitan Chicago area into adjacent states, and to north and central Illinois counties continues
- More siting of transfer stations in Chicagoland suburbs and elsewhere in Illinois



2002 Annual Report

Waste disposed in landfills, 2000-2002 (in gate cubic yards and in gate tons)

Remaining disposal capacity as of Jan. 1, 2002 and Jan. 1, 2003 (in gate cubic yards)

 Specification pages for 57 landfills, 99 transfer stations and 54 compost sites

Waste generated and recycled, 2002 (in tons)

■ Waste handled by transfer stations, 2000-2002 (in tons)

Waste composted, 2000-2002 (in tons)

Topics Covered

Burn Barrels - Your Questions Answered

Illinois EPA participates in the Great Lakes Bi-national Toxic Strategy efforts. Numerous emission sources were evaluated, including uncontrolled combustion of household waste in burn barrels. A study done for Two Rivers Regional Council, Quincy, by Patrick Engineering in June 1994, discovered that approximately 550 tons of household waste is burned each day, resulting in over 5,000 tons of emissions annually.

Low temperature burning, such as that in burn barrels is the last significant quantifiable source of dioxin into the Great Lakes. Additionally, ash contaminated with a variety of metals and semi-volatile organic compounds creates a potential for land and water pollution.

In partnership with USEPA, Illinois has developed a fact sheet to help educate residents who continue to utilize this method of disposal. The brochure, entitled "Burn Barrels - Your Questions Answered" explains the potential for adverse health effects from the practice of backyard burning. It is available on our web site www.epa. state.il.us/community-relations/fact-sheets.html. •

No municipal waste incinerated in 2002 at permitted facilities

In the year 2000, a small amount of suburban Chicago's waste was incinerated at Robbins Resource Recovery Facility. Because this site closed in November 2000 for business reasons, it was no longer available as an option for solid waste disposal in 2001 or 2002.

Ownership and operation of Illinois landfills

Demands for capital and increasing technology requirements are among the reasons for the increasing privatization of the solid waste industry. Of the 51 active landfills profiled in this report that accepted waste for disposal, 44 (86 percent) are privately owned and 47 (92 percent) are privately operated. Eight are owned and five are operated by city or county governments.

USA's Top Waste Management Companies: 2002

	WMI ¹	AW^2	Republic ³	Onyx/ Superior ⁴	Totals
Number of Waste Collection Companies	435	340	2	49	966
Number of Active Landfills	293	169	56	26	544
Number of Transfer Stations	346	175	90	30 ⁵	641
Number of Waste to Energy Facilities	16	0	0	0	16
Number of Recycling Companies Rankings:	146	66	33	21 ⁵	266

Rankings:

- Waste Management Inc. (WMI) reports \$11.14 billion in 2002 revenue, covers 48 states, Canada and Puerto Rico
- Allied Waste Industries (AW) reports \$5.517 billion as of Dec. 31, 2002 revenue, covers 39 states
- ³ Republic Services (Republic) reports \$2,365.1 million in revenue as of Dec. 31, 2002, covers 22 states
- ⁴ Onyx/Superior covers 11 states, Bahamas and Mexico.
- ⁵ Data not confirmed.

Source: Company Annual Reports and Web Sites

Material Bans

Some material is banned from disposal in Illinois landfills. The type of material banned is indicated below and the date of its legislative ban is noted.

Landscape waste: July 1, 1990 Whole used tires: Jan. 1, 1995
Lead acid batteries: Sept. 1, 1990 Used motor oil: July 1, 1996
White goods components: July 1, 1994

Landfill operators and owners are responsible for ensuring that the wastes mentioned above are not accepted at their facilities. Inspectors from the Agency and/or delegated agencies check the landfills log sheets that indicate items not accepted at the gate, and were returned to the generator or transporter.

About \$1 million per acre

Developing a landfill requires enormous investments in land and equipment totaling millions of dollars, plus engineering expenses, fees to state and local governments, taxes, normal operating costs and additional millions set aside for post-closure care. One industry rule of thumb says it takes about \$1 million per acre to design, build, permit, operate and conduct post-closure care at a landfill today. Patrick Engineering Inc., Springfield, designed plans for several counties in Illinois in 1994, which included landfill economic studies, describing costs necessary to build 100 tons per day (TPD), 500 TPD and 1,000 TPD landfills.

These costs included pre-development stage, site development, site operation, closure costs, post-closure costs and financing issues.

Landfills are developed cell by cell

Landfills are divided into sections called cells, which are developed as needed, filled systematically so that specific loads of waste can be located weeks or months later, and covered with soil or other materials to prevent the spread of odors and vermin.

Trucks arriving at a landfill are inspected for prohibited nonhazardous wastes (Illinois bans landfilling of liquids, motor oil, whole tires and landscape wastes) and for hazardous wastes. Loads are weighed and details about them are recorded. They are then taken to the exposed portion of the active cell, which is known as the working face.

Trucks empty their loads at the working face, where specially modified bulldozers spread and compact the waste, crushing it to eliminate air pockets and squeezing it into the smallest space possible.

During 2002, 51 Illinois landfills reported receiving a total of 54.6 million gate cubic yards (16.6 million gate tons) of solid waste. A ranking of these facilities (Appendix C) finds the top five landfills received 47.1 percent of waste received in Illinois. This unequal distribution of waste creates a large difference between an *average* landfill, which would have accepted almost 1.1 million gate cubic yards (about 324.7 thousand gate tons) of waste and a *median* landfill, which would have received about 517.1 thousand gate cubic yards (almost 156.7 thousand gate tons).

Closings cut capacity

Two landfills closed their gates between 2000 and 2002. They were: Region 2: CDT Landfill (June 9, 2000) and Wheatland Prairie RDF (June 18, 2001).

Landfills projecting closure dates prior to the end of 2003 are as follows: Region 1: Freeport Municipal Landfill #4 (ceased accepting waste in April 2003); Region 3: Streator Area Landfill #3 (expansion under review); Region 6: South Chain of Rocks RDF (still open as of September 2003); and in Region 7: Saline County Landfill (temporarily closed).

Delegated Inspection Program

The Illinois EPA has delegated inspection authority to 18 county agencies, the Ambraw Valley Solid Waste Agency and Chicago. This program takes advantage of additional staff resources at the local level.

Delegation agreements authorize these agencies to conduct many of the duties that would otherwise be performed by an Illinois EPA field office: investigating suspected violations of land pollution laws and reports of open dumping, and inspecting landfills, transfer stations and compost facilities permitted through the Agency's Bureau of Land. Inspections can also include industrial landfills and monofills (private facilities that do not accept municipal solid waste).

Thousands of inspections of pollution control facilities and other sites were completed by delegated agencies during 2002. These efforts at the local level stimulate the regulated community to take all necessary steps to comply with environmental regulations. Also, prompt response by local authorities does much to curtail open dumping, unfortunately still a common practice throughout Illinois.

In 2003, a team of county and Agency staff developed a solid waste inspection training manual for its field operations personnel at the Agency's regional offices and for our delegated partners.

Average Illinois Landfill, 2002

Waste Disposed

1.1 million gate cu. yds. (324.7 thousand gate tons)

Capacity Available

13.7 million gate cu. yds. (4.2 million gate tons)

Gate Cubic Yards and Tons

Illinois landfills are required to report to the Illinois EPA the quantities of waste received during each calendar year. They must also calculate how much capacity remains available for future waste disposal.

These figures are submitted to the Agency in "gate cubic yards", or the volume of waste entering the landfill's gate. Remaining capacities are expressed as *certified* gate cubic yards, meaning that the calculations have been certified as true and accurate by a licensed professional engineer. These numbers are found in the landfill specification pages in each regional section of this report.

The term "in-place cubic yards" is used to indicate wastes that have been compressed to a half or a third or a quarter of their original volume, depending on the degree of compaction achieved by the landfill.

Gate cubic yards can be difficult to visualize. To aid the reader, we have divided gate cubic yards by an industry standard of 3.3 to achieve approximate tons. In other words **3.3 gate cubic yards = one ton.**

Acronyms Used in this Report					
AKA	Also known as				
CS	Compost site				
LF	Landfill				
LSW	Landscape waste				
MRRF	Material Recycling and Recovery Facility				
PPD/PCD	Pounds per person per day/Pounds per capita per day				
RDF	Recycling and Disposal Facility				
TPD	Tons per day				
TPY	Tons per year				
TS	Transfer station				

Landfills seek to expand

One landfill in Region Four: ERC Coles County Landfill, Charleston, increased its permitted disposal areas in 2002. Streator Area Landfill #3, Streator and Saline County Landfill, Harrisburg plan to expand their disposal areas in the near future.

Additional capacity at Sangamon Valley Landfill in Region Five was unavailable in 2002, but by July 2003 the new owner remedied the site's environmental issues and the Illinois EPA permitted it to re-open, but reduced its capacity.

Southern Illinois Regional Landfill, DeSoto, also has a permit application under review to expand.

USEPA's MSW Report, 2000

National solid waste data are available in the report Municipal Solid Waste in the United States: 2000 Facts & Figures, published June 2002. To get a copy, contact USEPA at www.epa.gov/osw and search by report number EPA530-S-02-001. This report contains information about waste generation and categorizes the municipal solid waste stream by waste type. The executive summary is abstracted below.

National	Figures for 2000	Reported by USEI	PA 1
Number of municipal solid waste landfills	s in the USA	1,967	
Average number of landfills per state		39	
	Million Tons	Percent	PPD ²
Waste generated	231.9		4.5
Waste recycled and composted	69.9		
Waste recycled	53.4	30.1	
Waste composted	16.5		
Waste landfilled and combusted	162.0	70	
Waste landfilled	128.3	55.3	
Waste combusted	33.7	14.5	

Source: Municipal Solid Waste in the United States: 2000 Facts & Figures, USEPA Office of Solid Waste and Emergency Response, June 2002
 PPD = Pounds Per Person Per Day

Waste imported and exported in 2002

Perhaps even more revealing state data show in the table on bottom of the next page, views of waste disposal and landfill capacities on a per capita basis. Chicago Metropolitan Region has lowest remaining capacity per capita. There is a moratorium against landfills within Chicago's city limits and land prices are high. Waste generated in a highly populated Chicago Metropolitan area, then becomes a state-wide problem.

Siting of new landfills or expansion of existing landfills in Northwest and Central Illinois might help alleviate this situation. Land pricing is more reasonable in these areas. Transfer of waste from the Chicago metropolitan area might also occur to other states (Wisconsin and Indiana).

Indiana Department of Environmental Management, Indianapolis reported in its "2002 Summary of Indiana Solid Waste Facility Data" that 88 percent of waste imports come from 29 Illinois counties. Almost 1.4 million tons of Illinois waste were imported into Indiana in 2002. Illinois waste was sent to 14 landfills in 12 Indiana counties for disposal: Fulton, Greene, Hendricks, Lake, LaPorte, Newton, Pike, Putnam, Vanderburgh, Vermilion, Vigo and White.

Cook County, Illinois (County Seat, Chicago) sent to Indiana almost 1.2 million tons of waste in 2002.

Any limits to out-of-state waste disposal in other states, or capacity shortages, would put pressure on the Chicago Metropolitan areas waste management systems and could cause a local shortage in landfill disposal capacity.

The tonnage of waste from Indiana counties that was sent to Illinois landfills in 2002 totaled 144,585 tons. Indiana's waste was managed by 14 Illinois landfills, located mostly in East Central Illinois.

State of Origin of Wastes Received at Illinois Landfills in 2002¹

Ten percent of all solid waste landfilled in Illinois in 2002 is 5.8 million gate cubic yards (1.8 million tons), which came from out-of-state. However, waste haulers do not report how much Illinois waste they transport to landfills in other states or from which counties in Illinois waste is transported.

Most importing states are neighbors to Illinois and share its borders.

State of Origin	Percent
Missouri	78.5%
Iowa	15.1%
Indiana	2.4%
Kentucky	< 1%
Wisconsin	3.4%
Other States ²	< 1%
Total	100%

- ¹ Twenty-six (26) Illinois landfills accepted waste from 12 other states in 2002.
- ² Arkansas, Georgia, Kansas, Michigan, Minnesota, Nebraska and Tennessee

Illinois Landfills: Waste Accepted in 2002 Versus 2001

	Landfills Accepting Waste	Waste Acce	pted. Gate Cu. Yds.	Yearly Ch	nange	2002 Waste Share of
Region	2002 ¹	2002 ²	2001 ³	Cu. Yds.	Percent	State Total
One: Northwestern Illinois	8	11,221,557	10,512,138	+ 709,419	+ 6.7	20.5
Two: Chicago Metropolitan	11	13,970,429	13,840,199	+ 130,230	+ .9	25.6
Three: Peoria/Quad Cities	8	4,036,121	4,357,297	- 321,176	- 7.4	7.4
Four: East Central Illinois	9	13,811,429	13,959,055	- 147,626	- 1.1	25.3
Five: West Central Illinois	4	1,747,874	1,778,379	- 30,505	- 1.7	3.2
Six: Metropolitan East St. Louis	6	8,168,149	6,212,813	+ 1,955,336	+ 31.5	14.9
Seven: Southern Illinois	5	1,694,507	1,989,841	- 295,334	- 14.8	3.1
Totals	51	54,650,066	52,649,722	+ 2,000,344	+ 3.8	100

¹ Includes facilities that accepted municipal waste for less than one full year.

² Includes 5,800,977 cubic yards of out-of-state waste (10% of state total) ac cepted by 26 Illinois landfills during 2002.

Includes 4,755,198 cubic yards of out-of-state waste (9% of state total) accepted by 30 Illinois landfills during 2001.

Illinois Landfills: Remaining Capacities Jan. 1, 2003 Versus Jan. 1, 2002

	Landfills Reporting	Donostod Conor	situs Cata Cu. Vala	Vaculty Cha		Capacity
Region	Capacity 1-1-03	1-1-03	ity, Gate Cu. Yds 1-1-02	Yearly Cha Gate Cu. Yds.	nge Percent	Share of State Total
One: Northwestern Illinois	8	158,998,000	161,914,000	- 2,916,000	- 1.8	22.7
Two: Chicago Metropolitan	11	74,231,000	85,975,000	- 11,744,000	- 13.7	10.6
Three: Peoria/Quad Cities	8	177,195,000	180,064,000	- 2,869,000	- 1.6	25.3
Four: East Central Illinois	9	80,712,000	92,246,000	- 11,534,000	- 12.5	11.5
Five: West Central Illinois 1	4	51,499,000	57,615,000	- 6,116,000	- 10.6	7.3
Six: Metropolitan East St. Louis	6	112,470,000	116,191,000	- 3,721,000	- 3.2	16.0
Seven: Southern Illinois	5	45,794,000	23,711,000	+ 22,083,000	+ 93.1	6.5
Totals	51	700,899,000	717,331,000	- 16,817,000	- 2.3	100

¹ Includes capacity at one inactive facility: Sangamon Valley Landfill which re-opened in July 2003.

Southern Illinois Capacity up 93% in 2002

The large increase in capacity of 93.1 percent in Region Seven, Southern Illinois, is caused by the opening of West End Disposal Facility, Thompsonville. Perry Ridge Landfill in DuQuoin (Perry County) shall also be operating in the near future. Saline County Landfill and Southern Illinois Regional Landfill also plan to expand in the near future, if permitted to do so by Illinois EPA. Marion Ridge, a new landfill proposed in Williamson County has a permit application under review.

Capacity decreases documented on Jan. 1, 2003

In a year that brought a 2.3 percent decline in landfill capacity, 42 of 51 Illinois landfills had less waste disposed in 2002 compared to 2001. Capacity was reduced under new owners at one landfill by permit action.

The table below compares landfill remaining capacities in "snapshots" taken Jan. 1, 2002, and Jan. 1, 2003. Total capacity dropped 16.8 million gate cubic yards from 2001 to 2002. New cells, areas, or phases opened at two landfills in 2002.

In Southern Illinois, however, landfill capacity increased 93.1 percent due to the opening of West End Disposal Facility. Three Regions: One, Three and Six reported very small declines in capacity.

Moderate declines (10.6 percent to 13.7 percent) are reported in Regions Two, Four and Five.

Waste Disposed and Landfill Capacity Per Capita; Landfill Life Expectancy

	Estimated	Waste Disposed, Cu. Yds. 1		Waste Disposed, Cu. Yds. 1 Remaining Capacity, Cu		acity, Cu. Yds	ı. Yds Landfill Life	
Region	Population	2002	Per Capita	Jan. 1, 2003	Per Capita	Years ²		
One: Northwestern Illinois	801,336	11,221,557	14.0	158,998,000	198.4	14		
Two: Chicago Metropolitan	8,324,491	13,970,429	1.7	74,231,000	8.9	5		
Three: Peoria/Quad Cities	758,984	4,036,121	5.3	177,195,000	233.5	44		
Four: East Central Illinois	857,253	13,811,429	16.1	80,712,000	94.2	6		
Five: West Central Illinois	560,176	1,747,874	3.1	51,499,000	91.9	29		
Six: Metropolitan East St. Louis	705,844	8,168,149	11.6	112,470,000	159.3	14		
Seven: Southern Illinois	436,414	1,694,507	3.9	45,794,000	104.9	27		
Totals	12,444,498	54,650,066	4.4	700,899,000	56.3	13		

¹ Amounts reported in gate cu. yds.

Remaining capacity divided by waste disposed. Tells how long a region may be served by local landfills at current disposal rates, barring capacity adjustments, until capacity is depleted.

Region	Landfill	Municipality	County	Disposal Area (acres)	Design Acreage (cu. yds.) ¹	
Seven: Southern Illinois	Perry Ridge ²	DuQuoin	Perry	141	14.8 million	
Seven: Southern Illinois	West End Disp. Facility ³	Galatia	Saline	125	14.5 million	
Total				266	29.3 million	

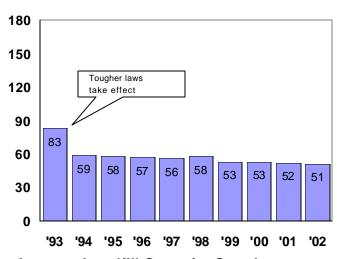
Includes space for waste, intermediate or daily cover and capacity (in-place cubic yards)

Statewide Landfill Capacity Is Abundant Despite Same Number of Facilities

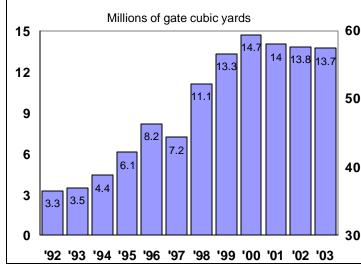
At the end of each year, Illinois landfill operators calculate how much waste they will be able to accept in the future. This volume is known as remaining or available capacity, and is expressed in gate cubic yards, meaning waste received at the landfill's gate, before it is compacted. One industry rule of thumb says 10 gate cubic yards of waste can be compressed into five compacted cubic yards. Obviously, the greater the compaction, the more waste can be buried.

Tight Regulations Force Cutbacks

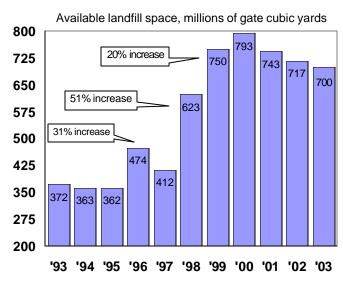
Active landfills accepting waste each year



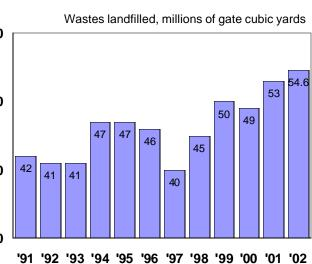
Average Landfill Capacity Steady



Pushing Survivors To Build Capacity



While Disposal Rates Remained Constant



Permit approved, site now being developed.

3 Site opened October 24, 2002.

Municipal Waste Management Plans and Plan Updates

The Solid Waste Planning and Recycling Act requires all Illinois counties and the city of Chicago to develop, adopt and implement 20-year municipal waste management plans.

Every five, 10 and 15 years, each plan must identify changes in planning areas, evaluate progress in the plan implementation and, if necessary, revise plan recommendations and goals. A county also has the option of updating its solid waste generation rate. The plan is then submitted to the Illinois EPA for review and comment.

Questions concerning these plans should be directed to the appropriate local administrators listed in Appendix K of this report. Due dates for plan updates are found in Appendix L.

Results of Illinois Recycling Economics Study

The National Recycling Economic Information Study, conducted by R.W. Beck¹ on behalf of the National Recycling Coalition 2 (NRC), and commissioned by the U.S. EPA, identified and documented the impact of the recycling/reuse industries in the United States. Illinois was among 12 states researched. Preliminary results show that Illinois hosts over 2.400 recycling and re-use establishments employing 56,000 people, generating a \$1.8 billion payroll and earning \$12 billion in annual revenues. Visit the NRC website at www.nrc-recycle.org for more details.

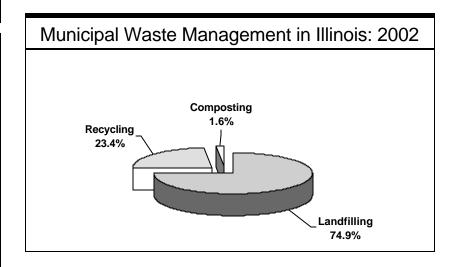
- ¹ R.W. Beck Inc. contact: Jonathan Burgiel at 407-422-4911 or jburgiel@rwbeck.com
- $^2\,\text{NRC}$ contact: Kate Krebs at 202-347-0450 ext. 23 or KateK@nrc-recycle.org

Municipal waste management in Illinois: 2002

Landfilling continues to play the largest role in the handling of municipal waste in Illinois. It is estimated that almost 75 percent was landfilled in 2002. The waste generation figure stands at 22.1 million tons. To arrive at this figure, the municipal data collected from landfills (16.1 million tons), the 354,000 tons composted, and the amount reported as recycled by local recycling coordinators (5.1 million tons) were added.

Waste generation does not include the amounts managed by homeowners, using either compost piles in their backyards or incineration for volume reduction using burn barrels. The waste generation data reported by local recycling coordinators might be 10 to 15 years out-of-date, and is based upon 1990 (or earlier) population figures. Until new studies are done locally and all populations are revised based upon 2000's census, 15.4 million tons of waste generated, as voluntarily reported by local recycling coordinators, might be 6.7 million tons too low.

Recycling, as calculated using the waste generation equation mentioned above, computes to the following rates: landfilling: 74.9 percent; recycling: 23.4 percent and composting: 1.6 percent. These figures outlined below in the pie chart might be the more accurate figures.



Amount recycled

Solid waste coordinators have many priorities to balance. More pressing priorities of public health concern such as West Nile Virus and bioterrorism, plus limited funding for solid waste planning studies, have diverted the attention of many away from solid waste management issues during the past few years. Therefore, the 33.6 percent recycling rate reported should be considered an estimate. Actual figures may be lower or higher.



	Estimated	Waste Generated		Waste Recycled	
Region	Population	Tons	PCD ¹	Tons	Percent
One: Northwestern Illinois	801,336	829,823	5.7	228,411	27.5
Two: Chicago Metropolitan	8,324,491	11,051,943	7.3	4,132,633	37.4
Three: Peoria/Quad Cities	758,984	898,749	6.5	230,237	25.6
Four: East Central Illinois	857,253	963,560	6.2	196,788	20.4
Five: West Central Illinois	560,176	663,758	6.5	162,215	24.4
Six: Metropolitan East St. Louis	705,668	632,479	4.9	187,438	29.6
Seven: Southern Illinois	436,414	388,179	4.9	53,666	13.8
Total	12,444,322	15,428,491	6.8	5,191,388	33.6

Phone

State Solid Waste and Recycling Grants

The Department of Commerce and Economic Opportunity (DCEO), Bureau of Energy and Recycling issues a number of grants to governments, not-for-profit organizations and businesses.

For information about grant programs promoting recycling efforts, contact these DCEO staff members.

Recycling & Waste Reduction Division

Division and Contact Person

•	Reg Willis, Manager	217-782-7887
*	Resource Recovery Section	217-524-0933
*	Resource Development Section	217-785-2006
♦	Education, Research and Development Ron Swager, Manager	217-785-3498

For information about recycling publications, contact the Solid Waste Clearinghouse at 800-252-8955 (Illinois only) or 217-785-0211 (out-of-state).

For information regarding the U.S.EPA/National Recycling Coalition/R.W. Beck study on recycling economics, contact Ron Swager at the number above.

Who to Call for Help With Specific Problem Wastes

The Illinois EPA supports a number of waste disposal and recycling efforts aimed at helping households and selected institutions safely dispose of household hazardous waste, scrap tires, leftover paint, used motor oil, educational hazardous waste and more.

To obtain the latest information about these programs, or to learn the dates, times and locations of drop-off collections, please call one of the following:

- ◆ Dan Rion, at 217-782-9294, concerning scheduling of Household Hazardous Waste collections;
- ◆ Tap Hefley or Todd Marvel, at 217-785-8604, concerning scrap/used tire disposal;
- David Saladino, at 217/558-4115 concerning high school laboratory hazardous waste and used fluorescent and high intensity light bulb disposal;
- ◆ David Anderson, at 217/558-2574, concerning what to do with waste paint and used motor oil.

On-Farm Composting Facilities

In rural areas, farming provides an outlet for landscape waste management through the Illinois Environmental Protection Act's provisions for on-farm exemption and agronomic rate application, Section 830.106 a) and b). While the agronomic rate application has only one limit (20 tons per acre per year); other requirements that must be met to be permit exempt are that:

- The site and where the finished compost is to be used, must be on property operated by the farmer doing the composting. The property used for the composting process cannot be more than two percent of that farmer's total acreage.
- The compost site, and the land where the compost is to be used, shall be "principally and diligently devoted to the production of agricultural crops".
- The land used and the farmer shall not be connected to a waste hauling company, or a generator of non-agricultural compost materials (tree trimming businesses, nurseries, cemeteries and utility companies). If the farmer is paid to haul the landscape waste to the site, he would not be qualified for the exemption.
- The compost needs to be used within 18 months of the waste being brought to the site.
- The compost site and use area meet required setbacks from wells (200 feet), nearest residence (onefourth mile) and groundwater (five feet). It cannot be within the 10year flood plain, or have more than 10 occupied non-farm homes within one-half mile.
- The farmer registers the site with the Illinois EPA, and submits an annual report.

Composting is increasing by 5.8 percent

Landscape wastes were banned from Illinois landfills beginning July 1, 1990. The number of compost sites now stands at 40, three less than in 2001.

Compost facilities report to the Agency each year the quantities of wastes accepted. In 2002, the state's compost facilities processed more than 354,000 tons of landscape wastes, a 5.8 percent increase from 2001's total of 333,701 tons.

Chicago Metropolitan area compost sites take six of the top 10 spots in terms of waste accepted in 2002. Number one, two and three ranked sites, located in Kankakee, McHenry and Kendall counties, took in one-third of the wastes composted in Illinois in 2002. Number 10 ranked site in Quincy closed in 2003.

However, increasing amounts of landscape wastes in all parts of the State are being handled by permit-exempt farms, which are described next.

Compost Facilities: Wastes Handled 2002						
Region	Active Facilities	Tons				
One: Northwestern Illinois	6	45,252				
Two: Chicago Metropolitan	16	220,799				
Three: Peoria/Quad Cities	6	22,421				
Four: East Central Illinois ¹	4	17,766				
Five: West Central Illinois	2	12,991				
Six: Metropolitan East St. Louis	5	34,045				
Seven: Southern Illinois	1	1,059				
Total	40	354,333				
¹ One active site did not report amount accepted in 2002.						

On-farm composting facilities

If the farmer meets the requirements shown in the adjacent table, then a composting permit is not needed. However, the sites are still subject to the minimum performance standards of Section 830.202 of the Act. These requirements include controlling odors, processing waste within five days, run-off and run-on control, and windrow construction. They must have written plans for the intended use and for odor control. The only minimum standards they are not required to meet are posting an entrance sign and record keeping of complaints. They are not subject to any of the standards for permitted compost sites.

Due to the limitations of the exemption, the finished compost may not be sold, given to others, or used as alternate daily cover at landfills.

Transfer station and recycling center regulations to be drafted in 2003

It is anticipated that draft regulations for recycling centers and transfer stations will be promulgated during 2003. You may check the Illinois Pollution Control Board web site **www.ipcb.state.il.us** if interested in the status of the rule-making process.

Region	Active Facilities	Tons
One: Northwestern Illinois	6	128,239
Two: Chicago Metropolitan	59	5,782,390
Three: Peoria/Quad Cities	4	10,055
Four: East Central Illinois	6	1,400
Five: West Central Illinois	3	167,696
Six: Metropolitan East St. Louis	5	73,606
Seven: Southern Illinois	3	58,079
Total	86	6,221,465

¹ Each region contains active sites that did not report amounts of waste accepted.

In 2002, 43 of 86 active transfer stations (45.7 percent) voluntarily reported handling nearly 6.2 million tons of trash, or nearly 11.2 percent of wastes landfilled statewide. If the number of active landfills falls from 51 in 2002, to the mid-40s, or even the upper-30s, over the next decade, the number of transfer stations can be expected to grow, as will the amount of wastes they will handle.

The Agency requested data from transfer stations, but not all of the facilities chose to voluntarily return the survey; so it is assumed that transferred amounts of waste are under-represented in this report.

We do know which transfer stations were accepting waste, because they are inspected on a regular basis by our Field Operations staff and the delegated agencies.

Project TREAD launched

See the sidebar for more information on Project TREAD (Tire Reduction, Education and Disposal), the Illinois EPA's outreach effort to increase the public's awareness and assistance for the Illinois EPA's Used Tire Program in response to the serious West Nile Virus situation in Illinois.

In addition, the Illinois EPA issued a fact sheet in early 2003 called "Used Tires and the West Nile Virus." This fact sheet identifies the link between improperly managed used and waste tires and the proliferation of disease-carrying mosquitoes that results in an increased risk and occurrence of West Nile Virus. The fact sheet is available on our web site at http://www.epa.state.il.us/land/tires/images/project-tread.pdf.

For further information on the Illinois EPA's Used Tire Program, go to http://www.epa.state.il.us/land/tires/index.html.

Project TREAD launched

Illinois Environmental Protection Agency Director Renee Cipriano announced on March 20, 2003 the launch of "Project TREAD" that will seek additional help from the public and local officials to identify and remove illegal tire dumps.

"Illinois EPA's Used Tire Management Program cleaned up more than 1.1 million waste tires last year that were potential breeding grounds for mosquitoes that may spread West Nile virus and other diseases," said Director Cipriano.

"Project TREAD (Tire Reduction, Education and Disposal) will urge citizens and local officials to report improperly discarded tires to the Illinois EPA and/or to local police," Director Cipriano added.

Fact sheets addressing the hazards posed by abandoned used tires will also be sent to local officials across the state.

Public Service Announcements will also be mailed to radio stations statewide and Illinois EPA will give special recognition to those officials and citizens who make outstanding contributions to Project TREAD.

"In addition to the more than 1,000 inspections done by our staff each year, we rely on tips from the public and local officials to track down renegade tires," noted Director Cipriano.

If mosquito larvae are found, the inspector applies a larvacide and takes immediate action to have the tires removed and disposed of properly.

Illinois EPA is part of the state's West Nile Virus Task Force and last year cleaned up more than 50,000 waste tires at the request of the Illinois Department of Public Health and local health departments.

Approximately 12 million used tires are generated each year in Illinois. While most are now managed properly as a result of oversight by the our Used Tire Management Unit, there are still hundreds of thousands of tires that need to be removed from illegal sites each year.

Alternative re-use of Construction and Demolition Debris

The Illinois Environmental Protection Act was amended in July 2003 to increase the opportunities for beneficial reuse of clean construction and demolition debris. Clean construction or demolition debris includes uncontaminated concrete with no protruding metal bars, bricks, rock, stone; reclaimed asphalt pavement; and soil from construction or demolition activities.

Prior to July 2003, use of this material without being classified as disposal of solid waste was mainly limited projects where it was used "below grade." This meant the material was used to fill a quarry, borrow pit or other constructed excavation. It could also be used in engineered construction projects.

The changes to Section 3.160 of the Act removed the "below grade" requirement. It was replaced by the limitation that the fill is placed no higher than the existing elevation of the area immediately adjacent to the site prior to filling. With this change, leveling parking lots and filling in ravines can now be done without being part of an engineered project. Please refer to the whole text of Section 3.160 prior to beginning a project, as there are other limitations and conditions that must be taken into account before using the material.

The Illinois Environmental Protection Act and the Rules and Regulations of the Illinois Pollution Control Board are available on the Internet. Go to the Agency's web site, www.epa.state.il.us and choose "Rules and Regulations". This will provide links to the Illinois Pollution Control Board and Secretary of State web sites where this information is kept.◆

Permitting requirements of Illinois EPA

New landfills or landfill expansions cannot be built unless the Bureau of Land issues a permit. Issuance of a Bureau of Air permit to a landfill identifying it as a potential new source of air pollution must also be obtained.

An initial completeness review of a permit application normally takes 30 days. If omissions are found, the application is rejected as incomplete. The applicant then has 35 days to provide additional information to make an application complete. Once an application is found to be complete, technical reviews are conducted.

Approval or denial of permit applications

During the review period, comments are solicited from Bureau of Land's Regional Office, Groundwater Assistance Unit and the Solid Waste Unit. After review of the application, the addenda, and comments from public officials, the general public and the regional office, final action is ready to be taken.

If the reviewers have found the application to completely adhere to applicable environmental regulations, then the permit is approved outright or with special conditions. If the application is deficient, then the Permit Section denies the permit.

Rather than sending out a formal denial letter, the reviewer prepares a draft denial letter which explains the areas in the application that are deficient. The applicant has a choice of either providing some additional information in the form of an addenda to the original application or asking the reviewer for a formal denial that could be appealed to the Illinois Pollution Control Board. Additional information is usually provided. Approval or denial of a permit application takes 180 days, unless an extension is granted.

If the application is denied, an owner/operator could submit a new application, appeal the Agency's denial of the permit through the Illinois Pollution Control Board or they could abandon the project. Most choose to submit a new application, starting the 180-day process over again.

Permits for landfills contain detailed requirements for the design, construction, capacity and operation of the landfills. They also contain stringent requirements for monitoring the groundwater beneath and around the landfill to detect releases from the landfill that would adversely impact the quality of the groundwater. Finally, the permit contains detailed requirements to properly "close" the landfill once it has been filled to permitted capacity and to provide for proper care of the landfill after it has been closed.

From time to time, the owner/operator of a landfill must modify the facility's permit. These modifications can address many things, including changes in construction and/or operational practices; construction of cells within the permitted landfill boundaries; and groundwater monitoring issues.

This report attempts to document significant permit actions. However, only those permits actions which change the items mentioned in "Facility Facts" section of the landfill specification pages are acknowledged. Pay close attention to the footnotes on each facility specification page for permit actions made during 2000, 2001 and 2002.

For more information about items discussed in this report, contact the Agency's Freedom of Information Officers at FOIA@epa.state. il.us. You may also fax requests on letterhead to 217/782-9290. Be very specific in your request for information and include the site number, if possible.

Closure and post-closure care period

Once a landfill has received its permitted volume of waste, it must be "closed" in accordance with an approved plan and with Illinois landfill regulations. Proper closure of a landfill includes establishing a proper grading plan to allow for precipitation to run off the landfill, constructing a final cover over the waste to minimize the amount of precipitation that can infiltrate the landfill, establishing a vegetative cover system over the final cover system to minimize erosion and finalizing the gas and leachate management systems to ensure that gas and leachate generated in the landfill after the landfill is closed are properly managed.

After a landfill has been properly closed, it must then receive at least 30 years of post-closure care. Proper post-closure care includes maintaining the vegetative cover to ensure it does not erode, monitoring the groundwater to ensure there have been no releases due to the landfill, and removing the gas and leachate generated in the landfill to ensure that they do not have adverse impacts on the area surrounding the landfill.

Closure activities, depending on the site, may include: capping the landfill; installing monitoring devices if they are not already in place; providing topsoil, seeding, and mulching as necessary; and possibly converting the land for follow-up use. Routine post-closure care continues for 30 years after a landfill ceases accepting waste and includes maintaining the surface cover, monitoring gas, flaring or collecting any gas, monitoring, pumping and transporting any leachate, and monitoring groundwater. Estimates for both closure and post-closure care costs must be based on an engineering estimate of the cost for a third party to perform the necessary work and maintenance. Financial assurance is also required for corrective action, such as remediation of groundwater contamination.

Financial Assurance Requirements

Funding for landfill closure, postclosure maintenance and corrective action must be provided by the landfill owners and operators, ensuring costs are not borne by taxpayers. Many different mechanisms are available to help landfill owners prove now that they will be able to pay later.

Financial assurance mechanisms for landfill closure and long-term care fall into three broad categories: cash-inhand, in the form of trust funds or escrow accounts; third-party insurance, including letters of credit and surety bonds: and various types of selfinsurance. Self-insurance can include a financial test, a guarantee by a parent corporation or government entity, or deferred funding in the form of pledge of revenues. The state can further determine which mechanisms are allowable for publicly and privately owned landfills and how landfill owners and operators must provide accounting.

Closure and long-term cost estimates are revisited annually for active landfills. For those which closed under Part 807 regulations, review takes place every two years. Costs are updated based on the remaining capacity in the landfill, the remaining post-closure care period, and adjusted for inflation. The funds available must be adequate to cover the projected costs.

For more information about Illinois regulations regarding financial assurance, contact Blake Harris, Bureau of Land, at 217-785-8604. ◆

Solid Waste Landfill Terms Defined

Closure: procedure that a solid or hazardous waste management facility undergoes to cease operations and ensure protection of human health and the environment for the future.

Final Cover System: the materials or layers (i.e., erosion/vegetative layer, infiltration/barrier layer, drainage layer) installed over the top of a closed landfill to minimize infiltration and erosion.

Leachate: any liquid, including any suspended components in the liquid, which percolated through or is drained from waste.

Operation & Maintenance: activities conducted at a site to ensure that the treatment and containment system is functioning properly. This may include: grading, seeding and mowing the vegetative layer, monitoring and repairing gas and leachate collection systems; treating collected leachate; groundwater monitoring and maintaining; and repairing the physical integrity of drainage control structures.

Response Action: an action taken to reduce or control risks to human health and the environment.

Site Investigation: a study designed to gather data needed to determine the nature and extent of contamination.

Thirty-three abandoned landfills targeted for clean-up

In March 1999, the Illinois General Assembly appropriated \$50 million to clean up 33 abandoned landfills located in 21 counties throughout the state. Although these landfills stopped accepting waste, they were not properly closed. Resulting risks include contaminated drinking water, surface water pollution from run-off, odors and dead vegetation from methane accumulation, presence of vectors and other rodents, exposure to pathogens, exposure to hazardous materials present in exposed refuse, infectious wastes or hazardous substances present in the exposed refuse, and/or landslides due to differential settling or unstable slopes.

The corrective action at these landfills includes pumping of accumulated leachate, constructing an impermeable cover, grading and slope stabilization, and seeding of vegetation for erosion control. Several years post-corrective care will also be necessary for maintenance and monitoring.

After corrective action is complete, as many as 12 of these abandoned landfills may be available for use as green space using native vegetation, or serve municipal functions as city garages or parking lots.

Four years later, in 2002, 50 percent of the \$50 million available allotted to clean up the 33 abandoned landfills has been spent. In 2002, response actions were completed at the Waste Hauling Landfill, Decatur; Bi-State Landfill, Belleville; Bath Landfill, Decatur and Centralia Environmental Services, Inc., Centralia. Construction began at six landfills: Bath and Waste Hauling landfills, Decatur; Prior and Prior Blackwell landfills, Centralia; H & L Landfill, Danville; and Paxton I, Chicago. Site investigations were conducted at five landfills: Anna Landfill, Anna; Chicago Heights Refuse Depot and Triem, Chicago Heights; Delta Landfill, Mounds; and Lewis Landfill, Beardstown. Operation and maintenance activities continued at Carlinville Landfill, Carlinville; Steagall Landfill, Galesburg; Multi-County Landfill, Villa Grove; Western Lion and Service Disposal Landfill, Mattoon; and Paxton II, Chicago.

A separate appropriation totaling \$15 million was approved for stabilization and corrective action on what the Illinois EPA identified as the "worst" site, Paxton II in southeast Chicago, due to an imminent threat of a collapse of a portion of the landfill.

The Illinois EPA will make every effort to recover the State's corrective action costs from responsible parties.

For more information: a report entitled <u>Illinois FIRST Abandoned Landfill Program</u> is available on our Bureau of Land website; (click on clean-up programs, state response program, publications) or contact State Response Action Program Acting Manager, Neelu Reddy at 217-782-6761.

Landfill liner study and continuing engineering education for Illinois EPA staff

Illinois EPA's Bureau of Land, Permit Section, wrote some recommendations in January 2003 for the 92nd General Assembly in fulfillment of House Resolution 715.

"A Study of the Merits and Effectiveness of Alternate Liner Systems at Illinois Landfills" is outlined on our web site. Methodology and conclusions reached, as well as the entire report, can be assessed at www.epa.state.il.us/land/publications/#solidwaste-permits.

In addition, Illinois EPA has provided civil engineering training for its staff. Topics have included landfill liquid management, landfill gas emissions, slope stability and slope failures, and geotechnical engineering analysis for its staff. These classes were taught by professors from Clemson University, Clemson, South Carolina and University of Illinois, Urbana.

Nonhazardous Solid Waste Management and Landfill Capacity in Illinois: 16th Annual Report (2002)

Section 4 of the Illinois Solid Waste Management Act requires the Agency to "publish a report regarding the projected disposal capacity available for solid waste in sanitary landfills.... Such reports shall present the data on an appropriate regional basis... [and] shall include an assessment of the life expectancy of each site."

This legislative mandate explains why the main body of this report is organized by seven Illinois EPA administrative regions, and why landfill capacity and life expectancy are emphasized in nearby tables and charts, and in text, tables, map symbology and landfill specification pages in the regional sections.

Other states which write a report similar to this are Florida, Indiana, Washington and Virginia. For more information contact Peter Gorer, Florida Dept. of Environmental Protection at 850-487-9532; Michelle Weddle, Indiana Dept. of Environmental Management at 317-233-4624; Ellen Caywood, Washington Dept. of Ecology at 206-459-6259; and John Ely, Virginia Dept. of Environmental Quality at 804-698-4249. Virginia's report is only available on the internet.

For more information about how Indiana's report pertains to Illinois see text on page 5 of this report.

Conclusion

Our state-wide analysis of solid waste management is now concluded.

For more details about solid waste management throughout the seven Illinois EPA administrative regions of Illinois see the body of the document on pages R1.1 through R7.16.

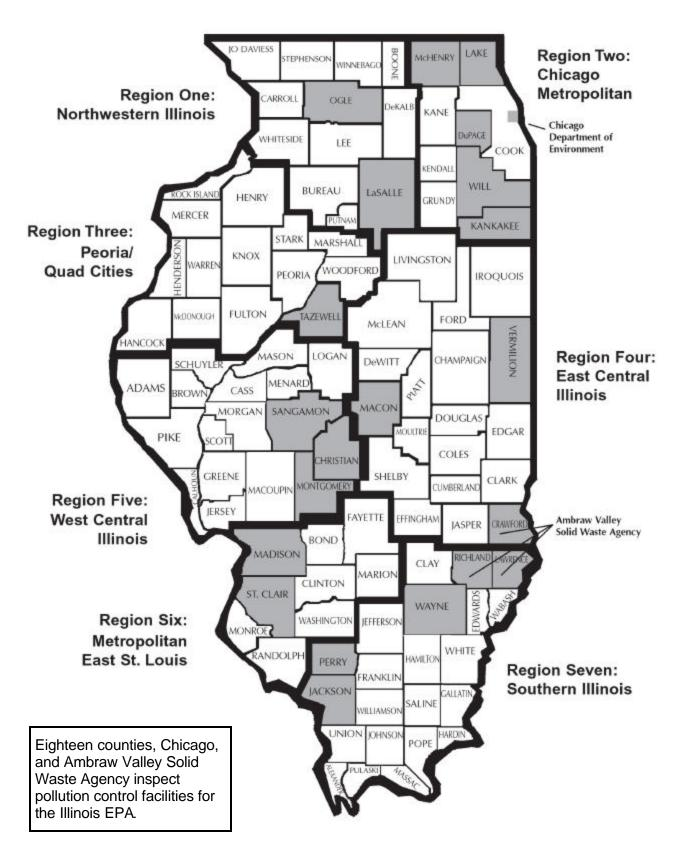
The Appendices also contains supporting documentation that may be useful. ◆◆

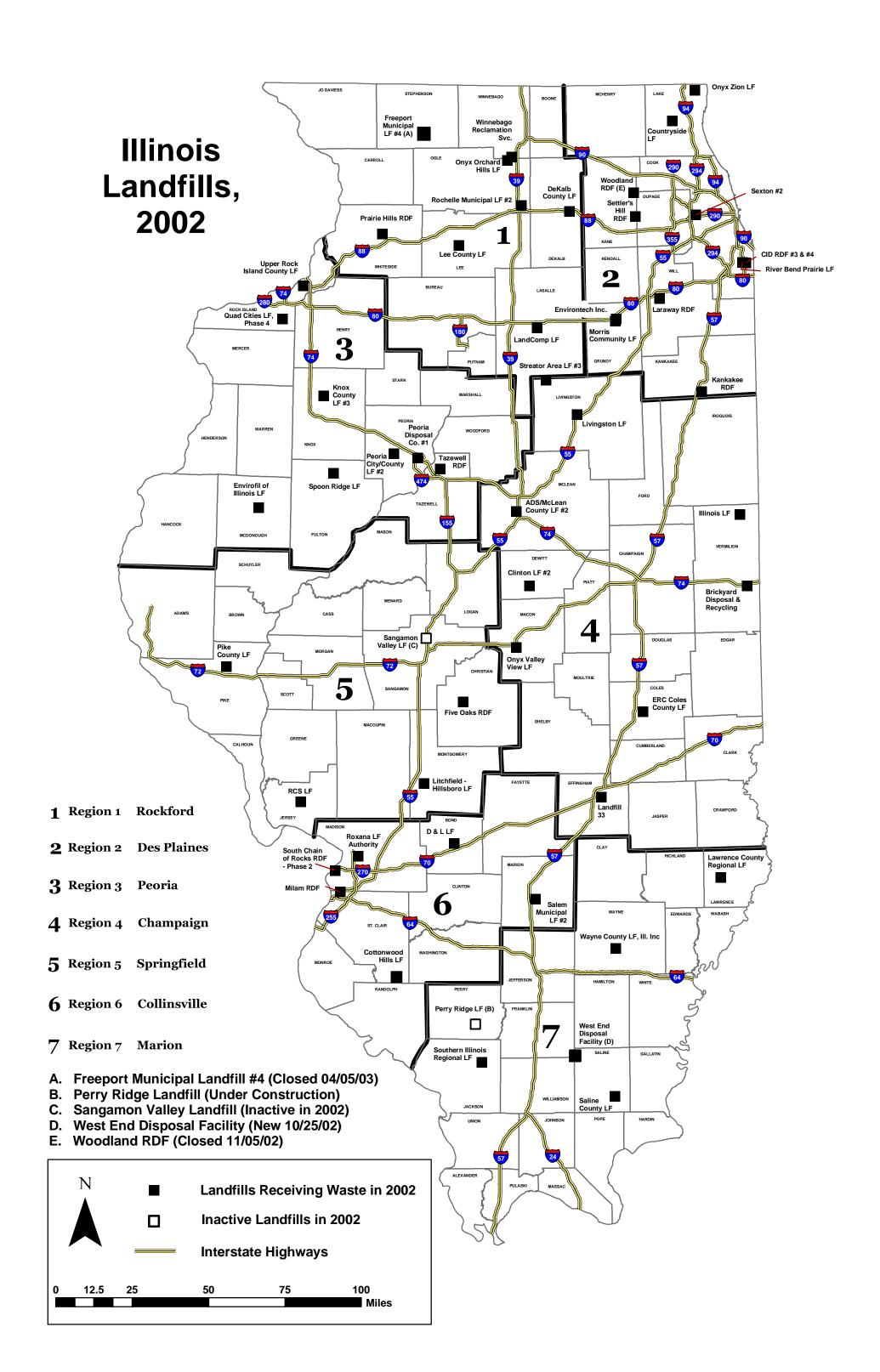
Case Study of Bath Landfill, Decatur

The Bath Landfill, Decatur is located adjacent to the Sangamon River and is one-quarter mile from Decatur's Lincoln Park. Residences are located approximately one-half mile to the north. This 17 acre landfill ceased accepting waste in 1991 due to a Consent Order from the Illinois Attorney General's Office. The site was never certified closed by the Illinois EPA.

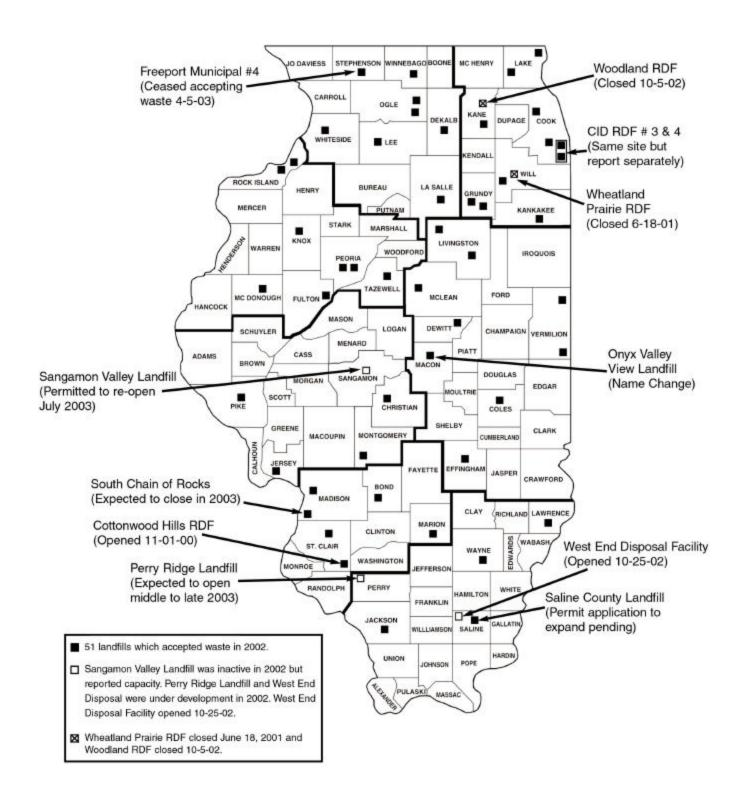
Illinois EPA's 2001 investigation found that disposal of waste extended very close to the bank of the river. Debris, such as appliances, glass, metal and concrete, was present in the river. The landfill had erosion problems, uncovered refuse, and evidence of leaching into the Sangamon River. River sediment samples and one soil sample along the riverbank contained polynuclear aromatic hydrocarbons above the most stringent sediment quality objectives.

In August 2002, Illinois EPA began construction which included: regrading the landfill to improve drainage of steep slopes; removing and properly disposing of exposed waste; installing a landfill gas management system to protect the vegetation; adding a compacted clay cap to minimize infiltration and an additional layer of soil to support vegetation; establishing native prairie grasses to stabilize the soil; and stabilizing portions of the riverbank undergoing erosion using a turf reinforcement mat, native shrubs, and six-sided concrete anchoring devices called A-jacks. Construction was completed in December 2002. •





Landfills: Active, Closed, Under Development in 2002

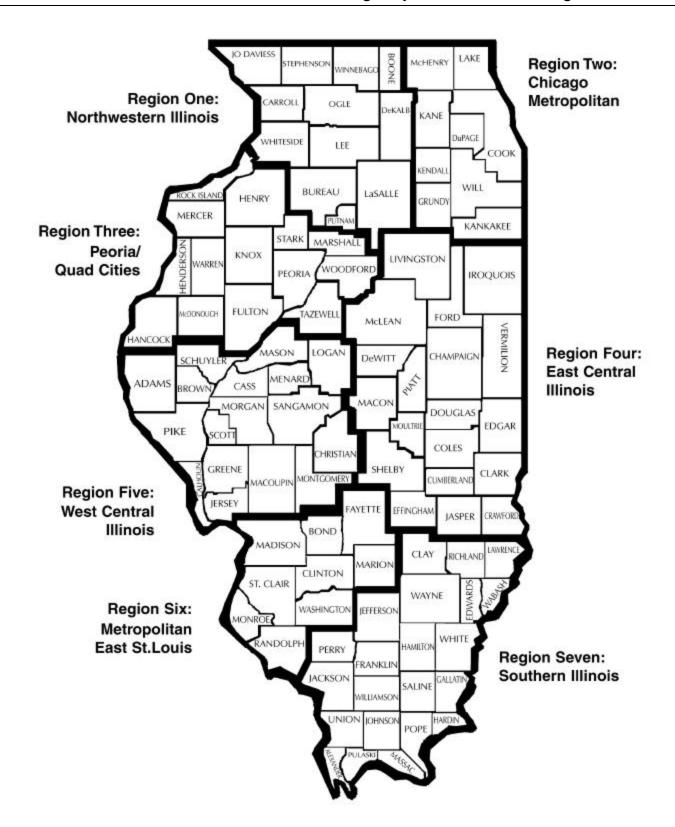


Landfills Receiving Waste from Other States in 2002



This page left blank intentially

Illinois Environmental Protection Agency Administrative Regions



Regional offices are located in Rockford, Des Plaines, Peoria, Champaign, Springfield, Collinsville and Marion

Region One: Northwestern Illinois

Landfills Transfer Stations Compost Facilities



A new cell being developed at Onyx Orchard Hills Landfill. On an average, it costs one million dollars per acre from concept to operation, to completion of closure requirements.

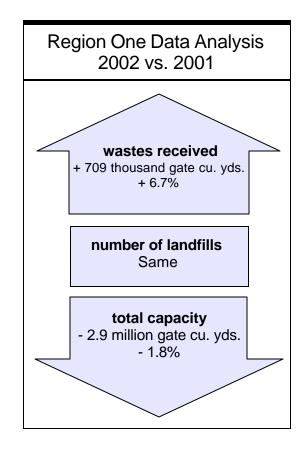
wo New Landfills Developed Since 1996 IN Region One show up in the top six ranking of all the State's landfills in terms of waste receipts. Onyx Orchard Hills Landfill, Davis Junction, ranks second in the state accepting 4.4 million gate cubic yards; Lee County Landfill, Dixon, is fifth with 3.4 million gate cubic yards received.

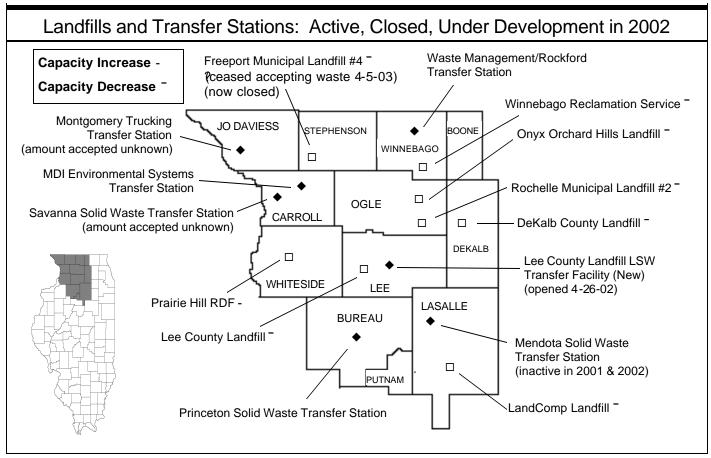
Region One's eight active facilities received more than 11.2 million gate cubic yards of wastes in 2002 — or 709 thousand gate cubic yards more than in 2001, a 6.7 percent increase.

Newer facilities accept some out-of-state wastes

Prairie Hill Recycling & Disposal Facility, Morrison, reports accepting nine percent of its waste from Iowa. Lee County Landfill accepted three percent from Iowa and Wisconsin. Onyx Orchard Hills Landfill accepted less than one percent of its waste from Wisconsin.

Most importing states share borders with the State of Illinois. Iowa sent Illinois 15.1 percent of the more than 5.8 million gate cubic yards received from other states in 2002. Wisconsin only sent Illinois landfills 3.4 percent of their waste. Waste imports from Missouri boosted the total of waste received from other states. More than 78.5 percent of the waste imports to Illinois came from Missouri in 2002.





Region One Solid Waste Statistics

Counties 12
Area (square miles) 7,371
Population (est.) 801,336

Landfill life expectancy
Years remaining 14*

Landfills
Active in 2002 8
Open past 2002 7

Transfer Stations
Active in 2002 6
Inactive in 2002 1

Compost facilities
Active in 2002 6
Inactive in 2002 1

Pending Expansions¹ Airspace

Onyx Orchard Hills 17.6 million Winnebago Rec. Svs. 1.8 million

¹ Under Illinois EPA review.

Capacity decreased just under two percent as of Jan. 1, 2003

This region is second in the state, behind Peoria Quad Cities (Region Three), in remaining capacity. Onyx Orchard Hills Landfill reported 56.2 million gate cubic yards of space available as of Jan. 1, 2003, making it third in the state in capacity ranking on that date and second in waste receipts. Close behind is Prairie Hill RDF with 50 million gate cubic yards, which ranks fourth, in capacity remaining; opened a six acre cell (Phase 2, Cell 2) on July 20, 2000.

Total capacity for the Region's eight landfills, reporting on Jan. 1, 2003, was almost 159 million gate cubic yards, which is 2.9 million gate cubic yards less than the amount reported on Jan. 1, 2002, only a 1.8 percent decline.

Three landfills opening in the past five years help boost the State's capacity; one landfill closed in April 2003

Onyx Orchard Hills Landfill began taking wastes on Jan. 13, 1998. Later in November 1998, LandComp Landfill, Ottawa, opened. Lee County Landfill also opened at that time.

Most of these relatively newer landfills show up in the top five listing in terms of capacity remaining at the State's landfills as of Jan. 1, 2003.

Freeport Municipal Landfill #4, Freeport which ceased accepting waste in spring of 2003, shows up second from the bottom in terms of capacity remaining or available.

Winnebago Reclamation Services, Rockford and Onyx/Orchard Hills Landfill will expand if Illinois EPA approves permit applications.

Landfills: Wastes Accepted 2002; Remaining Capacities Jan. 1, 2003

			Wast	es	Сарас	ity	Disp. Area	Close
	Municipality	County	Cu. Yds.	Rank ¹	Cu. Yds.	Rank ²	Acres	Year
DeKalb County Landfill	DeKalb	DeKalb	265,839	39	4,327,000	31	88	2018
Freeport Municipal Landfill #4 3	Freeport	Stephenson	122,232	44	20,000	51	17	2003
LandComp Landfill	Ottawa	LaSalle	629,947	23	21,002,000	10	101.5	2036
Lee County Landfill *	Dixon	Lee	3,444,057	5	20,361,000	12	142	2014
Onyx Orchard Hills Landfill *	Davis Junction	Ogle	4,413,427	2	56,197,000	3	175	2014
Prairie Hill RDF ◆ 4	Morrison	Whiteside	648,129	22	50,005,000	4	226	2042
Rochelle Municipal Landfill #2	Dement Twp.	Ogle	328,000	33	1,270,000	38	80.6	2006
Winnebago Reclamation Service	Rockford	Winnebago	1,369,926	10	5,816,000	27	43	2006
Totals			11,221,557		158,998,000			

^{*}Three landfills accepted out-of-state wastes from Indiana, Iowa & Wisconsin during 2002 totaling 175,801 gate cu. yds. or 1% of the region's total.

[◆] Total remaining capacity (from table below) divided by total wastes accepted. Tells how long the region may be served by local landfills at current disposal rates, barring capacity adjustments, until capacity is depleted.

¹ Standing among 51 landfills that accepted wastes during 2002.

² Standing among 51 landfills that reported capacity as of Jan. 1, 2003.

³ Ceased accepting waste on April 5, 2003.

⁴ Operation of Phase 2, Cell 2 (6 ac.) on 7-20-00.

Closures

Lee County Landfill received an Agency permit allowing its owners to begin construction in the summer of 1998 and started accepting wastes by November 1998. This facility replaced Dixon/GROP Landfill #2, which was filled to capacity in December 1998. Freeport Municipal Landfill #4 anticipated reaching capacity and closing by the end of 2002, but was still active into early spring 2003. The other seven landfills remained open past 2002.

Delegated inspections in LaSalle and Ogle counties

The Illinois EPA delegated inspection authority to the LaSalle County Department of Environmental Services and Development and to the Ogle County Solid Waste Management Department. Delegation agreements authorize these agencies to conduct many of the duties that would otherwise have to be performed by the Illinois EPA field office: investigating and enforcing suspected violations of land pollution laws and reports of open dumping, also inspecting landfills, transfer stations and compost facilities permitted through the Agency's Bureau of Land. (Inspections also include industrial landfills, or monofills, and landfills that closed prior to 2000; these facilities are not included in this report.)

Rockford dominated regional transfer station activity

An Agency voluntary survey determined Region One's transfer stations handled more than 128,000 gate tons of municipal wastes in 2002, an amount equivalent to one percent of the wastes landfilled in the region. Of those voluntarily reporting, Waste Management/Rockford processed 55.3 percent of the regional total.

Lee County Landfill Landscape Waste Transfer Facility, Dixon, was newly permitted as of April 26, 2002 and did not voluntarily report waste accepted. It was included in the active list of transfer facilities located in Northwestern Illinois.

Transfer Stations: Wastes Handled 2002						
	Municipality	County	Tons			
Lee Co. LF LSW TF 1 & 2	Dixon	Lee	0			
MDI Env. Systems	Lanark	Carroll	41,280			
Montgomery Trucking ¹	Elizabeth	JoDaviess	0			
Princeton Solid Waste	Princeton	Bureau	16,072			
Savanna Solid Waste 1	Savanna	Carroll	0			
Waste Mgt./Rockford	Roscoe	Winnebago	70,887			
Total			128,239			

Accepted an unknown amount of waste in 2002

Questions and Complaints

Illinois EPA Region One field office personnel investigate reports of suspected illegal waste disposal, and inspect the region's landfills, transfer stations and compost facilities, except in **LaSalle and Ogle** counties, where some responsibility has been delegated to local authorities.

Questions or complaints concerning pollution control facilities, open dumping or other incidents should be directed to the office having jurisdiction over the site:

Illinois EPA 4302 N. Main St. Rockford, IL 61103 Phone: 815-987-7760 Fax: 815-987-7005

LaSalle County Department of Environmental Services and Development LaSalle County Courthouse 119 W. Madison, Room 400 Ottawa, IL 61350

Phone: 815-434-8666 Fax: 815-433-9303

Ogle County Solid Waste Management Department 909 W. Pines Road Oregon, IL 61061 Phone: 815-732-4020

Fax: 815-732-3709

New as of 4-26-02

Municipal Waste Management Plans

The Solid Waste Planning and Recycling Act requires all Illinois counties and the city of Chicago to develop, adopt and implement 20-year municipal waste management plans.

Plans include programs and recommendations to achieve solid waste management goals, which typically include waste reduction, recycling, incineration and landfilling as program options.

The law requires each plan to include a program designed to recycle 15 percent of municipal wastes by the end of the third year of the program and 25 percent of municipal wastes by the end of the fifth year (1996), depending upon the availability of markets.

Every five years, each plan must identify changes in planning areas, evaluate progress in plan implementation and, if necessary, revise plan recommendations and goals. The county also has the option of updating its solid waste generation rate. The plan is then submitted to the Illinois EPA for review and comment.

Five year plan updates have been adopted by all counties in Region One.

Ten year plan updates have also been adopted by LaSalle, Whiteside and Winnebago counties.

Questions concerning these plans and their availability should be directed to the appropriate local administrators listed in Appendix K of this report.

Details concerning Region One landfills, transfer stations and compost facilities follow on pages R1.5 through R1.26.

Rockford Composting leads in composting

Region One's six active compost facilities reported processing more than 45,250 gate tons of landscape wastes in 2002. The two sites DeKalb County Landfill, DeKalb and Rockford Composting, Cherry Valley processed 77.2 percent of the region's total. Dixon/ GROP Landfill #2 compost site was closed in 2002. Lee County Landfill, Dixon was issued a permit in April 2002 to operate a landscape waste transfer station, replacing the compost site. Several permits were renewed in 2002 and 2003.

Compost Facilitie	s: Wastes	Accepted 2	2002
	Municipality	County	Tons
DeKalb County Landfill	DeKalb	DeKalb	15,681
Freeport Municipal LF #4	Freeport	Stephenson	2,392
Peru Municipal Landfill #2	Peru	LaSalle	1,266
Rockford Composting	Cherry Valley	Winnebago	19,266
Rockford Composting	Rockford	Winnebago	5,037
States Land Improvement	Ottawa	LaSalle	1,610
Total			45,252

Average regional recycling rate remains healthy

The Agency does not regulate recycling nor is it required to obtain statistics. Nevertheless, as a public service, the Agency sought this information from county recycling coordinators, who reported recycling rates ranging from 3.3 to 59.8 percent.

Region One's overall recycling rate of 27.5 percent is a multi-year average rather than an average for 2002, because seven counties did not report new data in 2002 (see Appendix M for more details). ◆

Municipal Wastes Recycled							
County	Estimated <u>Waste Generated</u> nty Population Tons PCD				Recycled Percent		
Boone	41,786	32,029	4.2	8,802	27.5		
Bureau	35,503	22,030	3.4	2,678	12.2		
Carroll ¹	16,941	10,231	3.3	2,194	21.4		
DeKalb	89,743	120,975	7.4	72,327	59.8		
JoDaviess 1	21,678	12,697	3.2	1,425	11.2		
LaSalle	110,000	133,341	6.6	36,051	27.0		
Lee	36,062	32,906	5.0	8,029	24.4		
Ogle	52,129	39,957	4.2	13,260	33.2		
Putnam 1	6,086	4,332	3.9	437	10.1		
Stephenson	48,052	37,616	4.3	1,244	3.3		
Whiteside	60,186	54,000	4.9	15,694	29.1		
Winnebago	283,170	329,709	6.4	66,270	20.1		
Totals	801,336	829,823	5.7	228,411	27.5 ²		
¹ Has residential red	cycling ordinan	ce.					
² Regional average							

	b County Land	(111				
		County	y DeKal	b		
		Municipality	y DeKal	b		
		Location	n 18370	Somonauk Road		
		Location 🖀	815-7:	58-6906		
		Hours of operation	n Mon	Fri.:8 a.m 3:30 p.n	n.	
		Wastes accepted	d Munic	ipal, nonhazardous s	special*	
		Tipping fee	e \$39 pe	er ton		
		Owne	r Waste	Management of Illin	nois Inc.**	
		Operator	r Waste	Management of Illin	nois Inc.**	
*Generate	ed within county; does no	t accept out-of-county w	vastes.			
	_	Fa	cility Fact	s		
		Identification number	r 03780	20001		
		pacity, airspace cu.yds		851		
	•	tted landfill area, acre				
		ted disposal area, acre				
	Highest permit	ted elevation, feet (msl	l) 945			
	Leach	ate monitoring stations	s 4			
	Ground	lwater monitoring wells	s 28			
		thane collection systen				
	Years remainin	g, estimated by landfil	l 16			
	Date/year to op	en Date/year to close	e 1974 -	2018		
		Wastes Recei	ved: 2000	, 2001, 2002		
	TOTAL W	ASTES ACCEPTED		—OUT-OF-STA	TE WASTES ACCE	PTED
	gate cu. yds	tons ton	ns/day	gate cu/yds.	tons	% of total
2000	245,694	74,453	286	0	0	0
2001	253,989	76,966	296	0	0	0
2002	265,839	80,557	310	0	0	0
	CO : . III. : 1		310	0		
2000 State	e of Origin: Illinois only	2001 State of Origin:		2002 State of Ori	gin: Illinois only	
2000 State	•	2001 State of Origin: maining Capacities:	Illinois only	2002 State of Ori	•	
2000 State	Re	-	Illinois only : Jan. 1, 2	2002 State of Ori	•	000)
2000 State	Rei 2002 certi	maining Capacities	Illinois only : Jan. 1, 2	2002 State of Ori	2003	
2000 State	Rei 2002 certi	maining Capacities ified gate cu. yds. (tons ified gate cu. yds. (tons	Illinois only : Jan. 1, 2	2002 State of Ori 2002 and Jan. 1, 4,708,000 4,327,000	2003	
2000 State	Rei 2002 certi	maining Capacities ified gate cu. yds. (tons ified gate cu. yds. (tons	Illinois only : Jan. 1, 2	2002 State of Ori 2002 and Jan. 1, 4,708,000 4,327,000	2003	
2000 State	2002 certi 2003 certi	maining Capacities ified gate cu. yds. (tons ified gate cu. yds. (tons	Illinois only : Jan. 1, 2) and Inspe	2002 State of Ori 2002 and Jan. 1, 4,708,000 4,327,000	2003	
2000 State	Rei 2002 certi 2003 certi Solid Waste	maining Capacities ified gate cu. yds. (tons ified gate cu. yds. (tons Audits	Illinois only : Jan. 1, 2) and Inspect	2002 State of Ori 2002 and Jan. 1, 4,708,000 4,327,000	2003 (1,427,0 (1,311,0	
2000 State	Rei 2002 certi 2003 certi Solid Waste	maining Capacities ified gate cu. yds. (tons ified gate cu. yds. (tons Audits e Mgt. Fees paid in 200	Illinois only : Jan. 1, 2 :) and Inspector 2 \$76,22 A 5-30-0	2002 State of Ori 2002 and Jan. 1, 4,708,000 4,327,000 ctions	2003 (1,427,0 (1,311,0	
2000 State	Rei 2002 certi 2003 certi Solid Waste	maining Capacities ified gate cu. yds. (tons ified gate cu. yds. (tons Audits e Mgt. Fees paid in 200 audited by Illinois EPa Facility inspected by	Illinois only : Jan. 1, 2 :) and Inspe 2 \$76,22 A 5-30-0 y Illinoi	2002 State of Ori 2002 and Jan. 1, 4,708,000 4,327,000 ctions 23 20, 6-25-01 & 6-17-0	2003 (1,427,0 (1,311,0	
2000 State	Rei 2002 certi 2003 certi Solid Waste	maining Capacities ified gate cu. yds. (tons ified gate cu. yds. (tons Audits e Mgt. Fees paid in 200 audited by Illinois EPa Facility inspected by	Illinois only : Jan. 1, 2 :) and Inspe 2 \$76,2: A 5-30-0 y Illinoi	2002 State of Ori 2002 and Jan. 1, 4,708,000 4,327,000 ctions 23 00, 6-25-01 & 6-17-0 s EPA, Rockford Reg	2003 (1,427,0 (1,311,0	
Owner	Rei 2002 certi 2003 certi Solid Waste Last	maining Capacities: ified gate cu. yds. (tons ified gate cu. yds. (tons Audits e Mgt. Fees paid in 200 audited by Illinois EPA Facility inspected by	Illinois only : Jan. 1, 2) and Inspe 2 \$76,22 A 5-30-0 y Illinoi Contacts Operat	2002 State of Ori 2002 and Jan. 1, 4,708,000 4,327,000 ctions 23 00, 6-25-01 & 6-17-0 s EPA, Rockford Reg	2003 (1,427,0 (1,311,0)2 gional Office	
Owner Waste Ma	Rei 2002 certi 2003 certi Solid Waste	maining Capacities: ified gate cu. yds. (tons ified gate cu. yds. (tons Audits e Mgt. Fees paid in 200 audited by Illinois EPA Facility inspected by	Illinois only Illinois only Jan. 1, 2 A 5-30- Illinoi Contacts Operat Waste 1	2002 State of Ori 2002 and Jan. 1, 4,708,000 4,327,000 ctions 23 00, 6-25-01 & 6-17-0 s EPA, Rockford Reg	2003 (1,427,0 (1,311,0)2 gional Office	
Owner Waste Ma 18370 Sor	Rei 2002 certi 2003 certi Solid Waste Last	maining Capacities: ified gate cu. yds. (tons ified gate cu. yds. (tons Audits e Mgt. Fees paid in 200 audited by Illinois EPA Facility inspected by	Illinois only Illinois only Jan. 1, 2 A 5-30-0 Illinoi Contacts Operat Waste 1 18370 5	2002 State of Ori 2002 and Jan. 1, 4,708,000 4,327,000 ctions 23 00, 6-25-01 & 6-17-0 s EPA, Rockford Reg	2003 (1,427,0 (1,311,0)2 gional Office	

**A subsidiary of Waste Management Inc. Midwest, 1001 Fannin, Suite 4000, Houston, TX 77002 * 713-512-6200. Regional Office: Waste Management of Illinois Inc., 720 Butterfield Road, Lombard, IL 60148 * 630-572-8800

2 630-232-7664

2 630-232-7664

Freeport Municipal Landfill #4 (Now Closed) County Stephenson Municipality Freeport 2133 S. Walnut Road Location Location 2 815-232-3821 Hours of operation Mon.-Fri.: 7 a.m. - 3 p.m.; Sat.: 7 a.m. - noon Wastes accepted Municipal, nonhazardous special* Tipping fee \$35 per ton Owner City of Freeport Operator City of Freeport *Generated within county; does not accept out-of-county wastes. **Facility Facts Identification number** 1770200015 Design capacity, airspace cu.yds. 1,300,000 Total permitted landfill area, acres 33 Permitted disposal area, acres 17 Highest permitted elevation, feet (msl) 855 2 Leachate monitoring stations **Groundwater monitoring wells** Methane collection system None Years remaining, estimated by landfill < 1 (4 months) Date/year to open -- Date/year to close 1987 - 4-5-03 1995-281-LFM #9 approved 6-28-02 allowed 25,000 additional cu. yds. of trash to be landfilled. Wastes Received: 2000, 2001, 2002 TOTAL WASTES ACCEPTED OUT-OF-STATE WASTES ACCEPTED gate cu. yds tons tons/day gate cu/yds. tons % of total 2000 0 123,690 37,482 144 0 0 2001 128,993 39.089 150 0 0 0 2002 122,232 37,040 142 0 2000 State of Origin: Illinois only 2001 State of Origin: Illinois only 2002 State of Origin: Illinois only Remaining Capacities: Jan. 1, 2002 and Jan. 1, 2003 2002 certified gate cu. yds. (tons) 35,000 (11,000)2003 certified gate cu. yds. (tons) 20,000 Estimated using calculation 5,000 cu. yds./month (used) times four months (life expectancy) equals 20,000 cu. yds. capacity remaining. **Audits and Inspections** Solid Waste Mgt. Fees paid in 2002 \$25,000 Last audited by Illinois EPA 12-5-00, 9-19-01 & 6-20-02 Facility inspected by Illinois EPA, Rockford Regional Office **Contacts** Owner Operator City of Freeport City of Freeport 230 W. Stephenson St. 230 W. Stephenson St. Freeport, IL 61032 Freeport, IL 61032

Contact: Reggie A. Taylor

2 815-599-5816

Contact: Reggie A. Taylor

2 815-599-5816

Land(Comp Landfill					
		(County	LaSalle		
		Munio	cipality	Ottawa		
		L	ocation	2840 E. 13th Road		
		Loca	tion 🕿	815-434-1808		
		Hours of op	eration	MonFri.: 6 a.m 4 p.m.;	Sat.: 6 a.m 11:30	a.m.
		Wastes ac	ccepted	Municipal, nonhazardous s	pecial	
		Tipp	ing fee	\$30 per ton		
			Owner	LandComp Corp.**		
		O _l	perator	LandComp Corp.		
			Facilit	y Facts		
		Identification n		0990808103		
	Design of	capacity, airspace		13,398,000		
	Total pern	nitted landfill area	a, acres	188		
	Perm	itted disposal area	a, acres	101.5		
	Highest permi	itted elevation, fee	et (msl)	680		
	Leac	hate monitoring s	tations	13		
	Groun	ndwater monitorin	g wells	38		
	M	ethane collection	system	Gas-to-energy (planned)		
	Years remaini	ing, estimated by l	landfill	33		
	Date/year to o	pen Date/year t	to close	11-6-98 - 2036		
		Wastes 1		2000, 2001, 2002		
	TOTAL V	Wastes I	Received:	2000, 2001, 2002	TE WASTES ACC	EPTED
	TOTAL V		Received:	2000, 2001, 2002 — OUT-OF-STA	TE WASTES ACC	EPTED % of total
2000		VASTES ACCEPT	Received:	2000, 2001, 2002 — OUT-OF-STA		
	gate cu. yds	VASTES ACCEPT tons	Received: ED tons/da	2000, 2001, 2002 OUT-OF-STA gate cu/yds.	tons	% of total
2001	gate cu. yds 587,393	vastes accept tons 177,998	Received: ED tons/da	2000, 2001, 2002 OUT-OF-STA gate cu/yds.	tons 0	% of total
2001 2002	gate cu. yds 587,393 633,336	VASTES ACCEPT tons 177,998 191,920 190,893	Received: tons/da 685 738 734	2000, 2001, 2002 OUT-OF-STA y gate cu/yds. 0 0 0	0 0 0	% of total 0
2001 2002	gate cu. yds 587,393 633,336 629,947 e of Origin: Illinois only	vastes accept tons 177,998 191,920 190,893 2001 State of O	Received: TED tons/day 685 738 734 Origin: Illino	2000, 2001, 2002 OUT-OF-STA y gate cu/yds. 0 0 0	tons 0 0 0 gin: Illinois only	% of total 0
2001 2002	gate cu. yds 587,393 633,336 629,947 e of Origin: Illinois only R	vastes accept tons 177,998 191,920 190,893 2001 State of O	Received: tons/da 685 738 734 Origin: Illino	2000, 2001, 2002 OUT-OF-STA y gate cu/yds. 0 0 0 sis only 2002 State of Ori	tons 0 0 0 gin: Illinois only	% of total 0 0 0
2001 2002	gate cu. yds 587,393 633,336 629,947 e of Origin: Illinois only R 2002 cer	vastes accept tons 177,998 191,920 190,893 2001 State of C emaining Capa	Received: tons/da 685 738 734 Origin: Illino cities: Ja	2000, 2001, 2002 OUT-OF-STA y gate cu/yds. 0 0 0 is only 2002 State of Ori n. 1, 2002 and Jan. 1,	tons 0 0 0 gin: Illinois only 2003	% of total 0 0 0 0
2001 2002	gate cu. yds 587,393 633,336 629,947 e of Origin: Illinois only R 2002 cer	tons 177,998 191,920 190,893 2001 State of Oemaining Capartified gate cu. yds	tons/day 685 738 734 Origin: Illino cities: Ja a. (tons)	2000, 2001, 2002 OUT-OF-STA y gate cu/yds. 0 0 0 sis only 2002 State of Ori n. 1, 2002 and Jan. 1, 21,582,000 21,002,000	tons 0 0 0 gin: Illinois only 2003	% of total 0 0 0 0
2001 2002	gate cu. yds 587,393 633,336 629,947 e of Origin: Illinois only R 2002 cer 2003 cer	tons 177,998 191,920 190,893 2001 State of Cemaining Capa rtified gate cu. yds	tons/day 685 738 734 Origin: Illino cities: Ja s. (tons)	2000, 2001, 2002 OUT-OF-STA y gate cu/yds. 0 0 0 is only 2002 State of Ori n. 1, 2002 and Jan. 1, 21,582,000 21,002,000 Inspections	tons 0 0 0 gin: Illinois only 2003	% of total 0 0 0 0
2001 2002	gate cu. yds 587,393 633,336 629,947 e of Origin: Illinois only R 2002 cer 2003 cer	tons 177,998 191,920 190,893 2001 State of Oemaining Capa rtified gate cu. yds rtified gate cu. yds	tons/day 685 738 734 Origin: Illino cities: Ja s. (tons) c. (tons) udits and in 2002	2000, 2001, 2002 OUT-OF-STA y gate cu/yds. 0 0 0 sis only 2002 State of Ori n. 1, 2002 and Jan. 1, 21,582,000 21,002,000 Inspections \$139,237	tons 0 0 0 gin: Illinois only 2003 (6,540, (6,364,	% of total 0 0 0 0
2001 2002	gate cu. yds 587,393 633,336 629,947 e of Origin: Illinois only R 2002 cer 2003 cer	tons 177,998 191,920 190,893 2001 State of Oemaining Capa rtified gate cu. yds rtified gate cu. yds A ste Mgt. Fees paid	tons/day 685 738 734 Origin: Illino cities: Ja cities: Ja cities: Ja din 2002 ois EPA	2000, 2001, 2002 OUT-OF-STA y gate cu/yds. 0 0 0 0 is only 2002 State of Ori n. 1, 2002 and Jan. 1, 21,582,000 21,002,000 Inspections \$139,237 11-14-00, 5-15-01 & 6-4-0	tons 0 0 0 gin: Illinois only 2003 (6,540, (6,364,	% of total 0 0 0 0 0 0 0 0 0 0 0 0 0 0 0 0 0 0 0
2001 2002	gate cu. yds 587,393 633,336 629,947 e of Origin: Illinois only R 2002 cer 2003 cer	tons 177,998 191,920 190,893 2001 State of Oemaining Capa rtified gate cu. yds rtified gate cu. yds	tons/day 685 738 734 Origin: Illino cities: Ja cities: Ja cities: Ja din 2002 ois EPA	2000, 2001, 2002 OUT-OF-STA y gate cu/yds. 0 0 0 sis only 2002 State of Ori n. 1, 2002 and Jan. 1, 21,582,000 21,002,000 Inspections \$139,237	tons 0 0 0 gin: Illinois only 2003 (6,540, (6,364,	% of total 0 0 0 0 0 0 0 0 0 0 0 0 0 0 0 0 0 0 0
2001 2002	gate cu. yds 587,393 633,336 629,947 e of Origin: Illinois only R 2002 cer 2003 cer	tons 177,998 191,920 190,893 2001 State of Oemaining Capa rtified gate cu. yds rtified gate cu. yds A ste Mgt. Fees paid	Received: tons/da 685 738 734 Origin: Illino cities: Ja cities: Ja citons) udits and in 2002 ois EPA cted by	2000, 2001, 2002 OUT-OF-STA y gate cu/yds. 0 0 0 0 2002 State of Ori n. 1, 2002 and Jan. 1, 21,582,000 21,002,000 Inspections \$139,237 11-14-00, 5-15-01 & 6-4-0 LaSalle Co. Dept. of Enviru Illinois EPA, Rockford Reg	tons 0 0 0 gin: Illinois only 2003 (6,540, (6,364,	% of total 0 0 0 0 0 0 0 0 0 0 0 0 0 0 0 0 0 0 0
	gate cu. yds 587,393 633,336 629,947 e of Origin: Illinois only R 2002 cer 2003 cer	tons 177,998 191,920 190,893 2001 State of Oemaining Capa rtified gate cu. yds rtified gate cu. yds A ste Mgt. Fees paid	tons/day 685 738 734 Origin: Illino cities: Ja c. (tons) c. (tons) udits and in 2002 ois EPA cted by Con	2000, 2001, 2002 OUT-OF-STA y gate cu/yds. 0 0 0 0 sis only 2002 State of Ori n. 1, 2002 and Jan. 1, 21,582,000 21,002,000 Inspections \$139,237 11-14-00, 5-15-01 & 6-4-0 LaSalle Co. Dept. of Envirullinois EPA, Rockford Reg	tons 0 0 0 gin: Illinois only 2003 (6,540, (6,364,	% of total 0 0 0 0 0 0 0 0 0 0 0 0 0 0 0 0 0 0 0
2001 2002 2000 State	gate cu. yds 587,393 633,336 629,947 e of Origin: Illinois only R 2002 cer 2003 cer	tons 177,998 191,920 190,893 2001 State of Oemaining Capa rtified gate cu. yds rtified gate cu. yds A ste Mgt. Fees paid	Received: tons/day 685 738 734 Origin: Illino cities: Ja s. (tons) udits and in 2002 ois EPA cted by Con	2000, 2001, 2002 OUT-OF-STA y gate cu/yds. 0 0 0 0 2002 State of Ori n. 1, 2002 and Jan. 1, 21,582,000 21,002,000 Inspections \$139,237 11-14-00, 5-15-01 & 6-4-0 LaSalle Co. Dept. of Enviru Illinois EPA, Rockford Reg	tons 0 0 0 gin: Illinois only 2003 (6,540, (6,364,	% of total 0 0 0 0 0 0 0 0 0 0 0 0 0 0 0 0 0 0 0

LandComp Corp.**

LandComp Corp.

13832 S. Kostner Ave.

P.O. Box 520

Crestwood, IL 60445

Contact: Brian Holcomb

708-824-3060

Contact: Mark Dykema

815-434-1808

**A subsidiary of Allied Waste Industries Inc., 15880 N. Greenway-Hayden Loop, Suite 100, Scottsdale, AZ 85260 * 480-627-2700. Regional Office: 13832 S. Kostner, Crestwood, IL 60445 * 708-824-3060

Lee County Landfill County Lee Municipality Dixon 1214 S. Bataan Road Location **Location** 815-288-4607 Hours of operation Mon.-Fri.: 6 a.m. - 6 p.m. Wastes accepted Municipal, nonhazardous special Tipping fee N/A Owner Lee County Landfill Inc.** Lee County Landfill Inc.** Operator Facility Facts

Facility Facts					
Identification number	1030205110				
Design capacity, airspace cu.yds.	17,000,000				
Total permitted landfill area, acres	223				
Permitted disposal area, acres	142				
Highest permitted elevation, feet (msl)	869				
Leachate monitoring stations	3				
Groundwater monitoring wells	38				
Methane collection system	Active System				
Years remaining, estimated by landfill	6				
Date/year to open Date/year to close	11-11-98 - 2014*				

^{*}As site capacity decreases, it is anticipated at the "gate" volume will also decrease, extending life of site.

Wastes Received: 2000, 2001, 2002

	TOTAL WASTES ACCEPTED			OUT-OF-STATE WASTES ACCEPTED		
	gate cu. yds	tons	tons/day	gate cu/yds.	tons	% of total
2000	3,052,273	924,931	3,557	0	0	0
2001	3,440,363	1,042,534	4,010	102,024	30,916	3
2002	3,444,057	1,043,654	4,014	91,022	27,582	3
2000 State	of Origin: Illinois only	2001 State of	Origin: Illinois, Io	wa. Wisconsin	2002 State of Origin:	Illinois, Iowa,

Wisconsin

Remaining Capacities: Jan. 1, 2002 and Jan. 1, 2003

e 1	, , .		
2002 certified gate cu. yds. (tons)	23,017,000	(6,975,000)	
2003 certified gate cu. yds. (tons)	20,361,000	(6,170,000)	

Audits and Inspections				
Solid Waste Mgt. Fees paid in 2002	\$895,532			
Last audited by Illinois EPA	3-7-01 & 5-7-02			
Facility inspected by	Illinois EPA, Rockford Regional Office			

Contacts

Owner Operator Lee County Landfill Inc.** Lee County Landfill Inc.** 13832 S. Kostner 1214 S. Bataan Road

Crestwood, IL 60445 Dixon, IL 61021 Contact: Brian Holcomb Contact: Dave Geier **2** 708-824-3060 **2** 815-288-4607

^{**}A subsidiary of Allied Waste Industries Inc., 15880 N. Greenway-Hayden Loop, Suite 100, Scottsdale, AZ 85260 * 480-627-2700. Regional Office: 13832 S. Kostner, Crestwood, IL 60445 * 708-824-3060

Onya	Orchard Hills	S Landfill*				
			County (Ogle		
		Mur		Davis Junction		
				3290 Highway 251		
				315-874-9000		
		Hours of o	•	MonFri.: 6 a.m 4:30 p	· · · · · · · · · · · · · · · · · · ·	2 noon
			_	Municipal, nonhazardous	s special	
		Tij		S45 per ton	IC11 1	
				Onyx Orchard Hills Land		
*New nan	ne and owner/operato		Operator (Onyx Orchard Hills Land	IIII Inc. ***	
TVCW Hull	ne una ownen/operato	1 10 0 00	Facility	Facts		
		Identification	•	410175005		
	Desig	n capacity, airspac	ce cu.yds. 2	25,740,745		
	Total pe	rmitted landfill ar	ea, acres	333		
	Per	mitted disposal ar	rea, acres	75*		
	Highest per	mitted elevation, f	feet (msl)	381.5		
	Le	achate monitoring	g stations 9)		
	Gro	undwater monitor	ring wells	12		
		Methane collection	-	Active		
		ining, estimated b	-	13		
	-	o open Date/yea		-13-98 - 2014		
*Pending	permit application (Le	og #2002-046) for 1	7,650,000 cu. y	ds. air space (vertical an	d horizontal expans	ion).
		Waste	s Received:	2000, 2001, 2002		
		WASTES ACCEI			CATE WASTES A	CCEPTED % of total
•	gate cu. yds	tons	tons/day	gate cu/yds.	tons	
2000	2,600,000	787,879	3,030	132	40	0
2001	3,515,139	1,065,194	4,097	15,138	4,587	0
2002	4,413,427	1,337,402	5,144	25,663	7,777	1
2000 State	e of Origin: Illinois, V			Illinois, Wisconsin 20 . 1, 2002 and Jan. 1	02 State of Origin:	Illinois, Wiscons
		certified gate cu. y		56,879,000	•	36,000)
	2003 (certified gate cu. y	ds. (tons)	56,197,000	(17,0	29,000)
			Audits and I	nspections		
	Solid W	aste Mgt. Fees pai	id in 2002	\$918,614		
]	Last audited by Illi	inois EPA	3-28-01 & 3-13-02		
		Facility insp	-	Ogle County Solid Waste		artment & Illinois
				EPA, Rockford Regional	Опісе	
			Conta	acts		
Owner				perator		
-	hard Hills Landfill Inc	C.**		nyx Orchard Hills Landf		
2200 High	nway 251 South		82	290 Highway 251 South		
-	-		_		`	
Davis Jun	ction, IL 61020 Chris Peters, General	M		avis Junction, IL 61020 ontact: Chris Peters, Ge		

**An affiliate of Onyx North America, 125 S. 84th St., Suite 200, Milwaukee, WI 53214 and a subsidiary of Vivendi Environmental, France * 414-479-7800 * Regional office: 1525 Kautz Road, Suite 1000, West Chicago, IL 60185 * 630-762-8000

2 815-874-9000

2 815-874-9000

Prairie Hill Recycling and Disposal Facility County Whiteside Municipality Morrison Location 18762 Lincoln Road Location 2 815-772-7308 Hours of operation Mon.-Fri.: 7 a.m. - 4 p.m.; Sat.: 7 a.m. - noon Wastes accepted Municipal only Tipping fee \$19 per ton Owner Whiteside County Operator Waste Management of Illinois Inc.** **Facility Facts Identification number** 1950350014 Design capacity, airspace cu.yds. 28.300.000* Total permitted landfill area, acres Permitted disposal area, acres 226* Highest permitted elevation, feet (msl) 877 12 Leachate monitoring stations **Groundwater monitoring wells** 41 Methane collection system None Years remaining, estimated by landfill 40 Date/year to open -- Date/year to close 8-26-96 - 2042 *Operation of Phase 2, Cell 2 (6.1 ac.) is permitted as of 7-20-00. **Wastes Received:** 2000, 2001, 2002 TOTAL WASTES ACCEPTED OUT-OF-STATE WASTES ACCEPTED gate cu. yds tons tons/day gate cu/yds. tons % of total 2000 93,957 569,635 172,617 664 28,472 16 2001 704,830 213,585 821 61,444 18.619 9 2002 648,129 196,403 755 59,014 17,883 9 2000 State of Origin: Illinois, Iowa 2001 State of Origin: Illinois, Iowa 2002 State of Origin: Illinois, Iowa Remaining Capacities: Jan. 1, 2002 and Jan. 1, 2003 2002 certified gate cu. yds. (tons) 48,153,000 (14,592,000)2003 certified gate cu. yds. (tons) 50,005,000 (15,153,000)**Audits and Inspections** Solid Waste Mgt. Fees paid in 2002 \$159,821 Last audited by Illinois EPA 4-4-01 & 3-14-02 Facility inspected by Illinois EPA, Rockford Regional Office **Contacts** Owner Operator Waste Management of Illinois Inc.** Whiteside County

Whiteside County Courthouse, 200 E. Knox St. 18762 Lincoln Road Morrison, IL 61270 Morrison, IL 61270 Contact: Peter Petrowsky Contact: Ian Johnson **2** 815-772-7651 **2** 630-232-7664

^{**}A subsidiary of Waste Management Inc. Midwest, 1001 Fannin, Suite 4000, Houston, TX 77002 * 713-512-6200. Regional Office: Waste Management of Illinois Inc., 720 Butterfield Road, Lombard, IL 60148 * 630-572-8800

	elle Municipal I			1		
		3.5	County Og			
		Mui		ment Township		
	_	τ.		13 Mulford Road		_
	_			5-384-4251	C - t 7	11
		Hours of o	-	onFri.: 7 a.m 3:30 p inicipal, nonhazardous		- 11 am
				5 per ton	speciai	
		11		y of Rochelle		
				chelle Waste Disposal		
		<u> </u>	<u>operator</u> Ro	enene waste Bisposar		
			Facility F	acts		
		Identification	number 14	18030020		
	Design	capacity, airspac	ce cu.yds. 1,8	27,900		
	Total pern	nitted landfill ar	rea, acres N/A	A		
	Perm	nitted disposal ar	rea, acres 80.	.6		
	Highest perm	itted elevation,	feet (msl) 876	6		
		chate monitoring				
		ndwater monitor				
		lethane collection		res		
	Years remain	ing, estimated b				
	Date/year to	open Date/yea	r to close 6-3	30-72 - 2006		
		Waste	s Received: 20	000, 2001, 2002		
	TOTAL V gate cu. yds	VASTES ACCEI tons	PTED tons/day	OUT-OF-ST.	ATE WASTES A tons	.CCEPTED % of total
000	288,000	87,273	336	0	0	0
		· · · · · · · · · · · · · · · · · · ·				
2001	318,000	96,364	371	0	0	0
000 54-4	328,000	99,394	382	0	0	0
000 State	e of Origin: Illinois only		f Origin: Illinois or	1, 2002 state of Or	rigin: Illinois only	
		rtified gate cu. y		1,416,000		429,000)
	2003 cei	rtified gate cu. y	ds. (tons)	1,270,000	()	385,000)
			Audits and Ins	spections		
	Solid Was	ste Mgt. Fees pai	id in 2002 \$4.	,947		
	La	st audited by Illi	inois EPA 8-1	14-00, 7-25-01 & 5-22-	02	
		Facility ins		le County Solid Waste A, Rockford Regional C		oartment & Illinoi
			Contac	ts		
)wner			Оре	erator		
ity of Ro	ochelle		Roc	helle Waste Disposal		
only of Ixo				O 1377 C . 1377 C	301B	
Sixth Stre	et & Fifth Avenue			0 Wansford Way, Ste. 2	201B	
Sixth Stre Rochelle,	IL 61068		Roc	kford, IL 61109		
Sixth Stre Rochelle,	IL 61068 Joe Salitros		Roc Con			

815-562-6718

815-561-2000

Winnebago	Rec	lamat	ion	Service
,,,,,,,,,,				201 1100

County	Winnebago
Municipality	Rockford
Location	8403 Lindenwood Road
Location T	815-874-4806
Hours of operation	MonFri.: 6:30 a.m 3:30 p.m.; Sat.: 8 a.m 11 am
Wastes accepted	Municipal, nonhazardous special
Tipping fee	\$58 per ton
Owner	Winnebago Reclamation Service Inc.
Operator	Winnebago Reclamation Service Inc.

Facility Facts

Facil	ity racis
Identification number	2018080001
Design capacity, airspace cu.yds.	21,012,300*
Total permitted landfill area, acres	235
Permitted disposal area, acres	43***
Highest permitted elevation, feet (msl)	865
Leachate monitoring stations	6
Groundwater monitoring wells	45
Methane collection system	Gas-to-energy
Years remaining, estimated by landfill	4
Date/year to open Date/year to close	4-30-72 - 2006
	_

^{*}After approval for Phase 2 cell of 12.1 million cu yds in 2000. ***Seeking expansion to 70 acres. Permit application (Log #2003-239) received 6-25-03 and is pending Illinois EPA approval. Potential capacity of 1,798,840 in-place cubic yards is not yet approved.

Wastes Received: 2000, 2001, 2002

	TOTAL WA	ASTES ACCEI	PTED	OUT-OF-ST	TE WASTES ACC	CEPTED
	gate cu. yds	tons	tons/day	gate cu/yds.	tons	% of total
2000	1,098,657	332,926	1,280	0	0	0
2001	1,517,488	459,845	1,769	0	0	0
2002	1,369,926	415,129	1,597	0	0	0
2000 State	e of Origin: Illinois only	2001 State of	Origin: Illinois only	2002 State of Or	igin: Illinois only	

Remaining Capacities: Jan. 1, 2002 and Jan. 1, 2003

2002 certified gate cu. yds. (tons)	6,124,000	(1,856,000)	
2003 certified gate cu. yds. (tons)	5,816,000	(1,762,000)	

Audits and Inspections

Solid Waste Mgt. Fees paid in 2002	\$227,481
Last audited by Illinois EPA	8-15-00, 7-26-01 & 5-23-02
Facility inspected by	Illinois EPA, Rockford Regional Office

iemy inspected by immois El 11, Rockford Regional Office

Contacts

Owner Winnebago Reclamation Service Inc.

8403 Lindenwood Road Rockford, IL 61109 Contact: John Lichty \$\mathbb{R}\$ 815-874-4806

OperatorWinnebago Reclamation Service Inc.

8403 Lindenwood Road Rockford, IL 61109 Contact: John Lichty

2 815-874-4806

	County	Lee	
	Municipality	Dixon	
	Location	1214 S. Bataan Road	
	Location 🖀	815-288-4607	
	Hours of operation	Mon Sun. 24 hours per day	
	Wastes accepted	Landscape Waste Only	
	Tipping fee	N/A	
	Owner	Lee County Landfill Inc.**	
	Operator	Lee County Landfill Inc.**	
Replaced Dixon/Grop	p #2 Compost Site (see p. R1-21)		
	Facili	ity Facts	
	Identification number	1030205110	
	Opened, year	2002	
	Facility acreage	N/A	
Opened on 4-26-02			
	Wastes Received	1: 2000, 2001, 2002	
	Tons per year	Tons per day (average)	
2000	0	0	
2001	0	0	
2002	0	0	
Active, but waste rec	eipts unknown.		
	Insp	ections	
	Facility inspected by	Illinois EPA, Rockford Regional Office	
	Ca		
Owner	Co	ntacts Operator	
	I **	_	
Lee County Landfill	IIIC.***	Lee County Landfill Inc.**	
Steve Smith		Dave Geier or Rick Humphrey	
13832 S. Kostner	5	1214 S. Bataan Road	
Crestwood, IL 6044	·J	Dixon, IL 61021 ☎ 815-288-4607	
		■ 013 200° 1 007	
2 708-824-3060		nway-Hayden Loop, Suite 100, Scottsdale, AZ 85260 * 480-62	

	County	Carroll
	Municipality	Lanark
	Location	Route 64 & Shannon Road
	Location T	815-938-3602
	Hours of operation	Mon Fri.: 7 a.m 3:30 p.m.
	Wastes accepted	Municipal, recyclables
	Tipping fee	\$40/ton
	Owner	Moring Disposal Inc.
	Operator	MDI Environmental Systems
	Facil	ity Facts
	Identification number	0150100001
	Opened, year	1994
	Facility acreage	N/A
	Wastes Received	d: 2000, 2001, 2002
	Tons per year	Tons per day (average)
2000	31,000	120
2001	36,400	140
2002	41,280	160
	Insp	pections
	Facility inspected by	Illinois EPA, Rockford Regional Office
	Co	ontacts
Owner		Operator
Moring Disposal Inc.		MDI Environmental Systems
Dennis R. Pate		Dennis R. Pate
806 E. Main		P.O. Box 158
Forreston, IL 61030		Forreston, IL 61030
■ 815-938-3602		☎ 815-493-6331

County	LaSalle
Municipality	Mendota
Location	First Avenue, behind fairgrounds
Location 🖀	815-539-7459
Hours of operation	Mon Sat.: 6 a.m 4:30 p.m.
Wastes accepted	Municipal*
Tipping fee	N/A
Owner	City of Mendota
Operator	Waste Management of Illinois Inc.**
*City-generated wastes only	
Faci	lity Facts
Identification number	0990550013
Opened, year	1991
Facility acreage	5
Wastes Receive	ed: 2000, 2001, 2002
Tons per year	Tons per day (average)
2000 0	0
2001 0	0
2002 0	0
Illinois EPA inspector said the site was inactive in 2001 and 2	002.
Ins	pections
Facility inspected by	Illinois EPA, Rockford Regional Office & LaSalle Co. Dept. o

	~				
•	`^	n	ta	•	tc

Owner Operator

City of Mendota Waste Management of Illinois Inc.**

607 Eighth Ave. 720 E. Butterfield Road

Mendota, IL 61342 Lombard, IL 60148

815-539-7459 630-572-8800

^{**}A subsidiary of Waste Management Inc. Midwest, 1001 Fannin, Suite 4000, Houston, TX 77002 * 713-512-6200. Regional Office: Waste Management of Illinois Inc., 720 Butterfield Road, Lombard, IL 60148 * 630-572-8800

	Count	InDavines
	County	JoDaviess Elizabeth
	Municipality Location	Route 20 West
	Location The Locat	815-777-0672
	Hours of operation	MonFri.: 8 a.m 3 p.m.; Sat.: 8 a.m11 a.m.
	Wastes accepted	Municipal, recyclables
	Tipping fee	N/A
	Owner	Montgomery Trucking
	Operator	Montgomery Trucking Montgomery Trucking
	Орегии	Hongonery Hueking
	Facil	ity Facts
	Identification number	0850155009
	Opened, year	1997
	Facility acreage	1.32
	Wastes Received	d: 2000, 2001, 2002
To	ons per year	Tons per day (average)
2000	0	0
2001	0	0
2002	0	0
Active, but waste receipts u		
	Insp	pections
	Facility inspected by	Illinois EPA, Rockford Regional Office
	Co	ontacts
Owner		Operator
Montgomery Trucking		Montgomery Trucking
929 Fulton St.		929 Fulton St.
Galena, IL 61036		Galena, IL 61036
8 815-777-0672		2 815-777-0672

	County	Bureau
	Municipality	Princeton
	Location	101 Peggy Lane
	Location 🖀	815-875-1682
	Hours of operation	Mon Fri.: 7 a.m 3:30 p.m.; Sat.: 8 a.m noon
	Wastes accepted	Municipal, recyclables
	Tipping fee	N/A
	Owner	City of Princeton
	Operator	City of Princeton
	Facil	ity Facts
	Identification number	0110850012
	Opened, year	1993
	Facility acreage	5
	Wastes Received	1: 2000, 2001, 2002
	Tons per year	Tons per day (average)
2000	11,927	43
001	0	0
002	16,072	59
	Insr	pections
	Facility inspected by	Illinois EPA, Rockford Regional Office
	Со	ntacts
Owner		Operator
JWHEI		City of Princeton
City of Princeton		
City of Princeton Steve Wright		Steve Wright
City of Princeton Steve Wright 2 S. Main St.		2 S. Main St.
City of Princeton Steve Wright		

Municipality Savanna		County	Carroll
Location		Municipality	Savanna
Hours of operation Tue Wed.: 8 a.m 11:30 a.m.; Sat.: 8 a.m noon		Location	Chamber of Commerce Industrial Park, Portland Avenue
Wastes accepted Municipal, landscape waste, recyclables		Location 🕿	815-273-2251
Tipping fee N/A		Hours of operation	Tue Wed.: 8 a.m 11:30 a.m.; Sat.: 8 a.m noon
Owner City of Savanna			Municipal, landscape waste, recyclables
City of Savanna			
Facility Facts Identification number 0150250005 Opened, year 1990			•
Identification number 0150250005		Operator	City of Savanna
Opened, year 1990		Fac	ility Facts
Facility acreage 1		Identification number	0150250005
Facility acreage 1			
Tons per year Tons per day (average) 2000 0 0 2001 0 0 2002 0 0 Active, but waste receipts unknown Tacility inspected by Illinois EPA, Rockford Regional Office Contacts Owner Operator City of Savanna 101 Main St. Savanna, IL 61074 Savanna, IL 61074			1
Tons per year Tons per day (average) 2000 0 0 2001 0 0 2002 0 0 Active, but waste receipts unknown Tacility inspected by Illinois EPA, Rockford Regional Office Contacts Owner Operator City of Savanna 101 Main St. Savanna, IL 61074 Savanna, IL 61074			
2000 0 0 0			
2001 0 2002 0 0 Active, but waste receipts unknown Inspections Facility inspected by Illinois EPA, Rockford Regional Office Contacts Owner Operator City of Savanna Savanna, IL 61074 Savanna, IL 61074		Tons per year	Tons per day (average)
Contacts City of Savanna	000	0	0
Active, but waste receipts unknown Inspections Facility inspected by Illinois EPA, Rockford Regional Office Contacts Owner Operator City of Savanna Savanna, IL 61074 Savanna, IL 61074			
Tacility inspected by Illinois EPA, Rockford Regional Office Contacts Owner Operator City of Savanna City of Savanna City of Savanna 101 Main St. Savanna, IL 61074 Savanna, IL 61074		*	0
Contacts Owner City of Savanna 101 Main St. Savanna, IL 61074 Facility inspected by Illinois EPA, Rockford Regional Office Contacts Operator City of Savanna 101 Main St. Savanna, IL 61074	active, but waste recei		spections
Owner Operator City of Savanna City of Savanna 101 Main St. 101 Main St. Savanna, IL 61074 Savanna, IL 61074			-
City of Savanna City of Savanna 101 Main St. Savanna, IL 61074 City of Savanna 101 Main St. Savanna, IL 61074		C	Contacts
101 Main St. 101 Main St. Savanna, IL 61074 Savanna, IL 61074	Owner		Operator
101 Main St. 101 Main St. Savanna, IL 61074 Savanna, IL 61074	City of Savanna		City of Savanna
			101 Main St.
≅ 815-273-2251 ≅ 815-273-2251	avanna, IL 61074		
	815-273-2251		☎ 815-273-2251

Vinnebago Toscoe 3125 N. Second St. 15-389-6180 Mon Sat.: 4:30 a.m 6 p.m. Municipal, landscape waste U/A Vaste Management of Wisconsin Inc.** Vaste Management of Wisconsin Inc.** Vaste Management of Wisconsin Inc.**
15-389-6180 Mon Sat.: 4:30 a.m 6 p.m. Municipal, landscape waste I/A Waste Management of Wisconsin Inc.** Waste Management of Wisconsin Inc.** Facts 010400008
Mon Sat.: 4:30 a.m 6 p.m. Municipal, landscape waste I/A Vaste Management of Wisconsin Inc.** Vaste Management of Wisconsin Inc.** Facts 010400008
Municipal, landscape waste I/A Waste Management of Wisconsin Inc.** Waste Management of Wisconsin Inc.** Facts 010400008
I/A Vaste Management of Wisconsin Inc.** Vaste Management of Wisconsin Inc.** Facts 010400008
Vaste Management of Wisconsin Inc.** Vaste Management of Wisconsin Inc.** Facts 010400008
Vaste Management of Wisconsin Inc.** Facts 010400008
Facts 010400008
010400008
984
V/A
2000, 2001, 2002
Tons per day (average)
336
300
272
ions
llinois EPA, Rockford Regional Office
cts
Operator
Vaste Management of Wisconsin Inc.**
Carol Casey Kubley
3125 N. 2nd St.
Roscoe, IL 61073
₹ 815-389-6180
Suite 4000, Houston, TX 77002 * 713-512-6200.

DeKalb County Landfill Compost Facil	nty	
County	DeKalb	
Municipality	DeKalb	
Location	18370 Somonauk Road	
Location 🖀	815-758-6906	
Hours of operation	Mon Fri.: 7 a.m 3:30 pm.	
Wastes Accepted	Grass, Leaves, Brush, Vegetab	
Owner	Waste Management of Illinois	
Operator	Waste Management of Illinois	Inc.**
Facility Facts		
Identification number	0378020001	
Date/Year Open - Date/Year Closed	2-8-90 -	
Permit Expires	1-15-06	
Facility Inspected By	Illinois EPA, Rockford Regiona	al Office
Permit renewed on 1-26-01 for five more years		
Landscape Waste Received (cu. yds): 2000, 2001 & 2002		
Grass	Leaves	Brush
cu. yds.	cu. yds.	cu. yds.
2000 0	0	0
2001 0	0	0
2002 0 Records did not itemize landscape waste components.	0	0
2000 tons per year 2001 tons per year 2002 tons per year	12,618 13,585 15,681	
<u> </u>		
2002 Amounts Used/Sold (cubic yards)		
•	Composted	Chipped/Shredded
•	Composted 0	Chipped/Shredded
Land Reclamation	•	
Land Reclamation Daily Landfill Cover	0 0	0
Land Reclamation Daily Landfill Cover Final Landfill Cover	0 0 0	0
Land Reclamation Daily Landfill Cover	0 0	0 0 0
Land Reclamation Daily Landfill Cover Final Landfill Cover Landscaping	0 0 0 0 10,477	0 0 0 0
Land Reclamation Daily Landfill Cover Final Landfill Cover Landscaping Land Application at Agronomic Rates	0 0 0 10,477 0	0 0 0 0
Land Reclamation Daily Landfill Cover Final Landfill Cover Landscaping Land Application at Agronomic Rates Other TOTAL	0 0 0 10,477 0	0 0 0 0 0
Land Reclamation Daily Landfill Cover Final Landfill Cover Landscaping Land Application at Agronomic Rates Other TOTAL	0 0 0 10,477 0	0 0 0 0 0
Land Reclamation Daily Landfill Cover Final Landfill Cover Landscaping Land Application at Agronomic Rates Other TOTAL Contacts Owner	0 0 0 10,477 0 0 0 10,477	0 0 0 0 0 0 0
Land Reclamation Daily Landfill Cover Final Landfill Cover Landscaping Land Application at Agronomic Rates Other TOTAL Contacts Owner Waste Management of Illinois Inc.**	0 0 0 10,477 0 0 10,477 Operator Waste Management of Illinois In	0 0 0 0 0 0 0
Land Reclamation Daily Landfill Cover Final Landfill Cover Landscaping Land Application at Agronomic Rates Other TOTAL Contacts Owner Waste Management of Illinois Inc.** Dale Hoekstra	0 0 0 10,477 0 0 10,477 Operator Waste Management of Illinois In Dale Hoekstra	0 0 0 0 0 0 0
Land Reclamation Daily Landfill Cover Final Landfill Cover Landscaping Land Application at Agronomic Rates Other TOTAL Contacts Owner Waste Management of Illinois Inc.** Dale Hoekstra 18370 Somonauk Road	0 0 0 10,477 0 0 10,477 Operator Waste Management of Illinois In Dale Hoekstra 18370 Somonauk Road	0 0 0 0 0 0 0
Land Reclamation Daily Landfill Cover Final Landfill Cover Landscaping Land Application at Agronomic Rates Other TOTAL Contacts Owner Waste Management of Illinois Inc.**	0 0 0 10,477 0 0 10,477 Operator Waste Management of Illinois In Dale Hoekstra	0 0 0 0 0 0 0

	ROP Landfill #2 Compost Fac		
	County	Lee Dixon	
	Municipality Location	1279 N. Bataan Road	
	Location Location	815-288-4607	
	Hours of operation	N/A*	
	Wastes Accepted	N/A	
	Owner	City of Dixon	
	Operator	Allied Waste Industries of	f Illinois**
*Seek to close	this site after Lee County Landfill's landscape v	waste transfer facility opened	on 4-26-02.
Facility Facts			
	Identification number	1038010002	
	Date/Year Open - Date/Year Closed	12-20-89 - 2000	
	Permit Expires	2-8-03	
	Facility Inspected By	Illinois EPA, Rockford Re	egional Office
Certificate of C	closure approved 4-22-03	minois El 71, Rockford Re	egional Office
	aste Received (cu. yds): 2000, 2001 & 2002		
-	Grass	Leaves	Brush
	cu. yds.	cu. yds.	cu. yds.
2000	0	0	0
2001	0	0	0
2002	0	0	0
	2000 tons per year 2001 tons per year	Ç	0
	2002 tons per year		0
2002 Amounts	Used/Sold (cubic yards)		
	•	Composted	Chipped/Shredded
	Land Reclamation	0	0
	Daily Landfill Cover	0	0
	Final Landfill Cover	0	0
	Landscaping	0	0
I and Annli	cation at Agronomic Rates	0	0
Land Appn			
	Other	0	0
	TOTAL	0	0
Contacts			
		Operator	
Owner		Operator	
Owner City of Dixon		Allied Waste Industries of	Illinois**
Owner City of Dixon Director of Pub	olic Works or Mayor	Allied Waste Industries of Steve Smith	Illinois**
Contacts Owner City of Dixon Director of Pub 121 W. Second Dixon, IL 610	St.	Allied Waste Industries of	Illinois**

**A subsidiary of Allied Waste Industries Inc., 15880 N. Greenway-Hayden Loop, Suite 100, Scottsdale, AZ 85260 * 480-627-2700. Regional Office: 13832 S. Kostner, Crestwood, IL 60445 * 708-824-3060

2 815-288-1485

2 708-824-3060

Municipality Freeport 2133 S. Walmut Road Location 2133 S. Walmut Road Location 2135 S. Walmut Road Location 2135 S. Walmut Road Location 2135 S. Walmut Road Mon Fri.: 7 a.m 3 p.m. Mon Fri.: 7 a.m 3 p.m. Grass, Leaves, Brush City of Freeport City of Free	County	Stephenson	
Location	·	-	
Hours of operation Wastes Accepted Grass, Leaves, Brush City of Freeport		•	
Wastes Accepted Orans, Leaves, Brush Owner City of Freeport	Location 2	815-232-3821	
Owner	Hours of operation	Mon Fri.: 7 a.m 3 p.m.	•
City of Freeport	Wastes Accepted		
Identification number	Owner		
Identification number 1770200015 1770200015 3-23-90 -	Operator	City of Freeport	
Date/Year Open - Date/Year Closed 3-23-90 -	acility Facts		
Permit Expires 11-28-03	Identification number	1770200015	
Facility Inspected By Illinois EPA, Rockford Regional Office	Date/Year Open - Date/Year Closed	3-23-90 -	
Landscape Waste Received (cu. yds): 2000, 2001 & 2002	Permit Expires	11-28-03	
Grass Leaves Brush cu. yds. cu. yd	Facility Inspected By	Illinois EPA, Rockford Reg	ional Office
Grass Leaves Brush cu. yds. cu. yd	andscane Waste Received (cu. vds): 2000-2001 & 2002		
cu. yds. cu. yds. cu. yds. 2000 5,458 3,023 331 2001 490 226 71 2002 322 246 53 Total Landscape Waste Received (tons): 2000, 2001 & 2002 2000 tons per year 2,670 2001 tons per year 2,829 2002 Amounts Used/Sold (cubic yards) Composted Chipped/Shredd Land Reclamation 0 0 Daily Landfill Cover 0 0 Colspan="2">Land Application at Agronomic Rates 0 0 Other 0 0 TOTAL 0 2,392 Given away. Contacts Operator City of Freeport City of Freeport	• • • • • • • • • • • • • • • • • • • •	Leaves	Brush
2000 5,458 3,023 331			
2001		· · · · · · · · · · · · · · · · · · ·	•
Total Landscape Waste Received (tons): 2000, 2001 & 2002			
2000 tons per year 2,670 2001 tons per year 2,829 2002 tons per year 2,392 2002 Amounts Used/Sold (cubic yards) Composted Chipped/Shredd Land Reclamation 0 0 0	002 322	246	53
CompostedChipped/ShreddLand Reclamation00Daily Landfill Cover00Final Landfill Cover00Landscaping02,392Land Application at Agronomic Rates00Other00TOTAL02,392Given away.ContactsOwnerOperatorCity of FreeportCity of Freeport	2001 tons per year	2,82	29
Land Reclamation00Daily Landfill Cover00Final Landfill Cover00Landscaping02,392Land Application at Agronomic Rates00Other00TOTAL02,392Given away.OperatorContactsOperatorCity of FreeportCity of Freeport	002 Amounts Used/Sold (cubic yards)		
Daily Landfill Cover00Final Landfill Cover00Landscaping02,392Land Application at Agronomic Rates00Other00TOTAL02,392Given away.ContactsOwnerOperatorCity of FreeportCity of Freeport		Composted	Chipped/Shredded
Final Landfill Cover 0 0 2,392 Land Application at Agronomic Rates 0 0 0 Other 0 0 0 TOTAL 0 2,392 Given away. Contacts Owner Operator City of Freeport City of Freeport	Land Reclamation	0	0
Landscaping02,392Land Application at Agronomic Rates00Other00TOTAL02,392Given away.ContactsOwnerOperatorCity of FreeportCity of Freeport	Daily Landfill Cover	0	0
Land Application at Agronomic Rates 0 0 Other 0 0 TOTAL 0 2,392 Given away. Contacts Owner Operator City of Freeport City of Freeport	Final Landfill Cover	0	0
Land Application at Agronomic Rates 0 0 Other 0 0 TOTAL 0 2,392 Given away. Contacts Owner Operator City of Freeport City of Freeport	Landscaping	0	2.392
Other 0 0 TOTAL 0 2,392 Given away. Contacts Owner Operator City of Freeport City of Freeport			
TOTAL 0 2,392 Given away. Contacts Owner Operator City of Freeport City of Freeport		-	
Contacts Owner Operator City of Freeport City of Freeport			
Owner Operator City of Freeport City of Freeport	iven away.		
City of Freeport City of Freeport			
	ontacts		
		Operator	
	wner	-	
230 W. Stephenson St. 230 W. Stephenson St.	owner ity of Freeport eggie A. Taylor	City of Freeport Reggie A. Taylor	
Freeport, IL 61032 Freeport, IL 61032 8 15-599-5816 8 815-599-5816	owner ity of Freeport eggie A. Taylor 30 W. Stephenson St.	City of Freeport Reggie A. Taylor 230 W. Stephenson St.	

Peru Municipa	l Landfill #2 Compost l	Facility	
	County	LaSalle	
	Municipality	Peru	
	Location	Route 251 & Ben Samek Ro	oad
	Location 2	N/A	
	Hours of operation	Mon Fri.: 7 a.m 4 p.m	<u>. </u>
	Wastes Accepted	Grass, Leaves, Brush	
_	Owner	City of Peru	
	Operator	City of Peru	
Facility Facts			
_	Identification number	0990850002	
Da	ate/Year Open - Date/Year Closed	6-1-90 -	
	Permit Expires	4-1-08	
	Facility Inspected By	LaSalle Co. Dept. of Environmental LaSalle Co. Dept	onmental Services & Development & gional Office
Permit renewed for addit	tional five years on 5-13-03		
Landscape Waste Rece	eived (cu. yds): 2000, 2001 & 2002		
	Grass	Leaves	Brush
	cu. yds.	cu. yds.	cu. yds.
2000	1,938	1,292	599
2001	1,992	1,612	472
2002	1,894	2,068	379
•	ips were converted at 500 pounds pe	•	
Total Landscape Wast	e Received (tons): 2000, 2001 & 20		
	2000 tons per year	1,18	
	2001 tons per year	1,23	
_	2002 tons per year	1,26)6
2002 Amounts Used/So	old (cubic yards)		
		Composted	Chipped/Shredded
]	Land Reclamation	0	0
Da	ily Landfill Cover	0	0
Fir	nal Landfill Cover	150	0
	Landscaping	2,000	350
Land Application at	Agronomic Rates	0	0
	Other	0	0
	TOTAL	2,150	350
Contacts			
Owner		Operator	
City of Peru		City of Peru	
-		Steven L. Kowalczyk	
Stephen L. Kowalczyk		_	
Stephen L. Kowalczyk 706 Putnam St.		706 Putnam St.	
Stephen L. Kowalczyk 706 Putnam St. Peru, IL 61354		706 Putnam St. Peru, IL 61354	

County	y Winnebago	
Municipality		
Location		
Location 2		
Hours of operation		n.
Wastes Accepted		
Owne		Works Dept.
Operato	r Rock River Disposal Servi	ices Inc.
New operator in January 2000		
Facility Facts		
Identification numbe	er 2010301128	
Date/Year Open - Date/Year Close		
Permit Expire		
Facility Inspected B	y Illinois EPA, Rockford Re	egional Office
Landscape Waste Received (cu. yds): 2000, 2001 & 2002		
Grass	Leaves	Brush
cu. yds.	cu. yds.	cu. yds.
2000 28,980	31,730	11,893
20.250	25.060	0.027
2002 28,832	35,860 32,305	8,827 8,280
2002 28,832 Total Landscape Waste Received (tons): 2000, 2001 & 2	32,305 2002	8,280
2002 28,832	32,305 2002 r 19,7	8,280
2002 28,832 Total Landscape Waste Received (tons): 2000, 2001 & 2 2000 tons per year	32,305 2002 r 19,7 r 20,5	8,280 722 597
2002 28,832 Total Landscape Waste Received (tons): 2000, 2001 & 2 2000 tons per year 2001 tons per year	32,305 2002 r 19,7 r 20,5	8,280 722 597
2002 28,832 Total Landscape Waste Received (tons): 2000, 2001 & 2 2000 tons per year 2001 tons per year	32,305 2002 r 19,7 r 20,5	8,280 722 597
2002 28,832 Total Landscape Waste Received (tons): 2000, 2001 & 2 2000 tons per year 2001 tons per year 2002 tons per year	32,305 2002 r 19,7 r 20,5	8,280 722 597 266
2002 28,832 Total Landscape Waste Received (tons): 2000, 2001 & 2 2000 tons per year 2001 tons per year 2002 tons per year	32,305 2002 r 19,7 r 20,5 r 19,2	8,280 722 597 266
2002 28,832 Total Landscape Waste Received (tons): 2000, 2001 & 2 2000 tons per year 2001 tons per year 2002 tons per year 2002 Amounts Used/Sold (cubic yards) Land Reclamation	32,305 2002 r 19,7 r 20,5 r 19,2 Composted 0	8,280 722 597 266 Chipped/Shredded 0
2002 28,832 Total Landscape Waste Received (tons): 2000, 2001 & 2 2000 tons per year 2001 tons per year 2002 tons per year 2002 Amounts Used/Sold (cubic yards) Land Reclamation Daily Landfill Cover	32,305 2002 r 19,7 r 20,5 r 19,2 Composted	8,280 722 597 266 Chipped/Shredded
2002 28,832 Total Landscape Waste Received (tons): 2000, 2001 & 2 2000 tons per year 2001 tons per year 2002 tons per year 2002 Amounts Used/Sold (cubic yards) Land Reclamation Daily Landfill Cover Final Landfill Cover	32,305 2002 r 19,7 r 20,5 r 19,2 Composted 0 0 0	8,280 722 597 266 Chipped/Shredded 0 0
2002 28,832 Total Landscape Waste Received (tons): 2000, 2001 & 2 2000 tons per yea 2001 tons per yea 2002 tons per yea 2002 Amounts Used/Sold (cubic yards) Land Reclamation Daily Landfill Cover Final Landfill Cover Landscaping	32,305 2002 r 19,7 r 20,5 r 19,2 Composted 0 0 0 1,965	8,280 722 597 266 Chipped/Shredded 0 0 0 0
2002 28,832 Total Landscape Waste Received (tons): 2000, 2001 & 2 2000 tons per year 2001 tons per year 2002 tons per year 2002 Amounts Used/Sold (cubic yards) Land Reclamation Daily Landfill Cover Final Landfill Cover Landscaping Land Application at Agronomic Rates	32,305 2002 r 19,7 r 20,5 r 19,2 Composted 0 0 0 1,965 0	8,280 722 697 Chipped/Shredded 0 0 0 0 0
2002 28,832 Total Landscape Waste Received (tons): 2000, 2001 & 2 2000 tons per yea 2001 tons per yea 2002 tons per yea 2002 Amounts Used/Sold (cubic yards) Land Reclamation Daily Landfill Cover Final Landfill Cover Landscaping Land Application at Agronomic Rates Other	32,305 2002 r 19,7 r 20,5 r 19,2 Composted 0 0 1,965 0 0	8,280 722 697 266 Chipped/Shredded 0 0 0 0 0 0
2002 28,832 Total Landscape Waste Received (tons): 2000, 2001 & 2 2000 tons per year 2001 tons per year 2002 tons per year 2002 Amounts Used/Sold (cubic yards) Land Reclamation Daily Landfill Cover Final Landfill Cover Landscaping Land Application at Agronomic Rates	32,305 2002 r 19,7 r 20,5 r 19,2 Composted 0 0 0 1,965 0	8,280 722 697 Chipped/Shredded 0 0 0 0
2002 28,832 Total Landscape Waste Received (tons): 2000, 2001 & 2 2000 tons per year 2001 tons per year 2002 tons per year 2002 Amounts Used/Sold (cubic yards) Land Reclamation Daily Landfill Cover Final Landfill Cover Landscaping Land Application at Agronomic Rates Other TOTAL	32,305 2002 r 19,7 r 20,5 r 19,2 Composted 0 0 1,965 0 0	8,280 722 697 266 Chipped/Shredded 0 0 0 0 0 0
2002 28,832 Total Landscape Waste Received (tons): 2000, 2001 & 2 2000 tons per yea 2001 tons per yea 2002 tons per yea 2002 Amounts Used/Sold (cubic yards) Land Reclamation Daily Landfill Cover Final Landfill Cover Landscaping Land Application at Agronomic Rates Other TOTAL	32,305 2002 r 19,7 r 20,5 r 19,2 Composted 0 0 1,965 0 0 1,965	8,280 722 697 266 Chipped/Shredded 0 0 0 0 0 0
2002 28,832 Total Landscape Waste Received (tons): 2000, 2001 & 2 2000 tons per yea 2001 tons per yea 2002 tons per yea 2002 tons per yea 2002 Amounts Used/Sold (cubic yards) Land Reclamation Daily Landfill Cover Final Landfill Cover Landscaping Land Application at Agronomic Rates Other TOTAL Contacts Owner	32,305 2002 r 19,7 r 20,5 r 19,2 Composted 0 0 1,965 0 1,965 Operator	8,280 722 697 266 Chipped/Shredded 0 0 0 0 0 0 0
2002 28,832 Total Landscape Waste Received (tons): 2000, 2001 & 2 2000 tons per yea 2001 tons per yea 2002 tons per yea 2002 Amounts Used/Sold (cubic yards) Land Reclamation Daily Landfill Cover Final Landfill Cover Landscaping Land Application at Agronomic Rates Other TOTAL Contacts Owner City of Rockford, Public Works Dept.	32,305 2002 r 19,7 r 20,5 r 19,2 Composted 0 0 0 1,965 0 0 1,965 Operator Rock River Disposal Service	8,280 722 697 266 Chipped/Shredded 0 0 0 0 0 0 0
2002 28,832 Total Landscape Waste Received (tons): 2000, 2001 & 2 2000 tons per year 2001 tons per year 2002 tons per year 2002 Amounts Used/Sold (cubic yards) Land Reclamation Daily Landfill Cover Final Landfill Cover Landscaping Land Application at Agronomic Rates Other TOTAL Contacts Owner City of Rockford, Public Works Dept. Fom Tullock	32,305 2002 r 19,7 r 20,5 r 19,2 Composted 0 0 0 1,965 0 0 1,965 Operator Rock River Disposal Service Larry W. Lyons	8,280 7222 797 266 Chipped/Shredded 0 0 0 0 0 0 0 0 0 0 0 0 0 0 0
2002 28,832 Total Landscape Waste Received (tons): 2000, 2001 & 2 2000 tons per yea 2001 tons per yea 2002 tons per yea 2002 Amounts Used/Sold (cubic yards) Land Reclamation Daily Landfill Cover Final Landfill Cover Landscaping Land Application at Agronomic Rates Other TOTAL Contacts Owner City of Rockford, Public Works Dept.	32,305 2002 r 19,7 r 20,5 r 19,2 Composted 0 0 0 1,965 0 0 1,965 Operator Rock River Disposal Service	8,280 7222 797 266 Chipped/Shredded 0 0 0 0 0 0 0 0 0 0 0 0 0 0 0 0 0

Rockford Composting Facility/Rock	nty Winnehoos	
Municipal	· C	
Locati	•	1
Location		
Hours of operati		p.m.; Sat. 6 a.m 2 p.m.
Wastes Accept		•
Owi	ner Woodcycle Inc. dba Ro	ockford Composting Inc.
Opera	tor Woodcycle Inc. dba Ro	ockford Composting Inc.
New owner and operator in 2003; new name in 2003		
acility Facts		
Identification numb	ber 2010300109	
Date/Year Open - Date/Year Clos	sed 10-28-92 -	
Permit Expi	res 1-1-08*	
Facility Inspected	By Illinois EPA, Rockford	Regional Office
*Log 2002-327, renewed the permit on Jan. 23, 2003		
Landscape Waste Received (cu. yds): 2000, 2001 & 200	02	
Grass	Leaves	Brush
cu. yds.	cu. yds.	cu. yds.
2000 94,713	57,554	11,136
2001 5,815	29,075	23,260
2002 4,194	7,786	6,827
		4.505
2001 tons per ye 2002 tons per ye		5,037
		·
2002 tons per ye		5,037
2002 tons per ye	ear	·
2002 tons per ye 2002 Amounts Used/Sold (cubic yards)	ear Composted	5,037 Chipped/Shredded
2002 tons per ye 2002 Amounts Used/Sold (cubic yards) Land Reclamation	Composted 0	Chipped/Shredded
2002 tons per ye 2002 Amounts Used/Sold (cubic yards) Land Reclamation Daily Landfill Cover	Composted 0 0	Chipped/Shredded 0 0
2002 tons per ye 2002 Amounts Used/Sold (cubic yards) Land Reclamation Daily Landfill Cover Final Landfill Cover	Composted 0 0 0	Chipped/Shredded 0 0 0
2002 tons per ye 2002 Amounts Used/Sold (cubic yards) Land Reclamation Daily Landfill Cover Final Landfill Cover Landscaping	Composted 0 0 0 4,924	Chipped/Shredded 0 0 0 0
2002 tons per ye 2002 Amounts Used/Sold (cubic yards) Land Reclamation Daily Landfill Cover Final Landfill Cover Landscaping Land Application at Agronomic Rates	Composted 0 0 0 4,924 0	5,037 Chipped/Shredded 0 0 0 0 0 0
2002 tons per yes 2002 Amounts Used/Sold (cubic yards) Land Reclamation Daily Landfill Cover Final Landfill Cover Landscaping Land Application at Agronomic Rates Other	Composted 0 0 0 4,924 0 0	5,037 Chipped/Shredded 0 0 0 0 0 0 0
2002 tons per yes 2002 Amounts Used/Sold (cubic yards) Land Reclamation Daily Landfill Cover Final Landfill Cover Landscaping Land Application at Agronomic Rates Other TOTAL	Composted 0 0 0 4,924 0 0	5,037 Chipped/Shredded 0 0 0 0 0 0 0
2002 tons per yes 2002 Amounts Used/Sold (cubic yards) Land Reclamation Daily Landfill Cover Final Landfill Cover Landscaping Land Application at Agronomic Rates Other	Composted 0 0 0 4,924 0 0	5,037 Chipped/Shredded 0 0 0 0 0 0 0
2002 tons per yes 2002 Amounts Used/Sold (cubic yards) Land Reclamation Daily Landfill Cover Final Landfill Cover Landscaping Land Application at Agronomic Rates Other TOTAL Contacts Owner Woodcycle Inc. dba Rockford Composting Inc.	Composted 0 0 0 4,924 0 0 4,924 Operator Woodcycle Inc. dba Ro	Chipped/Shredded 0 0 0 0 0 0 0 0 0
2002 Amounts Used/Sold (cubic yards) Land Reclamation Daily Landfill Cover Final Landfill Cover Landscaping Land Application at Agronomic Rates Other TOTAL Contacts Owner Woodcycle Inc. dba Rockford Composting Inc. Robert Markam	Composted 0 0 0 4,924 0 0 4,924 Operator Woodcycle Inc. dba Ro	Chipped/Shredded 0 0 0 0 0 0 0 0 0
2002 tons per yes 2002 Amounts Used/Sold (cubic yards) Land Reclamation Daily Landfill Cover Final Landfill Cover Landscaping Land Application at Agronomic Rates Other TOTAL Contacts Owner Woodcycle Inc. dba Rockford Composting Inc.	Composted 0 0 0 4,924 0 0 4,924 Operator Woodcycle Inc. dba Ro	Chipped/Shredded 0 0 0 0 0 0 0 0 0

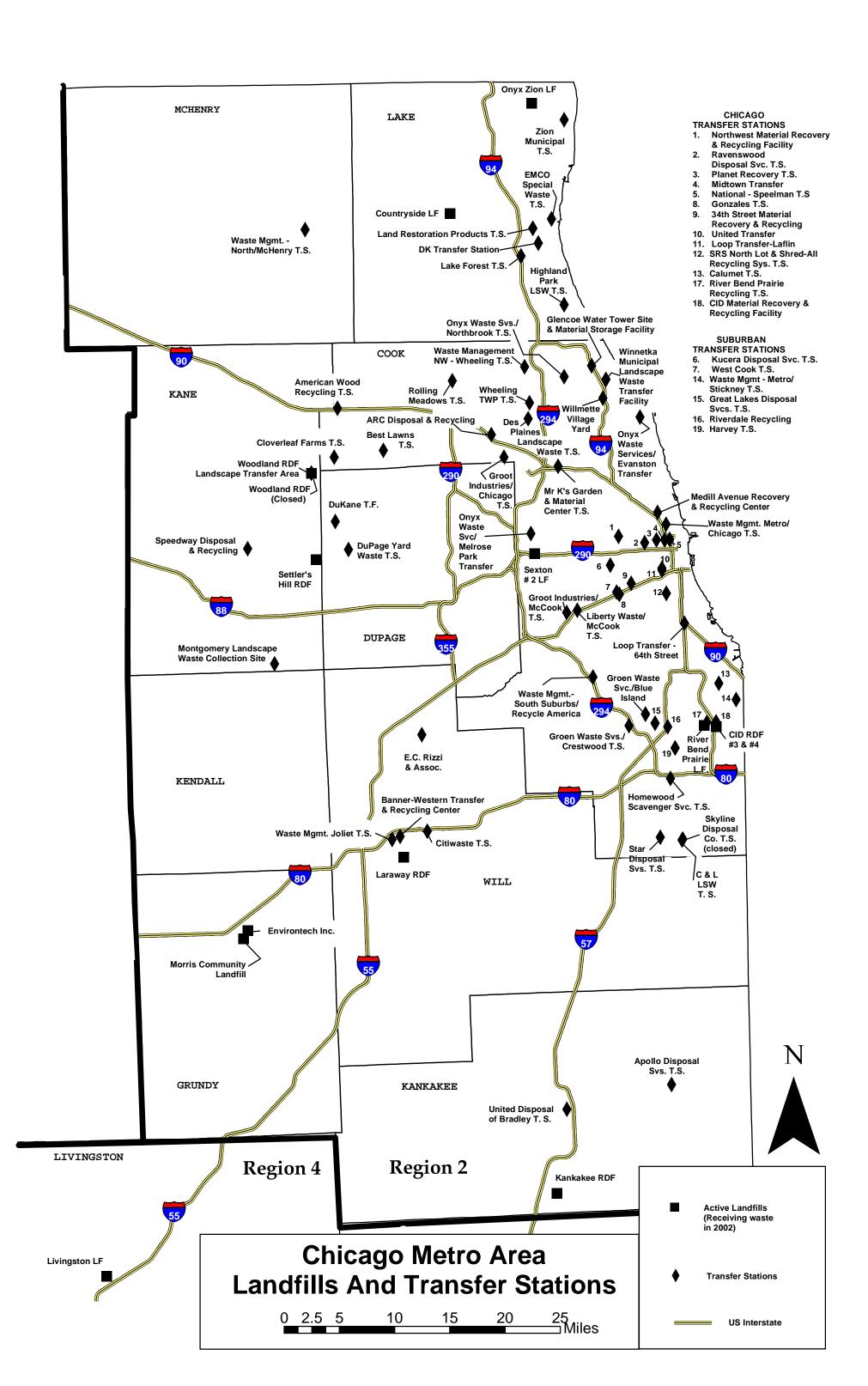
County	LaSalle	
Municipality	Ottawa	
Location	North of Koenig Road	
Location 🖀	815-434-1808	
Hours of operation	Mon - Fri.: 6:30 a.m	3:30 p.m.
Wastes Accepted	Grass, Leaves, Brush	
Owner	States Land Improvement	ent Corp.
Operator	States Land Improvement	ent Corp.**
Facility Facts		
Identification number	0990800040	
Date/Year Open - Date/Year Closed	6-8-90 -	
Permit Expires	2-22-03	
Facility Inspected By		vironmental Services & Development &
Facility Hispected By	Illinois EPA, Rockford	_
Permit application pending as of Sept. 11, 2003 to renew perm		•
Landscape Waste Received (cu. yds): 2000, 2001 & 2002	,	
Grass	Leaves	Brush
cu. yds.	cu. yds.	cu. yds.
2000 1,400	1,000	30
2001 800	820	500
2002 2,729	2,183	546
Total collected 5,458 cu. yds.		
Total Landscape Waste Received (tons): 2000, 2001 & 200)2	
2000 tons per year		700
2001 tons per year		560
2002 tons per year		1,610
2002 Amounts Used/Sold (cubic yards)		
	Composted	Chipped/Shredded
Land Reclamation	0	0
	3,274	0
Daily Landfill Cover	3,217	
	0	0
Final Landfill Cover	0	
Final Landfill Cover Landscaping	0	0
Final Landfill Cover Landscaping Land Application at Agronomic Rates	0 0 0	0
Final Landfill Cover Landscaping Land Application at Agronomic Rates Other	0 0 0 0	0
Final Landfill Cover Landscaping Land Application at Agronomic Rates	0 0 0	0
Final Landfill Cover Landscaping Land Application at Agronomic Rates Other	0 0 0 0	0 0 0
Final Landfill Cover Landscaping Land Application at Agronomic Rates Other TOTAL	0 0 0 0	0 0 0
Final Landfill Cover Landscaping Land Application at Agronomic Rates Other TOTAL Contacts Owner States Land Improvement Corp.	0 0 0 3,274 Operator States Land Improvement	0 0 0 0
Final Landfill Cover Landscaping Land Application at Agronomic Rates Other TOTAL Contacts Owner States Land Improvement Corp. Mark Dykema	0 0 0 3,274 Operator States Land Improvement Mark Dykema	0 0 0 0
Final Landfill Cover Landscaping Land Application at Agronomic Rates Other TOTAL Contacts Owner States Land Improvement Corp. Mark Dykema P.O. Box 520	0 0 0 3,274 Operator States Land Improvement Mark Dykema P.O. Box 520	0 0 0 0
Final Landfill Cover Landscaping Land Application at Agronomic Rates Other TOTAL Contacts Owner States Land Improvement Corp. Mark Dykema	0 0 0 3,274 Operator States Land Improvement Mark Dykema	0 0 0 0

Region Two: Chicago Metropolitan

Landfills Transfer Stations Compost Facilities



Methane gas is generated by the decomposition of wastes in a landfill. The generation of this gas is monitored. Here Dan Korth, a technician from Earth Tech, takes readings from a temporary gas well at the McHenry County Sanitary Landfill, Crystal Lake (now closed).



HE VOLUME OF SOLID WASTES BURIED IN REGION TWO IN 2002 decreased slightly, almost one percent from the previous year. The region's 11 landfills received almost 14.0 million gate cubic yards of wastes (about 4.2 million gate tons) — which amounted to one quarter of all wastes landfilled in Illinois that year.

Significantly, 74 percent of these wastes accepted locally were deposited in four landfills in Region Two: Settler's Hill RDF, Batavia ranked number 3; Onyx Zion Landfill, Zion ranked number 7; EnvironTech Landfill, Morris, ranked 8th; and Countryside Landfill, Grayslake, ranked 9th. These landfills each accepted between 1.8 and 4.3 million gate cubic yards of waste for disposal.

No new landfills have been approved for development in Region 2 at this time. A permit application to develop one has been submitted to the Agency on behalf of Prairie View Recycling and Disposal Facility; but as of August 2003, it had not yet been approved.

Wheatland Prairie RDF, Plainfield closed in June 2001, and received its certificate of closure on Sept. 19, 2002.

Robbins Resource Recovery Facility in suburban Chicago closed in late 2000 for business reasons. No new municipal solid waste incinerators have been proposed for development in Illinois.

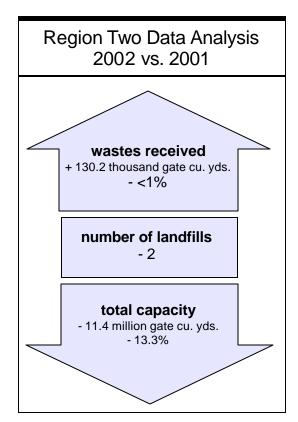
Accurate reflections of available capacity occur only once a year, when landfills take their Illinois EPA required "capacity snapshot" each New Year's Day.

On Jan. 1, 2002, Region Two had 85.6 million gate cubic yards of available landfill space. By Jan. 1, 2003, that capacity had dipped 13.3 percent to 74.2 million gate cubic yards. Sixty-two percent of the capacity available is at 7th ranked Countryside Landfill, Grayslake, and Onyx Zion Landfill, Zion, ranked 8th.

Two facilities, CDT Landfill, Joliet, and Wheatland Prairie RDF, Plainfield, both located within Will County, ceased accepting waste on June 9, 2000 and June 18, 2001 respectively. Kane County's Woodland RDF, ceased accepting waste in November 2002. A Certificate of Closure for this site is pending. CID RDF #3, a municipal waste landfill in Chicago, is preparing to close by the end of 2003. Its counterpart, CID RDF #4 proposes to remain open through 2005.

The region will operate with fewer landfills in the years ahead. It appears that eleven landfills will remain open after 2002. Five more will close before 2005.

Planners are concerned about these circumstances for the reasons outlined in the sidebar on this page.



Waste Management Concerns in the Chicago Metropolitan Area

- Generally, it takes at least three to five years to site and permit new facilities in Illinois, perhaps longer in the Chicago area.
- Six years of capacity for Region
 Two does not allow for any siting or permitting problems to arise.
- No new capacity was permitted in Region One or Two from 1999 to 2002.
- Prairie View RDF, Joliet has a permit application pending at Illinois EPA as of August 2003 (see p. R2.18).
- Neighboring states might impose policy to limit out-of-state waste disposal, or landfills from nearby states might experience capacity shortages.

Pollution Control Facility Siting Costs in Chicago Metropolitan Area

There are no large tracts of land left in Cook County (County Seat, Chicago) to build municipal waste landfills. Development and construction of a transfer station requires smaller parcels of land ranging in size from six to 14 acres. Smaller properties might suffice, but design costs would escalate. Total costs to site a transfer station in Chicago might range from \$150,000 - \$300,000 plus property costs. Included in this total are costs associated with legal negotiations and engineering design. Additional costs in an urban area would be those required to follow fire and building codes.

Transfer stations storing landscape waste for less than 24 hours do not require local siting approval, but do require an Agency permit. Municipal waste transfer stations that accept refuse require local siting approval and have set back limitations.

Because the City of Chicago has additional permitting and zoning requirements, it sometimes is easier to site a transfer station in the suburbs rather than in Chicago. Examples of recent construction of transfer stations show extremes between state-of-the-art facilities and low tech facilities. For example, Wheeling Township Transfer Station (Cook Co./Glenview) built in 1994, cost \$12 million. On the border between DuPage and Kane Counties, DuKane Transfer Station's entire cost was estimated at one million dollars. This includes the purchase of 5.2 acres, siting studies, design work, engineering studies, application fee of \$120,000. hearing and court costs. This facility manages approximately 1,500 tons per day and is a fairly low-tech operation. Details about each of these sites (and others developed and constructed recently) are found in Region Two section of this report on pages R2.24 to R2.89.

Chicago's Solid Waste Management Plan and Updates

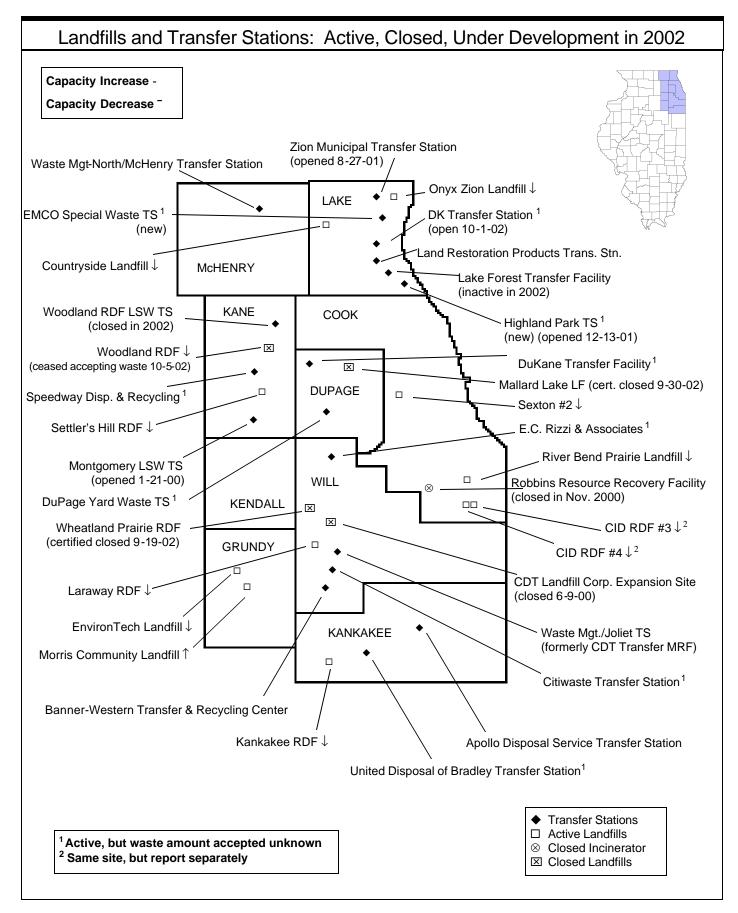
Chicago's first Solid Waste Management Plan was adopted in March 1992. It is the only city in the state that is required to prepare a solid waste management plan. The plan includes information on:

- the status of the waste management situation in the City
- proposed facilities and programs to handle the city's waste until 2012
- a schedule for developing and operating the proposed facilities
- a recycling program to meet and exceed the state mandated recycling goal of 25 percent within five years of program implementation

Since adoption of the 1992 Plan, the City of Chicago has worked aggressively to implement changes in its solid waste management system. Recommendations from that plan inspired a variety of legislative initiatives resulting in Chicago's commercial and residential source reduction and recycling programs, a review of incineration, blue bag recycling and a full-scale public education campaign.

In accordance with state legislation, the City completed a five-year update in September 1997. The update describes legislative changes, recycling programs and solid waste management strategies the City has implemented since the original plan. It also includes proposed program improvements for continued growth and progress in solid waste management over the next five years. Staff of the Department of Streets and Sanitation are currently developing the 10-year plan update.

For more information, contact James Conlon in the City of Chicago Streets and Sanitation, Office of Policy and Legislative Affairs, at 312/744-0789.



Landfills: Wastes Accepted 2002; Remaining Capacities Jan. 1, 2003

	Municipality	County	Wast Cu. Yds.	tes Rank ¹	<u>Capa</u> Cu. Yds.	city Rank ²	Disp. Area Acres	Close Year
CDT Landfill Corp. Exp. Site ³	Joliet	Will	0	N/A	0	52	48	2000
CID RDF #3 & #4 ◆	Chicago	Cook	1,038,830	12	525,000	46	202	2005
Countryside Landfill	Grayslake	Lake	1,803,372	9	23,711,000	7	153	2016
Environtech Inc.	Morris	Grundy	1,835,948	8	5,266,000	30	78	2013
Kankakee RDF	Chebanse	Kankakee	373,956	31	1,063,000	39	55	2005
Laraway RDF	Elwood	Will	65,819	48	60,000	50	32.2	2004
Mallard Lake Landfill 4	Hanover Park	DuPage	0	N/A	0	52	230	1999
Morris Community Landfill	Morris	Grundy	87,426	46	589,000	44	95	2010
Onyx Zion Landfill ◆	Zion	Lake	2,463,544	7	22,337,000	8	131.2	2012
River Bend Prairie Landfill ◆	Dolton	Cook	620,753	24	7,517,000	24	55	2015
Settler's Hill RDF	Batavia	Kane	4,299,246	3	12,448,000	15	197	2006
Sexton #2	Hillside	Cook	452,925	28	715,000	43	55	2004
CLOSED Wheatland Prairie RDF 5	Plainfield	Will	0	N/A	0	52	98	2001
NOW CLOSED Woodland RDF ◆ 6	South Elgin	Kane	928,610	15	0	52	103	2002
Totals			13,970,429		74,231,000			

[◆] Four landfills accepted out-of-state wastes during 2002 totaling 36,971 gate cubic yards, or < 1% of the region's total.

Region Two Solid Waste Statistics

Counties 9

Area (square miles) 5,109

Population (est.) 8,324,491

Percent of Total Illinois Population 66.8*

Population (projected 2005)

8,294,338*

Landfill life expectancy

Years remaining 5 ◆

Landfills

Active in 2002 13

Closed in 2000 1

Closed in 2002 1

Open after 2003 11

Expect to close before 2005 5

Transfer Stations

Active in 2002 59

New in 2000 1

New in 2001 3

New in 2002 3

Compost facilities

Active in 2002 17

Closed in 2002 1

¹ Standing among 51 landfills that accepted wastes during 2002.

² Standing among 51 landfills that reported capacity as of Jan. 1, 2003.

³ Ceased accepting waste 6-9-00 or 6-18-01; Certificate of Closure is pending.

⁴ Ceased accepting waste 3-13-99; certified closed as of 9-30-02.

⁵ Ceased accepting waste in June 2001; certified closed as of 9-19-02.

⁶ Ceased accepting waste 11-5-02; Certificate of Closure is pending.

^{*}Source: Chicago Convention and Tourism Bureau, Municipal Reference Library found on www.chicago.il.org

[•] Total remaining capacity (from table on this page) divided by total wastes accepted. Tells how long the region may be served by local landfills at current disposal rates, barring capacity adjustments, until capacity is depleted.

Solid waste transfer stations vital to Region Two

Region Two is home to 59 of the state's 86 active transfer stations (see Table on p. R2.6). Of this total, Cook County has 43 (that includes 16 in the City of Chicago); Will and Lake County have four; Kane County has three; Kankakee and DuPage counties have two each and McHenry County has one.

Transfer stations consolidate locally collected wastes for efficient shipment to distant landfills. Some transfer stations separate and remove recyclables from the municipal waste stream. Transfer stations handling only landscape waste, with transfer in less than 24 hours, were also added to the report.

The region's transfer stations are noted in the maps on pages R2.0 and R2.3, and in the table on page R2.6.

Some of Region Two's transfer stations handled more waste than the state's busiest landfills.

Thirteen transfer stations within Chicago's city limits processed almost 3.2 million gate tons, 55.8 percent of the waste reported transferred in the region. Three of the 16 active sites did not voluntarily report tonnage received.

New transfer stations open in Chicago area

C & L Landscape Waste Transfer Station, Chicago Heights, was permitted to operate on Sept. 15, 2000. Cloverleaf Farms, Elgin and Winnetka LSW Transfer Facility, Winnetka, were permitted to transfer landscape waste in 2001. Harvey Transfer Station, Harvey, opened in March 2002. Highland Park Transfer, Highland Park, opened in Oct. 2002. DK Transfer Station, Lake Bluff, opened in Dec. 2001. A transfer station also opened in Glencoe in Sept. 2002.

Inactive transfer station's permits do not expire

Skyline Disposal Co, Chicago Heights, ceased accepting waste for transfer in 2001.

Permits to develop and operate transfer stations do not "expire", and it is difficult to tell whether sites are still actively accepting waste or not. The transfer stations on the maps and in the report accepted waste during the years 2000, 2001 and/or 2002.

Illinois EPA depends upon its regional inspectors and the delegated agencies who inspect the sites periodically, to be our best source of information related to the operation of these sites. (See pgs. R2.5, R2.6 and R2.7)

Questions and Complaints

Illinois EPA Region Two field office personnel investigate reports of suspected illegal waste disposal, and inspect the region's landfills, transfer stations and compost facilities, except in DuPage, Kankakee, Lake, McHenry and Will counties and the city of Chicago, where joint responsibility has been delegated to local authorities.

Questions or complaints concerning pollution control facilities, open dumping or other incidents should be directed to the office having jurisdiction over the site:

Illinois EPA 9511 W. Harrison DesPlaines, IL 60016 Phone: 847-294-4000

Fax: 847-294-4058

Chicago Department of Environment Permitting & Enforcement Division 30 N. LaSalle Blvd., 25th Floor Chicago, IL 60602-2575 Phone: 312-744-7235

Fax: 312-744-5272 or 312-744-6451

DuPage County Dept. of Development and Environmental Concerns 421 N. County Farm Road Wheaton, IL 60187

Phone: 630-682-7373

Fax: 630-682-7374 or 630-682-6948

Kankakee County Health Dept. 2390 W. Station St. Kankakee, IL 60901 Phone: 815-937-7860

Fax: 815-937-3568

Lake County Health Department and Community Health Center Engineering Section/SW Unit 3010 Grand Ave.

Waukegan, IL 60085-2399

Phone: 847-377-8016/847-377-8030

Fax: 847-249-4972

Continued on page R2.7

Six agencies hold delegation agreements

The Illinois EPA has delegated inspection authority to the following agencies in Region Two:

- Chicago Department of Environment
- DuPage County Dept. of Dvpt. and Environmental Concerns
- Kankakee County Health Department
- Lake County Health Department and Community Health Center
- McHenry County Health Department
- Will County Land Use Dept., Waste Services Division

Delegation agreements authorize these agencies to conduct many of the duties that would otherwise have to be performed by the Illinois EPA field office: investigating and enforcing suspected violations of land pollution laws and regulations and reports of open dumping, and inspecting landfills, transfer stations and compost facilities permitted through the Agency's Bureau of Land. (Inspections also include industrial landfills, or monofills, and landfills that closed prior to 2000; these facilities are not included in this report.)

DuPage County contains no active landfills and two transfer stations. Kankakee County has one active landfill, two transfer stations and two compost facilities.

Lake County has two active landfills, four transfer stations, and five compost facilities. McHenry County contains no active landfills, one transfer station, and two active compost facilities. Will County has one active landfill, four active transfer stations, and three compost facilities. Chicago Department of Environment is responsible for inspecting one active landfill, several closed landfills and 16 transfer stations. The Agency's DesPlaines office inspects the hazardous waste landfill, CID RDF #4, Calumet City/Chicago and landfills, transfer stations, and compost sites in Cook, Grundy, Kane and Kendall counties.

Transfer Stations:	Wastes Hai	ndled 20	002
	Municipality	County	Tons
34th Street Mat'l. Recov. & Recyc.	Chicago	Cook	221,921
American Wood Recycling TS	Hoffman Estates	Cook	19,734
Apollo Disposal Service TS	Momence	Kankakee	20,600
ARC Disposal & Recycling	Mt. Prospect	Cook	328,416
Banner-Western Trans. & Recyc. 1	Rockdale	Will	152,954
Best Lawns Trans. Stn.	Streamwood	Cook	0
C & L LSW Trans. Stn. ²	Chicago Heights	Cook	0
Calumet Transfer Station	Chicago	Cook	0
CID Mat'l. Recovery & Recycling	Chicago	Cook	237,622
Citiwaste Transfer Station 1	Joliet	Will	47,626
City Waste Transfer a	Chicago	Cook	32,600
Cloverleaf Farms Transfer ³	Elgin	Cook	0
D & D Loop Transfer-Laflin ^b	Chicago	Cook	396,000
Des Plaines LSW Trans. Stn.	Des Plaines	Cook	3,461
DK Transfer Station ⁴	Lake Bluff	Lake	0
DuKane Transfer Facility	West Chicago	DuPage	0
DuPage Yard Waste Trans. Stn.	West Chicago	DuPage	0
E.C. Rizzi & Assoc.	Bolingbrook	Will	0
EMCO Spec. Waste T.S. 3, 4, 5	North Chicago	Lake	0
Glencoe Water Tower Site 4	Glencoe	Cook	0
Groen Waste Services/Crestwood TS	Crestwood	Cook	343,774
Groot Industries/Chicago TS	Chicago	Cook	484,217
Groot Industries/McCook TS	McCook	Cook	0
Harvey Transfer Station 4	Harvey	Cook	0
Highland Park Trans. Stn. ³	Highland Park	Lake	0
Homewood Scavenger Service TS	East Hazel Crest	Cook	0
Kucera Disposal Company	Cicero	Cook	0
Land Restoration Products TS 6	Lake Bluff	Lake	195
Liberty Waste/McCook Trans. Stn. Loop Transfer-64th Street	McCook Chicago	Cook Cook	0 264,000
Medill Mat'l. Recov. & Recyc.	Chicago	Cook	232,130
Midtown Transfer	Chicago	Cook	237,600
Montgomery Landscape Wst. Coll. 2	Montgomery	Kane	0
Mr. K's Garden & Mat'l. Center TS	Park Ridge	Cook	0
Northwest Mat'l. Recov. & Recyc.	Chicago	Cook	373,136
Onyx Wst. Svs./Evanston Trans.	Evanston	Cook	0
Onyx Wst. Svs./Melrose Park Trans.	Melrose Park	Cook	0
Onyx Wst. Svs./Northbrook Transfer	Northbrook	Cook	117,000
Planet Recovery Transfer Station Ravenswood Disposal Service TS	Chicago	Cook Cook	290,400 34,500
River Bend Prairie Recyc. & Trans.	Chicago Chicago	Cook	34,500
Riverdale Recycling	Riverdale	Cook	171,600
Rolling Meadows Trans. Stn.	Rolling Meadows	Cook	245,364
SRS North Lot	Chicago	Cook	211,200
Shred-All Recycling Systems TS	Chicago	Cook	211,200
Star Disposal Service TS	Park Forest	Cook	0
United Disposal of Bradley TS	Bradley	Kankakee	0
Waste Management-Elburn	Elburn	Kane	0
Waste Management-Joliet TS ¹	Joliet	Will	171,041
Waste MgtMetro/Chicago TS Waste MgtMetro/Stickney TS	Chicago Stickney	Cook Cook	0
Waste MgtNorth/McHenry TS	McHenry	McHenry	869
Waste MgtNorthwest/Wheeling TS	Wheeling	Cook	349,276
Waste MgtSo. Suburbs/Rec. Am.	Alsip	Cook	0
West Cook Transfer Station	Forest View	Cook	275,000
Wheeling Township Transfer Stn.	Glenview	Cook	299,994
Wilmette Village Yard	Wilmette	Cook	8,000
Winnetka Municipal LSW Trans. ³	Winnetka	Cook	0
Zion Municipal Trans. Stn. ³	Zion	Lake	960
Total			5,782,390
Transfer Stations with zero tons were a			
¹ Data submitted by Will County	⁴ New in 2002	,	

⁵ Certified closed 10-4-02

^a AKA United Transfer

^b AKA Loop Transfer/Laflin

² New in 2000

³ New in 2001

More than 220 thousand tons of landscape wastes composted

Seventeen composting facilities handled more than 220,000 gate tons of landscape wastes in 2002 (see Table below). This tonnage is equivalent to 64.7 percent of total landscape wastes composted in the State at agency-permitted facilities.

This amount increased 21 percent year to year. Six of the Region's compost sites show up in the top 10 list for all of the State's compost facilities. Joyce Farms Recycling Inc., Essex was number one, with 41,381 tons accepted; Thelan Sand and Gravel, Fox Lake was a close second with 40,045 tons accepted.

Questions and Complaints

Continued from page R2.5

McHenry County Health Department 2200 N. Seminary Ave., Route 47 N. Woodstock, IL 60098

Phone: 815-334-4585 Fax: 815-338-7661

Will County Land Use Dept. Waste Services Division 58 E. Clinton St., Suite 500

Joliet, IL 60432 Phone: 815-727-8834 Fax: 815-722-3410

Compost Facilities: Wastes Accepted 2002

	Municipality	County	Tons
CDT Landfill Corp.	Joliet	Will	21,323
Chicago Botanic Garden	Glencoe	Cook	375
Crystal Lake Composting	Crystal Lake	McHenry	3,346
DK-Lake Bluff	Lake Bluff	Lake	1,978
Green Organics Inc.	Bristol	Kendall	38,748
Hazel Crest Composting	Hazel Crest	Cook	1,936
James Park Leaf Compost	Evanston	Cook	1,390
Joyce Farms Recycling Inc. 1	Essex	Kankakee	41,381
Lake Bluff Municipal #2	Lake Bluff	Lake	599
Lake Forest Recycling Center	Lake Forest	Lake	3,540
Land & Lakes #5 ²	Deerfield	Lake	27,662
Land & Lakes/Willow Ranch	Romeoville	Will	15,959
LDK Compost ³	Lake Bluff	Lake	9,728
Starlight Drive-in Compost	Kankakee	Kankakee	2,150
Thelen Sand & Gravel	Fox Lake	McHenry	40,045
Willow Ranch Compos ting	Romeoville	Will	10,639
Total			220,799

¹ Opened on 9-12-00

New Compost Site in 2003

Waukegan LSW Compost Facility Lake County

Cook County's Inactive Compost Sites

CID RDF #4 Compost Facility ¹	Chicago
Elgin Compost Faciilty ²	Elgin
Land & Lakes #1 & #23	Chicago
River Bend Prairie	Dolton
Winnetka Municipal Compost	Winnetka

- Site idle until cert, closed 2-28-01.
- ² Certified closed as of 11-7-01
- Site inactive in 2001 & 2002; Permit renewed for five more years on 7-18-03

² Permit renewed in 2002

³ Active, now closed

Municipal Waste Management Plans

The Solid Waste Planning and Recycling Act requires all Illinois counties and the city of Chicago to develop, adopt and implement 20-year municipal waste management plans.

Plans include programs and recommendations to achieve solid waste management goals, which typically include waste reduction, recycling, incineration and landfilling as program options.

The law requires each plan to include a program designed to recycle 15 percent of municipal wastes by the end of the third year of the program and 25 percent of municipal wastes by the end of the fifth year, depending upon the availability of markets.

Every five years each plan must identify changes in planning areas, evaluate progress in plan implementation and, if necessary, revise plan recommendations and goals. The county also has the option of updating its solid waste generation rate. The plan is then submitted to the Illinois EPA for review and comment.

Five year plan updates have been adopted by Chicago, Cook County, West Cook County Solid Waste Agency, DuPage, Grundy, Kane, Kankakee, Kendall, Lake, McHenry and Will counties. DuPage, Grundy, Kankakee, Lake, McHenry and Will Counties have also completed ten year plan updates.

Questions concerning these plans and their availability should be directed to the appropriate local administrators listed in Appendix K of this report.

Details concerning Region Two landfills, transfer stations, and compost facilities follow on pages R2.9 through R2.111.

Recycling rates ranged from 14.8 to 50.3 percent

The Agency does not regulate recycling; however, it does survey recycling coordinators statewide. Coordinators in Region Two reported recycling rates ranging from 14.8 to 50.3 percent, giving the region an average recycling rate of 37.4 percent. However, five counties did not report 2002 data. DuPage County's number only included the residential sector's recycling amounts.

Four counties (Grundy, Kane, Kendall, and McHenry) have passed ordinances in support of recycling in residential and/or commercial sectors. In Cook County, Chicago and West Cook County Solid Waste Agency have passed similar ordinances in support of recycling.

Recycling rates are high here, in part, because of accessibility of markets for recyclables. ◆

Municipal Wastes Recycled

	2005* Projected	Estimated	Waste Ger	nerated	Waste I	Recycled
County	Population	Population	Tons	PCD	Tons	Percent
Cook (subtotal)	5,175,613	5,361,090	7,459,466	:	2,903,521	
Cook	2,404,075	620,000	678,900	6.0	175,400	25.8
(City of Chicago) 1 & 2	2,771,538	2,802,079	4,845,107	9.5	2,146,322	44.3
(SSMMA)		616,886	557,285	5.0	112,857	20.3
(SWANCC)		755,177	1,102,558	8.0	393,680	35.7
(WCCSWA) 1 & 3	i	566,948	275,616	2.7	75,262	27.3
	3,118,725	2,963,401	3,592,477		1,229,112	
DuPage 4	947,465	892,547	926,895	5.7	137,000	14.8
Grundy ¹	39,537	38,000	44,549	6.4	9,666	21.7
Kane ^{1 & 2}	454,006	380,801	612,915	8.8	262,737	42.9
Kankakee	104,396	104,122	129,215	6.8	64,995	50.3
Kendall ¹	62,856	55,500	63,657	6.3	23,380	36.7
Lake ¹	674,703	674,850	874,437	7.1	376,452	43.1
McHenry ¹	278,539	281,165	320,981	6.3	108,373	33.8
Will ^{1 & 2}	557,223	536,416	619,828	6.3	246,509	39.8
Totals	8,294,338	8,324,491	11,051,943	7.3	4,132,633	37.4 ⁵

- * Source: Chicago Convention and Tourism Bureau, Municipal Reference Library found on www.chicago.il.org
- ¹ Has residential recycling ordinance.
- ² Has commercial recycling ordinance.
- Boesn't include multi-family data
- Reported only residential recycling.
- ⁵ Regional average.

		3.7					
		Municip					
				1 Mound Road			
		Locatio Hours of opera		-741-0736			
		Wastes acce		nicipal, nonhazardous s	necial		
		Tippin	•		, рестиг		
				Γ Landfill Corp.			
		Oper	rator CD	Γ Landfill Corp.			
			Facility Fa	ncts			
		Identification nu	•	8170006			
Design capacity, airspace cu.yds. 2,660,000							
		mitted landfill area, a					
		nitted disposal area, a					
	<u> </u>	nitted elevation, feet chate monitoring sta					
		ndwater monitoring					
		Tethane collection sy		-to-energy			
		ning, estimated by lar					
		open Date/year to		1-84 - 6-9-00			
Site ceased	d accepting waste on 6	5-9-00. Certificate of o	closure pendin	g.			
				00, 2001, 2002			
		VASTES ACCEPTE			TE WASTES AC	CCEPTED % of total	
	gate cu. yds	tons	tons/day	gate cu/yds.	tons		
000	308,050	93,348	359	0	0	0	
001	0	0	0	0	0	0	
002	0 of Origin: Illinois only	y 2001 State of Ori	0 gin: N/A	0 002 State of Origin: N	0	0	
ooo Buile (, 2002 and Jan. 1,			
	2002 ce	rtified gate cu. yds. (tons)	0		(0)	
	2003 ce	rtified gate cu. yds. (tons)	0		(0)	
		And	lits and Ins	nections			
	Solid Was	ste Mgt. Fees paid in					
		st audited by Illinois		1-00			
	Lo	Facility inspect		l County Land Use De	nt Wasta Camina	a Division %	
		racinty inspect		ois EPA, Des Plaines		s Division &	
			Contact	S			
wner			Ope	rator			
DT Landf				Landfill Corp.			
851 Moun				Mound Road			
oliet, IL 6	60436 anny L. Geiss			t, IL 60436 act: Danny L. Geiss			
815-741				15-741-0736			
			_ 0				

CID Recycling and Disposal Facility #3 and #4 County Cook Municipality Chicago & Calumet City 138th St. and I-94 Location Location 🕿 773-646-3099 Hours of operation Mon.-Fri.: 8:30 a.m. - 3 p.m. Municipal, nonhazardous special, inert (#3) and Nonhazardous Wastes accepted special, hazardous (#4*) Tipping fee \$20 per cubic yard Waste Management of Illinois Inc.** Owner Operator Waste Management of Illinois Inc.** *CID RDF #4 holds permit to accept hazardous waste. **Facility Facts** 0310390001 **Identification number** Design capacity, airspace cu.yds. N/A Total permitted landfill area, acres 175 and 115 Permitted disposal area, acres 173 and 29 746 and 629 Highest permitted elevation, feet (msl) Leachate monitoring stations 13 and 11 38 and 23 Groundwater monitoring wells Methane collection system Gas-to-energy (#3) and None (#4) Years remaining, estimated by landfill 1 and 3 Date/year to open -- Date/year to close 12-31-67 - 12-31-03 and 1974 - 2005* First number indicates data for CID RDF #3; second number is for CID RDF #4. Wastes Received: 2000, 2001, 2002 TOTAL WASTES ACCEPTED **OUT-OF-STATE WASTES ACCEPTED** % of total gate cu. yds tons/day gate cu/yds. tons tons 2000 808,910 245,124 943 4,941 1,497 2001 893,309 270,700 1,041 2,322 7,664 1 2002 1,038,830 314,797 1,211 5,653 1,713 2000 State of Origin: Illinois, Indiana, Minnesota 2001 State of Origin: Illinois, Indiana, Minnesota 2002 State of Origin: Illinois, Indiana Jan. 1, 2002 and Jan. 1, 2003 **Remaining Capacities:** 2002 certified gate cu. yds. (tons) 1,348,000 (408,000)525,000 2003 certified gate cu. yds. (tons) (159,000)**Audits and Inspections** Solid Waste Mgt. Fees paid in 2002 \$86,263 (#3) and \$31,372 (#4) Last audited by Illinois EPA 3-7-00 & 4-18-01 (#3) and 3-7-00, 4-18-01 & 5-21-02 (#4) Facility inspected by Chicago Dept. of Env. & Illinois EPA, Des Plaines Regional Office (#3) and Illinois EPA, Des Plaines Regional Office (#4)

Contacts

OwnerOperatorWaste Management of Illinois Inc.**Waste Management of Illinois Inc.**P.O. Box 1309P.O. Box 1309

Calumet City, IL 60409-1309

Cantacty, Kypt Nahal

**A subsidiary of Waste Management Inc. Midwest, 1001 Fannin, Suite 4000, Houston, TX 77002 * 713-512-6200. Regional Office: Waste Management of Illinois Inc., 720 Butterfield Road, Lombard, IL 60148 * 630-572-8800

Count	tryside Landfill					
		C	County	Lake		
		Munic	ipality	Grayslake		
		Lo	cation	31725 N. Route 83		
		Locat		847-223-9282		
		Hours of ope		MonFri.: 6 a.m 4 p.m.;		on
		Wastes ac	cepted	Municipal, nonhazardous s	special	
Tipping fee \$40 per ton						
				Countryside Landfill Inc.*		
		Ор	erator	Countryside Landfill Inc.*	*	
			Facility	Facts		
		Identification n	· ·	0970250003		
	Design ca	pacity, airspace o		14,400,000		
		tted landfill area		201		
		ted disposal area		153*		
Highest permitted elevation, feet (msl)				930		
		ate monitoring st		7		
		water monitoring		24		
		thane collection s		Operational; enclosed flare	and gas-to-energ	y
	Years remainin	g, estimated by la	-	13	<u> </u>	<u> </u>
		en Date/year to		12-7-76 - 2016		
*Lateral e	exp ansion is 72.9 ac (26.7 a			isposal areas).		
		Wastes F	Received:	2000, 2001, 2002		
	TOTAL WA	ASTES ACCEPT	ED	OUT-OF-STA	TE WASTES A	CCEPTED
	gate cu. yds	tons	tons/day		tons	% of total
000	1,529,215	463,398	1,782	0	0	0
2001	1,717,380	520,418	2,002	0	0	0
2002	1,803,372	546,476	2,102	0	0	0
2000 State	e of Origin: Illinois only	2001 State of O		•	rigin: Illinois only	ÿ
				n. 1, 2002 and Jan. 1,		10.000\
		fied gate cu. yds.		25,443,000		(10,000)
	2003 certi	fied gate cu. yds.	(tons)	23,711,000	(7,1	85,000)
		Au	dits and l	Inspections		
	Solid Waste	Mgt. Fees paid i	in 2002	\$463,266		
		audited by Illino		6-6-00, 8-9-01 & 7-23-02		
		Facility inspec	-	Lake County Health Depa Regional Office	rtment & Illinois	EPA, Des Plaines

Contacts

Owner Operator

Countryside Landfill Inc.**
31725 N. Route 83
Grayslake, IL 60030
Contact: Chris Rubak
847-223-9282

Countryside Landfill Inc.**
31725 N. Route 83
Grayslake, IL 60030
Contact: Chris Rubak
847-223-9282

^{**}A subsidiary of Waste Management Inc. Midwest, 1001 Fannin, Suite 4000, Houston, TX 77002 * 713-512-6200. Regional Office: Waste Management of Illinois Inc., 720 Butterfield Road, Lombard, IL 60148 * 630-572-8800

Environtech Inc. County Grundy Municipality Morris Location 1800 N. Ashley Road Location 2 815-942-1800 Hours of operation Mon.-Fri.: 6 a.m. - 4 p.m. Wastes accepted Municipal, nonhazardous special Tipping fee \$35 per ton Owner Environtech Inc.** Operator Environtech Inc.**

Facili	Facility Facts				
Identification number	0638140002				
Design capacity, airspace cu.yds.	13,304,485				
Total permitted landfill area, acres	169				
Permitted disposal area, acres	78				
Highest permitted elevation, feet (msl)	592				
Leachate monitoring stations	2				
Groundwater monitoring wells	11				
Methane collection system	Active (gas-to-energy plant operating)				
Years remaining, estimated by landfill	13*				
Date/year to open Date/year to close	9-5-87 - 2013				
SET OF THE	11 1 11 11 11 11 11 11 11 11 11 11 11 1				

^{*}It is anticipated that as site capacity decreases, gate volume will decrease extending site life until 2013.

Wastes Received: 2000, 2001, 2002

	TOTAL WASTES ACCEPTED			OUT-OF-STATE WASTES ACCEPTED		
	gate cu. yds	tons	tons/day	gate cu/yds.	tons	% of total
2000	2,083,157	631,260	2,428	0	0	0
2001	1,657,071	502,143	1,931	0	0	0
2002	1,835,948	556,348	2,140	0	0	0
2000 State	e of Origin: Illinois only	2001 State of	Origin: Illinois only	2002 State of O	rigin: Illinois only	

Remaining Capacities: Jan. 1, 2002 and Jan. 1, 2003

2002 certified gate cu. yds. (tons)	6,179,000	(1,872,000)
2003 certified gate cu. yds. (tons)	5,266,000	(1,596,000)

Audits and Inspections

Solid Waste Mgt. Fees paid in 2002	\$290,154
Last audited by Illinois EPA	3-13-01 & 3-6-02
Facility inspected by	Illinois EPA, Des Plaines Regional Office

Contacts

Owner Operator
Environtech Inc.**
Environtech Inc.**

 13832 S. Kostner
 1800 N. Ashley Road

 Crestwood, IL 60445
 Morris, IL 60450

 Contact: Brian Holcomb
 Contact: Mark Dykema

 ☎ 708-824-3060
 ☎ 815-942-1800

^{**}A subsidiary of Allied Waste Industries Inc., 15880 N. Greenway-Hayden Loop, Suite 100, Scottsdale, AZ 85260 * 480-627-2700. Regional Office: 13832 S. Kostner, Crestwood, IL 60445 * 708-824-3060

Kankakee Recycling and Disposal Facility Kankakee Municipality Chebanse Location 6259 S. Route 45 & 52 Location 2 815-937-5539 Hours of operation Mon.-Fri.: 6 a.m. - 3:30 p.m. Municipal, nonhazardous special* Wastes accepted Tipping fee \$13 per cubic yard (loose) Owner Waste Management of Illinois Inc.** Operator Waste Management of Illinois Inc.** *County wastes only. **Facility Facts Identification number** 0910550006 Design capacity, airspace cu.yds. 4,200,000 Total permitted landfill area, acres Permitted disposal area, acres 55* Highest permitted elevation, feet (msl) 708 **Leachate monitoring stations** 13 **Groundwater monitoring wells** 15 Methane collection system Gas-to-energy Years remaining, estimated by landfill Date/year to open -- Date/year to close 12-31-74 - 2005 *Includes lateral expansion (Phase 4) of 14 ac. Wastes Received: 2000, 2001, 2002 TOTAL WASTES ACCEPTED **OUT-OF-STATE WASTES ACCEPTED** gate cu. yds tons/day % of total tons gate cu/yds. tons 2000 471,735 142,950 550 0 0 0 2001 378,794 114,786 441 0 0 0 2002 373,956 113,320 436 0 0 0 2000 State of Origin: Illinois only 2001 State of Origin: Illinois only 2002 State of Origin: Illinois only Remaining Capacities: Jan. 1, 2002 and Jan. 1, 2003 2002 certified gate cu. yds. (tons) 1,409,000 (427,000)2003 certified gate cu. yds. (tons) 1,063,000 (322,000)**Audits and Inspections** Solid Waste Mgt. Fees paid in 2002 \$104,851 Last audited by Illinois EPA 9-12-00, 8-14-01 & 7-30-02 Facility inspected by Kankakee County Health Department & Illinois EPA, Des Plaines Regional Office

Contacts

Operator

Owner

Waste Management of Illinois Inc.**

Waste Management of Illinois Inc.** 6259 S. Route 45 & 52

6259 S. Route 45 & 52 Chebanse, IL 60922

Chebanse, IL 60922 Contact: Mark Batherson

Contact: Mark Batherson

2 815-937-5539

2 815-937-5539

^{**}A subsidiary of Waste Management Inc. Midwest, 1001 Fannin, Suite 4000, Houston, TX 77002 * 713-512-6200. Regional Office: Waste Management of Illinois Inc., 720 Butterfield Road, Lombard, IL 60148 * 630-572-8800

Laraway Recycling and Disposal Facility Municipality Elwood Location 21101 W. Laraway Road Location 2 815-727-6148 Hours of operation Mon.-Fri.: 6:30 a.m. - 2:30 p.m. Wastes accepted Nonhazardous special, chemical, inert, asbestos Tipping fee \$23.50 per cubic yard Owner Waste Management of Illinois Inc.** Operator Waste Management of Illinois Inc.** **Facility Facts Identification number** 1970450002 1,185,400 Design capacity, airspace cu.yds. Total permitted landfill area, acres 32.2 Permitted disposal area, acres 32.2 Highest permitted elevation, feet (msl) 665 **Leachate monitoring stations** 5 **Groundwater monitoring wells** 11 Methane collection system None Years remaining, estimated by landfill 1972 - 2004 Date/year to open -- Date/year to close *Assessment: limits of waste received to achieve a two year site life. 2000, 2001, 2002 Wastes Received: TOTAL WASTES ACCEPTED **OUT-OF-STATE WASTES ACCEPTED** gate cu. yds tons/day gate cu/yds. % of total tons tons 2000 475,642 144,134 554 778 236 0 2001 135 0 115,889 35,118 0 2002 19,945 0 0 0 65,819 77 2002 State of Origin: Illinois only 2000 State of Origin: Illinois, Indiana 2001 State of Origin: Illinois only Remaining Capacities: Jan. 1, 2002 and Jan. 1, 2003 2002 certified gate cu. yds. (tons) 106,000 (32,000)2003 certified gate cu. yds. (tons) 60,000 (18,000)

Audits and	l Inspections
Solid Waste Mgt. Fees paid in 2002	\$18,982
Last audited by Illinois EPA	4-25-00, 4-25-01 & 3-28-02
Facility inspected by	Will County Land Use Dept., Waste Services Division & Illinois EPA, Des Plaines Regional Office

Contacts

Owner Operator Waste Management of Illinois Inc.**

21101 W. Laraway Road Elwood, IL 60421

Contact: Mark Batherson or Scott Combis

2 815-727-6148

Waste Management of Illinois Inc.**

21101 W. Laraway Road Elwood, IL 60421

Contact: Mark Batherson or Scott Combis

2 815-727-6148

^{**}A subsidiary of Waste Management Inc. Midwest, 1001 Fannin, Suite 4000, Houston, TX 77002 * 713-512-6200. Regional Office: Waste Management of Illinois Inc., 720 Butterfield Road, Lombard, IL 60148 * 630-572-8800

Mallard Lake Landfill (Closed) County DuPage Municipality Hanover Park Location 26 W. 580 Schick Road Location 2 630-894-9000 Hours of operation Mon.-Fri.: 6 a.m. - 4 p.m.; Sat.: 6 a.m. - noon Wastes accepted Municipal, nonhazardous special Tipping fee Owner Forest Preserve District of DuPage County Operator BFI Waste Systems of North America Inc.** **Facility Facts Identification number** 0438010004 40,780,750 Design capacity, airspace cu.yds. Total permitted landfill area, acres 534 Permitted disposal area, acres 230 Highest permitted elevation, feet (msl) 982 **Leachate monitoring stations** 18 **Groundwater monitoring wells** 40 Methane collection system Gas-to-energy Years remaining, estimated by landfill Date/year to open -- Date/year to close 12-31-75 - 3-13-99* *Site ceased accepting waste on 3-13-99; certified closure issued 9-30-02. Post-closure care began on 12-30-01. **Wastes Received:** 2000, 2001, 2002 TOTAL WASTES ACCEPTED **OUT-OF-STATE WASTES ACCEPTED** gate cu. yds tons/day gate cu/yds. % of total 2000 0 0 2001 0 0 0 0 0 0 2002 0 0 0 0 0 2002 State of Origin: N/A 2000 State of Origin: N/A 2001 State of Origin: N/A **Remaining Capacities:** Jan. 1, 2002 and Jan. 1, 2003 2002 certified gate cu. yds. (tons) 0 (0)2003 certified gate cu. yds. (tons) 0 (0)**Audits and Inspections** Solid Waste Mgt. Fees paid in 2002 Last audited by Illinois EPA None Facility inspected by DuPage County Solid Waste Division & Illinois EPA, Des Plaines Regional Office

Contacts

Owner

Forest Preserve District of DuPage County

3 S. 580 Naperville Road Wheaton, IL 60187-8761 Contact: Joseph Benedict

2 630-462-5653

Operator

BFI Waste Systems of North America Inc.**

26 W. 580 Schick Road Hanover Park, IL 60133 Contact: Drew Bergenthal

2 630-894-9000

^{**}A subsidiary of Allied Waste Industries Inc., 15880 N. Greenway-Hayden Loop, Suite 100, Scottsdale, AZ 85260 * 480-627-2700. Regional Office: 13832 S. Kostner, Crestwood, IL 60445 * 708-824-3060

167,619 50,794 195 0 0 0 0 0 0 0 0 0								
Municipality Morris Location 1501 Ashley Road 1501 Ashley Ro	Morri	s Community L	andfill*					
Location				County	Grundy			
Hours of operation Wastes accepted Mon. Fri.: 7 a.m 4 p.m. Mon.			Muni	icipality				
Hours of operation Wastes accepted Municipal, nonhazardous special S8.50 per cubic yard City of Morris Community Landfill Co.			I	Location	1501 A	shley Road		
Wastes accepted Tipping fee S.5.0 per cubic yard			Loca	ation 🕿	815-942	2-3941		
Tipping fee			Hours of op	peration	MonF	ri.: 7 a.m 4 p.m.		
Owner Owner City of Morris							pecial	
Community Landfill Co. Community Landfill Co.			Tip	<u> </u>				
Facility Facts								
				perator	Commu	nity Landfill Co.		
Identification number Design capacity, airspace cu.yds. 2,000,000	Also kno	wn as Community Landfi	11.					
Design capacity, airspace cu.yds. 2,000,000				Facili	ity Facts	;		
Total permitted landfill area, acres 119								
Permitted disposal area, acres 95 584 58						00		
Highest permitted elevation, feet (msl) 584 Leachate monitoring stations N/A Groundwater monitoring wells 9 Methane collection system Gas-to-energy Years remaining, estimated by landfill 7 Date/year to open Date/year to close 1976 - 2010 Wastes Received: 2000, 2001, 2002 TOTAL WASTES ACCEPTED OUT-OF-STATE WASTES ACCEPTED gate cu. yds tons tons/day fate cu/yds tons % of total 00 205,701 62,334 240 0 0 0 0 01 167,619 50,794 195 0 0 0 0 02 87,426 26,493 102 0 0 0 0 00 State of Origin: Illinois only 2001 State of Origin: Illinois only 2002 State of Origin: Illinois only 2002 State of Origin: Illinois only Remaining Capacities: Jan. 1, 2002 and Jan. 1, 2003 2002 certified gate cu. yds. (tons) 507,000 (154,000) 2003 certified gate cu. yds. (tons) 589,000 (178,000)								
Leachate monitoring stations Signature Groundwater monitoring wells Gas-to-energy								
Section Sect								
Methane collection system Gas-to-energy Years remaining, estimated by landfill 7								
Years remaining, estimated by landfill 7 1976 - 2010					-			
Date/year to open Date/year to close						energy		
Wastes Received: 2000, 2001, 2002 TOTAL WASTES ACCEPTED gate cu. yds tons tons/day gate cu/yds. tons % of total 00 205,701 62,334 240 0 0 0 0 0 0 0 0 0			U/					
TOTAL WASTES ACCEPTED gate cu. yds tons tons/day gate cu/yds. tons % of total		Date/year to op	oen Date/year	to close	1976 - 2	2010		
TOTAL WASTES ACCEPTED Gate cu. yds tons tons/day gate cu/yds. tons % of total								
Gate cu. yds tons tons/day gate cu/yds. tons % of total			Wastes	Received	l: 2000,	2001, 2002		
100 205,701 62,334 240 0 0 0 0 0 0 0 0 0			ASTES ACCEP		_		TE WASTES AC	
167,619 50,794 195 0 0 0 0 0 0 0 0 0		gate cu. yds	tons	tons/d	ay	gate cu/yds.	tons	% of total
Note	2000	205,701	62,334	240		0	0	0
O0 State of Origin: Illinois only 2001 State of Origin: Illinois only 2002 State of Origin: Illinois only Remaining Capacities: Jan. 1, 2002 and Jan. 1, 2003 2002 certified gate cu. yds. (tons) 507,000 (154,000) 2003 certified gate cu. yds. (tons) 589,000 (178,000) Audits and Inspections Solid Waste Mgt. Fees paid in 2002 \$0.00 Last audited by Illinois EPA 3-13-01 & 3-7-02 Facility inspected by Illinois EPA, Des Plaines Regional Office Contacts	001	167,619	50,794	195		0	0	0
Remaining Capacities: Jan. 1, 2002 and Jan. 1, 2003 2002 certified gate cu. yds. (tons) 507,000 (154,000) 2003 certified gate cu. yds. (tons) 589,000 (178,000) Audits and Inspections Solid Waste Mgt. Fees paid in 2002 \$0.00 Last audited by Illinois EPA 3-13-01 & 3-7-02 Facility inspected by Illinois EPA, Des Plaines Regional Office Contacts	002	87,426	26,493	102		0	0	0
2002 certified gate cu. yds. (tons) 507,000 (154,000) 2003 certified gate cu. yds. (tons) 589,000 (178,000) Audits and Inspections Solid Waste Mgt. Fees paid in 2002 \$0.00 Last audited by Illinois EPA 3-13-01 & 3-7-02 Facility inspected by Illinois EPA, Des Plaines Regional Office Contacts	2000 State	e of Origin: Illinois only	2001 State of	Origin: Illi	nois only	2002 State of On	rigin: Illinois only	
2003 certified gate cu. yds. (tons) 589,000 (178,000) Audits and Inspections Solid Waste Mgt. Fees paid in 2002 \$0.00 Last audited by Illinois EPA 3-13-01 & 3-7-02 Facility inspected by Illinois EPA, Des Plaines Regional Office Contacts		Ren	naining Capa	acities: J	an. 1, 20	002 and Jan. 1,	2003	
Audits and Inspections Solid Waste Mgt. Fees paid in 2002 \$0.00 Last audited by Illinois EPA 3-13-01 & 3-7-02 Facility inspected by Illinois EPA, Des Plaines Regional Office Contacts		2002 certi	ified gate cu. yd	ls. (tons)		507,000	(154	4,000)
Audits and Inspections Solid Waste Mgt. Fees paid in 2002 \$0.00 Last audited by Illinois EPA 3-13-01 & 3-7-02 Facility inspected by Illinois EPA, Des Plaines Regional Office Contacts						589.000	(178	3.000)
Solid Waste Mgt. Fees paid in 2002 \$0.00 Last audited by Illinois EPA 3-13-01 & 3-7-02 Facility inspected by Illinois EPA, Des Plaines Regional Office Contacts				(***>)			(-1)	-,
Last audited by Illinois EPA 3-13-01 & 3-7-02 Facility inspected by Illinois EPA, Des Plaines Regional Office Contacts			A	udits and	d Inspec	tions		
Last audited by Illinois EPA 3-13-01 & 3-7-02 Facility inspected by Illinois EPA, Des Plaines Regional Office Contacts		Solid Waste	Mgt. Fees paid	l in 2002	\$0.00			
Contacts					3-13-01	& 3-7-02		
			•				Regional Office	
				Co	ntacts			
wner Operator	Owner				Operato	r		

City of Morris
Community Landfill Co.
320 Wauponsee St.
13903 S. Ashland Ave.
Morris, IL 60450
Riverdale, IL 60827
Contact: Mayor Richard Kopczick
Riverdale, IL 60827
Contact: Robert J. Pruim
708-489-1900

	Zion Landfill	l				
			County La	ke		
		Mun	nicipality Zio	on		
				1 N. Green Bay Roa	d	
				7-731-5110		
		Hours of o			4:00 p.m.; Sat.: 6 a.r	n 1 p.m.
			accepted Mu	ınicipal, nonhazardo	us special	
		11]		yx Zion Landfill Inc	**	
				yx Zion Landfill Inc		
			operator on	yx 21011 Bulletini ilie	•	
			Facility F	acts		
		Identification		78020002		
		n capacity, airspac		,970,000		
		ermitted landfill ar				
Permitted disposal area, acres			*	1.2*		
Highest permitted elevation, feet (msl)				0		
Leachate monitoring stations Groundwater monitoring wells						
	Gro	Methane collectio		s-to-energy (active ²	1.1.02)	
	Voors rome	ining, estimated by		s-to-energy (active 2	F-1-U2)	
		ming, estimated by	y lanuini 🤈			
	Doto/woor t	o opon Doto/voo		26.08 2012		
*Includes v		o open Date/year	r to close 5-2	26-98 - 2012 teral expansion east	and adjacent to the o	riginal facility
*Includes v	Date/year t vertical expansion of	35 ac. above and a	r to close 5-2 a 71.4 acres for la	teral expansion east	and adjacent to the o	riginal facility.
*Includes v	vertical expansion of	35 ac. above and a Wastes	r to close 5-2 a 71.4 acres for la s Received: 20	teral expansion east 000, 2001, 2002	-	
*Includes v	vertical expansion of	35 ac. above and a	r to close 5-2 a 71.4 acres for la s Received: 20	teral expansion east 000, 2001, 2002	and adjacent to the o	
	vertical expansion of TOTAL	35 ac. above and a Wastes WASTES ACCEI	r to close 5-2 a 71.4 acres for la s Received: 20 PTED	teral expansion east 000, 2001, 2002 OUT-OF-S	STATE WASTES A	ССЕРТЕО
2000	TOTAL gate cu. yds	35 ac. above and a Wastes WASTES ACCEI tons	r to close 5-2 a 71.4 acres for la s Received: 20 PTED tons/day	teral expansion east 000, 2001, 2002 OUT-OF-C gate cu/yds.	STATE WASTES A tons	CCEPTED % of total
2000 2001	TOTAL gate cu. yds 2,012,593	Wastes WASTES ACCEL tons 609,877	r to close 5-2 a 71.4 acres for la s Received: 20 PTED tons/day 2,346	teral expansion east 000, 2001, 2002 OUT-OF-S gate cu/yds. 85,244	STATE WASTES A tons 25,832	CCEPTED % of total
2000 2001 2002 2000 State	TOTAL gate cu. yds 2,012,593 2,359,617	35 ac. above and a Wastes Wastes ACCEI tons 609,877 715,035 746,528	r to close 5-2 a 71.4 acres for la s Received: 26 PTED tons/day 2,346 2,750 2,871	O00, 2001, 2002 OUT-OF-S gate cu/yds. 85,244 77,039	STATE WASTES A tons 25,832 23,345	CCEPTED % of total 4 3 4
2000 2001 2002 2000 State	TOTAL gate cu. yds 2,012,593 2,359,617 2,463,544 of Origin: Illinois, V	35 ac. above and a Wastes WASTES ACCEI tons 609,877 715,035 746,528 Visconisin 2001	r to close 5-2 a 71.4 acres for la s Received: 20 PTED tons/day 2,346 2,750 2,871 State of Origin: I	000, 2001, 2002 OUT-OF-S gate cu/yds. 85,244 77,039 91,440 Illinois, Wisconsin	25,832 23,345 27,709 2002 State of Origin	CCEPTED % of total 4 3 4
2000 2001 2002 2000 State	TOTAL gate cu. yds 2,012,593 2,359,617 2,463,544 of Origin: Illinois, V	35 ac. above and a Wastes WASTES ACCEI tons 609,877 715,035 746,528 Visconisin 2001 Remaining Cap	r to close 5-2 a 71.4 acres for la s Received: 26 PTED tons/day 2,346 2,750 2,871 State of Origin: I	O00, 2001, 2002 OUT-OF-S gate cu/yds. 85,244 77,039 91,440 Illinois, Wisconsin 1, 2002 and Jan	25,832 23,345 27,709 2002 State of Origi	CCEPTED % of total 4 3 4 n: Illinois,
2000 2001 2002	TOTAL gate cu. yds 2,012,593 2,359,617 2,463,544 of Origin: Illinois, V	35 ac. above and a Wastes WASTES ACCEI tons 609,877 715,035 746,528 Visconisin 2001 Remaining Cap certified gate cu. years	r to close 5-2 a 71.4 acres for la s Received: 20 TED tons/day 2,346 2,750 2,871 State of Origin: I acities: Jan. ds. (tons)	teral expansion east 000, 2001, 2002 OUT-OF-S gate cu/yds. 85,244 77,039 91,440 Illinois, Wisconsin 1, 2002 and Jan 23,182,000	25,832 23,345 27,709 2002 State of Origi	CCEPTED % of total 4 3 4 n: Illinois,
2000 2001 2002 2000 State	TOTAL gate cu. yds 2,012,593 2,359,617 2,463,544 of Origin: Illinois, V	35 ac. above and a Wastes WASTES ACCEI tons 609,877 715,035 746,528 Visconisin 2001 Remaining Cap	r to close 5-2 a 71.4 acres for la s Received: 20 TED tons/day 2,346 2,750 2,871 State of Origin: I acities: Jan. ds. (tons)	O00, 2001, 2002 OUT-OF-S gate cu/yds. 85,244 77,039 91,440 Illinois, Wisconsin 1, 2002 and Jan	25,832 23,345 27,709 2002 State of Origi	CCEPTED % of total 4 3 4 n: Illinois,
2000 2001 2002 2000 State	TOTAL gate cu. yds 2,012,593 2,359,617 2,463,544 of Origin: Illinois, V	Wastes WASTES ACCEI tons 609,877 715,035 746,528 Wisconisin 2001 Remaining Cap certified gate cu. ye	r to close 5-2 a 71.4 acres for la s Received: 20 TED tons/day 2,346 2,750 2,871 State of Origin: I acities: Jan. ds. (tons)	teral expansion east 000, 2001, 2002 OUT-OF-S gate cu/yds. 85,244 77,039 91,440 Illinois, Wisconsin 1, 2002 and Jan 23,182,000 22,337,000	25,832 23,345 27,709 2002 State of Origi	CCEPTED % of total 4 3 4 n: Illinois,
2000 2001 2002 2000 State	TOTAL gate cu. yds 2,012,593 2,359,617 2,463,544 of Origin: Illinois, V	Wastes WASTES ACCEI tons 609,877 715,035 746,528 Wisconisin 2001 Remaining Cap certified gate cu. ye	r to close 5-2 a 71.4 acres for la s Received: 20 PTED tons/day 2,346 2,750 2,871 State of Origin: I acities: Jan. ds. (tons) ds. (tons)	teral expansion east 000, 2001, 2002 OUT-OF-S gate cu/yds. 85,244 77,039 91,440 Illinois, Wisconsin 1, 2002 and Jan 23,182,000 22,337,000	25,832 23,345 27,709 2002 State of Origi	CCEPTED % of total 4 3 4 n: Illinois,
2000 2001 2002 2000 State	TOTAL gate cu. yds 2,012,593 2,359,617 2,463,544 of Origin: Illinois, V 2002 of 2003 of Solid W	Wastes Wastes Wastes Wastes Wastes Cons 609,877 715,035 746,528 Wisconisin 2001 Remaining Cap certified gate cu. year	r to close 5-2 a 71.4 acres for la s Received: 20 PTED tons/day 2,346 2,750 2,871 State of Origin: I acities: Jan. ds. (tons) ds. (tons) Audits and Ins d in 2002 \$5	teral expansion east 000, 2001, 2002 OUT-OF-S gate cu/yds. 85,244 77,039 91,440 Illinois, Wisconsin 1, 2002 and Jan 23,182,000 22,337,000 Spections	25,832 23,345 27,709 2002 State of Origi . 1, 2003	CCEPTED % of total 4 3 4 n: Illinois,

Contacts

 Owner
 Operator

 Onyx Zion Landfill Inc.**
 Onyx Zion Landfill Inc.**

 701 N. Green Bay Road
 701 N. Green Bay Road

 Zion, IL 60099
 Zion, IL 60099

 Contact: James A. Lewis
 Contact: James A. Lewis

 ★ 847-731-5110 Ext. 224
 ★ 847-731-5110 Ext. 224

^{**}An affiliate of Onyx North America, 125 S. 84th St., Suite 200, Milwaukee, WI 53214 and a subsidiary of Vivendi Environmental, France * 414-479-7800 * Regional office: 1525 Kautz Road, Suite 1000, West Chicago, IL 60185 * 630-762-8000

Prairie View Recycling and Disposal Facility (Permit Pending) County Municipality Wilmington Location 29705 S. Prairie View Dr. Location 2 N/A Hours of operation Mon.-Fri.: 6 a.m. - 5 p.m.; Sat.: 6 a.m. - noon Wastes accepted Municipal, nonhazardous special Tipping fee Owner Will County Land Use Department, Waste Services Div. Operator Waste Management of Illinois Inc.** **Facility Facts Identification number** 1971105050 30,196,438 Design capacity, airspace cu.yds. Total permitted landfill area, acres 412 Permitted disposal area, acres 223 Highest permitted elevation, feet (msl) 795 N/A **Leachate monitoring stations Groundwater monitoring wells** N/A Methane collection system Proposed; enclosed flare Years remaining, estimated by landfill 23 2004-2027 Date/year to open -- Date/year to close Local siting was approved on March 4, 1999. Development permit application is pending as of August 2003. **Wastes Received:** 2000, 2001, 2002 TOTAL WASTES ACCEPTED **OUT-OF-STATE WASTES ACCEPTED** gate cu. yds tons/day gate cu/yds. % of total tons 2000 0 0 0 0 2001 0 0 0 0 0 0 2002 0 0 0 0 0 2002 State of Origin: N/A 2000 State of Origin: N/A 2001 State of Origin: N/A **Remaining Capacities:** Jan. 1, 2002 and Jan. 1, 2003 2002 certified gate cu. yds. (tons) 0 (0)2003 certified gate cu. yds. (tons) 0 (0)**Audits and Inspections** Solid Waste Mgt. Fees paid in 2002 \$0 Last audited by Illinois EPA N/A Facility inspected by Will County Land Use Dept., Waste Services Division & Illinois EPA, Des Plaines Regional Office

Contacts

Owner

Operator

Will County Land Use Department, Waste Services Div. 58 E. Clinton, Suite 500

Joliet, IL 60432 Contact: Dean Olson ☎ 815-727-8834 Waste Management of Illinois Inc.**

720 Butterfield Rd. Lombard, IL 60148 Contact: Chris Rubak ☎ 847-223-9282

^{**}A subsidiary of Waste Management Inc. Midwest, 1001 Fannin, Suite 4000, Houston, TX 77002 * 713-512-6200.

River	Bend Prairie	Landfill				
			County C	Cook		
		Mun		Oolton		
			Location 8	01 E. 138th St.		
		Loc	cation 🖀 3	12-264-8508		
		Hours of o		ЛопSat.: 5:30 a.m 7 р	o.m.	
		Wastes		Municipal, nonhazardous	special	
		Tip		11.50 per cubic yard		
			Owner L	and & Lakes Co.		
		(Operator L	and & Lakes Co.		
			Facility	Facts		
		Identification	number 0	310690003		
	Design	ı capacity, airspac	e cu.yds. 1	0,800,000		
	Total pe	rmitted landfill ar	ea, acres 6	8		
	Per	mitted disposal ar	ea, acres 5	5		
	Highest per	mitted elevation, f	eet (msl) 6	90		
	Le	achate monitoring	stations 1	2		
	Gro	ındwater monitor	ing wells 2	9		
		Methane collectio	n system C	Gas-to-energy		
	Years rema	ining, estimated by	y landfill 1	2		
	Date/year to	o open Date/year	r to close 1	2-31-77 - 2015		
		Wastes	Received:	2000, 2001, 2002		
	TOTAL	WASTES ACCEI	PTED	OUT-OF-ST	ATE WASTES A	CCEPTED
	gate cu. yds	tons	tons/day	gate cu/yds.	tons	% of total
2000	507,816	153,884	592	507	154	0
2001	607,781	184,176	708	7,268	2,202	1

	TOTAL WASTES ACCEPTED			OUT-OF-STATE WASTES ACCEPTED		
	gate cu. yds	tons	tons/day	gate cu/yds.	tons	% of total
2000	507,816	153,884	592	507	154	0
2001	607,781	184,176	708	7,268	2,202	1
2002	620,753	188,107	723	31,138	9,436	5
2000 State	e of Origin: Illinois, In	diana 2001 State	e of Origin: Illinoi	s, Indiana 2002 Sta	te of Origin: Illin	nois, Indiana

Remaining Capacities:	Jan. 1, 2002 and Jan. 1, 2003	
2002 certified gate cu. yds. (tons)	10,822,000	(3,279,000)
2003 certified gate cu. yds. (tons)	7,517,000	(2,278,000)

Audits and Inspections		
Solid Waste Mgt. Fees paid in 2002	\$144,391	
Last audited by Illinois EPA	3-6-00, 4-17-01 & 5-20-02	
Facility inspected by	Illinois EPA, Des Plaines Regional Office	

Contacts

Owner

Land & Lakes Co. 123 N. Northwest Highway, P.O. Box 778 Park Ridge, IL 60068 Contact: James J. Cowhey, Jr.

2 847-825-5000

Operator

Land & Lakes Co. 123 N. Northwest Highway, P.O. Box 778 Park Ridge, IL 60068 Contact: James J. Cowhey, Jr. **2** 847-825-5000

Settler's Hill Recycling and Disposal Facility County **Municipality** Batavia Location 1031 E. Fabyan Parkway Location 2 630-232-7664 Hours of operation Mon.-Sat.: 6 a.m. - 6 p.m. Wastes accepted Municipal, nonhazardous special Tipping fee \$40 per ton Owner Kane County Dept. of Environmental Management Waste Management of Illinois Inc.** Operator **Facility Facts Identification number** 0890100009 Design capacity, airspace cu.yds. 10,600,000 Total permitted landfill area, acres 291 Permitted disposal area, acres 197 Highest permitted elevation, feet (msl) 903 9 **Leachate monitoring stations Groundwater monitoring wells** 20 Gas-to-energy Methane collection system Years remaining, estimated by landfill Date/year to open -- Date/year to close 1982 - 2006* *Per local agreement, site must close on or before 12-31-06. **Wastes Received:** 2000, 2001, 2002 TOTAL WASTES ACCEPTED **OUT-OF-STATE WASTES ACCEPTED** tons/day % of total gate cu. yds tons gate cu/yds. tons 2000 3,920,084 1,187,904 4,569 0 0 0 2001 3,919,894 1,187,847 0 0 0 4,569 5,011 2002 4,299,246 1,302,802 0 0 0 2000 State of Origin: Illinois only 2001 State of Origin: Illinois only 2002 State of Origin: Illinois only Remaining Capacities: Jan. 1, 2002 and Jan. 1, 2003 2002 certified gate cu. yds. (tons) 15,008,000 (4,548,000)2003 certified gate cu. yds. (tons) 12,448,000 (3,772,000)

Audits and Inspections		
Solid Waste Mgt. Fees paid in 2002	\$846,734	
Last audited by Illinois EPA	5-31-00, 6-26-01 & 6-18-02	
Facility inspected by	Illinois EPA, Des Plaines Regional Office	

Contacts

Owner Operator

Kane County Dept. of Environmental Management 719 S. Batavia Ave. Geneva, IL 60134

Waste Management of Illinois Inc.** 1031 E. Fabyan Parkway

Batavia, IL 60510

Contact: Doug Hopkins or Dale Hoekstra or Ian Johnson

2 630-232-7664

^{**}A subsidiary of Waste Management Inc. Midwest, 1001 Fannin, Suite 4000, Houston, TX 77002 * 713-512-6200. Regional Office: Waste Management of Illinois Inc., 720 Butterfield Road, Lombard, IL 60148 * 630-572-8800

Sexton	n #2*					
			County Co	ok		
		Mun	nicipality Hil	lside		
				00 W. Frontage Road		
		Loc	cation 🖀 N/A	A		
		Hours of o	peration Mo	onFri.: 7:30 a.m 3:30	0 p.m.	
		Wastes	accepted Mu	nicipal, construction &	demolition debris	3
		Tip		5.50 per ton		
Owner				ngress Development Co		
				n Sexton Sand & Grave	el Corp.	
*Also kno	own as Congress Develo	pment Co. Landfil				
			Facility F	acts		
		Identification		8170002		
		capacity, airspac		95,412		
		mitted landfill ar				
		nitted disposal ar				
		nitted elevation, f)		
		chate monitoring				
		ndwater monitori	U			
		Tethane collection	•	s-to-energy (under cons	truction)	
		ning, estimated by				
	Date/year to	open Date/year	r to close 12-	31-80 - 2004		
		Wastes	Received: 20	000, 2001, 2002		
	TOTAL	WASTES ACCEP			TE WAS TES A	ССЕРТЕВ
	gate cu. yds	tons	tons/day	gate cu/yds.	tons	% of total
2000	161,865	49,050	189	0	0	0
2001	513,520	155,612	599	0	0	0
2002	452,925	137,250	528	0	0	0
	e of Origin: Illinois only		f Origin: Illinois o		rigin: Illinois onl	-
				1, 2002 and Jan. 1,		,
		rtified gate cu. yo		1,168,000		354,000)
				715,000	•	
	2003 Cei	rtified gate cu. yd	is. (tons)	715,000	(2	217,000)
		A	Audits and Ins	pections		
	Solid Was	ste Mgt. Fees paid		04,584		
	La	st audited by Illin	nois EPA 5-9	5-9-00, 9-11-01 & 6-19-02		
		Facility insp	pected by Illi	nois EPA, Des Plaines l	Regional Office	
			Contact			
			Оре	rator		
					1.0	
Congress 1	Development Co.			Sexton Sand & Grave	1	
Congress I 4415 W. H	Harrison Street, Suite 53	.5	4415	W. Harrison Street, Su	1	
4415 W. H Hillside, II	Harrison Street, Suite 53 L 60162-1900	5	441: Hills	5 W. Harrison Street, Su side, IL 60162-1900	1	
Congress I 4415 W. H Hillside, II Contact: J	Harrison Street, Suite 53 L 60162-1900 James Butler	5	441; Hills Con	5 W. Harrison Street, Su side, IL 60162-1900 tact: James Butler	1	
Congress I 415 W. H Iillside, II	Harrison Street, Suite 53 L 60162-1900 James Butler	5	441; Hills Con	5 W. Harrison Street, Su side, IL 60162-1900	1	

Wheatland Prairie Recycling and Disposal Facility (Closed) County Will Municipality Plainfield Location 25244 W. 111th St. Location 2 No Onsite Phone Hours of operation N/A Wastes accepted N/A Tipping fee N/A Owner Waste Management of Illinois Inc.** Operator Waste Management of Illinois Inc.** **Facility Facts Identification number** 1978200004 Design capacity, airspace cu.yds. 3,447,306 Total permitted landfill area, acres 145 Permitted disposal area, acres 98 Highest permitted elevation, feet (msl) 728 (Phase I) & 713 (Phase II) **Leachate monitoring stations Groundwater monitoring wells** 30 Methane collection system Yes Years remaining, estimated by landfill Date/year to open -- Date/year to close 12-31-87 - 6-18-01* *Ceased accepting waste in June 2001; certificate of closure issued 9-19-02. 30-year post-closure care period began 12-10-01. **Wastes Received:** 2000, 2001, 2002 TOTAL WASTES ACCEPTED **OUT-OF-STATE WASTES ACCEPTED** gate cu. yds tons/day % of total tons gate cu/yds. tons 2000 742,564 225,019 865 0 2001 192,208 0 0 0 58,245 224 2002 0 0 0 2000 State of Origin: Illinois only 2001 State of Origin: Illinois only 2002 State of Origin: N/A Remaining Capacities: Jan. 1, 2002 and Jan. 1, 2003 2002 certified gate cu. yds. (tons) 0 (0)2003 certified gate cu. yds. (tons) 0 (0)**Audits and Inspections** Solid Waste Mgt. Fees paid in 2002 \$0 Last audited by Illinois EPA 4-11-00 Facility inspected by Will County Land Use Dept., Waste Services Division & Illinois EPA, Des Plaines Regional Office

Contacts

Owner

Operator

Waste Management of Illinois Inc.**
N 96 W 13600 County Line Rd.
Germantown, WI 53022
Contact: Michael Peterson

■ 262-253-8626 Ext. 115

Waste Management of Illinois Inc.**
N 96 W 13600 County Line Rd.
Germantown, WI 53022
Contact: Michael Peterson

■ 262-253-8626 Ext. 115

**A subsidiary of Waste Management Inc. Midwest, 1001 Fannin, Suite 4000, Houston, TX $\,77002*713-512-6200.$ Regional Office: Waste Management of Illinois Inc., 720 Butterfield Road, Lombard, IL $\,60148*630-572-8800$

Woodland Recycling and Disposal Facility (Now Closed) County Kane Municipality South Elgin Location 7 N. 500 Route 25 847-741-0219 Location 2 Hours of operation Mon.-Fri.: 6 a.m. - 4 p.m.; Sat.: 6 a.m. - noon Wastes accepted Municipal, nonhazardous special Tipping fee \$40 per ton Owner Oak Brook Bank, Trust #8-1735 Operator Waste Management of Illinois Inc.** **Facility Facts Identification number** 0894830005 13,000,000 Design capacity, airspace cu.yds. Total permitted landfill area, acres 213 Permitted disposal area, acres 103 Highest permitted elevation, feet (msl) 852 **Leachate monitoring stations** 4 **Groundwater monitoring wells** 24 Methane collection system Gas-to-energy Years remaining, estimated by landfill Date/year to open -- Date/year to close 12-31-76 - 11-5-02 Ceased accepting waste November 5, 2002; Certificate of Closure pending. 2000, 2001, 2002 **Wastes Received:** TOTAL WASTES ACCEPTED **OUT-OF-STATE WASTES ACCEPTED** gate cu. yds tons/day % of total tons gate cu/yds. tons 2000 858,419 260,127 1,000 3,130 948 0 2001 1,096 332 0 1,317,117 399,126 1,535 2002 928,610 281,397 180 0 1,082 55 2000 State of Origin: Illinois, Indiana, Ohio, Wisconsin 2001 State of Origin: Illinois, Indiana, Wisconsin 2002 State of Origin: Illinois, Wisconsin **Remaining Capacities:** Jan. 1, 2002 and Jan. 1, 2003 2002 certified gate cu. yds. (tons) 803,000 (243,000) 2003 certified gate cu. yds. (tons) **Audits and Inspections** Solid Waste Mgt. Fees paid in 2002 \$184,799 Last audited by Illinois EPA 4-11-01 & 3-21-02 Facility inspected by Illinois EPA, Des Plaines Regional Office **Contacts** Owner Operator Oak Brook Bank, Trust #8-1735 Waste Management of Illinois Inc.**

Oak Brook Bank, Trust #8-1735 1400 W. 16th St. Oak Brook, IL 60521 Contact: Adriana Rodek \$\mathref{\textit{3}} 630-571-1050 **A subsidiary of Waste Management Inc. Midwest, 1001 Fannin, Suite 4000, Houston, TX 77002 * 713-512-6200. Regional Office: Waste Management of Illinois Inc., 720 Butterfield Road, Lombard, IL 60148 * 630-572-8800

34th Street Material Recovery & Recycling Facility (Active)

County	Cook
Municipality	Chicago
Location	3757 W. 34th St.
Location 🕿	773-843-3341
Hours of operation	Continuous from 5 a.m. Mon 5 p.m. Sat.
Wastes accepted	Municipal, recyclables*
Tipping fee	N/A
Owner	Chicago Department of Streets & Sanitation
Operator	Allied Waste Transportation Inc.**

^{*}Blue Bag recycling participant. Overnight storage of waste permitted 1-31-03. New operator on 2-15-03. AKA Chicago Sorting Center - 34th Street.

Facility Facts		
Identification number	0316300004	
Opened, year	1995	
Facility acreage	8.3	

Wastes Received: 2000, 2001, 2002

	Tons per year	Tons per day (average)
2000	245,868	984
2001	241,870	968
2002	221,921	854

Waste Management of Illinois (former operator) reported for 2002.

Inspections

Facility inspected by Illinois EPA, Des Plaines Regional Office & Chicago

Department of Environment

Contacts

Owner Operator

Chicago Department of Streets & Sanitation John Sullivan

121 N. LaSalle St., Room 704 Chicago, IL 60602

2 312-744-4566

Allied Waste Transportation Inc.**

Robert Kalebich 3757 W. 34th St. Chicago, IL 60623 773-843-3341

^{**}Address for operator is the 34th Street Material Recovery & Recycling Facility (AKA Chicago Sorting Center - 34th Street)

Facility Facts Identification number 0314490002 Opened, year 1996 Facility acreage 5.01
Location Mon Fri.: 7 a.m 4 p.m.; Sat.: 7 a.m 3 p. Wastes accepted Landscape waste Tipping fee \$34/ton Owner American Wood Recycling Inc. Operator American Wood Recycling Inc. Pen nine months during the year. Facility Facts Identification number 0314490002 Opened, year 1996 Facility acreage 5.01 Wastes Received: 2000, 2001, 2002 Tons per year Tons per day (average) 1000 25,000 2000 1001 0 0 1002 19,734 992
Hours of operation Mon Fri.: 7 a.m 4 p.m.; Sat.: 7 a.m 3 Wastes accepted Landscape waste Tipping fee \$34/ton Owner American Wood Recycling Inc. Operator Operator Facility Facts Identification number 0314490002 Opened, year 1996 Facility acreage 5.01 Wastes Received: 2000, 2001, 2002 Tons per year Tons per day (average) 2000 25,000 2000 2001 0 0 2002 19,734 92
Wastes accepted
Tipping fee \$34/ton Owner
Owner American Wood Recycling Inc.
Note
Facility Facts Identification number 0314490002 Opened, year 1996 Facility acreage 5.01
Facility Facts Identification number 0314490002 Opened, year 1996 Facility acreage 5.01
Identification number 0314490002 Opened, year 1996 Facility acreage 5.01
Wastes Received: 2000, 2001, 2002 Tons per year Tons per day (average)
Wastes Received: 2000, 2001, 2002 Tons per year Tons per day (average) 2000 25,000 200 2001 0 0 2002 19,734 92
Tons per year Tons per day (average) 2000 25,000 200 2001 0 0 2002 19,734 92
Tons per year Tons per day (average) 000 25,000 200 001 0 0 002 19,734 92
000 25,000 200 001 0 0 002 19,734 92
001 0 002 19,734 92
2001 0 0 2002 19,734 92
2002 19,734 92
Increations
Inspections
Facility inspected by Illinois EPA, Des Plaines Regional Office
Contacts
Owner Operator
American Wood Recycling Inc. American Wood Recycling Inc. 16077 Percet Place.
2560 Beverly Rd. 16077 Depot Place Hoffman Estates, IL 60192 Prairie View, IL 60069
≅ 847-426-6354 ≅ 847-426-6354

Apollo Disposal Service Transfer Station (Active)			
County	Kankakee		
Municipality	Momence		
Location	120 E. Industrial Drive		
Location 2	815-472-3332		
Hours of operation	Mon Fri.: 7 a.m 4:30 p.m.; Sat.: 7 a.m 11 a.m.		
Wastes accepted	Municipal		
Tipping fee	\$12.50/cu. yd.		
Owner	Allied Waste Transportation Inc.**		
Operator	Allied Waste Transportation Inc.**		
Facility Facts			
Identification number	0910650003		
Opened, year	1997		
Facility acreage	<1		

Wastes Received: 2000, 2001, 2002 Tons per year Tons per day (average) 2000 19,500 75 2001 19,900 75 2002 20,600 80

Inspections

Facility inspected by Illinois EPA, Des Plaines Regional Office & Kankakee County Health Department

Contacts

Owner	Operator

Allied Waste Transportation Inc.**
Steven Smith

120 E. Industrial Dr. Momence, IL 60954 **☎** 815-472-3332 Allied Waste Transportation Inc.**

Scott Evenhouse 120 E. Industrial Dr. Momence, IL 60954 **28** 815-472-3332

^{**}A subsidiary of Allied Waste Industries Inc., 15880 N. Greenway-Hayden Loop, Suite 100, Scottsdale, AZ 85260 * 480-627-2700. Regional Office: 13832 S. Kostner, Crestwood, IL 60445 * 708-824-3060

ARC Disposal & Recycling (Active)

County	Cook
Municipality	Mt. Prospect
Location	2101 S. Busse Road
Location 🕿	847-981-0091
Hours of operation	Mon Fri.: 6 a.m 9 p.m.; Sat.: 6 a.m 6 p.m.
Wastes accepted	Municipal, industrial, commercial
Tipping fee	\$47/ton
Owner	ARC Disposal & Recycling**
Operator	ARC Disposal & Recycling**

Facility Facts

Identification number	0318040001
Opened, year	1984
Facility acreage	3.28*
	1 111 1 1 1 1 1 1 1

^{*}Site consists of two buildings to accommodate separate waste and recyclables and operation of a LSW transfer area.

Wastes Received: 2000, 2001, 2002

	Tons per year	Tons per day (average)
2000	288,778	922
2001	315,171	1,010
2002	328,416	1,070

Inspections

Facility inspected by Illinois EPA, Des Plaines Regional Office

Contacts

Owner

ARC Disposal & Recycling**
Dan Bulthuis, Operations Manager
2101 S. Busse Road
Mt. Prospect, IL 60056
8 847-981-0091

Operator

ARC Disposal & Recycling**
Dan Bulthuis, Operations Manager
2101 S. Busse Road
Mt. Prospect, IL 60056
8 847-981-0091

^{**}A subsidiary of Republic Services Inc., 110 SE 6th St., Suite 2800, Ft. Lauderdale, FL 33301 * 954-769-2400

Cou	ınty Will
Municipa	ality Rockdale
Loca	tion 2100 Moen Ave.
Location	
Hours of opera	
Wastes acce	pted Municipal, landscape waste (limited), recyclables*
Tipping	
Ov	wner Waste Management of Illinois Inc.**
Oper	ator Waste Management of Illinois Inc.**
cepts inter-company wastes only.	
	Facility Facts
Identification nur	nber 1970850012
Opened,	year 1993
Facility acro	eage 4.62
Wastes Rec	ceived: 2000, 2001, 2002
Tons per year	Tons per day (average)
00 0	0
01 0	0
152,954	460

Inspections

Facility inspected by

Illinois EPA, Des Plaines Regional Office & Will County Land Use Department, Waste Services Division

Contacts

Owner	Operator

Waste Management of Illinois Inc.**

Dean Van der Baan

Waste Management of Illinois Inc.**

Pat McDowell

 Dean Van der Baan
 Pat McDowell

 720 E. Butterfield Road
 2100 Moen Ave.

 Lombard, IL 60521
 Rockdale, IL 60436

 ☎ 630-572-8800
 ☎ 815-773-1166

^{**}A subsidiary of Waste Management Inc. Midwest, 1001 Fannin, Suite 4000, Houston, TX $\,77002 \, * \,713-512-6200$. Regional Office: Waste Management of Illinois Inc., 720 Butterfield Road, Lombard, IL $\,60148 \, * \,630-572-8800$

est Lawns Transfer Station (Active)	
County	Cook
Municipality	Streamwood
Location	1435 Yorkshire Drive
Location 🕿	630-213-7900
Hours of operation	Mon Fri.: 6:30 a.m 5 p.m.; Sat.: 7 a.m noon
Wastes accepted	Landscape waste
Tipping fee	N/A
Owner	Best Lawns Inc.**
Operator	Best Lawns Inc.
Trust #8822, West Suburban Bank.	
Facili	ity Facts
Identification number	0313065042
Opened, year	1995
Facility acreage	2.98

Wastes Received: 2000, 2001, 2002			
	Tons per year	Tons per day (average)	
2000	0	0	
2001	0	0	
2002	0	0	
Active, but was	ste receipts unknown.		

Inspections

Facility inspected by Illinois EPA, Des Plaines Regional Office

Contacts

Owner Operator

Best Lawns Inc.**
1435 Yorkshire Drive
Streamwood, IL 60137
☎ 630-213-7900

Best Lawns Inc. 1435 Yorkshire Drive Streamwood, IL 60107 22 630-213-7900

 $^{**}Trust\ \#8822,$ West Suburban Bank, 711 S. Westmore Ave., Lombard, IL $\ 60148\ *\ 630\mbox{-}916\mbox{-}1195$

	County	Cook
	Municipality	Chicago Heights
	Location	56 E. 25th St.
	Location 🖀	630-879-3006
	Hours of operation	Mon Fri.: 7 a.m 5 p.m.; Sat.: 7 a.m 12 noon
	Wastes accepted	Landscape waste
	Tipping fee	N/A
	Owner	C & L LLC
	Operator	Skyline Disposal Co. Inc.
	Facili	ity Facts
	Identification number	0310455101
	Opened, year	2000*
	Facility acreage	3
Permitted to operate 9-1		
	Wastes Received	1: 2000, 2001, 2002
	Tons per year	Tons per day (average)
2000	0	0
001	0	0
002	0	0
ctive, but waste receipt	s unknown.	
,		ections
	шэр	ections
	Facility inspected by	Illinois EPA, Des Plaines Regional Office
	Со	ntacts
Owner	Со	ntacts Operator
	Со	Operator
C & L LLC	Со	Operator Skyline Disposal Co. Inc.
Owner C & L LLC Clem DeLuca	Со	Operator Skyline Disposal Co. Inc. Gary Blue
C & L LLC		Operator Skyline Disposal Co. Inc.

	Coun	nty Cook
	Municipal	
	Locati	on 2040 E. 106th St.
	Location	3 12-284-5201
	Hours of operati	
	Wastes accept	ted Municipal
	Tipping f	
	Own	
	Operat	tor Liberty Waste Services of Illinois LLC**
Also known as	Liberty Waste.	
	F	Facility Facts
	Identification num	ber 0316005603
	Opened, ye	ear 1998
	Facility acrea	nge 28
	Wastes Rece	eived: 2000, 2001, 2002
	Tons per year	Tons per day (average)
2000	0	0
2001	0	0

Owner Contacts Operator

Facility inspected by

Liberty Waste Services of Illinois LLC**
625 Liberty Ave., Suite 3100
Pittsburgh, PA 15222
312-284-5201

Liberty Waste Services of Illinois LLC** 625 Liberty Ave., Suite 3100 Pittsburgh, PA 15222

Department of Environment

Illinois EPA, Des Plaines Regional Office & Chicago

2 312-284-5201

^{**}A subsidiary of Allied Waste Industries Inc., 15880 N. Greenway-Hayden Loop, Suite 100, Scottsdale, AZ 85260 * 480-627-2700. Regional Office: 13832 S. Kostner, Crestwood, IL 60445 * 708-824-3060

County	Cook
Municipality	Chicago
Location	13707 S. Jeffrey Ave.
Location 🕿	773-646-7611
Hours of operation	Mon Sat.: 7 a.m 5 p.m.
Wastes accepted	Municipal, recyclables*
Tipping fee	N/A
Owner	Waste Management of Illinois Inc.**
Operator	Waste Management of Illinois Inc.**
ue Bag recycling participant.	
Facili	ty Facts
Identification number	0310395011
Opened, year	1995
Facility acreage	13.6
Wastes Received	1: 2000, 2001, 2002

Inchections	1

Facility inspected by Illinois EPA, Des Plaines Regional Office & Chicago

Department of Environment

Contacts

Owner	Operator
Owner	Operator

329,014

309,385

237,622

Waste Management of Illinois Inc.** Dan McDonald or Scott Combis 13707 S. Jeffrey

Chicago, IL 60633 **2** 773-646-0200

2000

2001

2002

Waste Management of Illinois Inc.** Dan McDonald or Scott Combis 13707 S. Jeffrey

1,316

1,238 914

Chicago, IL 60633 **2** 773-646-0200

^{**}A subsidiary of Waste Management Inc. Midwest, 1001 Fannin, Suite 4000, Houston, TX $\,77002 \, * \,713-512-6200$. Regional Office: Waste Management of Illinois Inc., 720 Butterfield Road, Lombard, IL $\,60148 \, * \,630-572-8800$

	County	Will
	Municipality	Joliet
	Location	808 S. Joliet St.
	Location 2	815-723-3200
	Hours of operation	Mon Fri.: 6:30 a.m 4 p.m.; Sat.: 6:30 a.m noon
	Wastes accepted	C & D debris, landscape waste, recyclables (no garbage)
	Tipping fee Owner	N/A Citiwaste Inc.**
	Operator	Citiwaste Inc.**
	Operator	Citiwaste inc.
	Facili	ity Facts
	Identification number	1978093002
	Opened, year	1994
	Facility acreage	4.91
	Wastes Received	1: 2000, 2001, 2002
	Tons per year	Tons per day (average)
2000	41,946	166
2001	0	0
2002	47,626	0
Active, but waste rece	ipts unknown.	
	Insp	ections
	Facility inspected by	Illinois EPA, Des Plaines Regional Office & Will County Lan- Use Department, Waste Services Division
	Со	ntacts
Owner		Operator
Citiwaste Inc.**		Citiwaste Inc.**
808 S. Joliet St.		808 S. Joliet St.
Joliet, IL 60434		Joliet, IL 60434
2 815-723-3200		☎ 815-723-3200
	ed Waste Industries Inc., 15880 N. Greer e: 13832 S. Kostner, Crestwood, IL 604	nway-Hayden Loop, Suite 100, Scottsdale, AZ 85260 * 480-627-45 * 708-824-3060

County	7 Cook
Municipality	7 Chicago
Location	2464 S. Laflin St.
Location 2	312-491-1154
Hours of operation	
Wastes accepted	Municipal, recyclables
Tipping fee	
Owner	
Operator	United Transfer Inc.
ited Transfer	
Fa	cility Facts
Identification numbe	r 0316310003
Opened, yea	r 1984
Facility acreage	e 1.25
Wastes Recei	ved: 2000, 2001, 2002
Tons per year	Tons per day (average)
0	0
0	0

Department of Environment

Inspections

	Contacts
Owner	Operator

Facility inspected by

American Disposal Transfer Services**
745 McClintoch Dr., Suite 230
Burr Ridge, IL 60521

2 708-449-1250

United Transfer Inc. Javier Descoto

1919 S. Blue Island Ave., 2nd Floor

Illinois EPA, Des Plaines Regional Office & Chicago

Chicago, IL 60608 **☎** 312-491-1154

**A subsidiary of Allied Waste Industries Inc., 15880 N. Greenway-Hayden Loop, Suite 100, Scottsdale, AZ $\,85260*480-627-2700.$ Regional Office: $\,13832$ S. Kostner, Crestwood, IL $\,60445*708-824-3060$

ity Cook ity Elgin on 1320 Spaulding Road 847-931-2900 on Mon Fri.: 7 a.m 5 p.m. ted Landscape waste fee Per cubic yard ter Midwest Compost LLC for Midwest Compost LLC Sacility Facts ber 0314385091 tear 2001* tige 5.1
847-931-2900 on Mon Fri.: 7 a.m 5 p.m. ted Landscape waste ee Per cubic yard ter Midwest Compost LLC for Midwest Compost LLC Facility Facts ber 0314385091 ear 2001*
on Mon Fri.: 7 a.m 5 p.m. ted Landscape waste Per cubic yard ter Midwest Compost LLC tor Midwest Compost LLC Facility Facts ber 0314385091 ear 2001*
Landscape waste See Per cubic yard Midwest Compost LLC Sor Midwest Compost LLC Cacility Facts Deer 0314385091 Dear 2001*
Per cubic yard Midwest Compost LLC Facility Facts Deer 0314385091 Dear 2001*
rer Midwest Compost LLC for Midwest Compost LLC Facility Facts ber 0314385091 ear 2001*
Facility Facts ber 0314385091 ear 2001*
Cacility Facts ber 0314385091 ear 2001*
ber 0314385091 ear 2001*
ear 2001*
ge 5.1
eived: 2000, 2001, 2002
Tons per day (average)
0
0
0
Inspections
by Illinois EPA, Des Plaines Regional Office
Contacts
Operator
MIL (C.) (H.C.
Midwest Compost LLC
Charles J. Murphy
1320 Spaulding Road Elgin, IL 60120
☎ 847-931-2900

	County	Cook
	Municipality	
	Location	5
	Location 🖀	312-225-6774
	Hours of operation	24 hours per day
	Wastes accepted	Municipal, C & D debris
	Tipping fee	N/A
	Owner	Allied Waste North America Inc.**
	Operator	Allied Waste Transportation Inc.**
KA Loop Tr	ansfer - Laflin	
	Fac	cility Facts
	Identification number	0316310014
	Opened, year	1989
	Facility acreage	5.6
	Wastes Receiv	ved: 2000, 2001, 2002
	Tons per year	Tons per day (average)
2000	0	0
2001	0	0
2002	396,000	1,500
	Ir	spections
		эрссионо
	Facility inspected by	Illinois EPA, Des Plaines Regional Office & Chicago Department of Environment

$\boldsymbol{\alpha}$		4
	nt	acts
\sim	,,,,,,,,,,,,,,,,,,,,,,,,,,,,,,,,,,,,,,,	ucio

Owner	Operator

Allied Waste North America Inc.**
James Lanenga
2400 S. Loomis St.

Chicago, IL 60608 **☎** 312-492-0014 Allied Waste Transportation Inc.**

James Lanenga 2400 S. Loomis St. Chicago, IL 60608 ■ 312-492-0014

**A subsidiary of Allied Waste Industries Inc., 15880 N. Greenway-Hayden Loop, Suite 100, Scottsdale, AZ $\,85260*480-627-2700.$ Regional Office: $\,13832$ S. Kostner, Crestwood, IL $\,60445*708-824-3060$

Municipality Des Plaines Location 1420 Miner St. Location	Municipality Des Plaines	County	Cook
Location	Location	Municipality	Des Plaines
Hours of operation Wastes accepted Leaves, Woodchips, Clean Construction or Demolition Debri	Hours of operation Wastes accepted Leaves, Woodchips, Clean Construction or Demolition Del Tipping fee N/A		
Wastes accepted Leaves, Woodchips, Clean Construction or Demolition Debri Tipping fee N/A	Wastes accepted Leaves, Woodchips, Clean Construction or Demolition Del Tipping fee N/A		
Tipping fee N/A Owner City of Des Plaines, City Hall Operator City of Des Plaines, Public Works	Tipping fee		Mon Fri.: 7 a.m 6 p.m.; (April - December)
Owner City of Des Plaines, City Hall	Owner City of Des Plaines, City Hall Operator City of Des Plaines, Public Works Maximum amounts 2,000 cu. yds. concrete & clean asphalt, 6,000 cu. yds. of dirt/sand, 10,000 cu. yds. leaves. Facility Facts Identification number 0310630073 Opened, year 1994 Facility acreage <1 Wastes Received: 2000, 2001, 2002 Tons per vear Tons per day (average) 2000 0 0 2001 3,303 120 3,461 0 0 Average tons per day is unknown. Inspections Facility inspected by Illinois EPA, Des Plaines Regional Office Contacts Owner Operator City of Des Plaines, City Hall City of Des Plaines, Public Works Christine Wolski Christine Wolski 268 Plaines, IL 60016 1111 Joseph Schwab Road Des Plaines, IL 60016		-
Operator City of Des Plaines, Public Works	Operator City of Des Plaines, Public Works		
Identification number 0310630073	Identification number 0310630073 1994		
Identification number 0310630073 1994	Identification number 0310630073 1994	Maximum amounts 2,000 cu. yds. concrete & clean asphalt, 6,	,000 cu. yds. of dirt/sand, 10,000 cu. yds. leaves.
Opened, year 1994	Opened, year 1994	Facili	ity Facts
Wastes Received: 2000, 2001, 2002 Tons per year Tons per day (average)	Facility acreage		
Wastes Received: 2000, 2001, 2002 Tons per year Tons per day (average)	Tons per year Tons per day (average)		
Tons per year Tons per day (average)	Tons per year Tons per day (average)	Facility acreage	<1
Tons per year Tons per day (average)	Tons per year Tons per day (average)	W / D	1 2000 2001 2002
2000 0 0 0 2001 3,303 120 2002 3,461 0 Average tons per day is unknown. Inspections	2000 0 0 0 2001 3,303 120 2002 3,461 0 Average tons per day is unknown. Inspections		
2001 3,303 120 2002 3,461 0 Average tons per day is unknown. Inspections Facility inspected by Illinois EPA, Des Plaines Regional Office Contacts Owner Operator City of Des Plaines, City Hall City of Des Plaines, Public Works 1420 Miner St. Christine Wolski 1120 Contacts City of Des Plaines, Public Works Christine Wolski 1111 Joseph Schwab Road Des Plaines, IL 60016	2001 3,303 120 2002 3,461 0 Average tons per day is unknown. Inspections Facility inspected by Illinois EPA, Des Plaines Regional Office Contacts Owner Operator City of Des Plaines, City Hall City of Des Plaines, Public Works 1420 Miner St. Christine Wolski 1120 120 120 120 120 120 120 120 120 120	1 ons per year	<u> </u>
Tacility inspected by Illinois EPA, Des Plaines Regional Office Contacts Owner City of Des Plaines, City Hall 1420 Miner St. Des Plaines, IL 60016 847-391-5300 Owner 0 City of Des Plaines, IL 60016 1111 Joseph Schwab Road Des Plaines, IL 60016	Tacility inspected by Illinois EPA, Des Plaines Regional Office Contacts Owner Operator City of Des Plaines, City Hall 1420 Miner St. Christine Wolski Des Plaines, IL 60016 847-391-5300 Overage tons per day is unknown. Inspections Illinois EPA, Des Plaines Regional Office Contacts Contacts Christine Wolski 1111 Joseph Schwab Road Des Plaines, IL 60016	2000 0	0
Average tons per day is unknown. Inspections Facility inspected by Illinois EPA, Des Plaines Regional Office Contacts Owner Operator City of Des Plaines, City Hall City of Des Plaines, Public Works (420 Miner St. Christine Wolski Des Plaines, IL 60016 1111 Joseph Schwab Road E 847-391-5300 Des Plaines, IL 60016	Average tons per day is unknown. Inspections Facility inspected by Illinois EPA, Des Plaines Regional Office Contacts Owner Operator City of Des Plaines, City Hall City of Des Plaines, Public Works (1420 Miner St. Christine Wolski Des Plaines, IL 60016 1111 Joseph Schwab Road Des Plaines, IL 60016 Des Plaines, IL 60016	2001 3,303	120
Inspections Facility inspected by Illinois EPA, Des Plaines Regional Office Contacts Owner Operator City of Des Plaines, City Hall City of Des Plaines, Public Works (A20 Miner St. Christine Wolski Des Plaines, IL 60016 1111 Joseph Schwab Road Des Plaines, IL 60016	Inspections Facility inspected by Illinois EPA, Des Plaines Regional Office Contacts Owner Operator City of Des Plaines, City Hall City of Des Plaines, Public Works (A20 Miner St. Christine Wolski (Des Plaines, IL 60016 1111 Joseph Schwab Road (Des Plaines, IL 60016 Des Plaines, IL 60016 Contacts)	2002 3,461	0
Facility inspected by Illinois EPA, Des Plaines Regional Office Contacts Owner Operator City of Des Plaines, City Hall 1420 Miner St. Christine Wolski Des Plaines, IL 60016 1111 Joseph Schwab Road Des Plaines, IL 60016	Facility inspected by Illinois EPA, Des Plaines Regional Office Contacts Owner Operator City of Des Plaines, City Hall 1420 Miner St. Christine Wolski Des Plaines, IL 60016 1111 Joseph Schwab Road Des Plaines, IL 60016	Average tons per day is unknown.	
Facility inspected by Illinois EPA, Des Plaines Regional Office Contacts Owner Operator City of Des Plaines, City Hall 1420 Miner St. Christine Wolski Des Plaines, IL 60016 1111 Joseph Schwab Road Des Plaines, IL 60016	Facility inspected by Illinois EPA, Des Plaines Regional Office Contacts Owner Operator City of Des Plaines, City Hall 1420 Miner St. Christine Wolski Des Plaines, IL 60016 1111 Joseph Schwab Road Des Plaines, IL 60016	Insp	ections
Contacts Owner Operator City of Des Plaines, City Hall City of Des Plaines, Public Works 1420 Miner St. Christine Wolski Des Plaines, IL 60016 1111 Joseph Schwab Road 2 847-391-5300 Des Plaines, IL 60016	Contacts Owner Operator City of Des Plaines, City Hall City of Des Plaines, Public Works 1420 Miner St. Christine Wolski Des Plaines, IL 60016 1111 Joseph Schwab Road 2 847-391-5300 Des Plaines, IL 60016		
OwnerOperatorCity of Des Plaines, City HallCity of Des Plaines, Public Works1420 Miner St.Christine WolskiDes Plaines, IL 600161111 Joseph Schwab Road☎ 847-391-5300Des Plaines, IL 60016	OwnerOperatorCity of Des Plaines, City HallCity of Des Plaines, Public Works1420 Miner St.Christine WolskiDes Plaines, IL 600161111 Joseph Schwab Road☎ 847-391-5300Des Plaines, IL 60016	Facility inspected by	Illinois EPA, Des Plaines Regional Office
Owner Operator City of Des Plaines, City Hall City of Des Plaines, Public Works 1420 Miner St. Christine Wolski Des Plaines, IL 60016 1111 Joseph Schwab Road 847-391-5300 Des Plaines, IL 60016	Owner Operator City of Des Plaines, City Hall City of Des Plaines, Public Works 1420 Miner St. Christine Wolski Des Plaines, IL 60016 1111 Joseph Schwab Road 847-391-5300 Des Plaines, IL 60016	Co	ntacts
1420 Miner St.Christine WolskiDes Plaines, IL 600161111 Joseph Schwab Road☎ 847-391-5300Des Plaines, IL 60016	1420 Miner St.Christine WolskiDes Plaines, IL 600161111 Joseph Schwab Road☎ 847-391-5300Des Plaines, IL 60016		
1420 Miner St.Christine WolskiDes Plaines, IL 600161111 Joseph Schwab Road№ 847-391-5300Des Plaines, IL 60016	1420 Miner St.Christine WolskiDes Plaines, IL 600161111 Joseph Schwab Road№ 847-391-5300Des Plaines, IL 60016		City of Dos Blaines Public Works
Des Plaines, IL 60016 1111 Joseph Schwab Road 2 847-391-5300 Des Plaines, IL 60016	Des Plaines, IL 60016 1111 Joseph Schwab Road	City of Dog Plaines City Hall	•
≅ 847-391-5300 Des Plaines, IL 60016	≅ 847-391-5300 Des Plaines, IL 60016		Christina Wolski
\$ 8/7_301_5/6/1/8/7_301_5650	☎ 847-391-5464/847-391-5650	1420 Miner St.	
■ 047-371-3404/047-371-3030		1420 Miner St. Des Plaines, IL 60016	1111 Joseph Schwab Road
		1420 Miner St. Des Plaines, IL 60016	1111 Joseph Schwab Road Des Plaines, IL 60016
		1420 Miner St. Des Plaines, IL 60016	1111 Joseph Schwab Road Des Plaines, IL 60016
		1420 Miner St. Des Plaines, IL 60016	1111 Joseph Schwab Road Des Plaines, IL 60016
		1420 Miner St. Des Plaines, IL 60016	1111 Joseph Schwab Road Des Plaines, IL 60016
		1420 Miner St. Des Plaines, IL 60016	1111 Joseph Schwab Road Des Plaines, IL 60016
		1420 Miner St. Des Plaines, IL 60016	1111 Joseph Schwab Road Des Plaines, IL 60016
		1420 Miner St. Des Plaines, IL 60016	1111 Joseph Schwab Road Des Plaines, IL 60016
		1420 Miner St. Des Plaines, IL 60016	1111 Joseph Schwab Road Des Plaines, IL 60016
		1420 Miner St. Des Plaines, IL 60016	1111 Joseph Schwab Road Des Plaines, IL 60016
		1420 Miner St. Des Plaines, IL 60016	1111 Joseph Schwab Road Des Plaines, IL 60016
		1420 Miner St. Des Plaines, IL 60016	1111 Joseph Schwab Road Des Plaines, IL 60016

	County	Lake
	Municipality	Lake Bluff
	Location	30088 N. Skokie Hwy.
	Location 2	N/A
	Hours of operation	Mon Sat. 7:45 a.m 4 p.m.; Sat.: 7:45 a.m 1 p.m.
	Wastes accepted	Landscape Waste only N/A
	Tipping fee Owner	Scott Byron & Co.
	Operator	DK Recycling Systems Inc.**
Amount accepted not to	exceed 1,200 cu yds per day.	DR Recycling Bysteins Inc.
•		ty Facts
	Identification number	0970750009
	Opened, year	2002*
	Facility acreage	1.51
Permitted to operate 10	0-1-02.	
	Wastes Received	1: 2000, 2001, 2002
	Tons per year	Tons per day (average)
2000	0	0
2001	0	0
2002	0	0
Active, but amount of w	vaste accepted is unknown.	
	Insp	ections
	Facility inspected by	Illinois EPA, Des Plaines Regional Office and Lake County Health Dept.
	0.	A. A.
Owner	Col	ntacts Operator
		_
Scott Byron & Co.		DK Recycling Systems Inc.**
Scott Byron		Thomas Scheidt
80088 N. Skokie Hwy.		P.O. Box 412
Lake Bluff, IL 60044		Lake Bluff, IL 60044 ☎ 847-234-5499
_		■ 0+1 23T-3T//
*New operator as of M	Iav 1, 2003 is DK Organics LLC, 725 N	Skokie Hwy., Lake Bluff, IL 60044 * 847-234-5499.
	, ,	

DuKane Transfer Facility (Active) County DuPage **Municipality** West Chicago Location East of Powis Road, South of North Ave. 630-587-5672 Location 2 Hours of operation Mon. - Fri.: 5 a.m. - 5 p.m. Wastes accepted Municipal Tipping fee N/A Owner Groot Industries Inc. Operator Crown Recycling & Waste Services Inc. New Owner/Operator 3-1-00. **Facility Facts Identification number** 0430905819 Opened, year 1999 Facility acreage 6.3 Permit to increase throughput to 3,000 tons per day approved on 3-7-02. Wastes Received: 2000, 2001, 2002 Tons per year Tons per day (average) 2000 0 0 2001 0 0 2002 0 0 Active, but waste receipts unknown. **Inspections** Facility inspected by Illinois EPA, Des Plaines Regional Office & DuPage County **Environmental Concerns Contacts** Owner Operator Groot Industries Inc. Crown Recycling & Waste Services Inc. Robert Cordell 2500 Landmeier Road Elk Grove Village, IL 60007 2500 Landmeier Road Elk Grove Village, IL 60007 **2** 887-775-1200 **2** 773-569-3011

	County	DuPage
	Municipality	West Chicago
	Location	1195 W. Washington St.
	Location 🖀	630-876-8900
	Hours of operation	Mon Fri.: 7 a.m 4 p.m.
	Wastes accepted	Landscape waste
	Tipping fee	Per cubic yard
	Owner	Midwest Compost LLC**
	Operator	Midwest Compost LLC**
New Owner/C	Operator as of Nov. 2001.	
	Facili	ty Facts
	Identification number	0430905794
	Opened, year	1996
	Facility acreage	1
	Wastes Received	1: 2000, 2001, 2002
	Tons per year	Tons per day (average)
2000	0	0
2001	0	0
2002	0	0
Active, but wa	aste receipts unknown.	
	Insp	ections
	Facility inspected by	Illinois EPA, Des Plaines Regional Office & DuPage County Environmental Concerns

Contacts

Owner

Midwest Compost LLC**
Charles J. Murphy
1195 W. Washington St.
West Chicago, IL 60185
☎ 630-876-8900

Operator

Midwest Compost LLC**
Charles Murphy
1195 W. Washington St.
West Chicago, IL 60185
☎ 630-876-8900

^{**}New owner and operator effective Nov. 2001

	County Municipality Location Location Hours of operation Wastes accepted Tipping fee Owner	Will Bolingbrook 449 Murphy Road 630-898-3333 Mon Sat.: 7:30 a.m 4:30 p.m. Landscape waste (only)
	Location Location Hours of operation Wastes accepted Tipping fee	449 Murphy Road 630-898-3333 Mon Sat.: 7:30 a.m 4:30 p.m. Landscape waste (only)
	Location Thours of operation Wastes accepted Tipping fee	630-898-3333 Mon Sat.: 7:30 a.m 4:30 p.m. Landscape waste (only)
	Wastes accepted Tipping fee	Landscape waste (only)
	Wastes accepted Tipping fee	Landscape waste (only)
	Owner	N/A
		Joan Tameling
	Operator	E.C. Rizzi & Assoc. Inc.
	Facili	ity Foots
		ity Facts
	Identification number	1974155082
	Opened, year	1997
	Facility acreage	3.3
	Wastes Deseived	1: 2000, 2001, 2002
Tor	is per year	
	<u>s per year</u>	Tons per any (nverage)
2000	0	0
2001	0	0
2002	0	0
Active, but waste receipts unl	known.	
	Insp	ections
	Facility inspected by	Illinois EPA, Des Plaines Regional Office & Will County Land
		Use Department, Waste Services Division
	Co	ntacts
Owner		Operator
Joan Tameling		E.C. Rizzi & Assoc. Inc.
7500 S. Madison St.		
Willowbrook, IL 60521		31 W. 310 Schoger Drive Naperville, IL 60564
≈ 630-323-7171		₹ 630-898-3333
		,,

	County	Lake
	Municipality	North Chicago
	Location	N/A
	Location 🖀	N/A
	Hours of operation	N/A
	Wastes accepted	Special Waste (liquids) & non-special waste
	Tipping fee	N/A
	Owner	EMCO Chemical Distributors Inc.
Certified closed 10-4-02.	Operator	EMCO Chemical Distributors Inc.
Certified Closed 10-4-02.	Facili	tv. Foots
	Facili	ity Facts
	Identification number	0971255088
	Opened, year	1998
	Facility acreage	N/A
	Wastes Received	1: 2000, 2001, 2002
Tons per y	vear	Tons per day (average)
0		0
2001 0		0
2002 0		0
Amounts not reported before publica	tion.	
	Insp	ections
	Facility inspected by	Illinois EPA, Des Plaines Regional Office & Lake County
		Health Dept.
	Co	ntacts
Owner		Operator
IMGO CL ID: . I I		EMCO CL. ' ID' ('I)
EMCO Chemical Distributors Inc.		EMCO Chemical Distributors Inc.
erry Fabian		Jerry Fabian
9114 58th Place, Ste. 900		9114 58th Place, Ste. 900
Kenosha, WI 53144		Kenosha, WI 53144 ☎ 262-658-4000
2 62-658-4000		

	County	Cook
	Munici pality	Glencoe
	Location	675 Village Court
	Location 🖀	847-835-4111
	Hours of operation	Mon Sat. 6 a.m - 6 p.m.
	Wastes accepted	Landscape Waste N/A
	Tipping fee Owner	Village of Glencoe, Public Works Dept.
	Operator	Village of Glencoe, Public Works Dept.
	ориши	Things of Gienese, Tueste Works Dept.
	Facili	ty Facts
Id	lentification number	0310995024
	Opened, year	2002
	Facility acreage	2.5
Permitted to operate on 9-26-02.		
	Wastes Received	1: 2000, 2001, 2002
Tons per year	<u>r </u>	Tons per day (average)
2000 0		0
2001 0		0
2002		0
Active, but waste receipts unknown.		
, 1	Insp	ections
	F	
	Facility inspected by	Illinois EPA, Des Plaines Regional Office
	Co	ntacts
Owner		Operator
Village of Glencoe, Public Works Dep	,	Village of Glencoe, Public Works Dept.
David C. Mau		David C. Mau
575 Village Court		675 Village Court
		Glencoe, IL 60022
Glencoe, IL 60022		

	County Municipality Location Location Is of operation Vastes accepted Tipping fee Owner Operator	Cook Chicago 4626 W. 42nd St. N/A 24 hrs/day Municipal, recyclables, C & D debris N/A LaSalle National Bank** Gonzales Construction Co.
	Location Location ars of operation Vastes accepted Tipping fee Owner	4626 W. 42nd St. N/A 24 hrs/day Municipal, recyclables, C & D debris N/A LaSalle National Bank**
	Vastes accepted Tipping fee Owner	24 hrs/day Municipal, recyclables, C & D debris N/A LaSalle National Bank**
	Vastes accepted Tipping fee Owner	Municipal, recyclables, C & D debris N/A LaSalle National Bank**
	Vastes accepted Tipping fee Owner	Municipal, recyclables, C & D debris N/A LaSalle National Bank**
	Owner	LaSalle National Bank**
	Operator	Gonzales Construction Co.
	Facilit	ty Facts
Idonti	fication number	0316585166
Identi		UD*
	Opened, year Facility acreage	2.24
Development permit issued 12-30-99, perm		
	_	: 2000, 2001, 2002
Tons per year		Tons per day (average)
0		0
2001 0		0
002		0
Faci	lity inspected by	Illinois EPA, Des Plaines Regional Office & Chicago Department of Environment
	Cor	ntacts
Owner	Con	Operator
		_
LaSalle National Bank**		Gonzales Construction Co.
135 LaSalle St., Suite 1840		Alphonse Gonzales
Chicago, IL 60603		3725 S. Maplewood
		Chicago, IL 60632
3 12-904-2000		
3 12-904-2000		☎ N/A
**Trust #'s 10-36658-09 and 26-8457-00		

Great Lakes Disposal Services Transfer Station (Inactive) County Cook Municipality Blue Island Location 13546 S. Western Ave. 708-388-9999 Location 2 Hours of operation Mon. - Sat.: 6 a.m. - 6 p.m. Wastes accepted Municipal, recyclables Tipping fee N/A Owner Great Lakes Disposal Inc.** Operator Great Lakes Disposal Inc.** Inactive in 2001 & 2002. **Facility Facts Identification number** 0310240028 Opened, year 1991 Facility acreage N/A Wastes Received: 2000, 2001, 2002

	Trustes Reed	2000, 2001, 2002
	Tons per year	Tons per day (average)
2000	0	0
2001	0	0
2002	0	0

Inspections

Facility inspected by Illinois EPA, Des Plaines Regional Office

Operator

Contacts

Owner

Great Lakes Disposal Inc.**
13546 S. Western Ave.
Blue Island, IL 60406
708-388-9999

Great Lakes Disposal Inc.**
13546 S. Western Ave.
Blue Island, IL 60406
708-388-9999

**A subsidiary of Allied Waste Industries Inc., 15880 N. Greenway-Hayden Loop, Suite 100, Scottsdale, AZ 85260 * 480-627-2700. Regional Office: 13832 S. Kostner, Crestwood, IL 60445 * 708-824-3060

County	Cook
Municipality	
Location	
Location Table	708-385-8252
Hours of operation	N/A
Wastes accepted	
Tipping fee	
Owner	
Operator	Allied Waste Industries (Midwest) Inc.**
Fac	cility Facts
Identification number	0310240006
Opened, year	• 1981 - 2000*
Facility acreage	N/A
*Certified closed under new operators on 11-15-00.	
Wastes Receiv	ved: 2000, 2001, 2002
Tons per year	Tons per day (average)
2000 0	0
2001 0	0
2002 0	0
In	spections
Facility inspected by	Illinois EPA, Des Plaines Regional Office
(Contacts
Owner	Operator
Illinois Development Corporation	Allied Waste Industries (Midwest) Inc.**
3100 W. Wireton Road	3100 W. Wireton Road
Blue Island, IL 60406	Blue Island, IL 60406
	2 773-978-7800

County	Cook
Municipality	Crestwood
Location	4330 W. 137th Place
Location 🖀	708-389-6389
Hours of operation	Mon Fri.: 5 a.m 10 p.m.; Sat.: 5 a.m 3 p.m
Wastes accepted	Municipal, landscape waste, recyclables
Tipping fee	\$52/ton
Owner	Allied Waste Transportation Inc.**
Operator	Groen Waste Services
Facili	ty Facts
Identification number	0310600001
Opened, year	1981
Facility acreage	3.04

	Wastes Received:	2000, 2001, 2002
T		T1

	Tons per year	Tons per day (average)
2000	165,397	528
2001	368,561	1,445
2002	343,774	1,307

Facility inspected by Illinois EPA, Des Plaines Regional Office

Operator

Contacts

Allied Waste Transportation Inc.**

Groen Waste Services

13832 S. Kostner

Crestwood, IL 60445

708-824-3060

Groen Waste Services

Zaied Aballah

13701 S. Kostner Ave.

Crestwood, IL 60445

Owner

₹ 708-385-8252

**A subsidiary of Allied Waste Industries Inc., 15880 N. Greenway-Hayden Loop, Suite 100, Scottsdale, AZ 85260 * 480-627-2700. Regional Office: 13832 S. Kostner, Crestwood, IL 60445 * 708-824-3060

Municip Locatio Hours of opera Wastes acco Tippin Or Opera Identification nu Opened, Facility acr	ation 6747 N. Elmhurst Road n 773-242-1977 ation Mon.: 12:00 a.m Sun: 12:00 a.m. epted Municipal, C & D debris g fee N/A wner Groot Industries Inc. rator Groot Industries Inc. Facility Facts mber 0316760001 year 1983
Location Location Hours of operation Wastes according Tippin Or Operation Identification nu Opened, Facility acr	ation 6747 N. Elmhurst Road n 773-242-1977 ation Mon.: 12:00 a.m Sun: 12:00 a.m. epted Municipal, C & D debris g fee N/A wner Groot Industries Inc. rator Groot Industries Inc. Facility Facts mber 0316760001 year 1983
Locatio Hours of opers Wastes acce Tippin Or Oper Identification nu Opened, Facility acr	773-242-1977 ation Mon.: 12:00 a.m Sun: 12:00 a.m. Epted Municipal, C & D debris g fee N/A wner Groot Industries Inc. rator Groot Industries Inc. Facility Facts mber 0316760001 year 1983
Wastes acco Tippin Or Oper Identification nu Opened, Facility acr	epted Municipal, C & D debris g fee N/A wner Groot Industries Inc. rator Groot Industries Inc. Facility Facts mber 0316760001 year 1983
Tippin O' Oper Identification nu Opened, Facility acr	g fee N/A wner Groot Industries Inc. rator Groot Industries Inc. Facility Facts mber 0316760001 year 1983
Oper Oper Identification nu Opened, Facility acr	wner Groot Industries Inc. rator Groot Industries Inc. Facility Facts mber 0316760001 year 1983
Oper Identification nu Opened, Facility acr	Facility Facts mber 0316760001 year 1983
Identification nu Opened, Facility acı	Facility Facts mber 0316760001 year 1983
Opened, Facility acı	mber 0316760001 year 1983
Opened, Facility acı	mber 0316760001 year 1983
Opened, Facility acı	year 1983
Facility act	
	reage 6
	- The state of the
Wastes Re	eceived: 2000, 2001, 2002
Tons per year	Tons per day (average)
2000 492,639	1,888
2001 458,888	1,765
2002 484,217	1,862
Facility inspects	Inspections ed by Illinois EPA, Des Plaines Regional Office & Chicago
	Department of Environment
	Contacts
Owner	Operator
Groot Industries Inc.	Groot Industries Inc.
Robert Cordell	Robert Cordell
2500 Landmeier Road	2500 Landmeier Road
Elk Grove Village, IL 60007	Elk Grove Village, IL 60007
2 773-569-3011	2 773-569-3011

	County	Cook
	Municipality	McCook
	Location	8475 W. 53rd St.
	Location 🕿	708-485-0900
	Hours of operation	Mon Sat.: 24 hours/day (with 1 hour for cleanup)
	Wastes accepted	Municipal, landscape waste, recyclables
	Tipping fee	N/A
	Owner	Groot Industries Inc.
	Operator	Groot Industries Inc.
	Facili	ity Facts
	Identification number	0311740016
-	Opened, year	1988
	Facility acreage	4.9
	Wastes Deseived	1: 2000, 2001, 2002
	Tons per year	Tons per day (average)
000	143,769	553
01	0	0
02	0	0
ctive, but waste rece	eipts unknown.	
	Insp	ections
	Facility inspected by	Illinois EPA, Des Plaines Regional Office
	Co.	ntacts
wner		Operator
		Groot Industries Inc.
root Industries Inc.		Robert Cordell
root Industries Inc.		Robert Corden
obert Cordell		2500 Landmeier Road

Wastes Received: 2000, 2001, 2002 Tons per year Tons per day (average) 0 0 0 0 1 0 0 2 0 0 2 0 0 3 0 3 0 5 0 6 0 0 6 0 0 7 0 8 0 0 9 0 9 0 0 9 0 9 0 0 1 0	Municipality Harvey 298 E. 152nd St.	Municipality Harvey Location 298 E. 152nd St.	Municipality Harvey 298 E. 152nd St.	verage)
Location	Location	Location	Location	verage)
Hours of operation Wastes accepted C & D Debris & Landscape Waste	Hours of operation Wastes accepted C & D Debris & Landscape Waste	Hours of operation Wastes accepted C & D Debris & Landscape Waste	Hours of operation Wastes accepted C & D Debris & Landscape Wastes accepted Debris & Landscape Wastes accepted Tipping fee N/A Owner J & L Enterprises Operator J & L Enterprises Facility Facts Identification number 0311110039 Opened, year 2002 Facility acreage 1/2 Initted to operate 3-26-02. Wastes Received: 2000, 2001, 2002 Tons per year Tons per day (accepted) Operator Operato	verage)
Wastes accepted C & D Debris & Landscape Waste	Wastes accepted C & D Debris & Landscape Waste	Wastes accepted C & D Debris & Landscape Waste Tipping fee N/A	Wastes accepted Tipping fee N/A Owner J & L Enterprises Operator J & L Enterprises Facility Facts Identification number Opened, year Opened, year Tacility acreage Opened 3-26-02. Wastes Received: 2000, 2001, 2002 Tons per year Tons per day (average) Opened ove, but waste receipts unknown. Inspections	verage)
Tipping fee	Tipping fee N/A Owner J & L Enterprises Operator J & L Enterprises Facility Facts Identification number 0311110039 Opened, year 2002 Facility acreage 1/2 mitted to operate 3-26-02. Wastes Received: 2000, 2001, 2002 Tons per year 00 Tons per year Tons per day (average) O 0 0 0 0 1 0 0 2 0 0 ive, but waste receipts unknown. Inspections Facility inspected by Illinois EPA, Des Plaines Regional Office Contacts ner Operator L Enterprises is Meneghin E. 152nd St.; P. O. Box 2308 vey, IL 60426 Harvey, IL 60426 Harvey, IL 60426	Tipping fee N/A Owner J & L Enterprises Operator J & L Enterprises Facility Facts Identification number 0311110039 Opened, year 2002 Facility acreage 1/2 mitted to operate 3-26-02. Wastes Received: 2000, 2001, 2002 Tons per year Tons per day (average) O O O O O O O O O O O O O O O O O O O	Tipping fee	verage)
Table J & L Enterprises	Owner J & L Enterprises	Owner J & L Enterprises Operator J & L Enterprises Facility Facts Identification number Opened, year 2002	Owner J & L Enterprises	-
Tacility Facts Identification number O311110039 Opened, year 2002	Tacility Facts	Facility Facts Identification number 0311110039 Opened, year 2002 Facility acreage 1/2 mitted to operate 3-26-02. Wastes Received: 2000, 2001, 2002 Tons per year Tons per day (average) O	Facility Facts Identification number 0311110039 Opened, year 2002 Facility acreage 1/2 mitted to operate 3-26-02. Wastes Received: 2000, 2001, 2002 Tons per year Tons per day (argument) 1	-
Facility Facts Identification number O311110039 Opened, year 2002	Facility Facts Identification number O311110039 Opened, year 2002	Facility Facts Identification number O311110039 Opened, year 2002	Facility Facts Identification number 0311110039 Opened, year 2002 Facility acreage 1/2 opened	-
Identification number 0311110039 Opened, year 2002	Identification number 0311110039	Identification number O311110039 Opened, year 2002 Facility acreage I/2 I/2 Imitted to operate 3-26-02. Wastes Received: 2000, 2001, 2002 Tons per year Tons per day (average) O	Identification number 0311110039 Opened, year 2002 Facility acreage 1/2 mitted to operate 3-26-02. Wastes Received: 2000, 2001, 2002 Tons per year Tons per day (av.) 1	-
Opened, year 2002	Opened, year 2002	Opened, year 2002	Opened, year 2002	-
Facility acreage 1/2 Wastes Received: 2000, 2001, 2002	Facility acreage 1/2 Wastes Received: 2000, 2001, 2002	Facility acreage 1/2 Wastes Received: 2000, 2001, 2002 Tons per year Tons per day (average) 0 0 0 0 0 1 0 0 2 0 0 2 0 0 2 0 0 3 0 4 0 0 5 0 5 0 6 0 6 0 0 7 0 8 0 0 8	Facility acreage 1/2	-
Wastes Received: 2000, 2001, 2002 Tons per year Tons per day (average) 0 0 0 0 1 0 0 2 0 0 ve, but waste receipts unknown. Inspections Facility inspected by Illinois EPA, Des Plaines Regional Office Contacts ner Operator L Enterprises is Meneghin E. 152nd St.; P. O. Box 2308 vey, IL 60426 Harvey, IL 60426 Tons per day (average) Onto Onto Onto Onto Onto Onto Onto Onto	Wastes Received: 2000, 2001, 2002 Tons per year Tons per day (average) 0 0 0 0 0 0 0 0 0 0 0 0 0 0 0 0 0 0 0	Wastes Received: 2000, 2001, 2002 Tons per year Tons per day (average) 0 0 0 0 1 0 2 0 0 ive, but waste receipts unknown. Inspections Facility inspected by Illinois EPA, Des Plaines Regional Office Contacts Therefore L Enterprises Lis Meneghin E. 152nd St.; P. O. Box 2308 Evey, IL 60426 Harvey, IL 60426 L Tons per day (average) Tons per day (average) Inspections Operator Usual St. (a) St. (b) St. (a) St. (b) St. (a) St. (b) St. (b) St. (c) St	Wastes Received: 2000, 2001, 2002 Tons per year Tons per day (ar 00	-
Wastes Received: 2000, 2001, 2002 Tons per year Tons per day (average) 0 0 0 0 1 0 0 2 0 0 2 0 0 3 0 5 0 6 0 6 0 7 0 8 0 0 9 0 9 0 9 0 9 0 9 0 9 0 9 0 9 0 9 0	Wastes Received: 2000, 2001, 2002 Tons per year Tons per day (average) 0 0 0 0 1 0 0 2 0 0 ive, but waste receipts unknown. Inspections Facility inspected by Illinois EPA, Des Plaines Regional Office Contacts There Use the properties of the	Wastes Received: 2000, 2001, 2002 Tons per year Tons per day (average) 0 0 0 0 1 0 0 2 0 0 ive, but waste receipts unknown. Inspections Facility inspected by Illinois EPA, Des Plaines Regional Office Contacts There Under the property of the proper	Wastes Received: 2000, 2001, 2002 Tons per year Tons per day (ar 100	-
Tons per year Tons per day (average) Tons per day (average) O O O O O O O O O O O O O	Tons per year Tons per day (average) Tons per day (average) O O O O O D O O O O O D O O	Tons per year O O O O O O O O O O O O O O O O O O O	Tons per year O O O O O O O O O O O O O O O O O O O	-
1 0 0 0 1 0 0 2 0 0 2 0 0 3 0 5 0 0 5 0 0 5 0 0 5 0 0 5 0 0 5 0 0 5 0 0 6 0 0	Tacility inspected by Contacts Contacts L Enterprises is Meneghin E. L. 152nd St.; P. O. Box 2308 vey, IL 60426 D 0 Contacts Contacts J & L Enterprises Louis Meneghin 298 E. 152nd St.; P.O. Box 2308 vey, IL 60426	Contacts Facility inspected by Illinois EPA, Des Plaines Regional Office Contacts Inspections L Enterprises List Meneghin E. 152nd St.; P. O. Box 2308 Vey, IL 60426 Regional Office 10 Contacts J & L Enterprises Louis Meneghin 298 E. 152nd St., P.O. Box 2308 Harvey, IL 60426	00 0 0 0 0 0 0 0 0 0 0 0 0 0 0 0 0 0 0	-
1 0 0 2 0 0 Ive, but waste receipts unknown. Inspections Facility inspected by Illinois EPA, Des Plaines Regional Office Contacts Operator L Enterprises is Meneghin E. 152nd St.; P. O. Box 2308 vey, IL 60426 Harvey, IL 60426	Tacility inspected by Illinois EPA, Des Plaines Regional Office Contacts Tener Coperator L Enterprises J & L Enterprises Jis Meneghin EE. 152nd St.; P. O. Box 2308 Evey, IL 60426 Descriptions Operator Jener	1 0 0 2 0 0 ive, but waste receipts unknown. Inspections Facility inspected by Illinois EPA, Des Plaines Regional Office Contacts Ther Operator L Enterprises is Meneghin E. 152nd St.; P. O. Box 2308 vey, IL 60426 Harvey, IL 60426	0 0 02 0 0 tive, but waste receipts unknown. Inspections	
Tespections Inspections Facility inspected by Illinois EPA, Des Plaines Regional Office Contacts Operator L Enterprises is Meneghin E. 152nd St.; P. O. Box 2308 vey, IL 60426 0 Illinois EPA, Des Plaines Regional Office Contacts J & L Enterprises Louis Meneghin 298 E. 152nd St., P.O. Box 2308 Harvey, IL 60426	Inspections Facility inspected by Illinois EPA, Des Plaines Regional Office Contacts Ther Operator L Enterprises Inspections J & L Enterprises Inspections J & L Enterprises Inspected by Illinois EPA, Des Plaines Regional Office Contacts Operator J & L Enterprises Inspections J & L Enterprises Inspections J & L Enterprises Inspections Operator L Enterprises Inspections Operator L Enterprises Inspections Operator L Enterprises Inspections Illinois EPA, Des Plaines Regional Office	2 0 0 ive, but waste receipts unknown. Inspections Facility inspected by Illinois EPA, Des Plaines Regional Office Contacts Neer Operator L Enterprises sis Meneghin E. 152nd St.; P. O. Box 2308 vey, IL 60426 Page 10 10 11 11 12 13 14 15 16 16 16 17 18 18 18 18 18 18 18 18 18	0 0 tive, but waste receipts unknown. Inspections	
Tespections Facility inspected by Illinois EPA, Des Plaines Regional Office Contacts Therefore Universal and the properties of the pro	Tacility inspected by Illinois EPA, Des Plaines Regional Office Contacts There Contacts L Enterprises Lis Meneghin E. 152nd St.; P. O. Box 2308 Vey, IL 60426 Illinois EPA, Des Plaines Regional Office Contacts Departor J & L Enterprises Louis Meneghin 298 E. 152nd St., P.O. Box 2308 Harvey, IL 60426	Inspections Facility inspected by Illinois EPA, Des Plaines Regional Office Contacts Therefore L Enterprises L Enterprises L Synd St.; P. O. Box 2308 Vey, IL 60426 L Inspections Illinois EPA, Des Plaines Regional Office Contacts Operator J & L Enterprises Louis Meneghin 298 E. 152nd St.; P.O. Box 2308 Harvey, IL 60426	ive, but waste receipts unknown. Inspections	
Tecility inspected by Illinois EPA, Des Plaines Regional Office Contacts Ther Operator L Enterprises Is Meneghin E. 152nd St.; P. O. Box 2308 Vey, IL 60426 Illinois EPA, Des Plaines Regional Office Contacts J & L Enterprises Louis Meneghin 298 E. 152nd St., P.O. Box 2308 Harvey, IL 60426	Tecility inspected by Illinois EPA, Des Plaines Regional Office Contacts Ther Operator L Enterprises Is Meneghin E. 152nd St.; P. O. Box 2308 Vey, IL 60426 Illinois EPA, Des Plaines Regional Office Contacts J & L Enterprises Louis Meneghin 298 E. 152nd St., P.O. Box 2308 Harvey, IL 60426	Tacility inspected by Illinois EPA, Des Plaines Regional Office Contacts Ther Uperator L Enterprises Is Meneghin Louis Meneghin E. 152nd St.; P. O. Box 2308 Vey, IL 60426 Harvey, IL 60426	Inspections	
Contacts Centacts L Enterprises is Meneghin E. 152nd St.; P. O. Box 2308 vey, IL 60426 Facility inspected by Illinois EPA, Des Plaines Regional Office Contacts J & L Enterprises Louis Meneghin 298 E. 152nd St., P.O. Box 2308 Harvey, IL 60426	Contacts IL Enterprises Lis Meneghin E. 152nd St.; P. O. Box 2308 vey, IL 60426 Facility inspected by Illinois EPA, Des Plaines Regional Office Contacts J & L Enterprises Louis Meneghin 298 E. 152nd St., P.O. Box 2308 Harvey, IL 60426	Tacility inspected by Illinois EPA, Des Plaines Regional Office Contacts Ner Uperator L Enterprises J & L Enterprises Louis Meneghin E. 152nd St.; P. O. Box 2308 Vey, IL 60426 Harvey, IL 60426		
Contacts ner Operator L Enterprises J & L Enterprises is Meneghin Louis Meneghin E. 152nd St.; P. O. Box 2308 298 E. 152nd St., P.O. Box 2308 vey, IL 60426 Harvey, IL 60426	Contacts Operator L Enterprises J & L Enterprises nis Meneghin Louis Meneghin E E. 152nd St.; P. O. Box 2308 298 E. 152nd St., P.O. Box 2308 rey, IL 60426 Harvey, IL 60426	Contacts ner Operator L Enterprises J & L Enterprises sis Meneghin Louis Meneghin E. 152nd St.; P. O. Box 2308 298 E. 152nd St., P.O. Box 2308 vey, IL 60426 Harvey, IL 60426	Facility inspected by Illinois EPA, Des Plaines Region	
Contacts ner Operator L Enterprises J & L Enterprises is Meneghin Louis Meneghin E. 152nd St.; P. O. Box 2308 298 E. 152nd St., P.O. Box 2308 vey, IL 60426 Harvey, IL 60426	Contacts Operator L Enterprises J & L Enterprises nis Meneghin Louis Meneghin E E. 152nd St.; P. O. Box 2308 298 E. 152nd St., P.O. Box 2308 rey, IL 60426 Harvey, IL 60426	Contacts ner Operator L Enterprises J & L Enterprises sis Meneghin Louis Meneghin E. 152nd St.; P. O. Box 2308 298 E. 152nd St., P.O. Box 2308 vey, IL 60426 Harvey, IL 60426	V 1 V	onal Office
Description Operator L Enterprises J & L Enterprises is Meneghin Louis Meneghin E. 152nd St.; P. O. Box 2308 298 E. 152nd St., P.O. Box 2308 vey, IL 60426 Harvey, IL 60426	Coner Operator L Enterprises J & L Enterprises uis Meneghin Louis Meneghin E E. 152nd St.; P. O. Box 2308 298 E. 152nd St., P.O. Box 2308 vey, IL 60426 Harvey, IL 60426	December Operator L Enterprises J & L Enterprises tis Meneghin Louis Meneghin E. 152nd St.; P. O. Box 2308 298 E. 152nd St., P.O. Box 2308 vey, IL 60426 Harvey, IL 60426		
L Enterprises J & L Enterprises is Meneghin Louis Meneghin E. 152nd St.; P. O. Box 2308 vey, IL 60426 Louis Meneghin 298 E. 152nd St., P.O. Box 2308 Harvey, IL 60426	L Enterprises J & L Enterprises Louis Meneghin E E. 152nd St.; P. O. Box 2308 vey, IL 60426 Louis Meneghin 298 E. 152nd St., P.O. Box 2308 Harvey, IL 60426	L Enterprises J & L Enterprises Louis Meneghin E. 152nd St.; P. O. Box 2308 vey, IL 60426 Louis Meneghin 298 E. 152nd St., P.O. Box 2308 Harvey, IL 60426		
is Meneghin Louis Meneghin E. 152nd St.; P. O. Box 2308 vey, IL 60426 Louis Meneghin 298 E. 152nd St., P.O. Box 2308 Harvey, IL 60426	Louis Meneghin E. I. 152nd St.; P. O. Box 2308 vey, IL 60426 Louis Meneghin 298 E. 152nd St., P.O. Box 2308 Harvey, IL 60426	Louis Meneghin E. 152nd St.; P. O. Box 2308 vey, IL 60426 Louis Meneghin 298 E. 152nd St., P.O. Box 2308 Harvey, IL 60426	oner Operator	
is Meneghin Louis Meneghin E. 152nd St.; P. O. Box 2308 vey, IL 60426 Louis Meneghin 298 E. 152nd St., P.O. Box 2308 Harvey, IL 60426	Louis Meneghin E. I. 152nd St.; P. O. Box 2308 vey, IL 60426 Louis Meneghin 298 E. 152nd St., P.O. Box 2308 Harvey, IL 60426	Louis Meneghin E. 152nd St.; P. O. Box 2308 vey, IL 60426 Louis Meneghin 298 E. 152nd St., P.O. Box 2308 Harvey, IL 60426	L Enterprises J & L Enterprises	
E. 152nd St.; P. O. Box 2308 vey, IL 60426 298 E. 152nd St., P.O. Box 2308 Harvey, IL 60426	E. 152nd St.; P. O. Box 2308 vey, IL 60426 298 E. 152nd St., P.O. Box 2308 Harvey, IL 60426	E. 152nd St.; P. O. Box 2308 vey, IL 60426 298 E. 152nd St., P.O. Box 2308 Harvey, IL 60426		
vey, IL 60426 Harvey, IL 60426	vey, IL 60426 Harvey, IL 60426	vey, IL 60426 Harvey, IL 60426	8 E. 152nd St.; P. O. Box 2308 298 E. 152nd St., P.O. Box 230	8
			rvey, IL 60426 Harvey, IL 60426	

Identification number 0970500007 Opened, year 2001 Eacility acreage 5 Openitive	Lake
Location	Highland Park
Hours of operation Wastes accepted Landscape waste only*	
Wastes accepted Landscape waste only* Tipping fee N/A Owner City of Highland Park, Public Services Center	
Tipping fee Owner Operator City of Highland Park, Public Services Center Operator Operator City of Highland Park, Public Services Center Services only Highland Park Facility Facts Identification number Oponed, year Opened, year Opened, year Opened, year Operator Opened, year Opened Opened, year Opened	
Owner Operator City of Highland Park, Public Services Center Operator City of Highland Park, Public Services Center Services only Highland Park. Facility Facts Identification number 0970500007 Opened, year 2001 Facility acreage 5 Permitted to operate 12-13-01. Wastes Received: 2000, 2001, 2002 Tons per year Tons per day (average) 2000 0 0 0 0001 0 0 001 0	
Services only Highland Park. Facility Facts	
Facility Facts Identification number 0970500007 Opened, year 2001 Facility acreage 5	
Identification number 0970500007 Opened, year 2001 Facility acreage 5	City of Highland Lark, Lubic Services center
Permitted to operate 12-13-01. Wastes Received: 2000, 2001, 2002	ity Facts
Permitted to operate 12-13-01. Wastes Received: 2000, 2001, 2002 Tons per year Tons per day (average)	•
Facility acreage 5 Permitted to operate 12-13-01. Wastes Received: 2000, 2001, 2002 Tons per year Tons per day (average) 2000 0 0 0 2001 0 0 2002 0 0 Active, but waste receipts unknown. Inspections Facility inspected by Illinois EPA, Des Plaines Regional Office and Lake County Health Dept. Contacts Owner Operator City of Highland Park, Public Services Center Bob McCraren, Facilities Manager 1150 Half Day Road Highland Park, IL 60035 Highland Park, IL 60035	
Permitted to operate 12-13-01. Wastes Received: 2000, 2001, 2002 Tons per year Tons per day (average) 2000 0 0 0 2001 0 0 2002 0 0 Active, but waste receipts unknown. Inspections Facility inspected by Illinois EPA, Des Plaines Regional Office and Lake County Health Dept. Contacts Operator City of Highland Park, Public Services Center Bob McCraren, Facilities Manager 1150 Half Day Road Highland Park, IL 60035 Honspective County Health Dept.	
Tons per year Tons per day (average) 2000 0 0 2001 0 0 2002 0 0 Active, but waste receipts unknown. Inspections Facility inspected by Illinois EPA, Des Plaines Regional Office and Lake County Health Dept. Contacts Owner Operator City of Highland Park, Public Services Center Bob McCraren, Facilities Manager 1150 Half Day Road Highland Park, IL 60035 Highland Park, IL 60035	
2000 0 0 2001 0 0 2002 0 0 Active, but waste receipts unknown. Inspections Facility inspected by Illinois EPA, Des Plaines Regional Office and Lake County Health Dept. Contacts Owner City of Highland Park, Public Services Center Bob McCraren, Facilities Manager 1150 Half Day Road Highland Park, IL 60035 Highland Park, IL 60035	1: 2000, 2001, 2002
2001 0 0 Active, but waste receipts unknown. Inspections Facility inspected by Illinois EPA, Des Plaines Regional Office and Lake County Health Dept. Contacts Owner Operator City of Highland Park, Public Services Center Bob McCraren, Facilities Manager 1150 Half Day Road Highland Park, IL 60035 Highland Park, IL 60035	Tons per day (average)
2001 0 0 Active, but waste receipts unknown. Inspections Facility inspected by Illinois EPA, Des Plaines Regional Office and Lake County Health Dept. Contacts Owner Operator City of Highland Park, Public Services Center Bob McCraren, Facilities Manager 1150 Half Day Road Highland Park, IL 60035 Highland Park, IL 60035	0
2002 0 0 Active, but waste receipts unknown. Inspections Facility inspected by Illinois EPA, Des Plaines Regional Office and Lake County Health Dept. Contacts Owner Operator City of Highland Park, Public Services Center Bob McCraren, Facilities Manager 1150 Half Day Road Highland Park, IL 60035 O O Highland Park, IL 60035	
Active, but waste receipts unknown. Inspections Facility inspected by Illinois EPA, Des Plaines Regional Office and Lake County Health Dept. Contacts Owner Operator City of Highland Park, Public Services Center Bob McCraren, Facilities Manager 1150 Half Day Road Highland Park, IL 60035 Highland Park, IL 60035	
Inspections Facility inspected by Illinois EPA, Des Plaines Regional Office and Lake County Health Dept. Contacts Owner Operator City of Highland Park, Public Services Center Bob McCraren, Facilities Manager Bob McCraren 1150 Half Day Road Highland Park, IL 60035 Highland Park, IL 60035	0
Facility inspected by Illinois EPA, Des Plaines Regional Office and Lake County Health Dept. Contacts Operator City of Highland Park, Public Services Center Bob McCraren, Facilities Manager 1150 Half Day Road Highland Park, IL 60035 Illinois EPA, Des Plaines Regional Office and Lake County Health Dept. Contacts Operator City of Highland Park, Public Services Center Bob McCraren 1150 Half Day Road Highland Park, IL 60035	
Contacts Owner City of Highland Park, Public Services Center Bob McCraren, Facilities Manager Bob McCraren Food Highland Park, Public Services Center Bob McCraren	rections .
Owner Operator City of Highland Park, Public Services Center Bob McCraren, Facilities Manager 1150 Half Day Road Highland Park, IL 60035 City of Highland Park, Public Services Center Bob McCraren 1150 Half Day Road Highland Park, IL 60035	Illinois EPA, Des Plaines Regional Office and Lake County Health Dept.
Owner Operator City of Highland Park, Public Services Center Bob McCraren, Facilities Manager 1150 Half Day Road Highland Park, IL 60035 City of Highland Park, Public Services Center Bob McCraren 1150 Half Day Road Highland Park, IL 60035	ntacts
Bob McCraren, Facilities Manager Bob McCraren 1150 Half Day Road Highland Park, IL 60035 Bob McCraren 1150 Half Day Road Highland Park, IL 60035	
Bob McCraren, Facilities Manager Bob McCraren 1150 Half Day Road Highland Park, IL 60035 Bob McCraren 1150 Half Day Road Highland Park, IL 60035	City of Highland Park Public Services Center
1150 Half Day Road Highland Park, IL 60035 1150 Half Day Road Highland Park, IL 60035	•
Highland Park, IL 60035 Highland Park, IL 60035	
☎ 847-432-0807 ☎ 847-432-0807	☎ 847-432-0807
№ 847-432-0807	

	County	Cook
	Municipality	East Hazel Crest
	Location	17415 S. Ashland Ave.
	Location 🕿	708-798-1004
	Hours of operation	Mon Fri.: 5 a.m 4 p.m.
	Wastes accepted	Municipal
	Tipping fee	N/A
	Owner	Homewood Scavenger Service Inc.
	Operator	Homewood Scavenger Service Inc.
	Facili	ity Facts
	Identification number	0310750002
	Opened, year	1983
-	Facility acreage	1
	Wastes Received	1: 2000, 2001, 2002
	Tons per year	Tons per day (average)
2000	111,100	427
2001	0	0
2002	0	0
Active, but waste receipts		
Active, but waste receipts		
	Insp	pections
	Facility inspected by	Illinois EPA, Des Plaines Regional Office
	Ca	ntacts
Owner		
Owner		Operator
II 10 0	vice Inc.	Homewood Scavenger Service Inc.
Homewood Scavenger Ser		
17415 S. Ashland Ave.		17415 S. Ashland Ave.
-	29	17415 S. Ashland Ave. East Hazel Crest, IL 60429 ☎ 708-798-1004

	County	Cook	
	Municipality	Cicero	
	Location	1800 S. Laramie Ave.	
	Location 2	708-652-0025	
	Hours of operation	Mon Sat.: 5 a.m 6 p.m.	
	Wastes accepted Tipping fee	Municipal, recyclables, C & D debris N/A	
	Owner	Frank F. Kucera Co.	
	Operator	Frank F. Kucera Co.	
	•		
Facility Facts			
	Identification number	0310510004	
	Opened, year	1984	
	Facility acreage	2.35	
	Wastes Received	1: 2000, 2001, 2002	
	Tons per year	Tons per day (average)	
2000	74,360	260	
2001	0	0	
2002	0	0	
Active, but waste receipts	s unknown.		
	Insp	ections	
	Facility inspected by	Illinois EPA, Des Plaines Regional Office	
		ntacts	
	Co		
Owner	Coi		
	Co	Operator	
Owner Frank F. Kucera Co.	Co	Operator Frank F. Kucera Co.	
Frank F. Kucera Co. 1800 S. Laramie Ave.	Co	Operator Frank F. Kucera Co. 1800 S. Laramie Ave.	
Frank F. Kucera Co. 1800 S. Laramie Ave. Cicero, IL 60850	Co.	Operator Frank F. Kucera Co. 1800 S. Laramie Ave. Cicero, IL 60850	
Frank F. Kucera Co. 1800 S. Laramie Ave. Cicero, IL 60850	Co	Operator Frank F. Kucera Co. 1800 S. Laramie Ave.	
Frank F. Kucera Co. 1800 S. Laramie Ave. Cicero, IL 60850	Co	Operator Frank F. Kucera Co. 1800 S. Laramie Ave. Cicero, IL 60850	
Frank F. Kucera Co. 1800 S. Laramie Ave.	Co.	Operator Frank F. Kucera Co. 1800 S. Laramie Ave. Cicero, IL 60850	
Frank F. Kucera Co. 1800 S. Laramie Ave. Cicero, IL 60850	Co.	Operator Frank F. Kucera Co. 1800 S. Laramie Ave. Cicero, IL 60850	
Frank F. Kucera Co. 1800 S. Laramie Ave. Cicero, IL 60850	Co	Operator Frank F. Kucera Co. 1800 S. Laramie Ave. Cicero, IL 60850	
Frank F. Kucera Co. 1800 S. Laramie Ave. Cicero, IL 60850	Co	Operator Frank F. Kucera Co. 1800 S. Laramie Ave. Cicero, IL 60850	
Frank F. Kucera Co. 1800 S. Laramie Ave. Cicero, IL 60850	Co	Operator Frank F. Kucera Co. 1800 S. Laramie Ave. Cicero, IL 60850	
Frank F. Kucera Co. 1800 S. Laramie Ave. Cicero, IL 60850	Co	Operator Frank F. Kucera Co. 1800 S. Laramie Ave. Cicero, IL 60850	
Frank F. Kucera Co. 1800 S. Laramie Ave. Cicero, IL 60850	Co	Operator Frank F. Kucera Co. 1800 S. Laramie Ave. Cicero, IL 60850	
Frank F. Kucera Co. 1800 S. Laramie Ave. Cicero, IL 60850	Co	Operator Frank F. Kucera Co. 1800 S. Laramie Ave. Cicero, IL 60850	
Frank F. Kucera Co. 1800 S. Laramie Ave. Cicero, IL 60850	Co	Operator Frank F. Kucera Co. 1800 S. Laramie Ave. Cicero, IL 60850	
Frank F. Kucera Co. 1800 S. Laramie Ave. Cicero, IL 60850	Co	Operator Frank F. Kucera Co. 1800 S. Laramie Ave. Cicero, IL 60850	
Frank F. Kucera Co. 1800 S. Laramie Ave. Cicero, IL 60850	Co	Operator Frank F. Kucera Co. 1800 S. Laramie Ave. Cicero, IL 60850	
Frank F. Kucera Co. 1800 S. Laramie Ave. Cicero, IL 60850	Co	Operator Frank F. Kucera Co. 1800 S. Laramie Ave. Cicero, IL 60850	

Lake Forest Transfer Facility (Inactive)		
County	Lake	
Municipality	Lake Forest	
Location	1381 W. Kennedy Road-B	
Location 🕿	847-234-5499	
Hours of operation	N/A	
Wastes accepted	Landscape waste*	
Tipping fee	N/A	
Owner	City of Lake Forest	
Operator	DK Recycling Systems Inc.**	
The City is currently using the compost facility right next to the transfer station. *For City of Lake Forest only.		
Facili	ity Facts	
Identification number	0970805082	
Opened, year	1998	
Facility acreage	<1	

	Wastes Received: 2000, 2001, 2002		
	Tons per year	Tons per day (average)	
2000	0	0	
2001	0	0	
2002	0	0	

Facility inspected by Illinois EPA, Des Plaines Regional Office & Lake County Health Department

Contacts

Owner	Operator

City of Lake Forest 220 E. Deer Path Lake Forest, IL 60045 \$\alpha\$ 847-615-4218 DK Recycling Systems Inc.**
Thomas Scheidt

P.O. Box 412 Lake Bluff, IL 60044 **2** 847-234-5499

**New operator as of May 1, 2003 is DK Organics LLC, 725 N. Skokie Hwy., Lake Bluff, IL 60044 * 847-234-5499.

	County	Lake
	Municipality	Lake Bluff
	Location	30120 N. Skokie Highway
	Location 🖀	847-234-5499
	Hours of operation	Mon Fri.: 7 a.m 5 p.m.; Sat.: 7 a.m noon
	Wastes accepted	Landscape waste
	Tipping fee	\$15/cu. yd.
	Owner	MBL Development
*1 60 . 2002	Operator	DK Recycling Systems Inc.**
*Inactive as of Oct. 2002.	Facili	ity Facts
		·
	Identification number	0970750013 1995
	Opened, year Facility acreage	1.55
Certificate of Closure has not		1.00
Indicate of Stocker has not		d: 2000, 2001, 2002
Ton	ıs per year	Tons per day (average)
2000	583	39
2000	860	57
		0
2002	195	Ü
Average tons per day is unknown		
	Insp	pections
	Facility inspected by	Illinois EPA, Des Plaines Regional Office & Lake County Health Department
	Со	ntacts
Owner	_	Operator
MBL Development		DK Recycling Systems Inc.**
WIDE Development		Thomas Scheidt
-		
1950 Beverly Highland Park, IL 60035		P.O. Box 412
1950 Beverly		

	County	Cook
	Municipality	McCook
	Location	5100 S. Lawndale Ave.
	Location 🕿	708-728-0331
	Hours of operation	Mon Fri.: 6 a.m 6 p.m.; Sat.: 6 a.m noon
	Wastes accepted	Municipal, landscape, used tires, recyclables, C & D debris
	Tipping fee	N/A
	Owner	West Suburban Recycling & Energy Center LP
		c/o EAC Systems Inc.
	Operator	Liberty Waste Services of McCook LLC**
	racii	ity Facts
	Identification number	0311745027
	Identification number Opened, year	0311745027 1997
	Opened, year	
		1997
	Opened, year Facility acreage	1997
	Opened, year Facility acreage	1997 11.7
2000	Opened, year Facility acreage Wastes Received	1997 11.7 d: 2000, 2001, 2002
2000 2001	Opened, year Facility acreage Wastes Received Tons per year	1997 11.7 d: 2000, 2001, 2002 Tons per day (average)

Facility inspected by Illinois EPA, Des Plaines Regional Office

Contacts

Owner Operator

West Suburban Recycling & Energy Center LP c/o EAC Systems Inc. 79 N. Pearl St.

Albany, NY 12207 **☎** N/A Liberty Waste Services of McCook LLC**

625 Liberty Ave., Suite 3100 Pittsburgh, PA 15222 **2** 708-728-0331

**A subsidiary of Allied Waste Industries Inc., 15880 N. Greenway-Hayden Loop, Suite 100, Scottsdale, AZ 85260 * 480-627-2700. Regional Office: 13832 S. Kostner, Crestwood, IL 60445 * 708-824-3060

	County	Cook
	Municipality	Chicago
	Location	16 W. 64th St.
	Location 🖀	773-994-6031
	Hours of operation	Mon Sun.: 24 hours per day
	Wastes accepted	Municipal*
	Tipping fee	N/A
	Owner	Allied Waste North America Inc.** Loop Transfer Inc.
*Not to exceed 1,200 cu. yds./	Operator	Loop Transfer Inc.
Not to exceed 1,200 cu. yds./		74 TO 4
	Facili	ity Facts
	Identification number	0316680003
	Opened, year	1986
	Facility acreage	5.9
	Wastes Received	1: 2000, 2001, 2002
Tons	s per year	Tons per day (average)
2000	0	0
2000 2001	0	0
	,000	1,000
2002 204	,000	1,000
	Insp	ections
	Facility inspected by	Illinois EPA, Des Plaines Regional Office & Chicago Department of Environment
	Co	ntacts
Owner		Operator
Allied Waste North America In	nc.**	Loop Transfer Inc.
James Lanenga		James Lanenga
2400 S. Loomis St.		2400 S. Loomis St.
Chicago, IL 60608		Chicago, IL 60608
3 12-492-0014		3 12-492-0014
**A subsidiary of Allied Wast	e Industries Inc., 15880 N. Greer 2 S. Kostner, Crestwood, IL 604	nway-Hayden Loop, Suite 100, Scottsdale, AZ 85260 * 480-627

County	Cook	
Municipality	Chicago	
Location	1633 W. Medill Ave.	
Location 🕿	773-525-6773	
Hours of operation	Continuous from Mon. 5 a.m 2 a.m. Sat.	
Wastes accepted	Municipal, recyclables*	
Tipping fee	N/A	
Owner	Chicago Department of Streets & Sanitation	
Operator	Allied Waste Transportation Inc.**	
Blue Bag recycling participant. Overnight storage is allowed experimentally on 1-31-03. New operator as of 2-15-03.		
Facili	ity Facts	
Identification number	0316075074	
Opened, year	1995	
Facility acreage	5.4	

	wastes Received: 2000, 2001, 2002		
	Tons per year	Tons per day (average)	
2000	238,286	954	
2001	245,335	982	
2002	232,130	893	
	232,130		

Waste Management of Illinois (former operator) reported data for 2002.

Inspections

Facility inspected by Illinois EPA, Des Plaines Regional Office & Chicago Department of Environment

Contacts

Owner Operator

Chicago Department of Streets & Sanitation John Sullivan 121 N. LaSalle St., Room 704 Chicago, IL 60602 ☎ 312-744-4566 Allied Waste Transportation Inc.**
Robert Kalebich

3757 W. 34th St. Chicago, IL 60623 773-843-3341

^{**}Address for operator is the 34th Street Material Recovery & Recycling Facility (AKA Chicago Sorting Center - 34th Street)

	County	Cook
	Municipality	Chicago
	Location	1220 W. Carroll Ave.
	Location 🕿	312-829-5741
Но	urs of operation	Mon Fri.: 6 a.m 5 p.m.; Sat.: 6 a.m noon
•	Wastes accepted	Municipal
	Tipping fee	N/A
	Owner	BFI Waste Systems of North America Inc.**
	Operator	BFI Waste Systems of North America Inc.**
erly known as BFI-Midtown Transfer.		
	Facili	ity Facts
Identi	fication number	0316280008
		1982
	Opened, year	1982
	Opened, year Facility acreage	1.09
7	Facility acreage	
Tons per year	Facility acreage	1.09
	Facility acreage	1.09 1: 2000, 2001, 2002
Tons per year	Facility acreage	1.09 1: 2000, 2001, 2002 Tons per day (average)

Facility inspected by Illinois EPA, Des Plaines Regional Office & Chicago

Department of Environment

Contacts

Owner	Operator
Owner	Operator

BFI Waste Systems of North America Inc.**

BFI Waste Systems of North America Inc.**

 James Lanenga
 James Lanenga

 1850 W. Carroll
 1850 W. Carroll

 Chicago, IL 60612
 Chicago, IL 60612

 ☎ 312-492-0014
 ☎ 312-492-0014

**A subsidiary of Allied Waste Industries Inc., 15880 N. Greenway-Hayden Loop, Suite 100, Scottsdale, AZ $\,85260*480-627-2700.$ Regional Office: $\,13832$ S. Kostner, Crestwood, IL $\,60445*708-824-3060$

Municipality Montgomery	County	Kane
Location		Montgomery
Hours of operation Wastes accepted Leaves*		
Wastes accepted Leaves*		N/A
Tipping fee Owner Owner Village of Montgomery, Public Works Dept. Operator Village of Montgomery, Public Works Dept. Operator Village of Montgomery, Public Works Dept. Facility Facts Identification number 0894690004 Opened, year 2000* Facility acreage <1 Tons per year 1-21-00. Wastes Received: 2000, 2001, 2002 Tons per year Tons per day (average) OO 0 0 0 OO 0 0 OO 0 OO		Mon Fri.: 7 a.m 3 p.m.
Owner Operator Village of Montgomery, Public Works Dept. Operator Village of Montgomery, Public Works Dept. Pacility Facts Identification number	<u>-</u>	
Contacts Contacts		
Facility Facts Identification number 0894690004 2000* 2000*		
Tacility Facts 1dentification number 0894690004 09ened, year 2000*		Village of Montgomery, Public Works Dept.
Identification number 0894690004 Opened, year 2000*	· •	· -
Opened, year 2000*	Facil	ity Facts
Facility acreage <1 Wastes Received: 2000, 2001, 2002 Tons per year Tons per day (average) 00 0 0 0 01 0 0 02 0 0 05 0 05 0 0 05 0 0 06 0 0 07 0 0 08 0 0 09 0 0 0 0		
Wastes Received: 2000, 2001, 2002 Tons per year Tons per day (average) 00 0 0 0 01 0 0 02 0 0 05tive, but waste receipts unknown. Inspections Facility inspected by Illinois EPA, Des Plaines Regional Office Contacts wner Operator Ilage of Montgomery, Public Works Dept. ike Pubentz 00 S. Broadway ontgomery, IL 60538 Montgomery, IL 60538 Wastes Received: 2000, 2001, 2002 O Devand (average) Inspections Village of Montgomery, Public Works Dept. Mike Pubentz 1300 S. Broadway Montgomery, IL 60538		2000*
Wastes Received: 2000, 2001, 2002 Tons per year Tons per day (average) 00 0 0 0 0 01 0 0 02 0 0 05tive, but waste receipts unknown. Inspections Facility inspected by Illinois EPA, Des Plaines Regional Office Contacts wner Operator Ilage of Montgomery, Public Works Dept. ike Pubentz 00 S. Broadway ontgomery, IL 60538 Montgomery, IL 60538 Montgomery, IL 60538		<1
Tons per year Tons per day (average) Tons per day (average) O O O O O O O O O O O O O	Permitted to operate 1-21-00.	
00 0 0 0 01 0 0 02 0 0 0 02 0 0 0 05	Wastes Received	d: 2000, 2001, 2002
01 0 0 02 0 0 05tive, but waste receipts unknown. Inspections Facility inspected by Illinois EPA, Des Plaines Regional Office Contacts Wher Operator Ilage of Montgomery, Public Works Dept. Ike Pubentz Mike Pubentz 00 S. Broadway Ontgomery, IL 60538 Montgomery, IL 60538 Montgomery, IL 60538	Tons per year	Tons per day (average)
01 0 0 02 0 0 05tive, but waste receipts unknown. Inspections Facility inspected by Illinois EPA, Des Plaines Regional Office Contacts Wher Operator Ilage of Montgomery, Public Works Dept. Ike Pubentz Mike Pubentz 00 S. Broadway Ontgomery, IL 60538 Montgomery, IL 60538 Montgomery, IL 60538		
Contacts Winer Ullage of Montgomery, Public Works Dept. Wike Pubentz OS. Broadway Montgomery, IL 60538 OS. Broadway Montgomery, IL 60538		
Tive, but waste receipts unknown. Inspections Facility inspected by Illinois EPA, Des Plaines Regional Office Contacts Winer Operator Uillage of Montgomery, Public Works Dept. Wike Pubentz Mike Pubentz OS. Broadway OS. Broadway ON S. Broadway Montgomery, IL 60538		
Tacility inspected by Illinois EPA, Des Plaines Regional Office Contacts Winer Operator Illage of Montgomery, Public Works Dept. ike Pubentz Mike Pubentz 00 S. Broadway ontgomery, IL 60538 Montgomery, IL 60538	0	0
Facility inspected by Illinois EPA, Des Plaines Regional Office Contacts Winer Operator Uillage of Montgomery, Public Works Dept. ike Pubentz OS. Broadway ontgomery, IL 60538 Illinois EPA, Des Plaines Regional Office Uillage of Montgomery, Public Works Dept. Mike Pubentz 1300 S. Broadway Montgomery, IL 60538	ctive, but waste receipts unknown.	
Facility inspected by Illinois EPA, Des Plaines Regional Office Contacts Winer Operator Uillage of Montgomery, Public Works Dept. ike Pubentz OS. Broadway ontgomery, IL 60538 Illinois EPA, Des Plaines Regional Office Uillage of Montgomery, Public Works Dept. Mike Pubentz 1300 S. Broadway Montgomery, IL 60538	Ins	pections
Contacts Willage of Montgomery, Public Works Dept. Ilage of Montgomery, Public Works Dept. Wike Pubentz OS. Broadway Ontgomery, IL 60538 Contacts Village of Montgomery, Public Works Dept. Mike Pubentz 1300 S. Broadway Montgomery, IL 60538		
wner Operator Ilage of Montgomery, Public Works Dept. ike Pubentz 00 S. Broadway ontgomery, IL 60538 Operator Village of Montgomery, Public Works Dept. Mike Pubentz 1300 S. Broadway Montgomery, IL 60538		
wner Operator Ilage of Montgomery, Public Works Dept. ike Pubentz 00 S. Broadway ontgomery, IL 60538 Operator Village of Montgomery, Public Works Dept. Mike Pubentz 1300 S. Broadway Montgomery, IL 60538	Facility inspected by	Illinois EPA, Des Plaines Regional Office
llage of Montgomery, Public Works Dept. ike Pubentz 00 S. Broadway ontgomery, IL 60538 Village of Montgomery, Public Works Dept. Mike Pubentz 1300 S. Broadway Montgomery, IL 60538	Facility inspected by	Illinois EPA, Des Plaines Regional Office
ike Pubentz Mike Pubentz 00 S. Broadway 1300 S. Broadway Montgomery, IL 60538		
ike Pubentz Mike Pubentz 00 S. Broadway 1300 S. Broadway Montgomery, IL 60538	Co	ntacts
00 S. Broadway 00 S. Broadway 00 Montgomery, IL 60538 Montgomery, IL 60538	Owner	ntacts Operator
ontgomery, IL 60538 Montgomery, IL 60538	Co Owner 'illage of Montgomery, Public Works Dept.	ntacts Operator Village of Montgomery, Public Works Dept.
	Co Owner Village of Montgomery, Public Works Dept. Mike Pubentz	ntacts Operator Village of Montgomery, Public Works Dept. Mike Pubentz
630-896-135/	Co Dwner Tillage of Montgomery, Public Works Dept. Hike Pubentz 300 S. Broadway	ntacts Operator Village of Montgomery, Public Works Dept. Mike Pubentz 1300 S. Broadway
	Wner illage of Montgomery, Public Works Dept. ike Pubentz 800 S. Broadway fontgomery, IL 60538	ntacts Operator Village of Montgomery, Public Works Dept. Mike Pubentz 1300 S. Broadway
	Co Owner Tillage of Montgomery, Public Works Dept. Mike Pubentz 300 S. Broadway Montgomery, IL 60538	ntacts Operator Village of Montgomery, Public Works Dept. Mike Pubentz 1300 S. Broadway Montgomery, IL 60538
	Co Owner Tillage of Montgomery, Public Works Dept. Mike Pubentz 300 S. Broadway Montgomery, IL 60538	ntacts Operator Village of Montgomery, Public Works Dept. Mike Pubentz 1300 S. Broadway Montgomery, IL 60538
	Co Owner Tillage of Montgomery, Public Works Dept. Mike Pubentz 300 S. Broadway Montgomery, IL 60538	ntacts Operator Village of Montgomery, Public Works Dept. Mike Pubentz 1300 S. Broadway Montgomery, IL 60538
	Convere illage of Montgomery, Public Works Dept. Graduary Integration of the Control of the Con	ntacts Operator Village of Montgomery, Public Works Dept. Mike Pubentz 1300 S. Broadway Montgomery, IL 60538
	Winer illage of Montgomery, Public Works Dept. like Pubentz 300 S. Broadway lontgomery, IL 60538	ntacts Operator Village of Montgomery, Public Works Dept. Mike Pubentz 1300 S. Broadway Montgomery, IL 60538
	Convere illage of Montgomery, Public Works Dept. Graduary Integration of the Control of the Con	ntacts Operator Village of Montgomery, Public Works Dept. Mike Pubentz 1300 S. Broadway Montgomery, IL 60538
	Winer illage of Montgomery, Public Works Dept. like Pubentz 300 S. Broadway lontgomery, IL 60538	ntacts Operator Village of Montgomery, Public Works Dept. Mike Pubentz 1300 S. Broadway Montgomery, IL 60538
	Co Owner Village of Montgomery, Public Works Dept. Mike Pubentz 300 S. Broadway Montgomery, IL 60538	ntacts Operator Village of Montgomery, Public Works Dept. Mike Pubentz 1300 S. Broadway Montgomery, IL 60538
	Co Owner 'illage of Montgomery, Public Works Dept.	ntacts Operator Village of Montgomery, Public Works Dept. Mike Pubentz 1300 S. Broadway Montgomery, IL 60538
	Co Owner Tillage of Montgomery, Public Works Dept. Mike Pubentz 300 S. Broadway Montgomery, IL 60538	ntacts Operator Village of Montgomery, Public Works Dept. Mike Pubentz 1300 S. Broadway Montgomery, IL 60538
	Co Owner Tillage of Montgomery, Public Works Dept. Mike Pubentz 300 S. Broadway Montgomery, IL 60538	ntacts Operator Village of Montgomery, Public Works Dept. Mike Pubentz 1300 S. Broadway Montgomery, IL 60538
	Co Owner Village of Montgomery, Public Works Dept. Mike Pubentz 300 S. Broadway Montgomery, IL 60538	ntacts Operator Village of Montgomery, Public Works Dept. Mike Pubentz 1300 S. Broadway Montgomery, IL 60538
	Co Owner Village of Montgomery, Public Works Dept. Mike Pubentz 300 S. Broadway Montgomery, IL 60538	ntacts Operator Village of Montgomery, Public Works Dept. Mike Pubentz 1300 S. Broadway Montgomery, IL 60538
	Co Owner Tillage of Montgomery, Public Works Dept. Mike Pubentz 300 S. Broadway Montgomery, IL 60538	ntacts Operator Village of Montgomery, Public Works Dept. Mike Pubentz 1300 S. Broadway Montgomery, IL 60538
	Cover	ntacts Operator Village of Montgomery, Public Works Dept. Mike Pubentz 1300 S. Broadway Montgomery, IL 60538

County	Cook
Municipality	Park Ridge
Location	1440 W. Higgins Road
Location 🖀	847-692-2118
Hours of operation	Mon Fri.: 8 a.m 7 p.m.
Wastes accepted	Landscape waste
Tipping fee Owner	N/A Mr. K's Garden & Material Center
Operator	Mr. K's Garden & Material Center
Орстани	Wi. No Garden & Waterian Center
Facili	ity Facts
Identification number	0312460019
Opened, year	1996
Facility acreage	2.19
Wastes Received	1: 2000, 2001, 2002
Tons per year	Tons per day (average)
2000 0	0
2000 0 2001 0	0
2001 0 2002 0	
Active, but waste receipts unknown.	0
	ections
	Illinois EPA Des Plaines Regional Office
Facility inspected by	Illinois EPA, Des Plaines Regional Office
Facility inspected by	Illinois EPA, Des Plaines Regional Office ntacts
Facility inspected by	
Facility inspected by Cor	ntacts
Facility inspected by Cor Owner Mr. K's Garden & Material Center	ntacts Operator Mr. K's Garden & Material Center
Facility inspected by Cor Owner Mr. K's Garden & Material Center 1440 W. Higgins Road	ntacts Operator
Facility inspected by Cor Owner Mr. K's Garden & Material Center 1440 W. Higgins Road Park Ridge, IL 60068	ntacts Operator Mr. K's Garden & Material Center 1440 W. Higgins Road
Facility inspected by Cor	ntacts Operator Mr. K's Garden & Material Center 1440 W. Higgins Road Park Ridge, IL 60068
Facility inspected by Cor Owner Mr. K's Garden & Material Center 1440 W. Higgins Road Park Ridge, IL 60068	ntacts Operator Mr. K's Garden & Material Center 1440 W. Higgins Road Park Ridge, IL 60068
Facility inspected by Cor Owner Mr. K's Garden & Material Center 1440 W. Higgins Road Park Ridge, IL 60068	ntacts Operator Mr. K's Garden & Material Center 1440 W. Higgins Road Park Ridge, IL 60068
Facility inspected by Con Owner Mr. K's Garden & Material Center 1440 W. Higgins Road Park Ridge, IL 60068	ntacts Operator Mr. K's Garden & Material Center 1440 W. Higgins Road Park Ridge, IL 60068
Facility inspected by Cor Owner Mr. K's Garden & Material Center 1440 W. Higgins Road Park Ridge, IL 60068	ntacts Operator Mr. K's Garden & Material Center 1440 W. Higgins Road Park Ridge, IL 60068
Facility inspected by Cor Owner Mr. K's Garden & Material Center 1440 W. Higgins Road Park Ridge, IL 60068	ntacts Operator Mr. K's Garden & Material Center 1440 W. Higgins Road Park Ridge, IL 60068
Facility inspected by Cor Owner Mr. K's Garden & Material Center 1440 W. Higgins Road Park Ridge, IL 60068	ntacts Operator Mr. K's Garden & Material Center 1440 W. Higgins Road Park Ridge, IL 60068
Facility inspected by Cor Owner Mr. K's Garden & Material Center 1440 W. Higgins Road Park Ridge, IL 60068	ntacts Operator Mr. K's Garden & Material Center 1440 W. Higgins Road Park Ridge, IL 60068
Facility inspected by Cor Owner Mr. K's Garden & Material Center 1440 W. Higgins Road Park Ridge, IL 60068	ntacts Operator Mr. K's Garden & Material Center 1440 W. Higgins Road Park Ridge, IL 60068
Facility inspected by Cor Owner Mr. K's Garden & Material Center 1440 W. Higgins Road Park Ridge, IL 60068	ntacts Operator Mr. K's Garden & Material Center 1440 W. Higgins Road Park Ridge, IL 60068
Facility inspected by Cor Owner Mr. K's Garden & Material Center 1440 W. Higgins Road Park Ridge, IL 60068	ntacts Operator Mr. K's Garden & Material Center 1440 W. Higgins Road Park Ridge, IL 60068
Facility inspected by Con Owner Mr. K's Garden & Material Center 1440 W. Higgins Road Park Ridge, IL 60068	ntacts Operator Mr. K's Garden & Material Center 1440 W. Higgins Road Park Ridge, IL 60068
Facility inspected by Con Owner Mr. K's Garden & Material Center 1440 W. Higgins Road Park Ridge, IL 60068	ntacts Operator Mr. K's Garden & Material Center 1440 W. Higgins Road Park Ridge, IL 60068
Facility inspected by Cor Owner Mr. K's Garden & Material Center 1440 W. Higgins Road Park Ridge, IL 60068	ntacts Operator Mr. K's Garden & Material Center 1440 W. Higgins Road Park Ridge, IL 60068

Coun Municipali Locati Location Hours of operati Wastes accept	ity Chicago ion 364 N. Green St.
Location 9 Hours of operation 1	
Hours of operation	
	3 12-226-0092
Wastes accept	
Tipping f	
Own	
Operat	tor National Waste Services Inc.**
F	Facility Facts
Identification numb	
Opened, ye	
Facility acrea	
Ceased accepting waste under new owners in 1999, certif	fied closed on 10-20-00.
Wastes Rece	eived: 2000, 2001, 2002
Tons per year	Tons per day (average)
000 0	0
001 0	0
002 0	0
	Inspections
Facility inspected	
	by Illinois EPA, Des Plaines Regional Office & Chicago
Facility inspected	by Illinois EPA, Des Plaines Regional Office & Chicago Department of Environment
Facility inspected	by Illinois EPA, Des Plaines Regional Office & Chicago Department of Environment Contacts Operator
Facility inspected Owner Iational Waste Services Inc.**	by Illinois EPA, Des Plaines Regional Office & Chicago Department of Environment Contacts Operator National Waste Services Inc.**
Facility inspected	by Illinois EPA, Des Plaines Regional Office & Chicago Department of Environment Contacts Operator

County	Cook
Municipality	Chicago
Location	750 N. Kilbourn Ave.
Location 🕿	773-473-6801
Hours of operation	Continuous from 5 a.m. Mon 5 p.m. Sat.
Wastes accepted	Municipal, landscape waste, recyclables*
Tipping fee	N/A
Owner	Chicago Department of Streets & Sanitation
Operator	Allied Waste Transportation Inc.**
ue Bag recycling participant. Overnight storage of waste is p	permitted. New operator in 2-15-03.
Facili	ity Facts
Identification number	0316265018
Opened, year	1995
Facility acreage	10

	wastes Received: 2000, 2001, 2002		
	Tons per year	Tons per day (average)	
2000	370,949	1,484	
2001	394,758	1,580	
2002	373,136	1,435	

Facility inspected by Illinois EPA, Des Plaines Regional Office & Chicago Department of Environment

Contacts

Owner	Operator

Chicago Department of Streets & Sanitation John Sullivan 121 N. LaSalle St., Room 704 Chicago, IL 60602 ☎ 312-744-4566 Allied Waste Transportation Inc.**

Robert Kalebich 3757 W. 34th St. Chicago, IL 60623 ☎ 773-843-3341

^{**}Address for operator is the 34th Street Material Recovery & Recycling Facility (AKA Chicago Sorting Center - 34th Street)

	County	Cook	
	Municipality	Evanston	
	Location	1712 Church St.	
	Location 🖀	847-328-5100	
	Hours of operation	Mon Sat.: 6 a.m 6 p.m.	
	Wastes accepted	Municipal	
	Tipping fee	N/A	
	Owner	Onyx Waste Services Inc.**	
	Operator	Onyx Waste Services Inc.**	
	Facil	ity Facts	
	Identification number	0310810003	
	Opened, year	1984	
	Facility acreage	1.69	
	Wastes Received	d: 2000, 2001, 2002	
	Tons per year	Tons per day (average)	
000	200,000	750	
001	0	0	
0002	0	0	
Active, but waste rec	eipts unknown.		
	Insp	pections	
	Facility inspected by	Illinois EPA, Des Plaines Regional Office	
	Co	ntacts	
)wner		Operator	
Onyx Waste Services	Inc.**	Onyx Waste Services Inc.**	
Ooug Engbers		Doug Engbers	
712 Church St.		1712 Church St.	
Evanston, IL 60201		Evanston, IL 60201	
8 847-328-5100		☎ 847-328-5100	

⁸⁰⁰⁰

Onyx Waste Services/Melrose Park Transfer (Active) County Cook Municipality Melrose Park 4700 W. Lake St. Location Location 2 708-345-7735 Hours of operation 24 hours per day Wastes accepted Municipal Tipping fee N/A Owner Onyx Waste Services Inc.** Operator Onyx Waste Services Inc.** **Facility Facts Identification number** 0311865053 Opened, year 1998

Wastes	Received:	2000	2001	2002	
wastes	Receiveu:	<i>4</i> 000.	4001.		

4

Facility acreage

	Tons per year	Tons per day (average)
2000	500,000	1,923
2001	0	0
2002	0	0
Active but	wasta ragginta unknown	

Active, but waste receipts unknown.

Inspections

Facility inspected by Illinois EPA, Des Plaines Regional Office

Contacts

Owner Operator

Onyx Waste Services Inc.** Mike Fenwick 4700 W. Lake St.

Melrose Park, IL 60160 **2** 708-345-7735

Onyx Waste Services Inc.** Mike Fenwick

4700 W. Lake St.

Melrose Park, IL 60160 **2** 708-345-7735

^{**}An affiliate of Onyx North America, 125 S. 84th St., Suite 200, Milwaukee, WI 53214 and a subsidiary of Vivendi Environmental, France * 414-479-7800 * Regional office: 1525 Kautz Road, Suite 1000, West Chicago, IL 60185 * 630-762-8000

-	
County	Cook
Municipality	Northbrook
Location	2750 Shermer Road
Location 🕿	847-272-4145
Hours of operation	Mon Fri.: 6 a.m 3:30 p.m.
Wastes accepted	Municipal
Tipping fee	\$55/ton
Owner	Onyx Waste Services Inc.**
Operator	Onyx Waste Services Inc.**
Facili	ty Facts
Identification number	0312073004
Opened, year	1983
Facility acreage	1

	Wastes	Received: 2000, 2001, 2002
	Tons per year	Tons per day (average)
2000	0	0
2001	117,000	450

Facility inspected by Illinois EPA, Des Plaines Regional Office

Contacts

Owner Operator

117,000

Onyx Waste Services Inc.**
Jeff Hayes
2750 Shermer Road
Northbrook, IL 60062

2 847-272-4145

2002

Onyx Waste Services Inc.**

450

Jeff Hayes 2750 Shermer Road

Northbrook, IL 60062 **☎** 847-272-4145

^{**}An affiliate of Onyx North America, 125 S. 84th St., Suite 200, Milwaukee, WI 53214 and a subsidiary of Vivendi Environmental, France * 414-479-7800 * Regional office: 1525 Kautz Road, Suite 1000, West Chicago, IL 60185 * 630-762-8000

Planet Recovery Transfer Station (Active) County Cook Municipality Chicago 1750-1850 W. Carroll Ave. Location Location 2 312-226-0092 Hours of operation Mon. - Sun.: 24 hours Wastes accepted Municipal, recyclables Tipping fee N/A Owner Allied Waste North America Inc.** Operator Allied Waste Transportation Inc.** Construction of a new transfer building was approved on 8-7-01 & operation approved on 11-13-02. **Facility Facts Identification number** 0316280012 Opened, year 1985 Facility acreage 1.7 Transfer of ownership/operation/site name on 8-7-01. Wastes Received: 2000, 2001, 2002 Tons per year Tons per day (average) 2000 0 0 2001 0 0 2002 290,400 1,100 **Inspections** Facility inspected by Illinois EPA, Des Plaines Regional Office & Chicago Department of Environment **Contacts** Owner Operator Allied Waste North America Inc.** Allied Waste Transportation Inc.** James Lanenga James Lanenga 2400 S. Loomis St. 2400 S. Loomis St. Chicago, IL 60608 Chicago, IL 60608 **2** 312-492-0014 **2** 312-492-0014 **A subsidiary of Allied Waste Industries Inc., 15880 N. Greenway-Hayden Loop, Suite 100, Scottsdale, AZ 85260 * 480-627-

^{2700.} Regional Office: 13832 S. Kostner, Crestwood, IL 60445 * 708-824-3060

	County	Cook
	Municipality	Chicago
	Location	200 N. Talman Ave.
	Location 🖀	773-638-7676
	Hours of operation	Mon Fri.: 6 a.m 11 p.m.; Sat.: 6 a.m 5 p.m.
	Wastes accepted	C & D debris
	Tipping fee	\$45/ton
	Owner	Ravenswood Disposal Service Inc.
	Operator	Ravenswood Disposal Service Inc.
	Facili	ity Facts
	Identification number	0316270011
	Opened, year	1994
	Facility acreage	1.6
	Wastes Received	d: 2000, 2001, 2002
Tons per	year	Tons per day (average)
2000 0		0
2001 34,500		1,200
34 ,500		1,200
	Facility inspected by	Illinois EPA, Des Plaines Regional Office & Chicago
		Department of Environment
	Со	ntacts
)wner		Operator
Ravenswood Disposal Service Inc.		Ravenswood Disposal Service Inc.
		Branko Vardijan
Branko Vardijan		200 N. Talman Ave.
		200 N. Talman Ave. Chicago, IL 60612

River Bend Prairie Recycling & Transfer Facility* (Active) County Cook

County	Cook
Municipality	Chicago
Location	1258-1300 E. 138th St.
Location 🕿	847-825-5000
Hours of operation	Mon Fri.: 5 a.m 7 p.m.; Sat.: 5 a.m 3 p.m.
Wastes accepted	MSW, C & D debris, landscape waste, recyclables***
Tipping fee	N/A
Owner	Marina Developments Inc.**
Operator	Land & Lakes Co.
* A 1	4 1 111 1 000 4 /1

*Also known as Land & Lakes Transfer Station. ***Maximum waste acceptance shall be 1,000 tons/day.

Facility Facts

Identification number	0316550016
Opened, year	1999
Facility acreage	6.76

Wastes Received: 2000, 2001, 2002

	Tons per year	Tons per day (average)
2000	0	0
2001	0	0
2002	0	0

Active, but waste receipts unknown.

Inspections

Facility inspected by

Illinois EPA, Des Plaines Regional Office & Chicago Department of Environment

Contacts

Owner

Marina Developments Inc.**
Charlene J. Troyer
123 N. Northwest Highway; P.O. Box 778
Park Ridge, IL 60068

≅ 847-825-5000

**A subsidiary of Land and Lakes Company

Operator

Land & Lakes Co. Charlene J. Troyer

123 N. Northwest Highway, P.O. Box 778

Park Ridge, IL 60068 **☎** 847-825-5000

2002 171,600 550 Inspections Facility inspected by Illinois EPA, Des Plaines Regional Office Contacts Owner Operator Riverdale Recycling Inc. Robert Pruim Tom Germany 13901 S. Ashland Ave. Riverdale, IL 60827 Riverdale, IL 60827	3 S. Ashland Ave. 188-9910 Sat.: 24 hours daily cipal, recyclables dale Recycling Inc. 188-9910 date Disposal Inc. 188-9910 Sat.: 24 hours daily cipal, recyclables
Location	dale Recycling Inc. tate Disposal Inc.
Hours of operation Sun Sat.: 24 hours daily	Sat.: 24 hours daily cipal, recyclables dale Recycling Inc. tate Disposal Inc.
Wastes accepted Municipal, recyclables	cipal, recyclables dale Recycling Inc. tate Disposal Inc. ets 580014
Tipping fee N/A Owner Riverdale Recycling Inc.	dale Recycling Inc. tate Disposal Inc. ets 580014
Owner Riverdale Recycling Inc.	ets 580014
Tri-State Disposal Inc. Facility Facts	ets 580014
Identification number 0312580014 Opened, year 1997 Facility acreage 11.5	2ts 580014
Identification number 0312580014 Opened, year 1997 Facility acreage 11.5	580014
Opened, year 1997	
Opened, year 1997	
Facility acreage 11.5	
Wastes Received: 2000, 2001, 2002 Tons per year Tons per day (average)	
Tons per year Tons per day (average)	
2000 0 0 0	0, 2001, 2002
2002 171,600 550 Inspections Facility inspected by Illinois EPA, Des Plaines Regional Office Contacts Owner Operator Riverdale Recycling Inc. Tri-State Disposal Inc. Robert Pruim Tom Germany 13901 S. Ashland Ave. Riverdale, IL 60827 Riverdale, IL 60827	Tons per day (average)
2001 0 0 2002 171,600 550 Inspections Facility inspected by Illinois EPA, Des Plaines Regional Office Contacts Owner Operator Riverdale Recycling Inc. Tri-State Disposal Inc. Robert Pruim Tom Germany 13901 S. Ashland Ave. Riverdale, IL 60827 Riverdale, IL 60827	0
Inspections Facility inspected by Illinois EPA, Des Plaines Regional Office Contacts Owner Operator Riverdale Recycling Inc. Robert Pruim Tom Germany 13901 S. Ashland Ave. Riverdale, IL 60827 Riverdale, IL 60827	
Inspections Facility inspected by Illinois EPA, Des Plaines Regional Office Contacts Owner Operator Riverdale Recycling Inc. Robert Pruim Tom Germany 13901 S. Ashland Ave. Riverdale, IL 60827 Riverdale, IL 60827	
Facility inspected by Illinois EPA, Des Plaines Regional Office Contacts Owner Operator Riverdale Recycling Inc. Robert Pruim Tom Germany 13901 S. Ashland Ave. Riverdale, IL 60827 Riverdale, IL 60827	550
Facility inspected by Illinois EPA, Des Plaines Regional Office Contacts Owner Operator Riverdale Recycling Inc. Tri-State Disposal Inc. Robert Pruim Tom Germany 13901 S. Ashland Ave. Riverdale, IL 60827 Riverdale, IL 60827	S
Contacts Owner Operator Riverdale Recycling Inc. Robert Pruim Tom Germany 13901 S. Ashland Ave. Riverdale, IL 60827 Riverdale, IL 60827	
Owner Operator Riverdale Recycling Inc. Tri-State Disposal Inc. Robert Pruim Tom Germany 13901 S. Ashland Ave. 13903 S. Ashland Ave. Riverdale, IL 60827 Riverdale, IL 60827	is EPA, Des Plaines Regional Office
Owner Operator Riverdale Recycling Inc. Tri-State Disposal Inc. Robert Pruim Tom Germany 13901 S. Ashland Ave. 13903 S. Ashland Ave. Riverdale, IL 60827 Riverdale, IL 60827	
Riverdale Recycling Inc. Robert Pruim Tom Germany 13901 S. Ashland Ave. Riverdale, IL 60827 Tri-State Disposal Inc. Tom Germany 13903 S. Ashland Ave. Riverdale, IL 60827	rator
Robert Pruim Tom Germany 13901 S. Ashland Ave. Riverdale, IL 60827 Riverdale, IL 60827	
13901 S. Ashland Ave. 13903 S. Ashland Ave. Riverdale, IL 60827 Riverdale, IL 60827	
Riverdale, IL 60827 Riverdale, IL 60827	Germany
★ /08-489-1900 ★ /08-388-9910	3 S. Ashland Ave.
	3 S. Ashland Ave. rdale, IL 60827
	3 S. Ashland Ave. rdale, IL 60827
	3 S. Ashland Ave. rdale, IL 60827
	3 S. Ashland Ave. rdale, IL 60827
	3 S. Ashland Ave. rdale, IL 60827
	3 S. Ashland Ave. rdale, IL 60827
	3 S. Ashland Ave. rdale, IL 60827
	3 S. Ashland Ave. rdale, IL 60827
	3 S. Ashland Ave. rdale, IL 60827
	3 S. Ashland Ave. rdale, IL 60827
	3 S. Ashland Ave. rdale, IL 60827
	3 S. Ashland Ave. rdale, IL 60827
	3 S. Ashland Ave. rdale, IL 60827
	3 S. Ashland Ave. rdale, IL 60827
	903 ver

County	Cook
Municipality	Rolling Meadows
Location	3851 Berdnick St.
Location 🕿	847-776-7529
Hours of operation	Mon Fri.: 6 a.m 4 p.m.; Sat.: 6 a.m 11 a.m.
Wastes accepted	Municipal
Tipping fee	\$45/ton (2 ton minimum)
Owner	City of Rolling Meadows
Operator	Onyx Waste Services Inc.**
New operators on 4-1-00.	
Facili	ity Facts
Identification number	0312730009
Opened, year	1991
Facility acreage	2.5

	Wastes Re	ceived: 2000, 2001, 2002
	Tons per year	Tons per day (average)
2000	238,658	765
2001	249,266	799
2002	245,364	873

Facility inspected by Illinois EPA, Des Plaines Regional Office

Contacts

Owner Opera	ator

City of Rolling Meadows 3900 Berdnick St. Rolling Meadows, IL 60008 8 847-963-0500 Onyx Waste Services Inc.**
Marc Moxon
3851 Berdnick St.
Rolling Meadows, IL 60008
847-776-7529

**An affiliate of Onyx North America, 125 S. 84th St., Suite 200, Milwaukee, WI 53214 and a subsidiary of Vivendi Environmental, France * 414-479-7800 * Regional office: 1525 Kautz Road, Suite 1000, West Chicago, IL 60185 * 630-762-8000

Co	unty Cook
Municip	
	ation 1231 W. 42nd St.
Location	n ☎ 773-523-6900
Hours of opera	Mon Sat.: 23 hours daily - 3 a.m 2 a.m.
Wastes acce	epted Municipal, recyclables
Tipping	
O	wner Allied Waste North America Inc.**
Oper	rator National Waste Services Inc.**
	E-284 E-4-
	Facility Facts
Identification nur	mber 0316610042
Opened,	year 1993
Facility acr	reage 2.89
Wastes Re	eceived: 2000, 2001, 2002
Tons per year	Tons per day (average)
0	0
0	0
	800

Facility inspected by Illinois EPA, Des Plaines Regional Office & Chicago

Department of Environment

Contacts

Owner Operator

Allied Waste North America Inc.**
James Lanenga
2400 S. Loomis St.
Chicago, IL 60608

2 312-492-0014

National Waste Services Inc.**

2400 S. Loomis St. Chicago, IL 60608 **☎** 773-579-3600

**A subsidiary of Allied Waste Industries Inc., 15880 N. Greenway-Hayden Loop, Suite 100, Scottsdale, AZ $\,85260*480-627-2700.$ Regional Office: $\,13832$ S. Kostner, Crestwood, IL $\,60445*708-824-3060$

	County	Cook
	Municipality	Chicago Heights
	Location	66 E. 24th St.
	Location 🕿	708-754-5460
	Hours of operation	Mon Fri.: 7 a.m 5 p.m.; Sat.: 7 a.m noon
	Wastes accepted	Landscape waste
	Tipping fee	N/A
	Owner	Skyline Disposal Co. Inc.
nactive in 2001 & 2002.	Operator	Skyline Disposal Co. Inc.
lactive iii 2001 & 2002.	Facil	ity Facts
	Identification number	0310453006
	Opened, year	1999
	Facility acreage	1.03
Certificate of Closure filed or		1.03
	Wastes Received	d: 2000, 2001, 2002
Tons	per year	Tons per day (average)
2000 1.	,649	47
	900	0
3002	0	0
002	0	
	Insp	oections
	Facility inspected by	Illinois EPA, Des Plaines Regional Office
	Со	ntacts
Owner		Operator
Skyline Disposal Co. Inc.		Skyline Disposal Co. Inc.
Gary Blue		Gary Blue
56 E. 24th St.		66 E. 24th St.
Chicago Heights, IL 60411		Chicago Heights, IL 60411
₹ 708-754-5460		2 708-754-5460

	County	Cook
	Municipality	Chicago
	Location	1230 W. 42nd St.
	Location 🖀	N/A
	Hours of operation	Mon Sun. 3 a.m 2 a.m.
	Wastes accepted	Construction & Demolition Debris
	Tipping fee	N/A
	Owner	E.L.K. Corporation
	Operator	Shred-All Recycling Systems Inc.**
Designed to fu	nction in conjunction with Shred-All Recycling	g Systems facility to the south.
	Facil	lity Facts
	Identification number	0316595045
	Opened, year	1996
	E924	1.03
	Facility acreage	1.03
	Facinty acreage	1.05
	Ţ Ţ	d: 2000, 2001, 2002
	Ţ Ţ	
2000	Wastes Receive	d: 2000, 2001, 2002
2000 2001	Wastes Receive Tons per year	d: 2000, 2001, 2002 Tons per day (average)

Facility inspected by Illinois

Illinois EPA, Des Plaines Regional Office & Chicago Department of Environment

Contacts

	Contacts
Owner	Operator

E.L.K. Corporation
Eugene Kohn
4230 S. Racine Ave.
Chicago, IL 60609

N/A

Shred-All Recycling Systems Inc.**

James Lanenga 4400 S. Racine Ave. Chicago, IL 60609 ☎ 312-492-0014

^{**}A subsidiary of Allied Waste Industries Inc., 15880 N. Greenway-Hayden Loop, Suite 100, Scottsdale, AZ $\,85260*480-627-2700.$ Regional Office: $\,13832$ S. Kostner, Crestwood, IL $\,60445*708-824-3060$

County	Cook
Municipality	Park Forest
Location	20 South St.
Location 🖀	708-748-8381
Hours of operation	Mon Fri.: 6 a.m 4 p.m.
Wastes accepted Tipping fee	Municipal
Owner	N/A Homewood Scavenger Service Inc.
Operator	Homewood Scavenger Service Inc.
o por mor	Trome wood bear enger sor the mer
Facil	ity Facts
Identification number	0314740001
Opened, year	1981
Facility acreage	3.84
Wastes Receive	d: 2000, 2001, 2002
Tons per year	Tons per day (average)
101,300	390
0	0
0	0
Active, but waste receipts unknown.	
Insp	pections
Facility inspected by	Illinois EPA, Des Plaines Regional Office
Co	ontacts
Owner	Operator
Homewood Scavenger Service Inc.	Homewood Scavenger Service Inc.
Homewood Beavenger Bervice me.	17415 S. Ashland Ave.
	17-13 B. Hismand 11vc.
17415 S. Ashland Ave.	East Hazel Crest, IL 60429
17415 S. Ashland Ave. East Hazel Crest, IL 60429	East Hazel Crest, IL 60429 ☎ 708-798-1004
17415 S. Ashland Ave. East Hazel Crest, IL 60429	
17415 S. Ashland Ave. East Hazel Crest, IL 60429 ₹ 708-798-1004	
17415 S. Ashland Ave. East Hazel Crest, IL 60429	
17415 S. Ashland Ave. East Hazel Crest, IL 60429	
17415 S. Ashland Ave. East Hazel Crest, IL 60429	
17415 S. Ashland Ave. East Hazel Crest, IL 60429	
17415 S. Ashland Ave. East Hazel Crest, IL 60429	
17415 S. Ashland Ave. East Hazel Crest, IL 60429	
17415 S. Ashland Ave. East Hazel Crest, IL 60429	
17415 S. Ashland Ave. East Hazel Crest, IL 60429	
17415 S. Ashland Ave. East Hazel Crest, IL 60429	
17415 S. Ashland Ave. East Hazel Crest, IL 60429	
17415 S. Ashland Ave. East Hazel Crest, IL 60429	
17415 S. Ashland Ave. East Hazel Crest, IL 60429	

United Disposal of Bradley Transfer Station (Active) County Kankakee Municipality Bradley 1000 E. Liberty, P. O. Box 179 Location Location 2 815-933-0081 Hours of operation Mon. - Sat.: 6 a.m. - 5 p.m. Wastes accepted Municipal Tipping fee N/A Owner United Disposal of Bradley Inc.** Operator United Disposal of Bradley Inc.** **Facility Facts Identification number** 0910200013 Opened, year 1995 Facility acreage 4.7 Wastes Received: 2000, 2001, 2002 Tons per year Tons per day (average) 2000 0 0 2001 0 2002 0 0 Active, but waste receipts unknown. **Inspections**

Facility inspected by

Illinois EPA, Des Plaines Regional Office & Kankakee County Health Department

Contacts

Owner	Operator

United Disposal of Bradley Inc.** Mike Watson

1000 E. Liberty, P.O. Box 179

Bradley, IL 60915 **2** 815-933-0081

United Disposal of Bradley Inc.**

Mike Watson

1000 E. Liberty, P.O. Box 179 Bradley, IL 60915

2 815-933-0017

^{**}Trust #0799, Municipal Trust & Savings Bank, Box 146, Bourbonnais, IL 60914 * 815-226-9803

Waste Management/Elburn Transfer (Active) County Kane Municipality Elburn Location 1 N. 138th Linlar St. 630-232-4377 Location 2 Hours of operation Mon. - Fri.: 6 a.m. - 5 p.m.; Sat.: 8 a.m. - noon Wastes accepted Non-special waste, municipal Tipping fee N/A Owner Waste Management of Illinois Inc.** Operator Waste Management of Illinois Inc.** Formerly Speedway Disposal and Recycling. **Facility Facts Identification number** 0898030004 Opened, year 1992 Facility acreage 4.7

	Tons per year	Tons per day (average)
2000	0	0
2001	0	0
2002	0	0

Inspections

Facility inspected by Illinois EPA, Des Plaines Regional Office

Contacts

Owner Operator

Waste Management of Illinois Inc.**
Dean Van der Baan
720 E. Butterfield Road
Lombard, IL 60521

☎ 630-572-8800

Waste Management of Illinois Inc.**
720 E. Butterfield Road

Lombard, IL 60148 **☎** 630-572-8800

^{**}A subsidiary of Waste Management Inc. Midwest, 1001 Fannin, Suite 4000, Houston, TX 77002 * 713-512-6200. Regional Office: Waste Management of Illinois Inc., 720 Butterfield Road, Lombard, IL 60148 * 630-572-8800

Waste Management-Joliet Transfer St	ation (Active)
County	Will
Municipality	Joliet
Location	2850 Mound Road
Location 2	815-729-4105
Hours of operation	Mon Fri.: 6 a.m 4 p.m.
Wastes accepted	Municipal, C & D debris
Tipping fee	\$46/ton
Owner	Waste Management of Illinois Inc.**
Operator	Waste Management of Illinois Inc.**
Formerly CDT Transfer Material Recovery Facility; new name in	in 2002.
Facili	ty Facts
Identification number	1970450096
Opened, year	1996*
Facility acreage	8.73
*Additions of two scales and scale house in 2000.	
Wastes Received	: 2000, 2001, 2002
Tons per year	Tons per day (average)

-
Inspections

Facility inspected by

Illinois EPA, Des Plaines Regional Office & Will County Land Use Department, Waste Services Division

0

0

546

Contacts
Operator

0

0

171,041

Waste Management of Illinois Inc.** Dean Van der Baan

720 E. Butterfield Road Lombard, IL 60521 **☎** 630-572-8800

2000

2001

2002

Owner

Waste Management of Illinois Inc.**

Pat McDowell 2100 Moen Ave. Rockdale, IL 60436 **2** 815-773-1166

**A subsidiary of Waste Management Inc. Midwest, 1001 Fannin, Suite 4000, Houston, TX $\,77002 \, * \,713-512-6200$. Regional Office: Waste Management of Illinois Inc., 720 Butterfield Road, Lombard, IL $\,60148 \, * \,630-572-8800$

Municipality Chicago Location 1500 N. Hooker St. Location 2512-994-6031 Hours of operation Wastes accepted Municipal Tipping fee N/A Owner Waste Management of Illinois Inc.** Facility Facts Identification number Operator Operator Facility Facts Tons per year 1981 Facility acreage 7.95 Wastes Received: 2000, 2001, 2002 Tons per year Tons per day (average) Owner Operator Tons per tecepits unknown. Tons per tecepits unknown. Tons per tecepits unknown. Tons per tecepits unknown Tons per day (average) Tons per da	County	Cook		
Location 1500 N. Hooker St. Location 2 312-994-6031 Hours of operation Wastes accepted Tipping fee Owner Waste Management of Illinois Inc.**	•			
Location				
Wastes accepted Municipal				
Wastes accepted Municipal	Hours of operation	Mon Sat.: 24 hours daily		
Owner Operator Waste Management of Illinois Inc.** Operator Waste Management of Illinois Inc.** Facility Facts	Wastes accepted			
Tacility Facts Sacility Facts Opened, year 1981 Facility acreage 7.95	Tipping fee			
Identification number 0316000052	Owner	Waste Management of Illinois Inc.**		
Identification number 0316000052 1981	Operator	Waste Management of Illinois Inc.**		
Depend, year 1981	Facili	ty Facts		
Facility acreage 7.95	Identification number	0316000052		
Wastes Received: 2000, 2001, 2002 Tons per year Tons per day (average) 2000 0 0 0 2001 576,000 1,800 2002 0 0 Active, but waste receipts unknown. Inspections Facility inspected by Illinois EPA, Des Plaines Regional Office & Chicago Department of Environment Contacts Owner Operator Waste Management of Illinois Inc.** Waste Management of Illinois Inc.** Dean Van der Baan Henry Parker 720 E. Butterfield Road 1500 N. Hooker St. Chicago, IL 60622 630-572-8800	Opened, year	1981		
Tons per year Tons per day (average) 2000 0 0 2001 576,000 1,800 2002 0 0 Active, but waste receipts unknown. Inspections Facility inspected by Illinois EPA, Des Plaines Regional Office & Chicago Department of Environment Contacts Owner Waste Management of Illinois Inc.** Waste Management of Illinois Inc.** Dean Van der Baan Henry Parker 720 E. Butterfield Road Lombard, IL 60521 Chicago, IL 60622 Godo-572-8800 **A subsidiary of Waste Management Inc. Midwest, 1001 Fannin, Suite 4000, Houston, TX 77002 * 713-512-6200. Regional	Facility acreage	7.95		
Tons per year Tons per day (average) 2000 0 0 2001 576,000 1,800 2002 0 0 Active, but waste receipts unknown. Inspections Facility inspected by Illinois EPA, Des Plaines Regional Office & Chicago Department of Environment Contacts Owner Waste Management of Illinois Inc.** Waste Management of Illinois Inc.** Dean Van der Baan Henry Parker 720 E. Butterfield Road Lombard, IL 60521 Chicago, IL 60622 Godo-572-8800 **A subsidiary of Waste Management Inc. Midwest, 1001 Fannin, Suite 4000, Houston, TX 77002 * 713-512-6200. Regional	Wastes Received	l: 2000, 2001, 2002		
Facility inspected by Illinois EPA, Des Plaines Regional Office & Chicago Department of Environment Contacts Owner Waste Management of Illinois Inc.** Dean Van der Baan Y20 E. Butterfield Road Lombard, IL 60521 Chicago, IL 60622 630-572-8800 ** A subsidiary of Waste Management Inc. Midwest, 1001 Fannin, Suite 4000, Houston, TX 77002 * 713-512-6200. Regional	_			
Facility inspected by Illinois EPA, Des Plaines Regional Office & Chicago Department of Environment Contacts Owner Waste Management of Illinois Inc.** Waste Management of Illinois Inc.** Dean Van der Baan Pean Van der Baan Henry Parker Pean Van der Baan He	2000 0	0		
Facility inspected by Illinois EPA, Des Plaines Regional Office & Chicago Department of Environment Contacts Owner Waste Management of Illinois Inc.** Waste Management of Illinois Inc.** Dean Van der Baan Pean Van der Baan Henry Parker Pean Van der Baan He				
Inspections Facility inspected by Illinois EPA, Des Plaines Regional Office & Chicago Department of Environment Contacts Owner Operator Waste Management of Illinois Inc.** Dean Van der Baan Henry Parker 720 E. Butterfield Road 1500 N. Hooker St. Lombard, IL 60521 Chicago, IL 60622 630-572-8800	· · · · · · · · · · · · · · · · · · ·			
Department of Environment Contacts Owner Waste Management of Illinois Inc.** Dean Van der Baan Henry Parker 720 E. Butterfield Road Lombard, IL 60521 630-572-8800 **A subsidiary of Waste Management Inc. Midwest, 1001 Fannin, Suite 4000, Houston, TX 77002 * 713-512-6200. Regional	Insp	ections		
Owner Waste Management of Illinois Inc.** Waste Management of Illinois Inc.** Dean Van der Baan Henry Parker 720 E. Butterfield Road Lombard, IL 60521 Chicago, IL 60622 312-915-4780 **A subsidiary of Waste Management Inc. Midwest, 1001 Fannin, Suite 4000, Houston, TX 77002 * 713-512-6200. Regional	Facility inspected by			
Waste Management of Illinois Inc.** Waste Management of Illinois Inc.** Dean Van der Baan Henry Parker 720 E. Butterfield Road Lombard, IL 60521 Chicago, IL 60622 312-915-4780 **A subsidiary of Waste Management Inc. Midwest, 1001 Fannin, Suite 4000, Houston, TX 77002 * 713-512-6200. Regional	Coi	ntacts		
Dean Van der Baan 720 E. Butterfield Road Lombard, IL 60521 1500 N. Hooker St. Chicago, IL 60622 312-915-4780 ★*A subsidiary of Waste Management Inc. Midwest, 1001 Fannin, Suite 4000, Houston, TX 77002 * 713-512-6200. Regional	Owner	Operator		
Dean Van der Baan 720 E. Butterfield Road Lombard, IL 60521 1500 N. Hooker St. Chicago, IL 60622 312-915-4780 ★*A subsidiary of Waste Management Inc. Midwest, 1001 Fannin, Suite 4000, Houston, TX 77002 * 713-512-6200. Regional	Vaste Management of Illinois Inc.**	Waste Management of Illinois Inc.**		
720 E. Butterfield Road Lombard, IL 60521 Chicago, IL 60622 630-572-8800 ★*A subsidiary of Waste Management Inc. Midwest, 1001 Fannin, Suite 4000, Houston, TX 77002 * 713-512-6200. Regional	Dean Van der Baan Henry Parker 720 E. Butterfield Road 1500 N. Hooker St.			
Combard, IL 60521 Chicago, IL 60622				
 ★ 630-572-8800 ★ 312-915-4780 ★ A subsidiary of Waste Management Inc. Midwest, 1001 Fannin, Suite 4000, Houston, TX 77002 * 713-512-6200. Regional 				
	₹ 630-572-8800	C ,		

C	ounty Cook
Munici	
	cation 3815 S. Laramie Ave.
Locati	
Hours of open	
Wastes acc	
Tippii	<u>.</u>
	Owner Waste Management of Illinois Inc.**
Ope	erator Waste Management of Illinois Inc.**
**PIMW at site collected by another owner/operator.	
	Facility Facts
Identification nu	umber 0313000001
Opened, year 1980	
Facility ac	creage 9.27
Wastes P	eceived: 2000, 2001, 2002
vv asics n	
Tons per year	Tons per day (average)
Tons per year	Tons per day (average)

Inspections

Facility inspected by Illinois EPA, Des Plaines Regional Office

Contacts

Owner Operator

Waste Management of Illinois Inc.**
Dean Van der Baan

720 E. Butterfield Road Lombard, IL 60521 **☎** 630-572-8800 Waste Management of Illinois Inc.**

Tim Kuerschner 3815 S. Laramie Ave. Stickney, IL 60650

2 708-656-5350 or 217-222-5031

^{**}A subsidiary of Waste Management Inc. Midwest, 1001 Fannin, Suite 4000, Houston, TX 77002 * 713-512-6200. Regional Office: Waste Management of Illinois Inc., 720 Butterfield Road, Lombard, IL 60148 * 630-572-8800

Waste MgtNorth/McHenry Transfer Station (Active)			
County	McHenry		
Municipality McHenry			
Location 1713 S. Route 31			
Location 			
Hours of operation Mon Fri.: 6 a.m 7 p.m.; Sat.: 6 a.m 4 p.m.			
Wastes accepted Landscape waste			
Tipping fee N/A			
Owner Waste Management of Illinois Inc.**			
Operator Waste Management - North/McHenry**			
Facility Facts			
Identification number	1110605043		
Opened, year	1998		

Westes	Received:	2000	2001	2002
wastes	Receivea:	ZUUU.	. 2 001.	ZUUZ

4.74

	Tons per year	Tons per day (average)
2000	632	0
2001	429	0
2002	869	0
Average tons per day is unknown.		

Inspections

Facility inspected by

Facility acreage

Illinois EPA, Des Plaines Regional Office & McHenry County Health Department

Contacts

	Contacts
Owner	Operator

Waste Management of Illinois Inc.**

Waste Management - North/McHenry**

 Norm Lewis
 Norm Lewis

 2233 W. Highway 173
 1713 S. Route 31

 Antioch, IL 60002
 McHenry , IL 60050

 ☎ 847-395-2020
 ☎ 847-395-2020

**A subsidiary of Waste Management Inc. Midwest, 1001 Fannin, Suite 4000, Houston, TX 77002 * 713-512-6200. Regional Office: Waste Management of Illinois Inc., 720 Butterfield Road, Lombard, IL 60148 * 630-572-8800

County	Cook
Municipality	Wheeling
Location	350 Sumac Road
Location 🕿	847-520-0059 x 16
Hours of operation	Mon Fri.: 5 a.m 6:30 p.m.; Sat.: 6 a.m noon
Wastes accepted	Municipal, recyclables
Tipping fee	\$45/ton
Owner	Waste Management of Illinois Inc.**
Operator	Waste Management of Illinois Inc.**
Facili	ty Facts
Identification number	0313240004

Facility Facts	
Identification number	0313240004
Opened, year	1984
Facility acreage	1.32

_	Wastes Received: 2000, 2001, 2002		
	Tons per year	Tons per day (average)	
2000	331,958	1,296	
2001	338,763	1,323	
2002	349,276	1,369	

Inspections

Facility inspected by Illinois EPA, Des Plaines Regional Office

Contacts

Owner Operator

Waste Management of Illinois Inc.**
Dean Van der Baan
720 E. Butterfield Road

Lombard, IL 60521 **☎** 630-572-8800 Waste Management of Illinois Inc.**

John Gerger

1021 E. Green St., P.O. Box 278 Franklin Park, IL 60131 ☎ 847-520-0059 Ext. 16

^{**}A subsidiary of Waste Management Inc. Midwest, 1001 Fannin, Suite 4000, Houston, TX 77002 * 713-512-6200. Regional Office: Waste Management of Illinois Inc., 720 Butterfield Road, Lombard, IL 60148 * 630-572-8800

County	Cook
Municipality	Alsip
Location	11601 S. Austin Ave.
Location 🕿	708-388-8855
Hours of operation	Mon Fri.: 2 a.m 8 p.m.
Wastes accepted	Municipal, recyclables
Tipping fee	N/A
Owner	Waste Management of Illinois Inc.**
Operator	Waste Management of Illinois Inc.**
Facili	ty Facts
Identification number	0313360003
Opened, year	1982
Facility acreage	1.8

Wastes Received: 2000, 2001, 2002 Tons per year Tons per day (average)

0
605
469

Active, but waste receipts unknown.

Inspections

Facility inspected by Illinois EPA, Des Plaines Regional Office

Contacts

Owner Operator

Waste Management of Illinois Inc.** Dean Van der Baan

720 E. Butterfield Road Lombard, IL 60521 ☎ 630-572-8800 Waste Management of Illinois Inc.**

Ernie Lopez

11601 S. Austin Ave. Alsip, IL 60803 **7**08-388-8855

^{**}A subsidiary of Waste Management Inc. Midwest, 1001 Fannin, Suite 4000, Houston, TX 77002 * 713-512-6200. Regional Office: Waste Management of Illinois Inc., 720 Butterfield Road, Lombard, IL 60148 * 630-572-8800

County Cook Municipality Forest View
Location
Hours of operation Mon Fri.: 6 a.m 5 p.m.; Sat.: 7 a.m n Wastes accepted Municipal Tipping fee \$40/ton Owner Town and Country Transfer LLC Operator Heartland Recycling LLC Facility Facts Identification number 0310930005 Opened, year 1997 Facility acreage 4.96 Wastes Received: 2000, 2001, 2002 Tons per year Tons per day (average)
Wastes accepted Municipal Tipping fee \$40/ton Owner Town and Country Transfer LLC Operator Heartland Recycling LLC Facility Facts Identification number 0310930005 Opened, year 1997 Facility acreage 4.96 Wastes Received: 2000, 2001, 2002 Tons per year Tons per day (average)
Tipping fee \$40/ton Owner Town and Country Transfer LLC Operator Heartland Recycling LLC Facility Facts Identification number 0310930005 Opened, year 1997 Facility acreage 4.96 Wastes Received: 2000, 2001, 2002 Tons per year Tons per day (average)
Owner Town and Country Transfer LLC Operator Heartland Recycling LLC Facility Facts Identification number 0310930005 Opened, year 1997 Facility acreage 4.96 Wastes Received: 2000, 2001, 2002 Tons per year Tons per day (average)
Facility Facts Identification number 0310930005 Opened, year 1997 Facility acreage 4.96 Wastes Received: 2000, 2001, 2002 Tons per year Tons per day (average) 000 0 0
Facility Facts Identification number 0310930005 Opened, year 1997 Facility acreage 4.96 Wastes Received: 2000, 2001, 2002 Tons per year Tons per day (average) O00 0 0
Identification number 0310930005 Opened, year 1997
Opened, year 1997
Facility acreage 4.96 Wastes Received: 2000, 2001, 2002 Tons per year Tons per day (average) 000 0
Wastes Received: 2000, 2001, 2002 Tons per year Tons per day (average) 000 0
Tons per year Tons per day (average) 000 0
Tons per year Tons per day (average) 000 0
00 0
002 275,000 1,100
· · · · · · · · · · · · · · · · · · ·
Inspections
Facility inspected by Illinois EPA, Des Plaines Regional Office
Contacts
wner Operator
Own and Country Transfer LLC Heartland Recycling LLC 201 W. Canal Bank Road 6201 W. Canal Bank Road
201 W. Canal Bank Road 6201 W. Canal Bank Road Forest View, IL 60402 Forest View, IL 60402
₹ 708-458-9800 ₹ 708-458-9800

	County	Cook
	Municipality	Glenview
	Location	3 Providence Drive
	Location 🕿	773-242-1977
	Hours of operation	Mon Fri.: 6 a.m 9 p.m.; Sat.: 6 a.m noon
	Wastes accepted	Municipal, landscape waste
	Tipping fee Owner	N/A Solid Waste Agency of Northern Cook Co.
	Operator	Groot Industries Inc.
	Орегани	Groot maustres me.
	Facili	ity Facts
	Identification number	0310630059
	Opened, year	1994
	Facility acreage	7
	Wastes Received	1: 2000, 2001, 2002
	Tons per year	Tons per day (average)
2000	275 057	1.0/1
2000 2001	275,957 298,757	1,061 1,150
2001	299,994	1,150
	277,771	2,101
	Insp	pections
	Facility inspected by	Illinois EPA, Des Plaines Regional Office
	Co	ntacts
Owner		Operator
Solid Waste Agency of	Northern Cook Co.	Groot Industries Inc.
		Fred Folkerts or Robert Cordell
C. Brooke Beal		2500 Landmeier Road
		2500 Landinelei Road
1616 E. Golf Road Des Plaines, IL 60016		Elk Grove Village, IL 60007
1616 E. Golf Road Des Plaines, IL 60016		
1616 E. Golf Road Des Plaines, IL 60016		Elk Grove Village, IL 60007
1616 E. Golf Road Des Plaines, IL 60016		Elk Grove Village, IL 60007
1616 E. Golf Road Des Plaines, IL 60016		Elk Grove Village, IL 60007
1616 E. Golf Road Des Plaines, IL 60016		Elk Grove Village, IL 60007
1616 E. Golf Road Des Plaines, IL 60016		Elk Grove Village, IL 60007
1616 E. Golf Road Des Plaines, IL 60016		Elk Grove Village, IL 60007
1616 E. Golf Road Des Plaines, IL 60016		Elk Grove Village, IL 60007
1616 E. Golf Road		Elk Grove Village, IL 60007
1616 E. Golf Road Des Plaines, IL 60016		Elk Grove Village, IL 60007
1616 E. Golf Road Des Plaines, IL 60016		Elk Grove Village, IL 60007
C. Brooke Beal 1616 E. Golf Road Des Plaines, IL 60016 ■ 847-296-9205		Elk Grove Village, IL 60007
1616 E. Golf Road Des Plaines, IL 60016		Elk Grove Village, IL 60007
616 E. Golf Road es Plaines, IL 60016		Elk Grove Village, IL 60007

2001 0
Location 711 Laramie Ave.
Hours of operation Wastes accepted Landscape waste (leaves) Tipping fee N/A Owner Village of Wilmette Operator Village of Wilmette Facility Facts Identification number 0313305030 Opened, year 1998 Facility acreage 0.2 Wastes Received: 2000, 2001, 2002 Tons per year Tons per day (average) O0 0 0 0 0 0 01 0 0 0 02 8,000 2000 Inspections
Wastes accepted Landscape waste (leaves)
Tipping fee
Owner Village of Wilmette
Facility Facts
Facility Facts Identification number 0313305030
Identification number 0313305030 Opened, year 1998 Facility acreage 0.2
Opened, year 1998
Opened, year 1998
Wastes Received: 2000, 2001, 2002 Tons per year Tons per day (average)
Tons per year Tons per day (average)
Tons per year Tons per day (average)
2000 0 0 0 0 0 0 0 0 0 0 0 0 0 0 0 0 0
2001 0 0 2002 8,000 200 Inspections
2001 0 0 2002 8,000 200 Inspections
Inspections
Inspections
Facility inspected by Illinois EPA, Des Plaines Regional Office
Contacts
Owner Operator
Village of Wilmette Village of Wilmette
1200 Wilmette Ave. 1200 Wilmette Ave.
Wilmette, IL 60091-0400 Wilmette, IL 60091-0400
☎ 847-251-2700 ☎ 847-251-2700

Inspections Facility inspected by Illinois EPA, Des Plaines Regional Office Contacts Viner Operator Village of Winnetka, Public Works Even Saunders OGreen Bay Road	County	Cook
Location	Municipality	Winnetka
Hours of operation Wastes accepted Indicates ac		501 Green Bay Road
Wastes accepted landscape waste only* Tipping fee N/A Owner Village of Winnetka, Public Works Operator Oscillator Operator Oscillator Operator Oscillator Operator Oscillator Operator Oscillator Operator Oscillator Operator		
Tipping fee Owner Village of Winnetka, Public Works Operator Village of Winnetka, Public Works In be stored for up to 72 hours as of 9-30-02. Facility Facts Identification number Opened, year 2001 Facility acreage N/A mitted to operate on 4-30-01. Wastes Received: 2000, 2001, 2002 Tons per year Tons per day (average) Tons per day (average) Inspections Facility inspected by Illinois EPA, Des Plaines Regional Office Contacts Village of Winnetka, Public Works Village of Winnetka, Public Works Village of Winnetka, Public Works Steven Saunders Office Bay Road Innetka, IL 60093 Village of Winnetka, IL 60093		Mon Fri. 7 a.m 5:30 p.m.; Sat. 7 a.m 3:30 p.m.
Owner Village of Winnetka, Public Works Operator Village of Winnetka, Public Works Note that the stored for up to 72 hours as of 9-30-02. Facility Facts		
Operator Village of Winnetka, Public Works		
Facility Facts Identification number 0313330001		
Identification number 0313330001 Opened, year 2001		Village of Winnetka, Public Works
Identification number 0313330001	•	ity Facts
Opened, year 2001 Facility acreage N/A Inspections Inspections Contacts Inspection Inspection Contacts Opened, year 2001 Openador Openador		
Facility acreage N/A Timitted to operate on 4-30-01. Wastes Received: 2000, 2001, 2002 Tons per year Tons per day (average) 00 0 0 0 01 0 0 02 0 0 05 07 08 Inspections Facility inspected by Illinois EPA, Des Plaines Regional Office Contacts Vener Operator Uage of Winnetka, Public Works Village of Winnetka, Public Works		
Wastes Received: 2000, 2001, 2002 Tons per year Tons per day (average) 00 0 0 0 01 0 0 02 0 0 02 0 0 05 0 0 06 0 0 07 0 0 08 0 0 09 0 0 0 09 0 0 0 09 0 0 0 09 0 0 0 0		
Wastes Received: 2000, 2001, 2002 Tons per year Tons per day (average) 00 0 0 0 01 0 0 02 0 05 Inspections Facility inspected by Illinois EPA, Des Plaines Regional Office Contacts Viner Operator Uage of Winnetka, Public Works Village of Winnetka, Public Works		IVA
Tons per year Tons per day (average) 00 0 0 0 01 0 0 02 0 0 Inspections Facility inspected by Illinois EPA, Des Plaines Regional Office Contacts Vier Operator lage of Winnetka, Public Works Even Saunders OGreen Bay Road Innetka, IL 60093 Tons per day (average) OU OU OU OU OU OU OU OU OU O		d: 2000, 2001, 2002
Inspections Facility inspected by Illinois EPA, Des Plaines Regional Office Contacts Village of Winnetka, Public Works Even Saunders Office Steven Saunders Office Steven Saunders Office Bay Road Innetka, IL 60093 Winnetka, IL 60093		
Inspections Facility inspected by Illinois EPA, Des Plaines Regional Office Contacts Village of Winnetka, Public Works Even Saunders Office Steven Saunders Office Steven Saunders Office Bay Road Innetka, IL 60093 Winnetka, IL 60093		
Inspections Facility inspected by Illinois EPA, Des Plaines Regional Office Contacts Viner Operator Village of Winnetka, Public Works Viven Saunders O Green Bay Road North R		
Inspections Facility inspected by Illinois EPA, Des Plaines Regional Office Contacts Viner Operator Uage of Winnetka, Public Works Village of Winnetka, Village of W		
Facility inspected by Illinois EPA, Des Plaines Regional Office Contacts Viner Operator Village of Winnetka, Public Works Even Saunders O Green Bay Road	02 0	0
Facility inspected by Illinois EPA, Des Plaines Regional Office Contacts Viner Operator Village of Winnetka, Public Works Even Saunders O Green Bay Road		
Contacts Willage of Winnetka, Public Works Village of Winnetka, Public Works Village of Winnetka, Public Works Steven Saunders O Green Bay Road Innetka, IL 60093 Contacts Village of Winnetka, Public Works Steven Saunders Minnetka, IL 60093	Ins	pections
viner Operator Village of Winnetka, Public Works vven Saunders O Green Bay Road nnetka, IL 60093 Operator Village of Winnetka, Public Works Steven Saunders Offeen Bay Road Winnetka, IL 60093	77 W	HI. , EDV D. DI., D. , 1000.
viner Operator Village of Winnetka, Public Works vven Saunders O Green Bay Road nnetka, IL 60093 Operator Village of Winnetka, Public Works Steven Saunders Steven Saunders Minnetka, IL 60093	Facility inspected by	Illinois EPA, Des Plaines Regional Office
lage of Winnetka, Public Works Village of Winnetka, Public Works ven Saunders O Green Bay Road nnetka, IL 60093 Village of Winnetka, Public Works Steven Saunders Village of Winnetka, Public Works Village of Winnetka, Public Works Winnetka, IL 60093		
ven Saunders O Green Bay Road nnetka, IL 60093 Steven Saunders 510 Green Bay Road Winnetka, IL 60093	Co	ontacts
O Green Bay Road nnetka, IL 60093 510 Green Bay Road Winnetka, IL 60093	Owner	ontacts Operator
nnetka, IL 60093 Winnetka, IL 60093	Co Owner Village of Winnetka, Public Works	Ontacts Operator Village of Winnetka, Public Works
	Owner Village of Winnetka, Public Works Steven Saunders	Ontacts Operator Village of Winnetka, Public Works Steven Saunders
647-301-0031 • 647-301-0031	Owner Village of Winnetka, Public Works teven Saunders 10 Green Bay Road	Ontacts Operator Village of Winnetka, Public Works Steven Saunders 510 Green Bay Road
	wner llage of Winnetka, Public Works even Saunders 0 Green Bay Road innetka, IL 60093	Ontacts Operator Village of Winnetka, Public Works Steven Saunders 510 Green Bay Road Winnetka, IL 60093
	wner illage of Winnetka, Public Works even Saunders 10 Green Bay Road Tinnetka, IL 60093	Ontacts Operator Village of Winnetka, Public Works Steven Saunders 510 Green Bay Road Winnetka, IL 60093
	wner Illage of Winnetka, Public Works even Saunders 0 Green Bay Road Tinnetka, IL 60093	Ontacts Operator Village of Winnetka, Public Works Steven Saunders 510 Green Bay Road Winnetka, IL 60093
	wner llage of Winnetka, Public Works even Saunders 0 Green Bay Road innetka, IL 60093	Ontacts Operator Village of Winnetka, Public Works Steven Saunders 510 Green Bay Road Winnetka, IL 60093
	wner Illage of Winnetka, Public Works even Saunders 0 Green Bay Road innetka, IL 60093	Ontacts Operator Village of Winnetka, Public Works Steven Saunders 510 Green Bay Road Winnetka, IL 60093
	wner Illage of Winnetka, Public Works even Saunders 0 Green Bay Road Tinnetka, IL 60093	Ontacts Operator Village of Winnetka, Public Works Steven Saunders 510 Green Bay Road Winnetka, IL 60093
	wner Illage of Winnetka, Public Works even Saunders 0 Green Bay Road Tinnetka, IL 60093	Ontacts Operator Village of Winnetka, Public Works Steven Saunders 510 Green Bay Road Winnetka, IL 60093
	wner illage of Winnetka, Public Works even Saunders 10 Green Bay Road Vinnetka, IL 60093	Ontacts Operator Village of Winnetka, Public Works Steven Saunders 510 Green Bay Road Winnetka, IL 60093
	wner Illage of Winnetka, Public Works even Saunders 0 Green Bay Road Tinnetka, IL 60093	Ontacts Operator Village of Winnetka, Public Works Steven Saunders 510 Green Bay Road Winnetka, IL 60093
	vner llage of Winnetka, Public Works even Saunders 0 Green Bay Road nnetka, IL 60093	Ontacts Operator Village of Winnetka, Public Works Steven Saunders 510 Green Bay Road Winnetka, IL 60093
	Control Contro	Ontacts Operator Village of Winnetka, Public Works Steven Saunders 510 Green Bay Road Winnetka, IL 60093
	Co Owner Village of Winnetka, Public Works	Ontacts Operator Village of Winnetka, Public Works Steven Saunders 510 Green Bay Road Winnetka, IL 60093
	Control Contro	Ontacts Operator Village of Winnetka, Public Works Steven Saunders 510 Green Bay Road Winnetka, IL 60093
	Winer illage of Winnetka, Public Works even Saunders 10 Green Bay Road Vinnetka, IL 60093	Ontacts Operator Village of Winnetka, Public Works Steven Saunders 510 Green Bay Road Winnetka, IL 60093
	Wner Ilage of Winnetka, Public Works even Saunders 0 Green Bay Road innetka, IL 60093	Ontacts Operator Village of Winnetka, Public Works Steven Saunders 510 Green Bay Road Winnetka, IL 60093

County	Kane
Municipality	South Elgin
Location	Area 4 of Woodland II, 7 N. 500 Route 25*
Location 🕿	847-741-0219
Hours of operation	N/A
Wastes accepted	Landscape waste only*
Tipping fee	N/A
Owner	Oak Brook Bank, Trust #8-1735
Operator	Waste Management of Illinois Inc.**
Site will move in Spring 2002. Inactive in 2002.	
Facili	ity Facts
Identification number	0894830005
Opened, year	1995
Facility acreage	<1
Certificate of Closure pending.	
Wastes Received	1: 2000, 2001, 2002
Tons per year	Tons per day (average)

	Tons per year	Tons per day (average)
2000	0	0
2001	0	0
2002	0	0

Inspections

Facility inspected by Illinois EPA, Des Plaines Regional Office

Contacts

Owner Operator

Oak Brook Bank, Trust #8-1735 Kathy Blumenthal or Adriana Rodek 1400 W. 16th St. Oak Brook, IL 60521 **2** 630-571-1050

Waste Management of Illinois Inc.** Ian Johnson or Michael J. Wiersema 7 N. 500 Route 25, P.O. Box 364 South Elgin, IL 60177 **2** 630-232-7664

^{**}A subsidiary of Waste Management Inc. Midwest, 1001 Fannin, Suite 4000, Houston, TX 77002 * 713-512-6200. Regional Office: Waste Management of Illinois Inc., 720 Butterfield Road, Lombard, IL 60148 * 630-572-8800

Cou	unty Lake
Municipa	
Loca	
Location	
Hours of opera	tion Mon Fri. 7 a.m 3:30 p.m.
Wastes accep	
Tipping	
	vner City of Zion, Public Works Dept.
Opera	
*Maximum volume of waste stored shall be less than 400	·
	Facility Facts
Identification nun	nber 0972005048
Opened,	year 2001*
Facility acre	eage 1
*Permitted to operate 8-27-01.	
Wastes Rec	ceived: 2000, 2001, 2002
Tons per year	Tons per day (average)
2000 0	0
2001 209	0
2002 960	0
Average tons per day is unknown.	U
Average tons per day is unknown.	
	Inspections
	Inspections
Facility inspected	
Facility inspected	d by Illinois EPA, Des Plaines Regional Office & Lake County Health Department
	d by Illinois EPA, Des Plaines Regional Office & Lake County
Owner	d by Illinois EPA, Des Plaines Regional Office & Lake County Health Department Contacts Operator
Owner City of Zion, Public Works Dept.	d by Illinois EPA, Des Plaines Regional Office & Lake County Health Department Contacts Operator City of Zion, Public Works Dept.
Owner City of Zion, Public Works Dept. Ron Colangelo or Charlie Fisher	Illinois EPA, Des Plaines Regional Office & Lake County Health Department Contacts Operator City of Zion, Public Works Dept. Ron Colangelo or Charlie Fisher
Owner City of Zion, Public Works Dept. Ron Colangelo or Charlie Fisher 2828 Sheridan Road	d by Illinois EPA, Des Plaines Regional Office & Lake County Health Department Contacts Operator City of Zion, Public Works Dept.
Owner City of Zion, Public Works Dept. Ron Colangelo or Charlie Fisher 2828 Sheridan Road Zion, IL 60099	Illinois EPA, Des Plaines Regional Office & Lake County Health Department Contacts Operator City of Zion, Public Works Dept. Ron Colangelo or Charlie Fisher 2828 Sheridan Road
Owner City of Zion, Public Works Dept. Ron Colangelo or Charlie Fisher	Illinois EPA, Des Plaines Regional Office & Lake County Health Department Contacts Operator City of Zion, Public Works Dept. Ron Colangelo or Charlie Fisher 2828 Sheridan Road Zion, IL 60099
Owner City of Zion, Public Works Dept. Ron Colangelo or Charlie Fisher 2828 Sheridan Road Zion, IL 60099	Illinois EPA, Des Plaines Regional Office & Lake County Health Department Contacts Operator City of Zion, Public Works Dept. Ron Colangelo or Charlie Fisher 2828 Sheridan Road Zion, IL 60099
Owner City of Zion, Public Works Dept. Ron Colangelo or Charlie Fisher 2828 Sheridan Road Zion, IL 60099	Illinois EPA, Des Plaines Regional Office & Lake County Health Department Contacts Operator City of Zion, Public Works Dept. Ron Colangelo or Charlie Fisher 2828 Sheridan Road Zion, IL 60099
Owner City of Zion, Public Works Dept. Ron Colangelo or Charlie Fisher 2828 Sheridan Road Zion, IL 60099	Illinois EPA, Des Plaines Regional Office & Lake County Health Department Contacts Operator City of Zion, Public Works Dept. Ron Colangelo or Charlie Fisher 2828 Sheridan Road Zion, IL 60099
Owner City of Zion, Public Works Dept. Ron Colangelo or Charlie Fisher 2828 Sheridan Road Zion, IL 60099	Illinois EPA, Des Plaines Regional Office & Lake County Health Department Contacts Operator City of Zion, Public Works Dept. Ron Colangelo or Charlie Fisher 2828 Sheridan Road Zion, IL 60099
Owner City of Zion, Public Works Dept. Ron Colangelo or Charlie Fisher 2828 Sheridan Road Zion, IL 60099	Illinois EPA, Des Plaines Regional Office & Lake County Health Department Contacts Operator City of Zion, Public Works Dept. Ron Colangelo or Charlie Fisher 2828 Sheridan Road Zion, IL 60099
Owner City of Zion, Public Works Dept. Ron Colangelo or Charlie Fisher 2828 Sheridan Road Zion, IL 60099	Illinois EPA, Des Plaines Regional Office & Lake County Health Department Contacts Operator City of Zion, Public Works Dept. Ron Colangelo or Charlie Fisher 2828 Sheridan Road Zion, IL 60099
Owner City of Zion, Public Works Dept. Ron Colangelo or Charlie Fisher 2828 Sheridan Road Zion, IL 60099	Illinois EPA, Des Plaines Regional Office & Lake County Health Department Contacts Operator City of Zion, Public Works Dept. Ron Colangelo or Charlie Fisher 2828 Sheridan Road Zion, IL 60099
Owner City of Zion, Public Works Dept. Ron Colangelo or Charlie Fisher 2828 Sheridan Road Zion, IL 60099	Illinois EPA, Des Plaines Regional Office & Lake County Health Department Contacts Operator City of Zion, Public Works Dept. Ron Colangelo or Charlie Fisher 2828 Sheridan Road Zion, IL 60099
Owner City of Zion, Public Works Dept. Ron Colangelo or Charlie Fisher 2828 Sheridan Road Zion, IL 60099	Illinois EPA, Des Plaines Regional Office & Lake County Health Department Contacts Operator City of Zion, Public Works Dept. Ron Colangelo or Charlie Fisher 2828 Sheridan Road Zion, IL 60099
Owner City of Zion, Public Works Dept. Ron Colangelo or Charlie Fisher 2828 Sheridan Road Zion, IL 60099	Illinois EPA, Des Plaines Regional Office & Lake County Health Department Contacts Operator City of Zion, Public Works Dept. Ron Colangelo or Charlie Fisher 2828 Sheridan Road Zion, IL 60099
Owner City of Zion, Public Works Dept. Ron Colangelo or Charlie Fisher 2828 Sheridan Road Zion, IL 60099	Illinois EPA, Des Plaines Regional Office & Lake County Health Department Contacts Operator City of Zion, Public Works Dept. Ron Colangelo or Charlie Fisher 2828 Sheridan Road Zion, IL 60099

C	ounty Will	
Munici		
	cation 2851 Mound Road	
Locati		
Hours of oper	ration Mon Fri.: 6 a.m 4 p.n	n., Sat. 6 a.m noon*
Wastes Acc	cepted Grass, Shrubbery Cuttings	s, Leaves, Tree limbs, Wood chips
	wner CDT Landfill Corp.	•
Оре	erator CDT Landfill Corp.	
*On Saturdays following holidays, hours are 6 a.m 4	p.m.	
Facility Facts		
Identification nu	ımber 1978170005	
Date/Year Open - Date/Year O		
_		
Permit Ex	xpires 7-15-05*	
Facility Inspect		es Division & Illinois EPA, Des
	Plaines Regional Office	
*Permit was renewed on 7-28-00.		
Landscape Waste Received (cu. yds): 2000, 2001 &	2002	
Grass	Leaves	Brush
cu. yds.	cu. yds.	cu. yds.
2000 27,702	15,148	11,243
2001 20,377	7,430	993
· · · · · · · · · · · · · · · · · · ·	· · · · · · · · · · · · · · · · · · ·	
	15 115	0 200
		8,688
Total Landscape Waste Received (tons): 2000, 2001	1 & 2002 r year 17,7	89
Total Landscape Waste Received (tons): 2000, 2001 2000 tons per	1 & 2002 r year 17,7 r year 9,7	189 185
Total Landscape Waste Received (tons): 2000, 2001 2000 tons per 2001 tons per 2002 tons per	1 & 2002 r year 17,7 r year 9,7	189 185
Total Landscape Waste Received (tons): 2000, 2000 2000 tons per 2001 tons per	1 & 2002 r year 17,7 r year 9,7	189 185
Total Landscape Waste Received (tons): 2000, 2001 2000 tons per 2001 tons per 2002 tons per	1 & 2002 r year 17,7 r year 9,7	189 185
Total Landscape Waste Received (tons): 2000, 2001 2000 tons per 2001 tons per 2002 tons per	1 & 2002 r year 17,7 r year 9,7 r year 21,3	189 185 123
Total Landscape Waste Received (tons): 2000, 2000 2000 tons per 2001 tons per 2002 tons per 2002 Amounts Used/Sold (cubic yards) Land Reclamation	1 & 2002 r year 17,7 r year 9,7 r year 21,3 Composted	289 85 223 Chipped/Shredded
Total Landscape Waste Received (tons): 2000, 2000 2000 tons per 2001 tons per 2002 tons per 2002 Amounts Used/Sold (cubic yards) Land Reclamation Daily Landfill Cover	1 & 2002 r year 17,7 r year 9,7 r year 21,3 Composted 0 0	Chipped/Shredded 0 0
Total Landscape Waste Received (tons): 2000, 2000 2000 tons per 2001 tons per 2002 tons per 2002 Amounts Used/Sold (cubic yards) Land Reclamation Daily Landfill Cover Final Landfill Cover	1 & 2002 r year 17,7 r year 9,7 r year 21,3 Composted 0 0 0	Chipped/Shredded 0 0 0
Total Landscape Waste Received (tons): 2000, 2000 2000 tons per 2001 tons per 2002 tons per 2002 Amounts Used/Sold (cubic yards) Land Reclamation Daily Landfill Cover Final Landfill Cover Landscaping	1 & 2002 r year 17,7 r year 9,7 r year 21,3 Composted 0 0 0 17,677	Chipped/Shredded 0 0 0 0
Total Landscape Waste Received (tons): 2000, 2000 2000 tons per 2001 tons per 2002 tons per 2002 Amounts Used/Sold (cubic yards) Land Reclamation Daily Landfill Cover Final Landfill Cover	1 & 2002 r year 17,7 r year 9,7 r year 21,3 Composted 0 0 0	Chipped/Shredded 0 0 0
Total Landscape Waste Received (tons): 2000, 2000 2000 tons per 2001 tons per 2002 tons per 2002 Amounts Used/Sold (cubic yards) Land Reclamation Daily Landfill Cover Final Landfill Cover Landscaping	1 & 2002 r year 17,7 r year 9,7 r year 21,3 Composted 0 0 0 17,677	Chipped/Shredded 0 0 0 0
Total Landscape Waste Received (tons): 2000, 2000 2000 tons per 2001 tons per 2002 tons per 2002 Amounts Used/Sold (cubic yards) Land Reclamation Daily Landfill Cover Final Landfill Cover Landscaping Land Application at Agronomic Rates	1 & 2002 r year 17,7 r year 9,7 r year 21,3 Composted 0 0 17,677 0	Chipped/Shredded 0 0 0 0 0 0
Total Landscape Waste Received (tons): 2000, 2000 2000 tons per 2001 tons per 2002 tons per 2002 Amounts Used/Sold (cubic yards) Land Reclamation Daily Landfill Cover Final Landfill Cover Landscaping Land Application at Agronomic Rates Other	1 & 2002 r year 17,7 r year 9,7 r year 21,3 Composted 0 0 0 17,677 0 0	Chipped/Shredded 0 0 0 0 0 0 0
Total Landscape Waste Received (tons): 2000, 2000 2000 tons per 2001 tons per 2002 tons per 2002 Amounts Used/Sold (cubic yards) Land Reclamation Daily Landfill Cover Final Landfill Cover Landscaping Land Application at Agronomic Rates Other	1 & 2002 r year 17,7 r year 9,7 r year 21,3 Composted 0 0 17,677 0 0 17,677	Chipped/Shredded 0 0 0 0 0 0 0
Total Landscape Waste Received (tons): 2000, 2000 2000 tons per 2001 tons per 2002 tons per 2002 Amounts Used/Sold (cubic yards) Land Reclamation Daily Landfill Cover Final Landfill Cover Landscaping Land Application at Agronomic Rates Other TOTAL	1 & 2002 r year 17,7 r year 9,7 r year 21,3 Composted 0 0 0 17,677 0 0	Chipped/Shredded 0 0 0 0 0 0 0
Total Landscape Waste Received (tons): 2000, 2000 2000 tons per 2001 tons per 2002 tons per 2002 Amounts Used/Sold (cubic yards) Land Reclamation Daily Landfill Cover Final Landfill Cover Landscaping Land Application at Agronomic Rates Other TOTAL Contacts Owner	1 & 2002 r year 17,7 r year 9,7 r year 21,3 Composted 0 0 17,677 0 0 17,677 Operator	Chipped/Shredded 0 0 0 0 0 0 0
Total Landscape Waste Received (tons): 2000, 2000 2000 tons per 2001 tons per 2002 tons per 2002 Amounts Used/Sold (cubic yards) Land Reclamation Daily Landfill Cover Final Landfill Cover Landscaping Land Application at Agronomic Rates Other TOTAL Contacts Owner CDT Landfill Corp.	1 & 2002 r year 17,7 r year 9,7 r year 21,3 Composted 0 0 17,677 0 0 17,677 Operator CDT Landfill Corp.	Chipped/Shredded 0 0 0 0 0 0 0
Total Landscape Waste Received (tons): 2000, 2000 2000 tons per 2001 tons per 2002 tons per 2002 Amounts Used/Sold (cubic yards) Land Reclamation Daily Landfill Cover Final Landfill Cover Landscaping Land Application at Agronomic Rates Other TOTAL Contacts Owner CDT Landfill Corp. Jeffrey Geiss	1 & 2002 r year 17,7 r year 9,7 r year 21,3 Composted 0 0 17,677 0 0 17,677 Operator CDT Landfill Corp. Jeffrey Geiss	Chipped/Shredded 0 0 0 0 0 0 0
Total Landscape Waste Received (tons): 2000, 2000 2000 tons per 2001 tons per 2002 tons per 2002 Amounts Used/Sold (cubic yards) Land Reclamation Daily Landfill Cover Final Landfill Cover Landscaping Land Application at Agronomic Rates Other TOTAL Contacts Owner CDT Landfill Corp.	1 & 2002 r year 17,7 r year 9,7 r year 21,3 Composted 0 0 17,677 0 0 17,677 Operator CDT Landfill Corp.	Chipped/Shredded 0 0 0 0 0 0 0

Chicago Botanic Garden	0.1	
County	Cook	
Municipality Location	Glencoe	Ризавила
Location Location	Southeast of Skokie Lagoon 847-835-5500	rreserve
Hours of operation	Mon Fri.: 7 a.m 2:30 p.	m
Wastes Accepted	Grass, Leaves, Brush	111.
Owner	Cook County Forest Preserve Dist.	
Operator	Chicago Botanic Garden	
Facility Facts		
Identification number	0310990003	
Date/Year Open - Date/Year Closed	6-5-90 -	
Permit Expires		
_	3-1-03*	
Facility Inspected By	Illinois EPA, Des Plaines R	egional Office
Site closed in 2003, Certificate of Closure approved 7-7-03.		
andscape Waste Received (cu. yds): 2000, 2001 & 2002		
Grass	Leaves	Brush
cu. yds.	cu. yds.	cu. yds.
000 864	1,865	4,423
001 1,057	1,618	2,330
193	499	991
2001 tons per year 2002 tons per year	1,21	
002 Amounts Used/Sold (cubic yards)		
	Composted	Chipped/Shredded
Land Reclamation	0	0
Daily Landfill Cover	0	0
Final Landfill Cover	0	0
Landscaping	0	1,671
Land Application at Agronomic Rates	0	0
Other	0	0
TOTAL	0	1,671
IOIAL	U	1,0/1
Contacts		
	Operator	
Owner		
Owner Cook County Forest Preserve Dist.	Chicago Botanic Garden	
Cook County Forest Preserve Dist. Cynthia L. Baker	Cynthia L. Baker	
Cook County Forest Preserve Dist. Cynthia L. Baker 36 N. Harlem Ave.	Cynthia L. Baker P.O. Box 400	
Cook County Forest Preserve Dist. Cynthia L. Baker	Cynthia L. Baker	

CID RDF #4 Compost Facility (C)		
	losea)	
	unty Cook	
Municip		
	ation 138th Street & I-94 (Cal	lumet Expressway)
Locatio		
Hours of opera		
Wastes Acco	•	
	wner Waste Management of I	
Oper	rator Waste Management of I	llinois inc.**
Facility Facts		
Identification nu	mber 0310390001	
Date/Year Open - Date/Year C		
Permit Ex		
Facility Inspecte		onment & Illinois EPA, Des Plaines
*Site was idle during rest of 2000 & 2001 until certified closed on 2-28-01; permit allowed to expire.		d to expire.
Landscape Waste Received (cu. yds): 2000, 2001 & 2	2002	
Grass	Leaves	Brush
cu. yds.	cu. yds.	cu. yds.
2000 0	0	0
2001 0	0	0
2002	0	0
Total Landscape Waste Received (tons): 2000, 2001 2000 tons per 2001 tons per	year year	0
2002 tons per	year	0
2002 Amounts Used/Sold (cubic yards)		
	Composted	Chipped/Shredded
Land Reclamation	0	0
Daily Landfill Cover	0	0
Final Landfill Cover	0	0
Landscaping	0	0
Land Application at Agronomic Rates	0	0
Other	0	0
TOTAL	0	0
Contacts		
Owner	Operator	
Waste Management of Illinois Inc.** Scott Combis P.O. Box 1309	Waste Management of Ill Scott Combis P.O. Box 1309	inois Inc.**

**A subsidiary of Waste Management Inc. Midwest, 1001 Fannin, Suite 4000, Houston, TX $\,77002 \, * \,713-512-6200$. Regional Office: Waste Management of Illinois Inc., 720 Butterfield Road, Lombard, IL $\,60148 \, * \,630-572-8800$

Cou	inty McHenry	
Municipa	3	
Loca		kup Ave.
Location		
Hours of opera		4 p.m. March-Nov.
Wastes Accep	teaves, Brush, Tree Li Tree City of Crystal Lake, F	
Opera		
Total volume of leaves, woodchips and finished compost	, , , , , , , , , , , , , , , , , , ,	0 0 1
Facility Facts		
Identification num	nber 1110150034	
Date/Year Open - Date/Year Clo		
Permit Exp		
Facility Inspected	McHenry County Heal Regional Office	hth Dept. & Illinois EPA, Des Plaines
Permit renewed for five more years on 5-15-00.		
Landscape Waste Received (cu. yds): 2000, 2001 & 20	002	
Grass	Leaves	Brush
cu. yds.	cu. yds.	cu. yds.
2000 0	9,015	6,533
2001 0	11,119	8,140
2002 0	11,543	6,917
Fotal Landscape Waste Received (tons): 2000, 2001 & 2000 tons per y		2,783
2000 tons per y 2001 tons per y	year year	2,783 3,445 3,346
2000 tons per y	year year	3,445
2000 tons per y 2001 tons per y 2002 tons per y	year year	3,445
2000 tons per y 2001 tons per y 2002 tons per y	year year	3,445
2000 tons per y 2001 tons per y 2002 tons per y	vear vear	3,445 3,346
2000 tons per y 2001 tons per y 2002 tons per y 2002 Amounts Used/Sold (cubic yards)	vear vear Composted	3,445 3,346 Chipped/Shredded
2000 tons per y 2001 tons per y 2002 tons per y 2002 Amounts Used/Sold (cubic yards) Land Reclamation Daily Landfill Cover	cear cear cear Composted 0	3,445 3,346 Chipped/Shredded 0 0
2000 tons per y 2001 tons per y 2002 tons per y 2002 Amounts Used/Sold (cubic yards) Land Reclamation Daily Landfill Cover Final Landfill Cover	Composted 0 0 0	3,445 3,346 Chipped/Shredded 0 0 0
2000 tons per y 2001 tons per y 2002 tons per y 2002 Amounts Used/Sold (cubic yards) Land Reclamation Daily Landfill Cover Final Landfill Cover Landscaping	Composted 0 0 0 0 650	3,445 3,346 Chipped/Shredded 0 0 0 1,730
2000 tons per y 2001 tons per y 2002 tons per y 2002 Amounts Used/Sold (cubic yards) Land Reclamation Daily Landfill Cover Final Landfill Cover Landscaping Land Application at Agronomic Rates	Composted 0 0 0 0 650	3,445 3,346 Chipped/Shredded 0 0 0 1,730 0
2000 tons per y 2001 tons per y 2002 tons per y 2002 Amounts Used/Sold (cubic yards) Land Reclamation Daily Landfill Cover Final Landfill Cover Landscaping Land Application at Agronomic Rates Other	Composted 0 0 0 0 650 0	3,445 3,346 Chipped/Shredded 0 0 0 1,730 0 0
2000 tons per y 2001 tons per y 2002 tons per y 2002 Amounts Used/Sold (cubic yards) Land Reclamation Daily Landfill Cover Final Landfill Cover Landscaping Land Application at Agronomic Rates Other TOTAL	Composted 0 0 0 0 650	3,445 3,346 Chipped/Shredded 0 0 0 1,730 0
2000 tons per y 2001 tons per y 2002 tons per y 2002 Amounts Used/Sold (cubic yards) Land Reclamation Daily Landfill Cover Final Landfill Cover Landscaping Land Application at Agronomic Rates Other TOTAL Used, not sold	Composted 0 0 0 0 650 0	3,445 3,346 Chipped/Shredded 0 0 0 1,730 0 0
2000 tons per y 2001 tons per y 2002 tons per y 2002 Amounts Used/Sold (cubic yards) Land Reclamation Daily Landfill Cover Final Landfill Cover Landscaping Land Application at Agronomic Rates Other TOTAL Used, not sold	Composted 0 0 0 0 650 0 0 650	3,445 3,346 Chipped/Shredded 0 0 0 1,730 0 0
2000 tons per y 2001 tons per y 2002 tons per y 2002 Amounts Used/Sold (cubic yards) Land Reclamation Daily Landfill Cover Final Landfill Cover Landscaping Land Application at Agronomic Rates Other TOTAL Used, not sold Contacts	Composted 0 0 0 0 650 0	3,445 3,346 Chipped/Shredded 0 0 0 1,730 0 0
2000 tons per y 2001 tons per y 2002 tons per y 2002 Amounts Used/Sold (cubic yards) Land Reclamation Daily Landfill Cover Final Landfill Cover Landscaping Land Application at Agronomic Rates Other TOTAL Used, not sold Contacts Owner	Composted	3,445 3,346 Chipped/Shredded 0 0 1,730 0 1,730 0 1,730
2000 tons per y 2001 tons per y 2002 tons per y 2002 Amounts Used/Sold (cubic yards) Land Reclamation Daily Landfill Cover Final Landfill Cover Landscaping Land Application at Agronomic Rates Other TOTAL Used, not sold Contacts Owner City of Crystal Lake, Engineering Dept.	Composted 0 0 0 0 650 0 0 650	3,445 3,346 Chipped/Shredded 0 0 1,730 0 1,730 0 1,730
2001 tons per y 2002 tons per y 2002 Amounts Used/Sold (cubic yards) Land Reclamation Daily Landfill Cover Final Landfill Cover Landscaping Land Application at Agronomic Rates Other TOTAL Used, not sold Contacts Owner City of Crystal Lake, Engineering Dept. Clyde F. Wakefield P.O. Box 597	Composted Composted 0 0 0 650 0 650 0 650 Operator City of Crystal Lake, En Clyde F. Wakefield P.O. Box 597	3,445 3,346 Chipped/Shredded 0 0 1,730 0 1,730 0 1,730 ngineering Dept.
2000 tons per y 2001 tons per y 2002 tons per y 2002 Amounts Used/Sold (cubic yards) Land Reclamation Daily Landfill Cover Final Landfill Cover Landscaping Land Application at Agronomic Rates Other TOTAL Used, not sold Contacts Owner City of Crystal Lake, Engineering Dept. Clyde F. Wakefield	Composted Composted 0 0 0 650 0 650 0 650 Operator City of Crystal Lake, Er Clyde F. Wakefield	3,445 3,346 Chipped/Shredded 0 0 1,730 0 1,730 0 1,730 ngineering Dept.

County	Cook	
Municipality	Des Plaines	
Location	1111 Joseph Schwab Road	
Location 2	847-391-5650	
Hours of operation	N/A	
Wastes Accepted	N/A	71
Owner Operator	City of Des Plaines, Public V Jerome Matula	VOTKS
Орстают	Jerome Matura	
Cacility Facts		
Identification number	0310630003	
Date/Year Open - Date/Year Closed	2-15-91 -	
Permit Expires	1-10-04	
_		. 1000
Facility Inspected By	Illinois EPA, Des Plaines Re	gional Office
andscape Waste Received (cu. yds): 2000, 2001 & 2002		
Grass	Leaves	Brush
cu. yds.	cu. yds.	cu. yds.
000 0	0	0
001 0	0	0
002 0	0	0
2000 tons per year 2001 tons per year	0 0	
2002 tons per year	0	
002 Amounts Used/Sold (cubic yards)		
	Composted	Chipped/Shredded
Land Reclamation	0	0
Daily Landfill Cover	0	0
Final Landfill Cover	0	0
Landscaping	0	0
	0	0
	U	
Land Application at Agronomic Rates	0	
Other	0	0
	0	0
Other TOTAL		
Other		
Other TOTAL Contacts Owner	0 Operator	
Other TOTAL Contacts Owner City of Des Plaines, Public Works	Operator Jerome Matula	
Other TOTAL Contacts Owner City of Des Plaines, Public Works erry A. Lecocq	Operator Jerome Matula Jerry A. Leeocq	
Other TOTAL Contacts Owner City of Des Plaines, Public Works	Operator Jerome Matula	

DK-Lake Bluff		
County	Lake	
Municipality	Lake Bluff	
Location	664 Rockland Road	
Location 🖀	847-234-0774	~ -
Hours of operation		p.m.; Sat.: 7 a.m noon
Wastes Accepted Owner		
Operator	DK Recycling Systems	Inc **
*For City of Lake Bluff only.	Dix recycling bystems	inc.
Facility Facts		
Identification number	0970750012	
Date/Year Open - Date/Year Closed	8-2-95 -	
Permit Expires	7-15-05	
Facility Inspected By		ept. & Illinois EPA, Des Plaines Regiona
	Office	
Permit renewed for five years on 3-23-00.		
Landscape Waste Received (cu. yds): 2000, 2001 & 2002		
Grass	Leaves	Brush
cu. yds.	cu. yds.	cu. yds.
2000 1,410	1,962	993
2001 2,137	2,193	1,335
2002 2,573	3,330	1,885
Total Landscape Waste Received (tons): 2000, 2001 & 20	002	
2000 tons per year		1,105
2001 tons per year		1,494
2002 tons per year		1,978
2002 Amounts Used/Sold (cubic yards)		
	Composted	Chipped/Shredded
Land Reclamation	0	0
Daily Landfill Cover	0	0
Final Landfill Cover	0	0
Landscaping	2,336	0
Land Application at Agronomic Rates	0	0
Other	0	0
TOTAL	2,336	0
Contacts		
Contacts Owner	Operator	

Village of Lake Bluff Mayor or Public Works 40 E. Center Ave. Lake Bluff, IL 60044 \$\mathbb{2}\$ 847-866-2940 DK Recycling Systems Inc.**
Thomas R. Scheidt
P.O. Box 412
Lake Bluff, IL 60044
847-234-5499

^{**}New operator as of May 1, 2003 is DK Organics LLC, 725 N. Skokie Hwy., Lake Bluff, IL 60044*847-234-5499.

Identification number 0894380047			unty Kane	
Location				
Hours of operation N/A Wastes Accepted N/A Owner City of Elgin Operator Operator				th of Route 20
Wastes Accepted N/A Owner City of Elgin City of Elgin				
City of Elgin				
City of Elgin				
Identification number 0894380047				
Identification number 0894380047	Facility Facts			
Permit Expires 2-1-06 Facility Inspected By Illinois EPA, Des Plaines Regional Office		Identification nun	nber 0894380047	
Permit Expires 2-1-06 Facility Inspected By Illinois EPA, Des Plaines Regional Office		Date/Year Open - Date/Year Cl	osed 9-12-91 - 11-7-01	
Certificate of Closure issued 11-7-01.		Permit Exp	•	
Candscape Waste Received (cu. yds): 2000, 2001 & 2002		Facility Inspected	d By Illinois EPA, Des Plaines	Regional Office
Grass Cu. yds. Cu. yds. Cu. yds. Cu. yds.				
Cu. yds. Cu. yds. Cu. yds. Cu. yds.	Landscape Waste	<u>-</u>		
15,000 0 0 0 0 0 0 0 0 0				
Composted Chipped/Shreddee	2000		-	
Composted Chipped/Shreddee				
Total Landscape Waste Received (tons): 2000, 2001 & 2002				
Composted Chipped/Shredded Land Reclamation 0 0 Daily Landfill Cover 0 0 Final Landfill Cover 0 0 Landscaping 0 0 Land Application at Agronomic Rates 0 0 Other 0 0 TOTAL 0 0 Contacts Owner Operator City of Elgin City of Elgin Fish Powell Tish Powell 150 Dexter Court 150 Dexter Court Elgin, IL 60120 Elgin, IL 60120	Fotal Landscape	2000 tons per	year 3,0	
Land Reclamation 0 0 Daily Landfill Cover 0 0 Final Landfill Cover 0 0 Landscaping 0 0 Land Application at Agronomic Rates 0 0 Other 0 0 TOTAL 0 0 Contacts Operator City of Elgin City of Elgin City of Elgin Tish Powell 150 Dexter Court 150 Dexter Court Elgin, IL 60120	Total Landscape	2000 tons per 2001 tons per 20	year 3,0	0
Daily Landfill Cover 0 0 Final Landfill Cover 0 0 Landscaping 0 0 Land Application at Agronomic Rates 0 0 Other 0 0 TOTAL 0 0 Contacts Operator City of Elgin City of Elgin City of Elgin Tish Powell 150 Dexter Court 150 Dexter Court Elgin, IL 60120		2000 tons per 2001 tons per 2002 tons per 2002 tons per 2003 tons per 2005 tons per 20	year 3,0	0
Final Landfill Cover 0 0 Landscaping 0 0 Land Application at Agronomic Rates 0 0 Other 0 0 TOTAL 0 0 Contacts Court City of Elgin City of Elgin Tish Powell Tish Powell 150 Dexter Court Elgin, IL 60120 Elgin, IL 60120 Counter City of Elgin City of Elgin City of Elgin City of Elgin City of Elgin City of Elgin City of		2000 tons per 2001 tons per 2002 tons per 2002 tons per 2002 tons per 2008 tons per 20	year 3,0 year	0
Landscaping 0 0 Land Application at Agronomic Rates 0 0 Other 0 0 TOTAL 0 0 Contacts Operator City of Elgin City of Elgin Tish Powell Tish Powell 150 Dexter Court 150 Dexter Court Elgin, IL 60120 Elgin, IL 60120		2000 tons per 2001 tons per 2002 tons per 2002 tons per 2002 tons per 2008 tons per 20	year 3,0 year year Composted	0 0 Chipped/Shredded
Land Application at Agronomic Rates 0 0 Other 0 0 TOTAL 0 0 Contacts Operator City of Elgin City of Elgin Tish Powell Tish Powell 150 Dexter Court 150 Dexter Court Elgin, IL 60120 Elgin, IL 60120		2000 tons per 2001 tons per 2002 tons per 2002 tons per 2002 tons per 2008 tons per 20	year 3,0 year year Composted 0	Chipped/Shredded
Other 0 0 TOTAL 0 0 Contacts Operator City of Elgin City of Elgin Tish Powell Tish Powell 150 Dexter Court 150 Dexter Court Elgin, IL 60120 Elgin, IL 60120		2000 tons per 2001 tons per 2002 tons per 2002 tons per 2002 tons per 2002 tons per 2003 tons per 2004 tons per 2005 tons per 20	year year Composted 0 0	Chipped/Shredded
TOTAL 0 0 Contacts Operator City of Elgin City of Elgin Tish Powell Tish Powell 150 Dexter Court 150 Dexter Court 150 Dexter Court Elgin, IL 60120		2000 tons per y 2001 tons per y 2002 tons per y 2002 tons per y ed/Sold (cubic yards) Land Reclamation Daily Landfill Cover Final Landfill Cover	year year Composted 0 0 0	Chipped/Shredded 0 0 0
TOTAL 0 0	2002 Amounts Us	2000 tons per y 2001 tons per y 2002 tons per y ed/Sold (cubic yards) Land Reclamation Daily Landfill Cover Final Landfill Cover Landscaping	year year Composted 0 0 0 0	0 0 Chipped/Shredded 0 0 0
Owner Operator City of Elgin City of Elgin Tish Powell Tish Powell 150 Dexter Court Elgin, IL 60120 Elgin, IL 60120	2002 Amounts Us	2000 tons per y 2001 tons per y 2002 tons per y ed/Sold (cubic yards) Land Reclamation Daily Landfill Cover Final Landfill Cover Landscaping on at Agronomic Rates	year year Composted 0 0 0 0 0	Chipped/Shredded 0 0 0 0 0 0 0 0 0 0
Owner Operator City of Elgin City of Elgin Tish Powell Tish Powell 150 Dexter Court 150 Dexter Court Elgin, IL 60120 Elgin, IL 60120	2002 Amounts Us	2000 tons per y 2001 tons per y 2002 tons per y 2002 tons per y ed/Sold (cubic yards) Land Reclamation Daily Landfill Cover Final Landfill Cover Landscaping on at Agronomic Rates Other	year year Composted 0 0 0 0 0 0 0	Chipped/Shredded 0 0 0 0 0 0 0 0 0 0 0
City of Elgin City of Elgin Tish Powell Tish Powell 150 Dexter Court Elgin, IL 60120 City of Elgin Tish Powell 150 Dexter Court Elgin, IL 60120	2002 Amounts Use	2000 tons per y 2001 tons per y 2002 tons per y 2002 tons per y ed/Sold (cubic yards) Land Reclamation Daily Landfill Cover Final Landfill Cover Landscaping on at Agronomic Rates Other	year year Composted 0 0 0 0 0 0 0	Chipped/Shredded 0 0 0 0 0 0 0 0 0 0 0
Tish Powell Tish Powell 150 Dexter Court Elgin, IL 60120 Tish Powell 150 Dexter Court Elgin, IL 60120	2002 Amounts Use Land Applicati Contacts	2000 tons per y 2001 tons per y 2002 tons per y 2002 tons per y ed/Sold (cubic yards) Land Reclamation Daily Landfill Cover Final Landfill Cover Landscaping on at Agronomic Rates Other	year year Composted 0 0 0 0 0 0 0 0 0 0	Chipped/Shredded 0 0 0 0 0 0 0 0 0 0 0
150 Dexter Court 150 Dexter Court Elgin, IL 60120 Elgin, IL 60120	2002 Amounts Use Land Applicati Contacts Owner	2000 tons per y 2001 tons per y 2002 tons per y 2002 tons per y ed/Sold (cubic yards) Land Reclamation Daily Landfill Cover Final Landfill Cover Landscaping on at Agronomic Rates Other	year year Composted 0 0 0 0 0 0 0 0 0 O O O O O O O O O O	Chipped/Shredded 0 0 0 0 0 0 0 0 0 0 0
Elgin, IL 60120 Elgin, IL 60120	Land Applicati Contacts Owner City of Elgin	2000 tons per y 2001 tons per y 2002 tons per y 2002 tons per y ed/Sold (cubic yards) Land Reclamation Daily Landfill Cover Final Landfill Cover Landscaping on at Agronomic Rates Other	year year Composted 0 0 0 0 0 0 0 0 O O O O O O O O O O O	Chipped/Shredded 0 0 0 0 0 0 0 0 0 0 0
	2002 Amounts Use Land Applicati Contacts Owner City of Elgin Tish Powell	2000 tons per y 2001 tons per y 2002 tons per y 2002 tons per y ed/Sold (cubic yards) Land Reclamation Daily Landfill Cover Final Landfill Cover Landscaping on at Agronomic Rates Other	year year Composted 0 0 0 0 0 0 0 0 0 O O O O O O O O O O	Chipped/Shredded 0 0 0 0 0 0 0 0 0 0 0
	2002 Amounts Use Land Applicati Contacts Owner City of Elgin Tish Powell 150 Dexter Court	2000 tons per y 2001 tons per y 2002 tons per y 2002 tons per y ed/Sold (cubic yards) Land Reclamation Daily Landfill Cover Final Landfill Cover Landscaping on at Agronomic Rates Other	year year Composted 0 0 0 0 0 0 0 0 0 0 0 0 0 10 0 0 10 10	Chipped/Shredded 0 0 0 0 0 0 0 0 0 0 0
	Land Applicati Contacts Owner City of Elgin Tish Powell 150 Dexter Court Elgin, IL 60120	2000 tons per y 2001 tons per y 2002 tons per y 2002 tons per y ed/Sold (cubic yards) Land Reclamation Daily Landfill Cover Final Landfill Cover Landscaping on at Agronomic Rates Other	year year Composted 0 0 0 0 0 0 0 0 0 O O O O O O O O O O	Chipped/Shredded 0 0 0 0 0 0 0 0 0 0 0

Green Organics Inc.	County Kendall	
	Municipality Bristol	
	Location 1270 E. Beecher	
	Location (a) 630-553-6409	
	rs of operation Mon Fri.: 7 a.m	n 4 p.m.; Sat.: 7 a.m noon
Wa	astes Accepted Grass, Leaves, Br	
	Owner Green Organics In	
	Operator Green Organics In	ic.
Facility Facts		
	cation number 0938010005	
Date/Year Open - Dat		
P	Permit Expires 1-1-07	
Facility	y Inspected By Illinois EPA, Des	Plaines Regional Office
ermit modification approved on 2-22-02 and	permit renewed for five more years.	
andscape Waste Received (cu. yds): 2000		
Grass	Leaves	Brush
cu. yds. 000 6,295	cu. yds. 13,174	cu. yds. 71,624
001 4,417	20,840	20,316
4,41/	20,040	20,310
otal Landscape Waste Received (tons): 2	54,655 000, 2001 & 2002 0 tons per year 1 tons per year	15,896 11,090
Total Landscape Waste Received (tons): 2 2000 2001	000, 2001 & 2002) tons per year	15,896
Potal Landscape Waste Received (tons): 2000 2000 2001 2002	000, 2001 & 2002 0 tons per year 1 tons per year	15,896 11,090
Fotal Landscape Waste Received (tons): 2 2000 2001	000, 2001 & 2002 0 tons per year 1 tons per year	15,896 11,090
Cotal Landscape Waste Received (tons): 2000 2000 2001 2002	000, 2001 & 2002 O tons per year I tons per year I tons per year	15,896 11,090 38,748
Total Landscape Waste Received (tons): 2 2000 2001 2002 002 Amounts Used/Sold (cubic yards)	000, 2001 & 2002 1 tons per year 2 tons per year Composted	15,896 11,090 38,748 Chipped/Shredded
Total Landscape Waste Received (tons): 2 2000 2001 2002 002 Amounts Used/Sold (cubic yards) Land Reclamation	000, 2001 & 2002 O tons per year I tons per year I tons per year Composted 0	15,896 11,090 38,748 Chipped/Shredded
Cotal Landscape Waste Received (tons): 2 2000 2001 2002 002 Amounts Used/Sold (cubic yards) Land Reclamation Daily Landfill Cover Final Landfill Cover	Composted 0 000, 2001 & 2002	15,896 11,090 38,748 Chipped/Shredded 0 0
Total Landscape Waste Received (tons): 2 2000 2001 2002 2002 2002 2002 2002 20	Composted O tons per year Composted O tons per year	15,896 11,090 38,748 Chipped/Shredded 0 0 0 60
Cotal Landscape Waste Received (tons): 2 2000 2001 2002 002 Amounts Used/Sold (cubic yards) Land Reclamation Daily Landfill Cover Final Landfill Cover Landscaping Land Application at Agronomic Rates	Composted 0 000, 2001 & 2002 0 tons per year 1 tons per year Composted 0 0 52,016 0	15,896 11,090 38,748 Chipped/Shredded 0 0 0 60
Cotal Landscape Waste Received (tons): 2 2000 2001 2002 002 Amounts Used/Sold (cubic yards) Land Reclamation Daily Landfill Cover Final Landfill Cover Landscaping Land Application at Agronomic Rates Other	Composted 0 000, 2001 & 2002 0 tons per year 1 tons per year Composted 0 0 52,016 0 0	15,896 11,090 38,748 Chipped/Shredded 0 0 0 60 0
Cotal Landscape Waste Received (tons): 2 2000 2001 2002 002 Amounts Used/Sold (cubic yards) Land Reclamation Daily Landfill Cover Final Landfill Cover Landscaping Land Application at Agronomic Rates	Composted 0 000, 2001 & 2002 0 tons per year 1 tons per year Composted 0 0 52,016 0	15,896 11,090 38,748 Chipped/Shredded 0 0 0 60
Cotal Landscape Waste Received (tons): 2 2000 2001 2002 002 Amounts Used/Sold (cubic yards) Land Reclamation Daily Landfill Cover Final Landfill Cover Landscaping Land Application at Agronomic Rates Other TOTAL	Composted 0 000, 2001 & 2002 0 tons per year 1 tons per year Composted 0 0 52,016 0 52,016	15,896 11,090 38,748 Chipped/Shredded 0 0 0 60 0
Cotal Landscape Waste Received (tons): 2 2000 2001 2002 2002 2002 2002 Amounts Used/Sold (cubic yards) Land Reclamation Daily Landfill Cover Final Landfill Cover Landscaping Land Application at Agronomic Rates Other	Composted 0 000, 2001 & 2002 0 tons per year 1 tons per year Composted 0 0 52,016 0 0	15,896 11,090 38,748 Chipped/Shredded 0 0 0 60 0
Cotal Landscape Waste Received (tons): 2 2000 2001 2002 2002 2002 2002 2002 2	Composted 0 000, 2001 & 2002 0 tons per year 1 tons per year Composted 0 0 52,016 0 52,016 Operator Green Organics Inc.	15,896 11,090 38,748 Chipped/Shredded 0 0 0 60 0 60
Contacts Otal Landscape Waste Received (tons): 2 2000 2001 2002 2002 2002 2002 2002 2	Composted Composted 0 000, 2001 & 2002 O tons per year Composted 0 0 0 52,016 0 52,016 Operator Green Organics Inc. Joseph Mazza	15,896 11,090 38,748 Chipped/Shredded 0 0 0 60 0 60
Cotal Landscape Waste Received (tons): 2 2000 2001 2002 2002 2002 2002 2002 2	Composted Composted 0 000, 2001 & 2002 O tons per year Composted 0 0 0 52,016 0 52,016 Operator Green Organics Inc. Joseph Mazza 290 S. Main Place	15,896 11,090 38,748 Chipped/Shredded 0 0 0 60 0 60 0 60
Cotal Landscape Waste Received (tons): 2 2000 2001 2002 2002 2002 2002 2002 2	Composted Composted 0 000, 2001 & 2002 O tons per year Composted 0 0 0 52,016 0 52,016 Operator Green Organics Inc. Joseph Mazza	15,896 11,090 38,748 Chipped/Shredded 0 0 0 60 0 60

County	Cook	
Municipality	Chicago	
Location	2000 E. 122nd St.	
Location 2	N/A	
Hours of operation	N/A N/A	
Wastes Accepted Owner	Land & Lakes Yard Wa	sta Daalamation Inc
Operator	Land & Lakes Yard Wa	
KA Land and Lakes #3/Stony Northeast Facility.	Land & Lakes Tard Wa	ste Reciamation Inc.
acility Facts		
Identification number	0316000034	
Date/Year Open - Date/Year Closed	3-16-90 -	
Permit Expires	1-8-08	
Facility Inspected By	Illinois EPA, Des Plaine	s Regional Office
Permit renewed for five more years on 1-29-03.	,	
andscape Waste Received (cu. yds): 2000, 2001 & 2002		
Grass	Leaves	Brush
cu. yds.	cu. yds.	cu. yds.
000 0	0	0
2001 0	0	0
otal Landscape Waste Received (tons): 2000, 2001 & 2002	2	0
Fotal Landscape Waste Received (tons): 2000, 2001 & 2002 2000 tons per year 2001 tons per year		0 0
Fotal Landscape Waste Received (tons): 2000, 2001 & 2002 2000 tons per year		0
Total Landscape Waste Received (tons): 2000, 2001 & 2002 2000 tons per year 2001 tons per year 2002 tons per year		0 0
Total Landscape Waste Received (tons): 2000, 2001 & 2002 2000 tons per year 2001 tons per year 2002 tons per year 2002 Amounts Used/Sold (cubic yards)		0 0 0
Total Landscape Waste Received (tons): 2000, 2001 & 2002 2000 tons per year 2001 tons per year 2002 tons per year 2002 Amounts Used/Sold (cubic yards)		0 0 0
Total Landscape Waste Received (tons): 2000, 2001 & 2002 2000 tons per year 2001 tons per year 2002 tons per year 2002 Amounts Used/Sold (cubic yards)	2 Composted	0 0 0 Chipped/Shredded
Total Landscape Waste Received (tons): 2000, 2001 & 2002 2000 tons per year 2001 tons per year 2002 tons per year 2002 Amounts Used/Sold (cubic yards)	Composted 0	O O O O Chipped/Shredded O
Total Landscape Waste Received (tons): 2000, 2001 & 2002 2000 tons per year 2001 tons per year 2002 tons per year 2002 Amounts Used/Sold (cubic yards) Land Reclamation Daily Landfill Cover	Composted 0 0	O O O O Chipped/Shredded O O O
Total Landscape Waste Received (tons): 2000, 2001 & 2002 2000 tons per year 2001 tons per year 2002 tons per year 2002 Amounts Used/Sold (cubic yards) Land Reclamation Daily Landfill Cover Final Landfill Cover	Composted 0 0 0	0 0 0 Chipped/Shredded 0 0
Total Landscape Waste Received (tons): 2000, 2001 & 2002 2000 tons per year 2001 tons per year 2002 tons per year 2002 Amounts Used/Sold (cubic yards) Land Reclamation Daily Landfill Cover Final Landfill Cover Landscaping	Composted 0 0 0 0	0 0 0 0 Chipped/Shredded 0 0 0
Total Landscape Waste Received (tons): 2000, 2001 & 2002 2000 tons per year 2001 tons per year 2002 tons per year 2002 Amounts Used/Sold (cubic yards) Land Reclamation Daily Landfill Cover Final Landfill Cover Landscaping Land Application at Agronomic Rates	Composted 0 0 0 0 0	0 0 0 0 Chipped/Shredded 0 0 0
Total Landscape Waste Received (tons): 2000, 2001 & 2002 2000 tons per year 2001 tons per year 2002 tons per year 2002 Amounts Used/Sold (cubic yards) Land Reclamation Daily Landfill Cover Final Landfill Cover Landscaping Land Application at Agronomic Rates Other TOTAL	Composted 0 0 0 0 0 0 0	0 0 0 0 Chipped/Shredded 0 0 0
Total Landscape Waste Received (tons): 2000, 2001 & 2002 2000 tons per year 2001 tons per year 2002 tons per year 2002 Amounts Used/Sold (cubic yards) Land Reclamation Daily Landfill Cover Final Landfill Cover Landscaping Land Application at Agronomic Rates Other TOTAL	Composted 0 0 0 0 0 0 0 0 0	0 0 0 0 Chipped/Shredded 0 0 0
Total Landscape Waste Received (tons): 2000, 2001 & 2002 2000 tons per year 2001 tons per year 2002 tons per year 2002 Amounts Used/Sold (cubic yards) Land Reclamation Daily Landfill Cover Final Landfill Cover Landscaping Land Application at Agronomic Rates Other TOTAL Contacts Owner	Composted 0 0 0 0 0 0 0 0 O O O O O	0 0 0 0 Chipped/Shredded 0 0 0 0
Total Landscape Waste Received (tons): 2000, 2001 & 2002 2000 tons per year 2001 tons per year 2002 tons per year 2002 Amounts Used/Sold (cubic yards) Land Reclamation Daily Landfill Cover Final Landfill Cover Landscaping Land Application at Agronomic Rates Other TOTAL Contacts Owner Land & Lakes Yard Waste Reclamation Inc.	Composted 0 0 0 0 0 0 0 0 O O O O The state of the state	0 0 0 0 0 0 0 0 0 0 0 0
Total Landscape Waste Received (tons): 2000, 2001 & 2002 2000 tons per year 2001 tons per year 2002 tons per year 2002 Amounts Used/Sold (cubic yards) Land Reclamation Daily Landfill Cover Final Landfill Cover Landscaping Land Application at Agronomic Rates Other TOTAL Contacts Owner Land & Lakes Yard Waste Reclamation Inc. Amanda R. Miller	Composted 0 0 0 0 0 0 0 0 O O O O A O O O A O O O A O O O O	Chipped/Shredded O O O O O O O O O O O O O
Contacts Cotal Landscape Waste Received (tons): 2000, 2001 & 2002 2000 tons per year 2001 tons per year 2002 tons per year 2002 Amounts Used/Sold (cubic yards) Cotal Land Reclamation Daily Landfill Cover Final Landfill Cover Landscaping Land Application at Agronomic Rates Other TOTAL Contacts Contacts Contacts Contacts Contacts Contact Reclamation Inc.	Composted 0 0 0 0 0 0 0 O O O O O Land & Lakes Yard Wasi	Chipped/Shredded O O O O O O O O O O O O O

Identification number 0311170002			County Cook	
Location				
Hours of operation Wadd: 1 p.m 7 p.m.; SatSun.: 9 a.m 4 p.m. Grass, Leaves, Brush** Village of Hazel Crest Village of Hazel Cr				
Wastes Accepted Grass Leaves Brush				G + G - O - 4
Owner				
No longer accepts yard waste from other companies. Pacility Facts Identification number Date/Year Open - Date/Year Closed 6-27-90 - Facility Inspected By Illinois EPA, Des Plaines Regional Office Permit Expires 5-1-04 Facility Inspected By Illinois EPA, Des Plaines Regional Office Permit Expires S-1-04 Facility Inspected By Illinois EPA, Des Plaines Regional Office Permit Expires S-1-04 Permit Expires Permi				
No longer accepts yard waste from other companies. Facility Facts Identification number 0311170002 6-27-90				
Identification number 0311170002	No longer accepts y	ard waste from other companies		
Date/Year Open - Date/Year Closed 6-27-90 -	Facility Facts			
Permit Expires 5-1-04 Facility Inspected By Illinois EPA, Des Plaines Regional Office		Identification r	number 0311170002	
Permit Expires 5.1-04		Date/Year Open - Date/Year	Closed 6-27-90 -	
Facility Inspected By Illinois EPA, Des Plaines Regional Office		Permit 1		
Composted Chipped/Shredded				nas Pagional Offica
Carass Cu. yds. Cu. yds. Cu. yds. Cu. yds.		racinty inspe	inniois El A, Des I lan	nes Regional Office
Cu. yds. Cu. yds. Cu. yds. Cu. yds. Cu. yds.	andscape Waste R	eceived (cu. yds): 2000, 2001 &	& 2002	
2000 3,976 3,596 0 0 2001 3,309 4,352 1,200 2002 2,677 3,427 1,200 2002 2,677 3,427 1,200 2002 2,677 3,427 1,200 2002 2,677 3,427 1,200 2002 2000 tons per year 3 2001 tons per year 2,374 2002 tons per year 1,936 2002 2002 tons per year 2,374 2002 tons per year 1,936 2002 2002 tons per year 2,374 2002 tons per year 2,500 0 0 0 0 0 0 0 0 0		Grass	Leaves	Brush
1,200 1,20				cu. yds.
Composed Chipped/Shredded	2000	3,976	3,596	0
Cotal Landscape Waste Received (tons): 2000, 2001 & 2002		2 200	4 352	1 200
2000 tons per year 2,374 2001 tons per year 2,374 2002 tons per year 1,936 2002 tons per year 1,936 2002 Amounts Used/Sold (cubic yards) Composted Chipped/Shredded Land Reclamation 0 0 0 0 0 0 0 0 0	001	3,309	4,332	1,200
Composted Chipped/Shredded Land Reclamation 0 0 0 Daily Landfill Cover 900 0 Final Landfill Cover 0 0 0 Landscaping 2,500 1,500 Land Application at Agronomic Rates 0 0 0 Other 0 0 TOTAL 3,400 1,500 TOTAL 3,400 1,500 Operator Village of Hazel Crest mothy G. Fassnacht 1000 W. 170th Place azel Crest, IL 60429	002	2,677 aste Received (tons): 2000, 20 2000 tons p 2001 tons p	3,427 01 & 2002 er year er year	3 2,374
Composted Chipped/Shredded Land Reclamation 0 0 Daily Landfill Cover 900 0 Final Landfill Cover 0 0 Landscaping 2,500 1,500 Land Application at Agronomic Rates 0 0 Other 0 0 TOTAL 3,400 1,500 Contacts Village of Hazel Crest Village of Hazel Crest Timothy G. Fassnacht 3000 W. 170th Place 3000 W. 170th Place Hazel Crest, IL 60429 Hazel Crest, IL 60429	2002	2,677 aste Received (tons): 2000, 20 2000 tons p 2001 tons p	3,427 01 & 2002 er year er year	3 2,374
Land Reclamation00Daily Landfill Cover9000Final Landfill Cover00Landscaping2,5001,500Land Application at Agronomic Rates00Other00TOTAL3,4001,500ContactsOperatorVillage of Hazel Crest Cimothy G. Fassnacht G000 W. 170th Place Hazel Crest, IL 60429Village of Hazel Crest, IL 60429	O02 Fotal Landscape W	2,677 aste Received (tons): 2000, 200 2000 tons p 2001 tons p 2002 tons p	3,427 01 & 2002 er year er year	3 2,374
Final Landfill Cover 0 0 Landscaping 2,500 1,500 Land Application at Agronomic Rates 0 0 Other 0 0 TOTAL 3,400 1,500 Contacts Contacts Operator Village of Hazel Crest Village of Hazel Crest Cimothy G. Fassnacht Timothy G. Fassnacht Contacts Contacts Contacts Contacts Contacts Contacts Contacts Contacts Contacts Contacts Contacts Contacts Contacts Contacts Contacts Contacts Contacts Contacts Contacts Contacts	2002 Fotal Landscape W	2,677 aste Received (tons): 2000, 200 2000 tons p 2001 tons p 2002 tons p	3,427 01 & 2002 er year er year er year	1,200 3 2,374 1,936
Final Landfill Cover 0 0 Landscaping 2,500 1,500 Land Application at Agronomic Rates 0 0 Other 0 0 TOTAL 3,400 1,500 Contacts Contacts Operator Village of Hazel Crest Village of Hazel Crest Cimothy G. Fassnacht Timothy G. Fassnacht Contacts Contacts Contacts Contacts Contacts Contacts Contacts Contacts Contacts Contacts Contacts Contacts Contacts Contacts Contacts Contacts Contacts Contacts Contacts Contacts	2002 Fotal Landscape W	2,677 aste Received (tons): 2000, 200 2000 tons p 2001 tons p 2002 tons p	3,427 01 & 2002 er year er year er year Composted	3 2,374 1,936 Chipped/Shredded
Landscaping2,5001,500Land Application at Agronomic Rates00Other00TOTAL3,4001,500ContactsOperatorWillage of Hazel Crest Fimothy G. Fassnacht 3000 W. 170th Place Hazel Crest, IL 60429Village of Hazel Crest, IL 60429	Total Landscape W	2,677 aste Received (tons): 2000, 200 2000 tons p 2001 tons p 2002 tons p /Sold (cubic yards) Land Reclamation	3,427 01 & 2002 er year er year er year Composted 0	1,200 3 2,374 1,936 Chipped/Shredded 0
Land Application at Agronomic Rates 0 0 Other 0 0 TOTAL 3,400 1,500 Contacts Operator Village of Hazel Crest Timothy G. Fassnacht Village of Hazel Crest Timothy G. Fassnacht Owner Village of Hazel Crest Timothy G. Fassnacht Owner Village of Hazel Crest Timothy G. Fassnacht Owner Hazel Crest, IL 60429	Total Landscape W Oo2 Amounts Used	2,677 aste Received (tons): 2000, 20 2000 tons p 2001 tons p 2002 tons p /Sold (cubic yards) Land Reclamation Daily Landfill Cover	3,427 01 & 2002 er year er year er year Composted 0 900	1,200 3 2,374 1,936 Chipped/Shredded 0 0
Other 0 0 TOTAL 3,400 1,500 Contacts Owner Operator Village of Hazel Crest Cimothy G. Fassnacht Cimothy G. Fassn	Fotal Landscape W	2,677 aste Received (tons): 2000, 200 2000 tons p 2001 tons p 2002 tons p /Sold (cubic yards) Land Reclamation Daily Landfill Cover Final Landfill Cover	3,427 01 & 2002 er year er year er year Composted 0 900 0	1,200 3 2,374 1,936 Chipped/Shredded 0 0 0
TOTAL 3,400 1,500 Contacts Owner Operator Village of Hazel Crest Cimothy G. Fassnacht Cimo	Fotal Landscape W	2,677 aste Received (tons): 2000, 200 2000 tons p 2001 tons p 2002 tons p /Sold (cubic yards) Land Reclamation Daily Landfill Cover Final Landfill Cover Landscaping	3,427 01 & 2002 er year er year er year Composted 0 900 0 2,500	1,200 3 2,374 1,936 Chipped/Shredded 0 0 0 1,500
Contacts Owner Operator Village of Hazel Crest Timothy G. Fassnacht Timothy G. Fassnacht Timothy Place Hazel Crest, IL 60429 Hazel Crest, IL 60429 Operator Village of Hazel Crest Timothy G. Fassnacht Hazel Crest, IL 60429 Hazel Crest, IL 60429	Total Landscape W	2,677 aste Received (tons): 2000, 20 2000 tons p 2001 tons p 2002 tons p /Sold (cubic yards) Land Reclamation Daily Landfill Cover Final Landfill Cover Landscaping at Agronomic Rates	3,427 01 & 2002 er year er year er year Composted 0 900 0 2,500 0	1,200 3 2,374 1,936 Chipped/Shredded 0 0 0 1,500 0
Owner Operator Village of Hazel Crest Timothy G. Fassnacht Timothy G. Fassnacht Source W. 170th Place Hazel Crest, IL 60429 Village of Hazel Crest Timothy G. Fassnacht 3000 W. 170th Place Hazel Crest, IL 60429	Total Landscape W	2,677 aste Received (tons): 2000, 200 2000 tons p 2001 tons p 2002 tons p //Sold (cubic yards) Land Reclamation Daily Landfill Cover Final Landfill Cover Landscaping at Agronomic Rates Other	3,427 01 & 2002 er year er year er year Composted 0 900 0 2,500 0 0	1,200 3 2,374 1,936 Chipped/Shredded 0 0 0 1,500 0 0 0
Owner Operator Village of Hazel Crest Village of Hazel Crest Timothy G. Fassnacht O00 W. 170th Place Hazel Crest, IL 60429 Operator Village of Hazel Crest Timothy G. Fassnacht 3000 W. 170th Place Hazel Crest, IL 60429	Ootal Landscape W Ootal Control Landscape W Ootal Control Landscape W	2,677 aste Received (tons): 2000, 200 2000 tons p 2001 tons p 2002 tons p //Sold (cubic yards) Land Reclamation Daily Landfill Cover Final Landfill Cover Landscaping at Agronomic Rates Other	3,427 01 & 2002 er year er year er year Composted 0 900 0 2,500 0 0	1,200 3 2,374 1,936 Chipped/Shredded 0 0 0 1,500 0 0 0
Village of Hazel Crest Village of Hazel Crest Timothy G. Fassnacht 3000 W. 170th Place Hazel Crest, IL 60429 Village of Hazel Crest Timothy G. Fassnacht 3000 W. 170th Place Hazel Crest, IL 60429	2002 Amounts Used Land Application	2,677 aste Received (tons): 2000, 200 2000 tons p 2001 tons p 2002 tons p //Sold (cubic yards) Land Reclamation Daily Landfill Cover Final Landfill Cover Landscaping at Agronomic Rates Other	3,427 01 & 2002 er year er year er year Composted 0 900 0 2,500 0 0	1,200 3 2,374 1,936 Chipped/Shredded 0 0 0 1,500 0 0 0
Fimothy G. Fassnacht Timothy G. Fassnacht 3000 W. 170th Place Hazel Crest, IL 60429 Hazel Crest, IL 60429	Potal Landscape W	2,677 aste Received (tons): 2000, 200 2000 tons p 2001 tons p 2002 tons p //Sold (cubic yards) Land Reclamation Daily Landfill Cover Final Landfill Cover Landscaping at Agronomic Rates Other	3,427 01 & 2002 er year er year er year Composted 0 900 0 2,500 0 0 3,400	1,200 3 2,374 1,936 Chipped/Shredded 0 0 0 1,500 0 0 0
3000 W. 170th Place 3000 W. 170th Place Hazel Crest, IL 60429 Hazel Crest, IL 60429	Contacts Dwner	2,677 aste Received (tons): 2000, 200 2000 tons p 2001 tons p 2002 tons p /Sold (cubic yards) Land Reclamation Daily Landfill Cover Final Landfill Cover Landscaping at Agronomic Rates Other TOTAL	3,427 01 & 2002 er year er year er year Composted 0 900 0 2,500 0 0 3,400 Operator	1,200 3 2,374 1,936 Chipped/Shredded 0 0 0 1,500 0 0 0
Hazel Crest, IL 60429 Hazel Crest, IL 60429	Contacts Dwner Willage of Hazel Cres	2,677 aste Received (tons): 2000, 20 2000 tons p 2001 tons p 2002 tons p /Sold (cubic yards) Land Reclamation Daily Landfill Cover Final Landfill Cover Landscaping at Agronomic Rates Other TOTAL	3,427 01 & 2002 er year er year er year Composted 0 900 0 2,500 0 0 3,400 Operator Village of Hazel Crest	1,200 3 2,374 1,936 Chipped/Shredded 0 0 0 1,500 0 0 0
	Contacts Owner Village of Hazel Crestimothy G. Fassnach	2,677 aste Received (tons): 2000, 200 2000 tons p 2001 tons p 2002 tons p /Sold (cubic yards) Land Reclamation Daily Landfill Cover Final Landfill Cover Landscaping at Agronomic Rates Other TOTAL	3,427 01 & 2002 er year er year Composted 0 900 0 2,500 0 3,400 Operator Village of Hazel Crest Timothy G. Fassnacht	1,200 3 2,374 1,936 Chipped/Shredded 0 0 0 1,500 0 0 0
	Contacts Dwner Willage of Hazel Crestimothy G. Fassnach	2,677 aste Received (tons): 2000, 200 2000 tons p 2001 tons p 2002 tons p /Sold (cubic yards) Land Reclamation Daily Landfill Cover Final Landfill Cover Landscaping at Agronomic Rates Other TOTAL	3,427 01 & 2002 er year er year er year Composted 0 900 0 2,500 0 0 3,400 Operator Village of Hazel Crest Timothy G. Fassnacht 3000 W. 170th Place	3 2,374 1,936 Chipped/Shredded 0 0 1,500 0 1,500 0 1,500

	Ce	ounty Cook	
	Munici	pality Evanston	
		cation 2222 Oakton St.	
	Location		
	Hours of oper		i.: 7 a.m 5 p.m.
	Wastes Acc		
		wner City of Evanston erator City of Evanston	
	Орс	City of Evansion	
Facility Facts			
	Identification nu	mber 0310810013	
	Date/Year Open - Date/Year O		
	Permit Ex		
			· D · 1000
Cita hagama '	Facility Inspect	ed By Illinois EPA, Des Plai	ines Regional Office
	re in 2001, permit renewal pending.	2002	
andscape Waste l	Received (cu. yds): 2000, 2001 &		
	Grass	Leaves	Brush
2000	cu. yds.	cu. yds.	cu. yds.
2000 2001	<u> </u>		-
	1,107	6,000	0
2002	476	4,158	0
	2001 tons per	· year · year	2,132
		· year	
2002 Amounts Use	2001 tons per	· year	2,132
2002 Amounts Used	2001 tons per 2002 tons per	year year	2,132
2002 Amounts Use	2001 tons per 2002 tons per	· year	2,132 1,390
2002 Amounts Used	2001 tons per 2002 tons per d/Sold (cubic yards)	year Composted	2,132 1,390 Chipped/Shredded
2002 Amounts Used	2001 tons per 2002 tons per d/Sold (cubic yards) Land Reclamation Daily Landfill Cover	Composted 0 0	2,132 1,390 Chipped/Shredded 0 0
2002 Amounts Used	2001 tons per 2002 tons per d/Sold (cubic yards) Land Reclamation Daily Landfill Cover Final Landfill Cover	Composted 0 0 0	2,132 1,390 Chipped/Shredded 0 0
	2001 tons per 2002 tons per d/Sold (cubic yards) Land Reclamation Daily Landfill Cover Final Landfill Cover Landscaping	Composted 0 0 0 2,414	2,132 1,390 Chipped/Shredded 0 0 0
	2001 tons per 2002 tons per d/Sold (cubic yards) Land Reclamation Daily Landfill Cover Final Landfill Cover Landscaping on at Agronomic Rates	Composted 0 0 0 2,414 0	2,132 1,390 Chipped/Shredded 0 0 0 0
	2001 tons per 2002 tons per d/Sold (cubic yards) Land Reclamation Daily Landfill Cover Final Landfill Cover Landscaping on at Agronomic Rates Other	Composted 0 0 0 2,414 0 0	2,132 1,390 Chipped/Shredded 0 0 0 0 0 0 62,606
Land Applicatio	2001 tons per 2002 tons per d/Sold (cubic yards) Land Reclamation Daily Landfill Cover Final Landfill Cover Landscaping on at Agronomic Rates Other TOTAL	Composted 0 0 0 2,414 0	2,132 1,390 Chipped/Shredded 0 0 0 0
Land Applicatio	2001 tons per 2002 tons per d/Sold (cubic yards) Land Reclamation Daily Landfill Cover Final Landfill Cover Landscaping on at Agronomic Rates Other	Composted 0 0 0 2,414 0 0	2,132 1,390 Chipped/Shredded 0 0 0 0 0 0 62,606
Land Applicatio	2001 tons per 2002 tons per d/Sold (cubic yards) Land Reclamation Daily Landfill Cover Final Landfill Cover Landscaping on at Agronomic Rates Other TOTAL	Composted 0 0 0 2,414 0 0 2,414	2,132 1,390 Chipped/Shredded 0 0 0 0 0 0 62,606
Land Application Other is woodchips/ Contacts	2001 tons per 2002 tons per d/Sold (cubic yards) Land Reclamation Daily Landfill Cover Final Landfill Cover Landscaping on at Agronomic Rates Other TOTAL	Composted 0 0 0 2,414 0 0	2,132 1,390 Chipped/Shredded 0 0 0 0 0 0 62,606
Land Application Other is woodchips/ Contacts Owner	2001 tons per 2002 tons per d/Sold (cubic yards) Land Reclamation Daily Landfill Cover Final Landfill Cover Landscaping on at Agronomic Rates Other TOTAL	Composted 0 0 0 2,414 0 0 2,414 Operator	2,132 1,390 Chipped/Shredded 0 0 0 0 0 0 62,606
Land Application Other is woodchips/ Contacts Owner City of Evanston	2001 tons per 2002 tons per d/Sold (cubic yards) Land Reclamation Daily Landfill Cover Final Landfill Cover Landscaping on at Agronomic Rates Other TOTAL	Composted 0 0 0 2,414 0 0 2,414	2,132 1,390 Chipped/Shredded 0 0 0 0 0 0 62,606
Land Application Other is woodchips/ Contacts Owner City of Evanston Glenn A. Crabtree 2020 Asbury Avenue	2001 tons per 2002 tons per d/Sold (cubic yards) Land Reclamation Daily Landfill Cover Final Landfill Cover Landscaping on at Agronomic Rates Other TOTAL firewood/wood logs.	Composted 0 0 0 2,414 0 0 2,414 Operator City of Evanston Glenn A. Crabtree 2020 Ashbury Ave.	2,132 1,390 Chipped/Shredded 0 0 0 0 0 0 62,606
Land Applicatio	2001 tons per 2002 tons per d/Sold (cubic yards) Land Reclamation Daily Landfill Cover Final Landfill Cover Landscaping on at Agronomic Rates Other TOTAL firewood/wood logs.	Composted 0 0 0 2,414 0 0 2,414 Operator City of Evanston Glenn A. Crabtree	2,132 1,390 Chipped/Shredded 0 0 0 0 0 0 62,606

v	
•	oad
	oud
	7 p.m.; Sat.: 6 a.m noon
wner Home Star Bank, La	and Trust #883
rator Joyce Farms Recycl	ing Inc.
mber 0910355001	
losed 9-12-00 -	
pires 9-1-05	
	Seelah Dena de Hiller de EDA Des Distres
	ealth Dept. & Illinois EPA, Des Plaines
Regional Office	
2002	
	Brush cu. yds.
	11,500
· · · · · · · · · · · · · · · · · · ·	30,400
	25,575
34,073	25,575
	24,500
year year	23,400 41,381
year	41,381
year Composted	41,381 Chipped/Shredded
year	41,381
year Composted	41,381 Chipped/Shredded
Composted 0	Chipped/Shredded 0
Composted 0 0 0	41,381 Chipped/Shredded 0 0 0
Composted 0 0 0 16,556	Chipped/Shredded 0 0 0 0 0
Composted 0 0 0 16,556 2,100	41,381 Chipped/Shredded 0 0 0 0 0 0
Composted 0 0 0 16,556 2,100 0	41,381 Chipped/Shredded 0 0 0 0 0 0 0 0
Composted 0 0 0 16,556 2,100	41,381 Chipped/Shredded 0 0 0 0 0 0
Composted 0 0 0 16,556 2,100 0	41,381 Chipped/Shredded 0 0 0 0 0 0 0 0
Composted 0 0 0 16,556 2,100 0 18,656	41,381 Chipped/Shredded 0 0 0 0 0 0 0 0
Composted 0 0 0 16,556 2,100 0 18,656 Operator	Chipped/Shredded 0 0 0 0 0 0 0 0 0 0
Composted	Chipped/Shredded 0 0 0 0 0 0 0 0 0 0 0
Composted	Chipped/Shredded 0 0 0 0 0 0 0 0 0 0 0
Composted	Chipped/Shredded 0 0 0 0 0 0 0 0 0 0 0
	Action Mon Fri.: 6 a.m Pepted Grass, Leaves, Brusl wner Home Star Bank, La rator Joyce Farms Recycle mber 0910355001 losed 9-12-00 - pires 9-1-05 d By Kankakee County H Regional Office 2002 Leaves cu. yds. 40,600 48,900 54,075 & 2002 year

	County	Lake	
	Municipality	Lake Bluff	
	Location	664 Rockland Road	
	Location To The Control of the Contr	847-234-0774	9 . 9
	Hours of operation Wastes Accepted	Mon Fri.: / a.m 5 Grass, Leaves, Brush*	p.m.; Sat.: 7 a.m noon
	Owner	Village of Lake Bluff	
	Operator	DK Recycling Systems	s Inc.**
*For City of La		,. 8,	
Facility Facts	·		
	Identification number	0970750002	
	Date/Year Open - Date/Year Closed	4-2-90 -	
	Permit Expires	6-1-07	
	Facility Inspected By		ept. & Illinois EPA, Des Plaines Regiona
	Facility Inspected By	Office	cpt. & filmois El A, Des Flames Régiona
Permit renewal	application approved 6-25-02 for five more ye	ears.	
Landscape Wa	ste Received (cu. yds): 2000, 2001 & 2002		
	Grass	Leaves	Brush
	cu. yds.	cu. yds.	cu. yds.
2000	988	0	330
2001	619	150	206
2002	1,331	0	444
Total Landsca	pe Waste Received (tons): 2000, 2001 & 200	02	
	2000 tons per year		445
	2001 tons per year		309
	2002 tons per year		599
2002 Amounts	Used/Sold (cubic yards)		
		Composted	Chipped/Shredded
	Land Reclamation	0	0
	Daily Landfill Cover	0	0
	Final Landfill Cover	0	0
	Landscaping	533	0
Land Applie	cation at Agronomic Rates	0	0
дана други	Other	0	0
	TOTAL	533	0

Owner Operator

Village of Lake Bluff Mayor or Public Works 40 E. Center Ave. Lake Bluff, IL 60044 \$\mathbb{2}\$ 847-866-2940 DK Recycling Systems Inc.** Thomas R. Scheidt P.O. Box 412 Lake Bluff, IL 60044

2 847-234-5499

 $^{**}New\ operator\ as\ of\ May\ 1,2003\ is\ DK\ Organics\ LLC,725\ N.\ Skokie\ Hwy., Lake\ Bluff,\ IL\ 60044\ *\ 847-234-5499.$

	County Lake	
Mun	icipality Lake Forest	
	Location Route 60; 1381 W. K	ennedy Road
Loc	cation 🕿 N/A	-
Hours of o		p.m.
Wastes A	Accepted Grass, Leaves, Brush	*
	Owner City of Lake Forest Operator DK Recycling System	as Inc **
*Not to exceed 20,000 cu. yd./yr. For City of Lake		ils file.
Facility Facts	1 orest only.	
Identification	number 0970800005	
Date/Year Open - Date/Yea	ar Closed 1993 -	
_	Expires 8-01-07	
Facility Insp	ected By Lake County Health I Office	Dept. & Illinois EPA, Des Plaines Regional
Permit number 1997-185-DE/OP Mod. #1 renewed		ars.
Landscape Waste Received (cu. yds): 2000, 2001	& 2002	
Grass	Leaves	Brush
cu. yds.	cu. yds.	cu. yds.
2000 3,862	4,644	3,128
2001 3,862	6,401	2,991
2002 4,649	6,166	2,981
Total Landscape Waste Received (tons): 2000, 2	001 & 2002	
2000 tons	per year	2,943
2001 tons	per year	3,274
2002 tons	per year	3,540
2002 Amounts Used/Sold (cubic yards)		
	Composted	Chipped/Shredded
Land Reclamation	0	0
Daily Landfill Cove r	0	0
Final Landfill Cover	0	0
Landscaping	4,139	0
Land Application at Agronomic Rates	0	0
Other	0	0
TOTAL	4,139	0

Owner Operator

City of Lake Forest Mayor or Public Works 220 E. Deerpath Lake Forest, IL 60045 708-234-3537 DK Recycling Systems Inc.** Thomas R. Scheidt P.O. Box 412 Lake Bluff, IL 60044

2 847-234-5499

 $^{**}New\ operator\ as\ of\ May\ 1,2003\ is\ DK\ Organics\ LLC,725\ N.\ Skokie\ Hwy., Lake\ Bluff,\ IL\ 60044\ *\ 847-234-5499.$

pality Chicago	
cation 1220 E. 138th St.	
on 2 773-264-8508	
	5 p.m.; Sat.: 5:30 a.m 3:30 p.m.
Land & Lakes Co.	
mber 0316000005	
Closed 2-23-90 - IA*	
xpires 2-15-08	
	onment & Illinois EPA, Des Plaines
002-352) renewed on 7-18-03 for fi	ive more years.
2002	
Leaves	Brush
cu. yds.	cu. yds.
0	0
0	0
0	0
r year r year	0
r year	0
Composted	Chipped/Shredded
0	0
0	0
0	0
0	0
0	0
0	0
0	0
Operator	
Operator Land & Lakes Co.	
	ration Mon Fri.: 5:30 a.m repted Grass, Leaves, Brush Memer MCM Land Co.** rator Land & Lakes Co. ration United States and States are served on the s

123 N. Northwest Highway, P.O. Box 778 Park Ridge, IL 60068

2 708-720-7028

**A subsidiary of Land and Lakes Company

123 N. Northwest Highway, P.O. Box 778

Park Ridge, IL 60068 **☎** 708-720-7028

	Coun	t v Lake	
	Municipali		
	Locatio		
	Location 7		
	Hours of operation		p.m.; Sat.: 6 a.m 2 p.m.
	Wastes Accepte		
	Own		evelopments Inc.**
A IZ A I J J I	Operate	or Land & Lakes Co.	
AKA Land and L Facility Facts	akes/wheeling.		
racinty racis	Identification numb	0078120004	
	Date/Year Open - Date/Year Close		
	Permit Expir	es 3-26-08	
	Facility Inspected F	Lake County Health De Office	ept. & Illinois EPA, Des Plaines Regiona
Permit renewed 1	2-16-02 for five more years.		
Landscape Wast	te Received (cu. yds): 2000, 2001 & 200	2	
	Grass	Leaves	Brush
	cu. yds.	cu. yds.	cu. yds.
2000	0	0	0
2001	0	0	0
	0 • Waste Received (tons): 2000, 2001 & 2000 tons per ver		7.978
2002 Total Landscape	e Waste Received (tons): 2000, 2001 & 2000 tons per yea	2002 ar 2	7,978
	e Waste Received (tons): 2000, 2001 & 2000 tons per year 2001 tons per	2002 ar 2 ar 3	7,978 2,145
Total Landscape	2000 tons per yes 2002 tons per yes 2002 tons per yes	2002 ar 2 ar 3 ar 2	7,978 2,145 7,662
Total Landscape Landscape waste	2000 tons per yes 2001 tons per yes 2002 tons per yes 2002 tons per yes components not itemized; used conversion	2002 ar 2 ar 3 ar 2	7,978 2,145 7,662
Total Landscape Landscape waste	2000 tons per yes 2002 tons per yes 2002 tons per yes	2002 ar 2 ar 3 ar 2	7,978 2,145 7,662
Total Landscape Landscape waste	2000 tons per yes 2001 tons per yes 2002 tons per yes 2002 tons per yes components not itemized; used conversion	2002 ar 2 ar 3 ar 2	7,978 2,145 7,662
Total Landscape Landscape waste	2000 tons per yes 2001 tons per yes 2002 tons per yes 2002 tons per yes components not itemized; used conversion	2002 ar 2 ar 3 ar 2 n factor of 500 pounds per cub	7,978 2,145 7,662 bic yard for all components.
Total Landscape Landscape waste	2000 tons per yes 2001 tons per yes 2001 tons per yes 2002 tons per yes components not itemized; used conversion (sed/Sold (cubic yards)) Land Reclamation	2002 Ar 2 Ar 3 Ar 2 In factor of 500 pounds per cub Composted 0	7,978 2,145 7,662 oic yard for all components. Chipped/Shredded 0
Total Landscape Landscape waste	2000 tons per yes 2001 tons per yes 2001 tons per yes 2002 tons per yes components not itemized; used conversion (sed/Sold (cubic yards) Land Reclamation Daily Landfill Cover	2002 ar 2 ar 3 ar 2 n factor of 500 pounds per cub Composted 0 0	7,978 2,145 7,662 bic yard for all components. Chipped/Shredded 0 0
Total Landscape Landscape waste	2000 tons per yes 2001 tons per yes 2001 tons per yes 2002 tons per yes components not itemized; used conversion (sed/Sold (cubic yards)) Land Reclamation Daily Landfill Cover Final Landfill Cover	2002 2002 2002 2002 2003 300 Composted 0 0 0 0	7,978 2,145 7,662 Dic yard for all components. Chipped/Shredded 0 0 0
Total Landscape Landscape waste 2002 Amounts U	2000 tons per year 2001 tons per year 2001 tons per year 2002 tons per	2002 2002 2002 2002 2003 2004 2005 2006 2007 2008	7,978 2,145 7,662 bic yard for all components. Chipped/Shredded 0 0 0 0
Total Landscape Landscape waste 2002 Amounts U	2000 tons per yes 2001 tons per yes 2001 tons per yes 2002 tons per yes components not itemized; used conversion (sed/Sold (cubic yards)) Land Reclamation Daily Landfill Cover Final Landfill Cover Landscaping tion at Agronomic Rates	2002 ar 2 ar 3 ar 2 n factor of 500 pounds per cub Composted 0 0 0 25,634 0	7,978 2,145 7,662 Dic yard for all components. Chipped/Shredded 0 0 0 0 0
Total Landscape Landscape waste 2002 Amounts U	2000 tons per yes 2001 tons per yes 2001 tons per yes 2002 tons per yes components not itemized; used conversion (sed/Sold (cubic yards)) Land Reclamation Daily Landfill Cover Final Landfill Cover Landscaping tion at Agronomic Rates Other	2002 ar 2 ar 3 ar 2 n factor of 500 pounds per cub Composted 0 0 0 25,634 0 0	7,978 2,145 7,662 bic yard for all components. Chipped/Shredded 0 0 0 0 0 0 653
Total Landscape Landscape waste 2002 Amounts U	2000 tons per yes 2001 tons per yes 2001 tons per yes 2002 tons per yes components not itemized; used conversion (sed/Sold (cubic yards)) Land Reclamation Daily Landfill Cover Final Landfill Cover Landscaping tion at Agronomic Rates	2002 ar 2 ar 3 ar 2 n factor of 500 pounds per cub Composted 0 0 0 25,634 0	7,978 2,145 7,662 bic yard for all components. Chipped/Shredded 0 0 0 0 0
Total Landscape Landscape waste 2002 Amounts U Land Applica Woodchips	2000 tons per yes 2001 tons per yes 2001 tons per yes 2002 tons per yes components not itemized; used conversion (sed/Sold (cubic yards)) Land Reclamation Daily Landfill Cover Final Landfill Cover Landscaping tion at Agronomic Rates Other	2002 ar 2 ar 3 ar 2 n factor of 500 pounds per cub Composted 0 0 0 25,634 0 0	7,978 2,145 7,662 bic yard for all components. Chipped/Shredded 0 0 0 0 0 0 653
Land Applica Land Applica Woodchips Contacts	2000 tons per yes 2001 tons per yes 2001 tons per yes 2002 tons per yes components not itemized; used conversion (sed/Sold (cubic yards)) Land Reclamation Daily Landfill Cover Final Landfill Cover Landscaping tion at Agronomic Rates Other	2002 ar 2 ar 3 ar 2 n factor of 500 pounds per cub Composted 0 0 0 25,634 0 0 25,634	7,978 2,145 7,662 bic yard for all components. Chipped/Shredded 0 0 0 0 0 0 653
Total Landscape Landscape waste 2002 Amounts U Land Applica Woodchips	2000 tons per yes 2001 tons per yes 2001 tons per yes 2002 tons per yes components not itemized; used conversion (sed/Sold (cubic yards)) Land Reclamation Daily Landfill Cover Final Landfill Cover Landscaping tion at Agronomic Rates Other	2002 ar 2 ar 3 ar 2 n factor of 500 pounds per cub Composted 0 0 0 25,634 0 0	7,978 2,145 7,662 bic yard for all components. Chipped/Shredded 0 0 0 0 0 0 653
Land Applica Land Applica Woodchips Contacts Owner	2000 tons per yes 2001 tons per yes 2001 tons per yes 2002 tons per yes components not itemized; used conversion (sed/Sold (cubic yards)) Land Reclamation Daily Landfill Cover Final Landfill Cover Landscaping tion at Agronomic Rates Other TOTAL	2002 ar 2 ar 3 ar 2 n factor of 500 pounds per cub Composted 0 0 0 25,634 0 0 25,634	7,978 2,145 7,662 bic yard for all components. Chipped/Shredded 0 0 0 0 0 0 653
Land Applica Land Applica Woodchips Contacts Owner Prairie Recreation Amanda R. Mille	2000 tons per yes 2001 tons per yes 2001 tons per yes 2002 tons per yes components not itemized; used conversion (sed/Sold (cubic yards)) Land Reclamation Daily Landfill Cover Final Landfill Cover Landscaping tion at Agronomic Rates Other TOTAL	2002 Description Composted 0	7,978 2,145 7,662 bic yard for all components. Chipped/Shredded 0 0 0 0 653 653
Land Applica Land Applica Woodchips Contacts Owner Prairie Recreation Amanda R. Mille	2000 tons per yes 2001 tons per yes 2001 tons per yes 2002 tons per yes components not itemized; used conversion (sed/Sold (cubic yards)) Land Reclamation Daily Landfill Cover Final Landfill Cover Landscaping tion at Agronomic Rates Other TOTAL	2002 Description of 500 pounds per cub Composted 0 0 0 25,634 0 0 25,634 Operator Land & Lakes Co.	7,978 2,145 7,662 bic yard for all components. Chipped/Shredded 0 0 0 0 653 653

County	Will	
Municipality	Romeoville	
Location	1371 N. Joliet Road	
Location 2	630-739-0398	
Hours of operation	Mon Fri.: 7 a.m 3:	
Wastes Accepted	Grass, Leaves, Brush,	
Owner	LaSalle Bank National	
Operator	Land & Lakes Yard W	aste Reclamation Inc.**
Facility Facts		
Identification number	1978030003	
Date/Year Open - Date/Year Closed	4-2-90 -	
Permit Expires	9-1-07*	
Facility Inspected By	Will County Waste Ser Plaines Regional Offic	vices Division & Illinois EPA, Des
*Permit (Log #2002-109) renewed on 12-16-02 for five more year		
Landscape Waste Received (cu. yds): 2000, 2001 & 2002		
Grass	Leaves	Brush
cu. yds.	cu. yds.	cu. yds.
2000 0	0	0
2001 0	0	0
2002 0	0	0
Landscape waste components not itemized.		
Total Landscape Waste Received (tons): 2000, 2001 & 2002	2	
2000 tons per year		0,494
2001 tons per year	1	4,917
2002 tons per year	1	5,959
2002 Amounts Used/Sold (cubic yards)		
<u> </u>	Composted	Chipped/Shredded
Land Reclamation	0	0
Daily Landfill Cover	0	0
Final Landfill Cover	0	0
Landscaping	0	0
Land Application at Agronomic Rates	0	0
Other	0	0
TOTAL	0	0
Contacts Owner	Operator	

Dorothy Denning 2355 S. Arlington Heights Road Arlington Heights, IL 60005 **2** 847-545-5481

**A subsidiary of Land and Lakes Company.

Amanda R. Miller 123 N. Northwest Highway, P.O. Box 778 Park Ridge, IL 60068

2 708-720-7028

		County Lake	
		cipality Lake Bluff	
		ocation 30010 N. Skokie Hwy.	
		tion M/A	
	Hours of op		p.m.; Sat.: 7 a.m noon
	Wastes A	cceptedGrass, Leaves, BrushOwnerRobert Lenzini	
		perator DK Recycling Systems	s Inc
*Also known as DK	K-Lenzini Compost Site.	perator BR Recycling Systems	inc.
Facility Facts			
.,	Identification 1	number 0971250014	
	Date/Year Open - Date/Year		
	_	-	
	Permit 1		
	Facility Inspe	Office	ept. & Illinois EPA, Des Plaines Regional
Permit renewed on 5	5-13-02 for five years; site closed	in Oct. 2002; Certificate of Closure	e issued 1-31-03.
Landscape Waste l	Received (cu. yds): 2000, 2001	& 2002	
	Grass	Leaves	Brush
	cu. yds.	cu. yds.	cu. yds.
2000	19,396	27,615	12,104
	25,612	27.722	14,482
2001	25,012	27,733	14,462
2002	17,872 Vaste Received (tons): 2000, 20	4,814 01 & 2002	10,772
2002	17,872	4,814 01 & 2002 er year	10,772
2002	17,872 Vaste Received (tons): 2000, 20 2000 tons p	4,814 01 & 2002 er year 1 er year 1	10,772
2002 Fotal Landscape V	17,872 Vaste Received (tons): 2000, 20 2000 tons p 2001 tons p	4,814 01 & 2002 er year 1 er year 1	10,772 15,097 17,964
2002 Fotal Landscape V	17,872 Vaste Received (tons): 2000, 20 2000 tons p 2001 tons p 2002 tons p	4,814 01 & 2002 er year 1 er year 1	10,772 15,097 17,964
2002 Fotal Landscape V	17,872 Vaste Received (tons): 2000, 20 2000 tons p 2001 tons p 2002 tons p	4,814 01 & 2002 er year	10,772 15,097 17,964 9,728
2002 Fotal Landscape V	Vaste Received (tons): 2000, 20 2000 tons p 2001 tons p 2002 tons p d/Sold (cubic yards) Land Reclamation	4,814 01 & 2002 er year	10,772 10,772 1,964 9,728 Chipped/Shredded 0
2002 Fotal Landscape V	Vaste Received (tons): 2000, 20 2000 tons p 2001 tons p 2002 tons p d/Sold (cubic yards) Land Reclamation Daily Landfill Cover	4,814 01 & 2002 er year	10,772 10,772 7,964 9,728 Chipped/Shredded 0 0
2002 Fotal Landscape V	Vaste Received (tons): 2000, 20 2000 tons p 2001 tons p 2002 tons p d/Sold (cubic yards) Land Reclamation Daily Landfill Cover Final Landfill Cover	4,814 01 & 2002 er year	10,772 10,772 15,097 7,964 9,728 Chipped/Shredded 0 0 0
Fotal Landscape V	Vaste Received (tons): 2000, 20 2000 tons p 2001 tons p 2002 tons p d/Sold (cubic yards) Land Reclamation Daily Landfill Cover Final Landfill Cover Landscaping	4,814 01 & 2002 er year	10,772 10,772 10,772 10,772 Chipped/Shredded 0 0 0 0 0
Fotal Landscape V	Vaste Received (tons): 2000, 20 2000 tons p 2001 tons p 2002 tons p d/Sold (cubic yards) Land Reclamation Daily Landfill Cover Final Landfill Cover Landscaping on at Agronomic Rates	4,814 01 & 2002 er year	10,772 10,772 10,772 7,964 9,728 Chipped/Shredded 0 0 0 0 0
Fotal Landscape V 2002 Amounts Used	Vaste Received (tons): 2000, 20 2000 tons p 2001 tons p 2002 tons p d/Sold (cubic yards) Land Reclamation Daily Landfill Cover Final Landfill Cover Landscaping on at Agronomic Rates Other	4,814 01 & 2002 er year	10,772 10,772
Fotal Landscape V 2002 Amounts Used	Vaste Received (tons): 2000, 20 2000 tons p 2001 tons p 2002 tons p d/Sold (cubic yards) Land Reclamation Daily Landfill Cover Final Landfill Cover Landscaping on at Agronomic Rates	4,814 01 & 2002 er year	10,772 10,772 10,772 7,964 9,728 Chipped/Shredded 0 0 0 0 0
Total Landscape V 2002 Amounts Use	Vaste Received (tons): 2000, 20 2000 tons p 2001 tons p 2002 tons p d/Sold (cubic yards) Land Reclamation Daily Landfill Cover Final Landfill Cover Landscaping on at Agronomic Rates Other	4,814 01 & 2002 er year	10,772 10,772
Contacts	Vaste Received (tons): 2000, 20 2000 tons p 2001 tons p 2002 tons p d/Sold (cubic yards) Land Reclamation Daily Landfill Cover Final Landfill Cover Landscaping on at Agronomic Rates Other	4,814 01 & 2002 er year	10,772 10,772
Contacts Cobert Lenzini	Vaste Received (tons): 2000, 20 2000 tons p 2001 tons p 2002 tons p d/Sold (cubic yards) Land Reclamation Daily Landfill Cover Final Landfill Cover Landscaping on at Agronomic Rates Other TOTAL	4,814 01 & 2002 er year	10,772 10,772
Contacts Con	Vaste Received (tons): 2000, 20 2000 tons p 2001 tons p 2002 tons p d/Sold (cubic yards) Land Reclamation Daily Landfill Cover Final Landfill Cover Landscaping on at Agronomic Rates Other TOTAL	4,814 01 & 2002 er year	10,772 10,772
Contacts Owner Robert Lenzini 200 Industrial Drive Lincolnshire, IL 60	Vaste Received (tons): 2000, 20 2000 tons p 2001 tons p 2002 tons p d/Sold (cubic yards) Land Reclamation Daily Landfill Cover Final Landfill Cover Landscaping on at Agronomic Rates Other TOTAL	4,814 01 & 2002 er year	10,772 10,772
2002 Amounts Used	Vaste Received (tons): 2000, 20 2000 tons p 2001 tons p 2002 tons p d/Sold (cubic yards) Land Reclamation Daily Landfill Cover Final Landfill Cover Landscaping on at Agronomic Rates Other TOTAL	4,814 01 & 2002 er year	10,772 10,772

	ve-in Compost Facility	T 1.1	
	County Municipality	Kankakee Kankakee	
	Municipality Location	3200 E. Court Street	
	Location Location	N/A	
	Hours of operation	Mon Fri.: 7 a.m 3 p.m.	
	Wastes Accepted	Brush	
	Owner	City of Kankakee, Public Works	<u> </u>
	Operator	City of Kankakee, Public Works	
Facility Facts			
	Identification number	0918045001	
	Date/Year Open - Date/Year Closed	3-18-98 -	
	Permit Expires	3-01-08	
	_		0- III::- EDA D DI-:
	Facility Inspected By	Kankakee County Health Dept. Regional Office	& Illinois EPA, Des Plaines
	on 4-29-03 for five more years.		
Landscape Waste Re	eceived (cu. yds): 2000, 2001 & 2002		
	Grass	Leaves	Brush
2000	cu. yds.	cu. yds.	cu. yds.
2000	0	0	3,261
	0 0	0	8,976 14,334
			<u> </u>
2002		0	· · · · · · · · · · · · · · · · · · ·
2002	0 aste Received (tons): 2000, 2001 & 200	0	<u> </u>
2002	0	0	<u> </u>
2002	0 aste Received (tons): 2000, 2001 & 200 2000 tons per year	0	<u> </u>
2002	0 aste Received (tons): 2000, 2001 & 200 2000 tons per year 2001 tons per year	0 0 11 30	<u> </u>
2002 Total Landscape Wa	0 aste Received (tons): 2000, 2001 & 200 2000 tons per year 2001 tons per year 2002 tons per year	0 0 11 30	<u> </u>
2002 Total Landscape Wa	0 aste Received (tons): 2000, 2001 & 200 2000 tons per year 2001 tons per year 2002 tons per year	0 0 11 30	<u> </u>
2002 Total Landscape Wa	0 aste Received (tons): 2000, 2001 & 200 2000 tons per year 2001 tons per year 2002 tons per year	0 02 11 30 2,150	14,334
Total Landscape Wa	oste Received (tons): 2000, 2001 & 200 2000 tons per year 2001 tons per year 2002 tons per year	0 2 11 30 2,150 Composted	14,334 Chipped/Shredded
Total Landscape Wa	aste Received (tons): 2000, 2001 & 200 2000 tons per year 2001 tons per year 2002 tons per year Sold (cubic yards) Land Reclamation Daily Landfill Cover	0 11 30 2,150 Composted 0	Chipped/Shredded
Total Landscape Wa	aste Received (tons): 2000, 2001 & 200 2000 tons per year 2001 tons per year 2002 tons per year Sold (cubic yards) Land Reclamation Daily Landfill Cover Final Landfill Cover	0 11 30 2,150 Composted 0 0 0	Chipped/Shredded 0 0 0
Total Landscape Wa	aste Received (tons): 2000, 2001 & 200 2000 tons per year 2001 tons per year 2002 tons per year Sold (cubic yards) Land Reclamation Daily Landfill Cover Final Landfill Cover Landscaping	0 11 30 2,150 Composted 0 0 0 0	14,334 Chipped/Shredded 0 0 0 3,792
Total Landscape Wa	aste Received (tons): 2000, 2001 & 200 2000 tons per year 2001 tons per year 2002 tons per year Sold (cubic yards) Land Reclamation Daily Landfill Cover Final Landfill Cover Landscaping at Agronomic Rates	0 11 30 2,150 Composted 0 0 0 0 0	14,334 Chipped/Shredded 0 0 3,792 0
Total Landscape Wa	aste Received (tons): 2000, 2001 & 200 2000 tons per year 2001 tons per year 2002 tons per year Sold (cubic yards) Land Reclamation Daily Landfill Cover Final Landfill Cover Landscaping at Agronomic Rates Other	0 11 30 2,150 Composted 0 0 0 0 0 0	14,334 Chipped/Shredded 0 0 0 3,792 0 0
2002 Amounts Used/	aste Received (tons): 2000, 2001 & 200 2000 tons per year 2001 tons per year 2002 tons per year Sold (cubic yards) Land Reclamation Daily Landfill Cover Final Landfill Cover Landscaping at Agronomic Rates	0 11 30 2,150 Composted 0 0 0 0 0	14,334 Chipped/Shredded 0 0 3,792 0
Total Landscape Wa 2002 Amounts Used/	aste Received (tons): 2000, 2001 & 200 2000 tons per year 2001 tons per year 2002 tons per year Sold (cubic yards) Land Reclamation Daily Landfill Cover Final Landfill Cover Landscaping at Agronomic Rates Other	0 11 30 2,150 Composted 0 0 0 0 0 0	14,334 Chipped/Shredded 0 0 0 3,792 0 0
Total Landscape Wa 2002 Amounts Used/ Land Application Contacts	aste Received (tons): 2000, 2001 & 200 2000 tons per year 2001 tons per year 2002 tons per year Sold (cubic yards) Land Reclamation Daily Landfill Cover Final Landfill Cover Landscaping at Agronomic Rates Other	0 11 30 2,150 Composted 0 0 0 0 0 0	14,334 Chipped/Shredded 0 0 0 3,792 0 0
2002 Total Landscape Wa 2002 Amounts Used/ Land Application Contacts Owner	2000 tons per year 2001 tons per year 2002 tons per year 2002 tons per year 2002 tons per year Land Reclamation Daily Landfill Cover Landscaping at Agronomic Rates Other TOTAL	0 11	14,334 Chipped/Shredded 0 0 0 3,792 0 0
2002 Total Landscape Wa 2002 Amounts Used/ Land Application Contacts Owner City of Kankakee, Pul	2000 tons per year 2001 tons per year 2002 tons per year 2002 tons per year 2002 tons per year Land Reclamation Daily Landfill Cover Landscaping at Agronomic Rates Other TOTAL	0 11 30 2,150 Composted 0 0 0 0 0 0 0 O O O O O O O O O O O O	14,334 Chipped/Shredded 0 0 0 3,792 0 0
2002 Total Landscape Wa 2002 Amounts Used/	2000 tons per year 2001 tons per year 2002 tons per year 2002 tons per year 2002 tons per year Land Reclamation Daily Landfill Cover Landscaping at Agronomic Rates Other TOTAL	0 11	14,334 Chipped/Shredded 0 0 0 3,792 0 0
2002 Total Landscape Wa 2002 Amounts Used/ Land Application Contacts Owner City of Kankakee, Pul Leroy Smith	2000 tons per year 2001 tons per year 2002 tons per year 2002 tons per year 2002 tons per year Land Reclamation Daily Landfill Cover Landscaping at Agronomic Rates Other TOTAL	0 11 30 2,150 Composted 0 0 0 0 0 0 0 O O O O O O O O O O O O	14,334 Chipped/Shredded 0 0 0 3,792 0 0

County	McHenry	
Municipality	Fox Lake	
Location	28955 W. Route 173-B	
Location 2	847-395-3313	
Hours of operation Wastes Accepted	Mon Fri.: 6 a.m 6 p.m. Grass, Leaves, Brush, Organ	ios
Owner	Thelen Sand & Gravel	ics
Operator	Thelen Sand & Gravel Thelen Sand & Gravel	
1		
Facility Facts		
Identification number	1114200001	
Date/Year Open - Date/Year Closed	8-2-96 -	
Permit Expires	4-1-05	
Facility Inspected By	McHenry County Health De Regional Office	pt. & Illinois EPA, Des Plaines
Landscape Waste Received (cu. yds): 2000, 2001 & 2002		
Grass	Leaves	Brush
cu. yds. 2000	cu. yds.	cu. yds. 15,885
		,
2001 75,807 2002 61,730	50,093 68,900	11,845 10,485
32,700	30,700	10,100
Total Landscape Waste Received (tons): 2000, 2001 & 200)2	
2000 tons per year	43,257	
2001 tons per year	43,778	
2002 tons per year	40,045	
2002 Amounts Used/Sold (cubic yards)		
	Composted	Chipped/Shredded
Land Reclamation	0	0
Daily Landfill Cover	0	0
Final Landfill Cover	0	0
Landscaping	35,100	0
Land Application at Agronomic Rates	0	0
Other	0	0
TOTAL	35,100	0
TOTAL	33,100	· ·
Contacts		
Owner	Operator	
Thelen Sand & Gravel	Thelen Sand & Gravel	
Steve Thelen	Steve Thelen	
28955 W. Route 173-B	28955 W. Route 173-B	
Antioch, IL 60002 ☎ 847-395-3313	Antioch, IL 60002 ≅ 847-395-3313	

Willow Ranch Composting Facilit	unty Will	
Municip		
	ation 1371 N. Joliet Road	
Locatio		
Hours of opera		
Wastes Acce		
	wner LaSalle Bank National	
Oper	rator Land & Lakes Yard W	aste Reclamation Inc.
Facility Facts		
Identification nu	mber 1970100001	
Date/Year Open - Date/Year C	losed 7-28-89 -	
Permit Ex		
Facility Inspecte		rvices Division & Illinois EPA, Des
racinty inspects	Plaines Regional Offic	
Permit (Log #2002-110) renewed on 12-16-02 for five r	more years.	
Landscape Waste Received (cu. yds): 2000, 2001 & 2	2002	
Grass	Leaves	Brush
cu. yds.	cu. yds.	cu. yds.
2000 0	0	0
2001 0	0	0
2002 0	0	0
Landscape waste components not itemized.		
Total Landscape Waste Received (tons): 2000, 2001	& 2002	
2000 tons per	year 1	5,742
2001 tons per	year 1	4,917
2002 tons per	year 1	0,639
2002 Amounts Used/Sold (cubic yards)		
	Composted	Chipped/Shredded
Land Reclamation	0	0
Daily Landfill Cover	0	0
Final Landfill Cover	0	0
Landscaping	7,748	0
	0	0
Land Application at Agronomic Rates	O .	
		0
Other	0	0
		0
Other TOTAL	0	
Other	0	
Other TOTAL Contacts Owner	0 7,748 Operator	0
Other TOTAL Contacts Owner LaSalle Bank National Association	0 7,748 Operator Land & Lakes Yard Wa	0
Other TOTAL Contacts Owner LaSalle Bank National Association Dorothy Denning	0 7,748 Operator Land & Lakes Yard Wa Amanda R. Miller	0 aste Reclamation Inc.
Other TOTAL Contacts Owner LaSalle Bank National Association	0 7,748 Operator Land & Lakes Yard Wa	0 aste Reclamation Inc.

Co	ounty Cook	
Municip	vality Winnetka	
	ation 1390 Willow Road	
Locatio		
Hours of opera		30 p.m.
Wastes Acco		
	wner Village of Winnetka rator Village of Winnetka	
Inactive 4-1-01 and throughout 2002.	vinage of willietka	
Facility Facts		
Identification nu	mber 0313330001	
Date/Year Open - Date/Year C		
Permit Ex	pires 4-1-08	
Facility Inspects		es Regional Office
Permit Mod. #1 renewed permit on 7-22-03; Certificate	of Closure pending.	
Landscape Waste Received (cu. yds): 2000, 2001 &	2002	
Grass	Leaves	Brush
cu. yds.	cu. yds.	cu. yds.
2,042	14,654	1,240
2001 0	154	154
0002	0	0
2000 tons per 2001 tons per	-	3,934 54
=	year	
2001 tons per 2002 tons per	year	54
2001 tons per 2002 tons per	year	54
2001 tons per	year year	54
2001 tons per 2002 tons per 2002 Amounts Used/Sold (cubic yards) Land Reclamation	year year Composted	54 0 Chipped/Shredded
2001 tons per 2002 tons per 2002 Amounts Used/Sold (cubic yards) Land Reclamation Daily Landfill Cover	year year Composted 0	Chipped/Shredded 0
2001 tons per 2002 tons per 2002 Amounts Used/Sold (cubic yards) Land Reclamation Daily Landfill Cover Final Landfill Cover	year year Composted 0 0 0	Chipped/Shredded 0 0 0 0
2001 tons per 2002 tons per 2002 Amounts Used/Sold (cubic yards) Land Reclamation Daily Landfill Cover Final Landfill Cover Landscaping	Composted 0 0 0 0	54 0 Chipped/Shredded 0 0 0
2001 tons per 2002 tons per 2002 Amounts Used/Sold (cubic yards) Land Reclamation Daily Landfill Cover Final Landfill Cover Landscaping Land Application at Agronomic Rates	year year Composted 0 0 0 0 0	54 0 Chipped/Shredded 0 0 0
2001 tons per 2002 tons per 2002 Amounts Used/Sold (cubic yards) Land Reclamation Daily Landfill Cover Final Landfill Cover Landscaping Land Application at Agronomic Rates Other	year year Composted 0 0 0 0 0 0 0 0 0	54 0 Chipped/Shredded 0 0 0 0
2001 tons per 2002 tons per 2002 Amounts Used/Sold (cubic yards) Land Reclamation Daily Landfill Cover Final Landfill Cover Landscaping Land Application at Agronomic Rates	year year Composted 0 0 0 0 0	54 0 Chipped/Shredded 0 0 0
2001 tons per 2002 tons per 2002 Amounts Used/Sold (cubic yards) Land Reclamation Daily Landfill Cover Final Landfill Cover Landscaping Land Application at Agronomic Rates Other	year year Composted 0 0 0 0 0 0 0 0 0	54 0 Chipped/Shredded 0 0 0 0
2001 tons per 2002 tons per 2002 Amounts Used/Sold (cubic yards) Land Reclamation Daily Landfill Cover Final Landfill Cover Landscaping Land Application at Agronomic Rates Other TOTAL	year year Composted 0 0 0 0 0 0 0 0 0	54 0 Chipped/Shredded 0 0 0 0
2001 tons per 2002 tons per 2002 Amounts Used/Sold (cubic yards) Land Reclamation Daily Landfill Cover Final Landfill Cover Landscaping Land Application at Agronomic Rates Other TOTAL Contacts Owner Village of Winnetka, Public Works	year year Composted 0 0 0 0 0 0 0 0 0 O Village of Winnetka, Pu	Chipped/Shredded 0 0 0 0 0 0 0 0 0 0
2001 tons per 2002 tons per 2002 Amounts Used/Sold (cubic yards) Land Reclamation Daily Landfill Cover Final Landfill Cover Landscaping Land Application at Agronomic Rates Other TOTAL Contacts Owner Village of Winnetka, Public Works Steven Saunders	year year Composted 0 0 0 0 0 0 0 0 0 Village of Winnetka, Pusteven Saunders	Chipped/Shredded 0 0 0 0 0 0 0 0 0 0
2001 tons per 2002 tons per 2002 Amounts Used/Sold (cubic yards) Land Reclamation Daily Landfill Cover Final Landfill Cover Landscaping Land Application at Agronomic Rates Other TOTAL Contacts Owner Village of Winnetka, Public Works	year year Composted 0 0 0 0 0 0 0 0 0 O Village of Winnetka, Pu	Chipped/Shredded 0 0 0 0 0 0 0 0 0 0

Region Three: Peoria/Quad Cities

Landfills Transfer Stations Compost Facilities



All vehicles coming into a landfill are weighed. This information is used for billing, landfill planning, and payment of appropriate fees.

ANDFILLS IN REGION THREE ACCOUNTED FOR 25.3 PERCENT OF the more than 700.9 million gate cubic yards of capacity statewide on Jan. 1, 2003, the highest in the state.

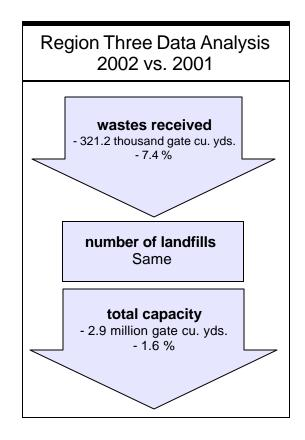
The State's largest landfill, Spoon Ridge Landfill, Fairview, housed 73.6 percent of the capacity in the region, translating to 18.6 percent of the capacity in the State. This landfill received a development permit for an expansion in December of 1997, yet reduced the amount of waste accepted drastically for the past five years. It ranked 51st in terms of wastes received in 2002, yet number one in the State in terms of remaining capacity since 1997. Solid waste planners say rail access would be necessary to increase waste receipts at this site.

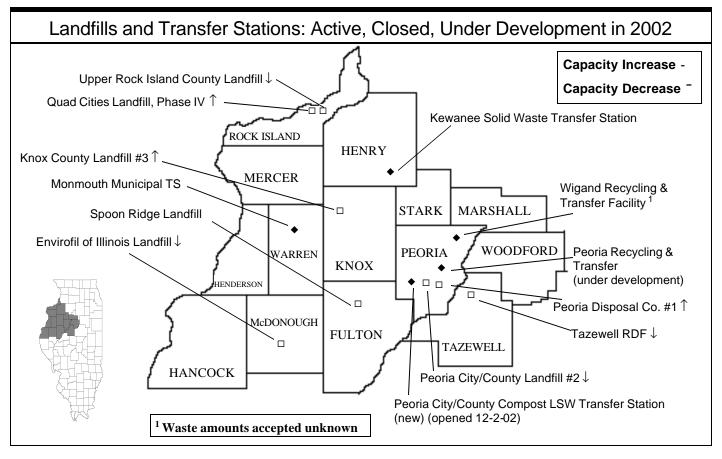
Waste disposed decreased slightly

The Region's landfills reported accepting four million gate cubic yards of waste for disposal during 2002.

In Region Three, the amount of waste received in 2002 by eight landfills was only 321.2 thousand gate cubic yards less than that which was received a year earlier, a 7.4 percent decline.

Upper Rock Island Co. Landfill and Quad Cities Landfill, Phase IV ranked 16th and 18th respectively in terms of waste disposed in 2002.





Region Three Solid Waste Statistics

Counties 14
Area (square miles) 8,170
Population (est.) 758,984

Landfill life expectancy
Years remaining 44 *

Landfills
Active in 2002 8
Expansion in 2001 1
Open after 2002 8

Transfer Stations
Under Development
in 2002 1
Active in 2002 4
New in 2002 1

Compost facilities
Active in 2002 5

Knox County Landfill #3 expansion

In the 15th annual report, Knox County Landfill #3 reported a 3.5 million in-place cubic yard expansion which was allowed on Nov. 21, 2001, with permit modification #14. Its new capacity makes it 29th in the state.

This landfill is one of the three facilities still publicly operated in the State. The others are city of Salem and city of Freeport (the later reached closure in early 2003).

All of the other active landfills in the Region expect to remain open after 2003.

Permit application pending for expansion

A permit application is pending to expand Envirofil of Illinois Landfill, Macomb, as of Sept. 2003.

Hazardous waste landfills

Peoria Disposal Company's (PDC's) 74-acre facility in Peoria is unique. It was one of the state's two active, commercial hazardous waste landfills in 2002. (CID Recycling and Disposal Facility #4, in Chicago, also holds a permit to accept hazardous waste.) PDC #1 accepted waste from nine states other than Illinois in 2002.

Landfills: Wastes Accepted 2002; Remaining Capacities Jan. 1, 2003

	Municipality	County	Wast Cu. Yds.	es Rank ¹	<u>Capac</u> Cu. Yds.	ity Rank ²	Disp. Area Acres	Close Year
Envirofil of Illinois Landfill ◆	. ,	McDonough	285,788	35	775,000	41	53.08	2005
Knox County Landfill #3 ◆	Oneida	Knox	435,720	29	6,349,000	26	42	2017
Peoria City/County Landfill #2	Brimfield	Peoria	596,422	25	10,135,000	18	60	2019
Peoria Disposal Co. #1 ◆	Peoria	Peoria	139,075	43	724,000	42	74	2008
Quad Cities Landfill, Phase IV *	Milan	Rock Island	877,625	18	11,986,000	16	63	2016
Spoon Ridge Landfill ◆	Fairview	Fulton	13	51	130,465,000	1	372	2046
Tazewell Recycl. and Disp. Facility	East Peoria	Tazewell	774,567	21	1,395,000	37	100	2004
Upper Rock Island County Landfill ◆	East Moline	Rock Island	926,911	16	15,366,000	14	96.8	2019
Total			4,036,121		177,195,000			

^{*}Six landfills accepted out-of-state wastes during 2002 totaling 837,586 gate cubic yards, or 20.8% of the region's total.

[◆]Total remaining capacity (from table below) divided by total wastes accepted. Tells how long the region may be served by local landfills at current disposal rates, barring capacity adjustments, until capacity is depleted.

¹ Standing among 51 landfills that accepted wastes during 2002.

² Standing among 51 landfills that reported capacity as of Jan. 1, 2003.

Spoon Ridge Landfill's capacity not readily accessible

The Agency granted Spoon Ridge Landfill, near Fairview, a permit in December 1997, that allowed the facility's owner and operator to expand the disposal area from 80 to 372 acres total landfill area from 995 to 1,038 acres, and raise peak elevation from 813.5 to 915 feet. With a design capacity of 84.6 million airspace cubic yards, the facility has been the state's largest landfill for the past six years.

Six months later, the owners announced a change to temporarily close Spoon Ridge on June 30, 1998, as part of a nationwide effort to cut costs. The landfills owners said, in published reports, they would use the time to continue developing transfer stations and securing waste contracts that will eventually allow wastes from greater Chicago area and southeastern Wisconsin to be transported to Spoon Ridge.

Delegated inspections performed in Tazewell County

The Illinois EPA has delegated inspection authority to Tazewell County Health Department for duties usually performed by the Agency's field office, such as investigating all reports of open dumping and other land pollution incidents, and for inspecting the county's one active landfill and one compost facility.

Transfer station activity relatively unknown...

One municipally owned and operated transfer station handled a little more than 10,000 gate tons of waste, a negligible amount compared to the municipal solid wastes landfilled in the Region during 2002. Amounts are underrepresented, because two transfer stations did not voluntarily report. A new landscape waste transfer station, Peoria City/County Compost LSW Transfer Station, Brimfield, opened in December 2002. Peoria Recycling and Transfer is under development in Peoria at the present time.

Transfer Stations: Wastes Handled 2002
--

	Municipality	County	Tons
Kewanee Solid Waste	Kewanee	Henry	8,300
Monmouth Municipal	Monmouth	Warren	1,755
Peoria City/Co. Comp. LSW TS ^{1,2}	Brimfield	Peoria	0
Wigand Recycl. & Trans. ¹	Chillicothe	Peoria	0
Total			10,055

¹ Active, but waste amounts accepted unknown

Questions and Complaints

Illinois EPA Region Three personnel investigate reports of suspected illegal waste disposal, and inspect the Region's landfills, transfer stations and compost facilities, except in **Tazewell County**, where joint responsibility has been delegated to a local authority.

Questions or complaints concerning pollution control facilities, open dumping or other incidents should be directed to the office having jurisdiction over the site:

Illinois EPA

7620 N. University, Suite 201 Peoria. IL 61614

Phone: 309-693-5462 Fax: 309-693-5324

Tazewell County Health Department 21306 Illinois Route 9
Tremont, IL 61568-9252

Phone: 309-477-2223 Ext. 221

Fax: 309-925-4381

Peoria/Quad Cities Area takes in wastes from three other states in 2002

State	Accepted By
Indiana	Envirofil of Illinois LF
Iowa	Four landfills (Knox Co. LF #3, PDC #1 Quad Cities LF, Phase IV & Spoon Ridge LF)
Wisconsin	Quad Cities LF, Phase IV

² New, 12-2-02

Municipal Waste Management Plans

The Solid Waste Planning and Recycling Act requires all Illinois counties and the city of Chicago to develop, adopt and implement 20-year municipal waste management plans.

Plans include programs and recommendations to achieve solid waste management goals, which typically include waste reduction, recycling, incineration and landfilling as program options.

The law requires each plan to include a program designed to recycle 15 percent of municipal wastes by the end of the third year of the program and 25 percent of municipal wastes by the end of the fifth year, depending upon the availability of markets.

Every five years each plan must identify changes in planning areas, evaluate progress in plan implementation and, if necessary, revise plan recommendations and goals. The county also has the option of updating its solid waste generation rate. The plan is then submitted to the Illinois EPA for review and comment.

Five year plan updates have been adopted by Fulton, Henderson, Henry, Knox, Marshall, McDonough, Mercer, Peoria, Rock Island, Stark, Tazewell, Warren and Woodford counties. Ten year plan updates have been adopted by Peoria, Rock Island and Tazewell counties.

Questions concerning these plans and their availability should be directed to the appropriate local administrators listed in Appendix K of this report.

Details concerning Region Three landfills, transfer stations, and compost facilities follow on pages R3.5 through R3.23.

... but composting increased 28 percent

Six of the region's compost facilities processed more than 22,000 gate tons of landscape wastes during 2002, a 28 percent increase from 2001. Fifty percent of the landscape waste handled in 2002, was managed at Peoria City/County Landfill #1. A new compost site in Peoria, LHF Compost, opened on June 4, 2002.

Compost Facilities: Wastes Accepted 2002							
Municipality County Tons							
Knox County Landfill	Wataga	Knox	3,298				
NEW LHF Compost Inc. 1	Peoria	Peoria	1,453				
Monmouth Municipal	Monmouth	Warren	2,526				
Pekin Composting Facility	Pekin	Tazewell	1,960				
Peoria City/Co. LF #1	Brimfield	Peoria	11,308				
Upper Rock Island County	Upper Rock Island County East Moline Rock Island 1,876						
Total			22,421				
¹ New, opened 6-24-02							

Recycling rates range from 1.8 to 34.8 percent

While the Agency does not regulate recycling, it does survey recycling coordinators statewide. Those in Region Three reported recycling rates ranging from 1.8 to 34.8 percent. The regional recycling rate of 25.6 percent is viewed as the average rate for 2002. Only two counties did not report new data for 2002. ◆

Municipal Wastes Recycled									
County	Estimated Population	Waste G Tons	enerated PCD	Waste Tons	Recycled Percent				
Fulton	38,250	28,189	4.0	4,516	16.0				
Hancock	21,146	15,602	4.0	280	1.8				
Henderson ^{1&2}	8,213	7,494	5.0	2,128	28.4				
Henry ^{1 & 2}	51,020	32,589	3.5	2,561	7.9				
Knox ^{1 & 2}	56,400	49,870	4.8	12,300	24.7				
Marshall 1	13,180	9,621	4.0	1,916	19.9				
McDonough ¹	32,913	8,429	1.4	2,934	34.8				
Mercer 1	16,957	2,743	0.9	663	24.2				
Peoria ²	183,443	325,445	9.7	100,716	30.9				
Rock Island	149,374	220,812	8.1	58,890	26.7				
Stark ¹	6,332	3,467	3.0	394	11.4				
Tazewell	128,521	148,936	6.3	39,557	26.6				
Warren ¹	18,735	7,145	2.1	1,995	27.9				
Woodford	34,500	38,407	6.1	1,387	3.6				
Totals	758,984	898,749	6.5	230,237	25.6% ³				

¹ Has residential recycling ordinance.

² Has commercial recycling ordinance.

³ Regional average.

Envirofil of Illinois Landfill

McDonough
Macomb
13998 E. 1400th St.
309-836-2728
MonFri.: 7 a.m 4:30 p.m.
Municipal, nonhazardous special
\$30 per ton
Waste Management of Illinois Inc.**
Waste Management of Illinois Inc.**

Facility Facts					
Identification number	1098100003				
Design capacity, airspace cu.yds.	1,751,040				
Total permitted landfill area, acres	156.1				
Permitted disposal area, acres	53.08*				
Highest permitted elevation, feet (msl)	744				
Leachate monitoring stations	10				
Groundwater monitoring wells	24				
Methane collection system	Utility landfill gas flare				
Years remaining, estimated by landfill	3				
Date/year to open Date/year to close	1974 - 2005				

^{*}Mod. #6 approved expansion of the facility boundary to include the 80.44 ac. parcel north of the disposal area; lateral expansion's footprint is 11.4 ac. Permit application (Log 2002-007) pending Illinois EPA approval.

Wastes Received: 2000, 2001, 2002

	TOTAL WASTES ACCEPTED			OUT-OF-STATE WASTES ACCEPTED			
	gate cu. yds	tons	tons/day	gate cu/yds.	tons	% of total	
2000	409,237	124,011	477	1,021	309	0	
2001	319,198	96,727	372	1,434	435	0	
2002	285,788	86,602	333	1,252	379	0	
2000 State	e of Origin: Illinois, Iowa	2001 State o	f Origin: Illinois, Iowa	2002 State of C	Origin: Illinois, In	diana	

Remaining Capacities: Jan. 1, 2002 and Jan. 1, 2003 2002 certified gate cu. yds. (tons) 983,000 (298,000) 2003 certified gate cu. yds. (tons) 775,000 (235,000)

Audits and Inspections					
Solid Waste Mgt. Fees paid in 2002 \$70,959					
Last audited by Illinois EPA	4-18-00, 5-22-01 & 4-4-02				
Facility inspected by	Illinois EPA, Peoria Regional Office				

Contacts

Owner

Waste Management of Illinois Inc.** 13998 E. 1400th St., P.O. Box 375

Macomb, IL 61455 Contact: Steve Harenberg ☎ 309-836-2728

Operator

Waste Management of Illinois Inc.** 13998 E. 1400th St., P.O. Box 375

Macomb, IL 61455
Contact: Steve Harenberg

2 309-836-2728

^{**}A subsidiary of Waste Management Inc. Midwest, 1001 Fannin, Suite 4000, Houston, TX 77002 * 713-512-6200.

	v	ll #3				
			County	Knox		
		Mun	nicipality	Oneida		
			Location	996 Knox Road 2150 Eas	t	
		Loc	cation 🕿	309-343-3121		
		Hours of o	peration	MonFri.: 8 a.m 4 p.m	ı.; Sat.: 8 a.m no	on
		Wastes	accepted	Municipal, nonhazardous		
		Tip	pping fee	\$22.50 per ton	_	
			Owner	Knox County Landfill Co	mmittee	
		(Operator	Knox County Landfill #3		
			Facilit	y Facts		
		Identification	number	0958160003		
	Design o	apacity, airspac	e cu.yds.	1,800,000		
	Total pern	itted landfill ar	ea, acres	139.7		
	Perm	itted disposal ar	ea, acres	42		
		tted elevation, f		845		
		hate monitoring		1		
		dwater monitor	_	8		
		ethane collection	•	Under development		
		ng, estimated by		15		
	Date/year to o	pen Date/year	r to close	1982 - 2017		
	TOTAL V	Wastes ASTES ACCEP		2000, 2001, 2002	ATE WASTES A	CCEPTED
	— IUIAL V	ASTES ACCEP	TED		AIE WASIES A	
	gate cu, vds	tons	tons/da	v gate cu/vds.	tons	% of total
2000	gate cu. yds	81 382	tons/da		tons	% of total
	268,560	81,382	313	1,317	399	0
2001	268,560 403,940	81,382 122,406	313 471	1,317 656	399 199	0
2001	268,560 403,940 435,720	81,382 122,406 132,036	313 471 508	1,317 656 555	399 199 168	0 0 0
2001	268,560 403,940 435,720 of Origin: Illinois, Iow	81,382 122,406 132,036 a 2001 State or	313 471 508 of Origin: Illin	1,317 656 555 nois, Iowa 2002 State of	399 199 168 Origin: Illinois, Io	0 0 0
2001	268,560 403,940 435,720 of Origin: Illinois, Iow R	81,382 122,406 132,036 a 2001 State or emaining Cap	313 471 508 f Origin: Illinocities: Ja	1,317 656 555 nois, Iowa 2002 State of an. 1, 2002 and Jan. 1	399 199 168 Origin: Illinois, Io , 2003	0 0 0
2001	268,560 403,940 435,720 of Origin: Illinois, Iow R 2002 cer	81,382 122,406 132,036 a 2001 State o remaining Cap	313 471 508 of Origin: Illinocacities: Jacks. (tons)	1,317 656 555 nois, Iowa 2002 State of an. 1, 2002 and Jan. 1 6,347,000	399 199 168 Origin: Illinois, Io , 2003	0 0 0 0 0 0 0 23,000)
2001 2002 2000 State	268,560 403,940 435,720 of Origin: Illinois, Iow R 2002 cer 2003 cer	81,382 122,406 132,036 a 2001 State or emaining Cap tified gate cu. you	313 471 508 of Origin: Illinocacities: Jacks. (tons) ds. (tons)	1,317 656 555 nois, Iowa 2002 State of in. 1, 2002 and Jan. 1 6,347,000 6,349,000	399 199 168 Origin: Illinois, Io , 2003 (1,9)	0 0 0 0 0 0 0 0 0 23,000)
2001 2002 2000 State	268,560 403,940 435,720 of Origin: Illinois, Iow R 2002 cer 2003 cer 1-1-02 capacity is 3.5	81,382 122,406 132,036 a 2001 State or emaining Cap tified gate cu. you	313 471 508 of Origin: Illinocacities: Jacks. (tons) ds. (tons)	1,317 656 555 nois, Iowa 2002 State of an. 1, 2002 and Jan. 1 6,347,000	399 199 168 Origin: Illinois, Io , 2003 (1,9)	0 0 0 0 0 0 0 0 0 23,000)
2001 2002 2000 State	268,560 403,940 435,720 of Origin: Illinois, Iow R 2002 cer 2003 cer 1-1-02 capacity is 3.5	81,382 122,406 132,036 a 2001 State or emaining Captified gate cu. your million in-place constitution of the constitution of t	313 471 508 of Origin: Illin cacities: Ja ds. (tons) ds. (tons) cu. yds. expan	1,317 656 555 nois, Iowa 2002 State of in. 1, 2002 and Jan. 1 6,347,000 6,349,000	399 199 168 Origin: Illinois, Io , 2003 (1,9)	0 0 0 0 0 0 0 0 0 23,000)
2001 2002 2000 State	268,560 403,940 435,720 of Origin: Illinois, Iow R 2002 cer 2003 cer 1-1-02 capacity is 3.5 300-LF).	81,382 122,406 132,036 a 2001 State or emaining Captified gate cu. your million in-place constitution of the constitution of t	313 471 508 of Origin: Illinocities: Jacks. (tons) ds. (tons) cu. yds. expan	1,317 656 555 nois, Iowa 2002 State of an. 1, 2002 and Jan. 1 6,347,000 6,349,000 sion allowed on 11-21-01 b	399 199 168 Origin: Illinois, Io , 2003 (1,9)	0 0 0 0 0 0 0 0 0 23,000)
2001 2002 2000 State	268,560 403,940 435,720 of Origin: Illinois, Iow R 2002 cer 2003 cer 1-1-02 capacity is 3.5 300-LF).	81,382 122,406 132,036 a 2001 State or emaining Capetified gate cu. your tified gate cu. your million in-place co.	313 471 508 of Origin: Illinocacities: Jacks. (tons) ds. (tons) eu. yds. expan Audits and d in 2002	1,317 656 555 nois, Iowa 2002 State of an. 1, 2002 and Jan. 1 6,347,000 6,349,000 sion allowed on 11-21-01 b	399 199 168 Origin: Illinois, Io , 2003 (1,9) (1,9) Oy Permit Modifica	0 0 0 0 0 0 0 0 0 23,000)
2001 2002 2000 State	268,560 403,940 435,720 of Origin: Illinois, Iow R 2002 cer 2003 cer 1-1-02 capacity is 3.5 300-LF).	81,382 122,406 132,036 a 2001 State or emaining Captified gate cu. your tified gate cu. your million in-place content of the Mgt. Fees paid	313 471 508 of Origin: Illinocities: Jacks. (tons) ds. (tons) cu. yds. expan Audits and d in 2002 nois EPA	1,317 656 555 nois, Iowa 2002 State of an. 1, 2002 and Jan. 1 6,347,000 6,349,000 sion allowed on 11-21-01 to Inspections \$116,400	399 199 168 Origin: Illinois, Io , 2003 (1,9) (1,9) oy Permit Modification	0 0 0 0 0 0 0 0 0 23,000)
2001 2002 2000 State	268,560 403,940 435,720 of Origin: Illinois, Iow R 2002 cer 2003 cer 1-1-02 capacity is 3.5 300-LF).	81,382 122,406 132,036 a 2001 State or emaining Captified gate cu. your tified gate cu. your million in-place content of the Mgt. Fees paidst audited by Illings	313 471 508 of Origin: Illinocities: Jacks. (tons) ds. (tons) cu. yds. expan Audits and d in 2002 nois EPA pected by	1,317 656 555 nois, Iowa 2002 State of an. 1, 2002 and Jan. 1 6,347,000 6,349,000 sion allowed on 11-21-01 be a Inspections \$116,400 4-24-00, 4-24-01 & 3-27- Illinois EPA, Peoria Regional state of the second state of the secon	399 199 168 Origin: Illinois, Io , 2003 (1,9) (1,9) oy Permit Modification	0 0 0 0 0 0 0 0 0 23,000)
2001 2002 2000 State Included in #14 (2000-	268,560 403,940 435,720 of Origin: Illinois, Iow R 2002 cer 2003 cer 1-1-02 capacity is 3.5 300-LF).	81,382 122,406 132,036 a 2001 State or emaining Captified gate cu. your tified gate cu. your million in-place content of the Mgt. Fees paidst audited by Illings	313 471 508 of Origin: Illinocities: Jacks. (tons) ds. (tons) cu. yds. expan Audits and d in 2002 nois EPA pected by	1,317 656 555 nois, Iowa 2002 State of an. 1, 2002 and Jan. 1 6,347,000 6,349,000 sion allowed on 11-21-01 b Inspections \$116,400 4-24-00, 4-24-01 & 3-27-	399 199 168 Origin: Illinois, Io , 2003 (1,9) (1,9) oy Permit Modification	0 0 0 0 0 0 0 0 0 23,000)
2001 2002 2000 State Included in #14 (2000-	268,560 403,940 435,720 of Origin: Illinois, Iow R 2002 cer 2003 cer 1-1-02 capacity is 3.5 300-LF).	81,382 122,406 132,036 a 2001 State or emaining Captified gate cu. your tified gate cu. your million in-place content of the Mgt. Fees paidst audited by Illings	313 471 508 of Origin: Illinocities: Jacks. (tons) ds. (tons) cu. yds. expan Audits and d in 2002 nois EPA pected by	1,317 656 555 nois, Iowa 2002 State of an. 1, 2002 and Jan. 1 6,347,000 6,349,000 sion allowed on 11-21-01 to Inspections \$116,400 4-24-00, 4-24-01 & 3-27- Illinois EPA, Peoria Regionatacts	399 199 168 Origin: Illinois, Io , 2003 (1,9) (1,9) oy Permit Modification	0 0 0 0 0 0 0 0 0 23,000)
Included in #14 (2000- Owner Knox Cour Knox Cour	268,560 403,940 435,720 of Origin: Illinois, Iow R 2002 cer 2003 cer 1-1-02 capacity is 3.5 300-LF). Solid Was Lateraty Landfill Committee anty Courthouse	81,382 122,406 132,036 a 2001 State or emaining Captified gate cu. your tified gate cu. your million in-place content of the Mgt. Fees paidst audited by Illings	313 471 508 of Origin: Illinocities: Jacks. (tons) ds. (tons) cu. yds. expan Audits and d in 2002 nois EPA pected by	1,317 656 555 nois, Iowa 2002 State of an. 1, 2002 and Jan. 1 6,347,000 6,349,000 sion allowed on 11-21-01 to Inspections \$116,400 4-24-00, 4-24-01 & 3-27- Illinois EPA, Peoria Regionatacts Operator	399 199 168 Origin: Illinois, Io , 2003 (1,9) (1,9) oy Permit Modification	0 0 0 0 0 0 0 0 0 23,000)
2001 2002 2000 State Included in #14 (2000- Owner Knox Cour Knox Cour Galesburg,	268,560 403,940 435,720 of Origin: Illinois, Iow R 2002 cer 2003 cer 1-1-02 capacity is 3.5 300-LF). Solid Was Lateraty Landfill Committee anty Courthouse	81,382 122,406 132,036 a 2001 State or emaining Captified gate cu. your tified gate cu. your million in-place content of the Mgt. Fees paidst audited by Illings	313 471 508 of Origin: Illinocities: Jacks. (tons) ds. (tons) cu. yds. expan Audits and d in 2002 nois EPA pected by	1,317 656 555 nois, Iowa 2002 State of an. 1, 2002 and Jan. 1 6,347,000 6,349,000 sion allowed on 11-21-01 to a sion allowed o	399 199 168 Origin: Illinois, Io , 2003 (1,9) (1,9) oy Permit Modification	0 0 0 0 0 0 0 0 0 23,000)

309-375-6795

309-341-0901

Peoria	City/County 1	Landfill #2					
			County	Peoria			
		Mun	icipality	Brimfield			
			Location	11501 W. Co	ttonwood I	Road	
		Loc	cation 🖀	309-565-428			
		Hours of o	-	MonSat.: 5	a.m 6 p.:	m.	
			accepted	Municipal, no	nhazardou	s special	
		Tip	pping fee	\$31 per ton			
			Owner	•		f Peoria, Solid Waste	Disposal Board
			Operator	Peoria City/C	ounty LF i	#2**	
			Facili	ty Facts			
		Identification		1438165003			
	Design	capacity, airspac	e cu.yds.	7,477,800			
	Total peri	mitted landfill ar	ea, acres	99.6			
	Pern	nitted disposal ar	ea, acres	60			
	Highest perm	itted elevation, f	eet (msl)	782			
	Lea	chate monitoring	stations	2			
	Grou	ndwater monitor	ing wells	9			
	N	Iethane collectio	n system	None			
	Years remain	ing, estimated by	y landfill	17			
	Date/year to	open Date/year	r to close	3-9-98 - 2019			
		Wastes	Received	1: 2000, 2001	. 2002		
	TOTAL \	WASTES ACCEP		•		FATE WASTES AC	CEPTED
	gate cu. yds	tons	tons/da	ay gate	cu/yds.	tons	% of total
2000	529,518	160,460	617		0	0	0
2001	596,710	180,821	695		0	0	0
2002	596,422	180,734	695		0	0	0
2000 State	e of Origin: Illinois only					Origin: Illinois only	
		Remaining Cap				<u> </u>	
		rtified gate cu. yo			51,000		28,000)
	2003 ce	rtified gate cu. yo	ds. (tons)	10,1	35,000	(3,07	(1,000)
			Audits and	d Inspections	}		
	Solid Was	ste Mgt. Fees pai		\$213,656			
	La	ast audited by Illi	nois EPA	3-14-00, 5-1-	01 & 5-28-	-02	
		Facility insp		Illinois EPA,			
			Co	ntacts			
Owner				Operator			

Owner Operator

Joint City and County of Peoria, Solid Waste Disposal Board

419 Fulton St., Room 307

Contact: Stephen Van Winkle

2 309-494-8800

Peoria, IL 61602

Operator

Peoria City/County LF #2** 11501 W. Cottonwood Road

Brimfield, IL 61517 Contact: Steve Harenberg

2 309-565-4281

^{**}A subsidiary of Waste Management Inc. Midwest, 1001 Fannin, Suite 4000, Houston, TX 77002 * 713-512-6200. Regional Office: Waste Management of Illinois Inc., 720 Butterfield Road, Lombard, IL 60148 * 630-572-8800

Peoria Disposal Co. #1

County	Peoria
Municipality	Peoria
Location	4349 W. Southport Road
Location 🖀	309-674-4238
Hours of operation	MonFri.: 7 a.m 3:30 p.m.
Wastes accepted	Nonhazardous special, hazardous*
Tipping fee	\$100 per ton
Owner	Peoria Disposal Co.
Operator	Peoria Disposal Co.

*Holds permit to accept hazardous waste.

Facility Facts

Identification number	1438120003
Design capacity, airspace cu.yds.	1,847,000
Total permitted landfill area, acres	90
Permitted disposal area, acres	74
Highest permitted elevation, feet (msl)	670
Leachate monitoring stations	9
Groundwater monitoring wells	26
Methane collection system	None
Years remaining, estimated by landfill	5
Date/year to open Date/year to close	1979 - 2008

Wastes Received: 2000, 2001, 2002

	TOTAL V	TOTAL WASTES ACCEPTED		— OUT-OF-STATE WASTES ACCEPTED		
	gate cu. yds	tons	tons/day	gate cu/yds.	tons	% of total
2000	157,408	47,699	183	68,293	20,695	43
2001	122,579	37,145	143	53,930	16,342	44
2002	139,075	42,144	162	64,549	19,560	46

2000 State of Origin: Arkansas, Illinois, Indiana, Iowa, Kansas, Kentucky, Minnesota, Missouri, Nebraska, Tennessee, Wisconsin
 2001 State of Origin: Arkansas, Illinois, Indiana, Iowa, Kentucky, Minnesota, Missouri, Nebraska, Tennessee, Wisconsin
 2002 State of Origin: Arkansas, Illinois, Indiana, Iowa, Kentucky, Minnesota, Missouri, Nebraska, Tennessee, Wisconsin

Remaining Capacities: Jan. 1, 2002 and Jan. 1, 2003

20	02 certified gate cu. yds. (tons)	710,000	(215,000)	
20	03 certified gate cu. yds. (tons)	724,000	(219,000)	

Audits and Inspections

Solid Waste Mgt. Fees paid in 2002	\$3,450
Last audited by Illinois EPA	8-29-00, 9-4-01 & 8-20-02
F 114 1 4 1 1	THE CONTRACTOR OF THE CONTRACT

Facility inspected by Illinois EPA, Peoria Regional Office

Contacts

Owner

Peoria Disposal Co. 4700 N. Sterling Ave. Peoria, IL 61614 Contact: Ron L. Edwards

2 309-676-4893

Operator

Peoria Disposal Co. 4700 N. Sterling Ave. Peoria, IL 61614 Contact: Ron L. Edwards

2 309-676-4893

	Cities Landfil		County	Rock Island		
		M	County Sunicipality	Milan		
		IVI	Location	13606 Knoxville Road		
			Location 2	309-787-2303		
			f operation	MonFri.: 7 a.m 4 p	m · Sat · 8 a m - no	oon
			es accepted	Municipal, nonhazardo		
			Tipping fee	\$11 per cubic yard	as special, e ee z de	.0113
			Owner	Millennium Waste Inc.		
			Operator	Millennium Waste Inc.		
			T 41	(F (
		Identificati		ty Facts		
	Docion	Identificati		1610400018 7.544.000		
		capacity, airsp mitted landfill		7,544,900 142.21		
		mitted disposal		63		
		nitted disposar		825		
		ichate monitori	· · · · · · · · · · · · · · · · · · ·	3		
		ındwater monit	_	20		
		Methane collect		Gas-to-energy		
		ning, estimated	-	14		
		open Date/y	_	1983 - 2016		
		Wasi	tes Received	: 2000, 2001, 2002		
	_	WASTES ACC			STATE WASTES A	
	gate cu. yds	tons	tons/da		tons	% of total
2000	819,814	248,428	955	454,767	137,808	55
2001	856,695	259,605	998	493,370	149,506	58
2002	877,625	265,947	1,023	434,075	131,538	49
	of Origin: Illinois, Io	wa, Wisconsin	2001 State of	Origin: Illinois, Iowa, W	isconsin 2002 Sta	nte of Origin: Illino
Iowa, Wisc		Remaining C	anacities: J	an. 1, 2002 and Jan.	1, 2003	
				, 0 0 0	-,	
	2002 c	ertified gate cu.		11,831,000	(3,	585,000)
		ertified gate cu. ertified gate cu.	yds. (tons)	11,831,000 11,986,000		585,000) 632,000)
			yds. (tons)	11,986,000		
	2003 c	ertified gate cu.	yds. (tons) yds. (tons) Audits and	11,986,000 I Inspections		
	2003 co	ertified gate cu. aste Mgt. Fees p	yds. (tons) yds. (tons) Audits and paid in 2002	11,986,000 I Inspections \$176,368	(3,	
	2003 co	ertified gate cu. aste Mgt. Fees p	yds. (tons) yds. (tons) Audits and paid in 2002 Illinois EPA	11,986,000 1 Inspections \$176,368 11-27-00, 8-6-01 & 7-1	(3,	
	2003 co	ertified gate cu. aste Mgt. Fees p	yds. (tons) yds. (tons) Audits and paid in 2002	11,986,000 I Inspections \$176,368	(3,	
	2003 co	ertified gate cu. aste Mgt. Fees p	Audits and additional EPA Inspected by	11,986,000 1 Inspections \$176,368 11-27-00, 8-6-01 & 7-1 Illinois EPA, Peoria Resentacts	(3,	
Owner	2003 co	ertified gate cu. aste Mgt. Fees p	Audits and additional EPA Inspected by	11,986,000 I Inspections \$176,368 11-27-00, 8-6-01 & 7-1 Illinois EPA, Peoria Resolutacts Operator	(3,	
Millenniun	Solid Waste Inc.	ertified gate cu. aste Mgt. Fees p	Audits and additional EPA Inspected by	11,986,000 I Inspections \$176,368 11-27-00, 8-6-01 & 7-1 Illinois EPA, Peoria Re ntacts Operator Millennium Waste Inc.	(3,	
Millennium	Solid Waste Inc.	ertified gate cu. aste Mgt. Fees p	Audits and additional EPA Inspected by	11,986,000 I Inspections \$176,368 11-27-00, 8-6-01 & 7-1 Illinois EPA, Peoria Re ntacts Operator Millennium Waste Inc. 13606 Knoxville Road	(3,	
Millennium 13606 Kno Milan, IL	Solid Waste Inc.	ertified gate cu. aste Mgt. Fees p	Audits and additional EPA Inspected by	11,986,000 I Inspections \$176,368 11-27-00, 8-6-01 & 7-1 Illinois EPA, Peoria Re ntacts Operator Millennium Waste Inc.	(3,	

Spoon Ridge Landfill

County Fulton	
Municipality Fairview	
Location Route 1, High	way 97 North
Location ☎ 309-778-2787	
Hours of operation N/A	
Wastes accepted Municipal, nor	nhazardous special
Tipping fee N/A	
Owner BFI Waste Sys	stems of North America Inc.**
Operator BFI Waste Sys	stems of North America Inc.**
Hours of operation N/A Wastes accepted Municipal, nor Tipping fee N/A Owner BFI Waste Sys	stems of North America Inc.**

Facili	ity Facts
Identification number	0578080002
Design capacity, airspace cu.yds.	84,620,000
Total permitted landfill area, acres	N/A
Permitted disposal area, acres	372
Highest permitted elevation, feet (msl)	915
Leachate monitoring stations	19
Groundwater monitoring wells	32
Methane collection system	None
Years remaining, estimated by landfill	43*

^{*}The site is operating in a diminished capacity, due to unfavorable market conditions. Upon re-opening, the waste volume could be three million cu. yds. per year.

5-31-93 - 2046

Wastes Received: 2000, 2001, 2002

	TOTAL WA	ASTES ACCEP	TED	OUT-OF-ST	ATE WASTES ACC	EPTED
	gate cu. yds	tons	tons/day	gate cu/yds.	tons	% of total
2000	10	3	0	0	0	0
2001	19	6	0	19	6	100
2002	13	4	0	13	4	100
2000 State	of Origin: Illinois only	2001 State of	Origin: Illinois, Iowa	2002 State of O	rigin: Illinois, Iowa	

Remaining Capacities: Jan. 1, 2002 and Jan. 1, 2003 2002 certified gate cu. yds. (tons) 130,465,000 (39,535,000) 2003 certified gate cu. yds. (tons) 130,465,000 (39,535,000)

Audits and	d Inspections
Solid Waste Mgt. Fees paid in 2002	\$0
Last audited by Illinois EPA	None
Facility inspected by	Illinois EPA, Peoria Regional Office

Contacts

Owner Operator

Date/year to open -- Date/year to close

BFI Waste Systems of North America Inc.**
Route 1, Highway 97 North

Fairview, IL 61432 Contact: Drew Bergenthal

2 309-778-2787 or 708-824-3073

BFI Waste Systems of North America Inc.**

Route 1, Highway 97 North Fairview, IL 61432 Contact: Drew Bergenthal

2 309-778-2787 or 708-824-3073

^{**}A subsidiary of Allied Waste Industries Inc., 15880 N. Greenway-Hayden Loop, Suite 100, Scottsdale, AZ 85260 * 480-627-2700. Regional Office: 13832 S. Kostner, Crestwood, IL 60445 * 708-824-3060

Tazew	ell Recycling an	d Disposa	l Facility	7			
			County	Tazewe	ell		
		Mun	nicipality	East Pe	eoria		
			Location	3550 E	. Washington St.		
		Loc	cation 🕿	309-69	4-0295		
		Hours of o	peration	MonS	Sat.: 5 a.m 6 p.m.		
		Wastes	accepted	Munici	pal, nonhazardous s	pecial, liquids for	solidification
		Tip	pping fee	\$32.50	per ton		
			Owner	Waste	Management of Illin	ois Inc.**	
		(Operator	Waste	Management of Illin	ois Inc.**	
			E . 92	E 4			
		Identification		y Facts 179806			
	Dogian or	pacity, airspac					
		tted landfill ar		7,454,8 154	0/0		
		ted disposal ar		100			
	Highest permit			764.8			
		ate monitoring		20			
		water monitor		20			
		thane collection		Gas-to	-energy		
	Years remainin			2	2004		
	Date/year to op	en Date/yeai	to close	1975 -	2004		
		Wastes	Received	2000	, 2001, 2002		
	TOTAL W	ASTES ACCEP		2000	•	TE WASTES AC	CEPTED
	gate cu. yds	tons	tons/da	v	gate cu/yds.	tons	% of total
2000	1,190,980	360,903	1,388	•	0	0	0
	· · ·	· · · · · · · · · · · · · · · · · · ·					
2001	1,117,858	338,745	1,303		0	0	0
2002	774,567	234,717	903		0	0	0
2000 State	e of Origin: Illinois only	2001 State of			2002 State of Ori	•	
		ified gate cu. yo		111. 1, 2	2,400,000		27,000)
						•	· · · · · · · · · · · · · · · · · · ·
	2003 cert	ified gate cu. yo	is. (tons)		1,395,000	(42	(3,000)
		1	Audits and	Inspe	ctions		
	Solid Waste	Mgt. Fees pai	d in 2002	\$220,0	18		
	Last	audited by Illi	nois EPA	4-4-00	, 7-17-01 & 5-9-02		
		Facility insp	ected by		ell County Health D al Office	epartment & Illino	ois EPA, Peoria
			Cor	tacts			
	nagement of Illinois Inc.*	*	Con	Operate Waste M	Management of Illino	ois Inc.**	
	/ashington St. a, IL 61611				Washington St. oria, IL 61611		

East Peoria, IL 61611
Contact: Steve Harenberg
Contact: Steve Harenberg
309-694-0295
East Peoria, IL 61611
Contact: Steve Harenberg
309-694-0295

^{**}A subsidiary of Waste Management Inc. Midwest, 1001 Fannin, Suite 4000, Houston, TX 77002 * 713-512-6200. Regional Office: Waste Management of Illinois Inc., 720 Butterfield Road, Lombard, IL 60148 * 630-572-8800

Upper Rock Island County Landfill County Rock Island Municipality East Moline Location 17201 20th Ave. North Location 2 309-496-2396 Hours of operation Mon.-Fri.: 7 a.m. - 4 p.m.; Sat.: 7 a.m. - noon Wastes accepted Municipal, nonhazardous special Tipping fee \$34 per ton Owner Upper Rock Island County Landfill Inc.** **Operator** Upper Rock Island County Landfill Inc.** **Facility Facts Identification number** 1618100014 Design capacity, airspace cu.yds. 9.071.000 Total permitted landfill area, acres 195 Permitted disposal area, acres 96.8 Highest permitted elevation, feet (msl) 742 Leachate monitoring stations 10 **Groundwater monitoring wells** 15 Methane collection system Gas-to-energy Years remaining, estimated by landfill 17 Date/year to open -- Date/year to close 12-31-81 - 2019 Permit modification #15 issued 10-6-00 allowed an increase of 1.9 million cu. yds. capacity. Wastes Received: 2000, 2001, 2002 TOTAL WASTES ACCEPTED OUT-OF-STATE WASTES ACCEPTED gate cu. yds tons tons/day gate cu/yds. tons % of total 2000 1,079,030 326,979 1,258 445,089 134,875 41 2001 940,298 284,939 1.096 363,982 110,298 39 2002 926,911 280,882 1,080 337,082 102,146 36 2000 State of Origin: Illinois, Iowa 2001 State of Origin: Illinois, Iowa 2002 State of Origin: Illinois, Iowa Remaining Capacities: Jan. 1, 2002 and Jan. 1, 2003 2002 certified gate cu. yds. (tons) 16,677,000 (5,054,000)2003 certified gate cu. yds. (tons) 15,366,000 (4,656,000)**Audits and Inspections** Solid Waste Mgt. Fees paid in 2002 \$265,047 Last audited by Illinois EPA 11-28-00, 8-7-01 & 7-16-02 Facility inspected by Illinois EPA, Peoria Regional Office **Contacts** Owner Operator

Upper Rock Island County Landfill Inc.**

Upper Rock Island County Landfill Inc.**

P.O. Box 159 P.O. Box 159

East Moline, IL 61244
Contact: Dave Geier

2 309-496-2396

Cast Moline, IL 61244
Contact: Dave Geier

3 309-496-2396

Contact: Dave Geier

3 309-496-2396

^{**}A subsidiary of Allied Waste Industries Inc., 15880 N. Greenway-Hayden Loop, Suite 100, Scottsdale, AZ 85260 * 480-627-2700. Regional Office: 13832 S. Kostner, Crestwood, IL 60445 * 708-824-3060

	Municipality Location Location Hours of operation Wastes accepted Tipping fee Owner Operator Facili Identification number Opened, year Facility acreage	Henry Kewanee Fisher Avenue 309-852-5286 Mon Sat.: 8 a.m 2 p.m. Municipal, C & D debris \$34.56/ton City of Kewanee City of Kewanee ity Facts 0730650023 1993
	Location Hours of operation Wastes accepted Tipping fee Owner Operator Facili Identification number Opened, year	309-852-5286 Mon Sat.: 8 a.m 2 p.m. Municipal, C & D debris \$34.56/ton City of Kewanee City of Kewanee ity Facts 0730650023 1993
	Hours of operation Wastes accepted Tipping fee Owner Operator Facili Identification number Opened, year	Mon Sat.: 8 a.m 2 p.m. Municipal, C & D debris \$34.56/ton City of Kewanee City of Kewanee ity Facts 0730650023 1993
	Wastes accepted Tipping fee Owner Operator Facili Identification number Opened, year	Municipal, C & D debris \$34.56/ton City of Kewanee City of Kewanee ity Facts 0730650023 1993
	Tipping fee Owner Operator Facili Identification number Opened, year	\$34.56/ton City of Kewanee City of Kewanee ity Facts 0730650023 1993
	Owner Operator Facili Identification number Opened, year	City of Kewanee City of Kewanee ity Facts 0730650023 1993
	Operator Facility Identification number Opened, year	City of Kewanee ity Facts 0730650023 1993
	Facili Identification number Opened, year	ity Facts 0730650023 1993
	Identification number Opened, year	0730650023 1993
	Opened, year	1993
	Facility acreage	
		2.1
		d: 2000, 2001, 2002
Tons per	year	Tons per day (average)
2000 10,000		40
2001 8,500		34
2002 8,300		34
	Insp	pections
	Facility inspected by	Illinois EPA, Peoria Regional Office
	Со	ontacts
Owner		Operator
City of Kewanee		City of Kewanee
Kip Spear		Kip Spear
401 E. Third St.		401 E. Third St.
		Kewanee, IL 61443
Kewanee, IL 61443 ☎ 309-852-2611		₹ 309-852-2611

	lunicipal Transfer Station	(Active)
	County	Warren
	Municipality	Monmouth
	Location	836 186th Ave.
	Location 🕿	309-734-2515
	Hours of operation	Mon Fri.: 8 a.m 4 p.m.; Sat.: 8 a.m noon
	Wastes accepted	Municipal
	Tipping fee	\$17.50/yd.(compacted), \$8.50/yd. (loose)
	Owner	City of Monmouth
	Operator	City of Monmouth
	Facil	ity Facts
	Identification number	1878080001
	Opened, year	1983
	Facility acreage	3.5
	Wester Deseiver	J. 2000 2001 2002
		d: 2000, 2001, 2002
	Tons per year	Tons per day (average)
2000	2,927	10
2001	0	0
2002	1,755	7
	Insr	pections
		ecoronic and a second a second and a second
	Facility inspected by	Illinois EPA, Peoria Regional Office
	Co	ontacts
Owner		Operator
		City of Monmouth
City of Monmouth		•
City of Monmouth Andrew Jackson		Andrew Jackson
Andrew Jackson		Andrew Jackson 100 E. Broadway
Andrew Jackson 100 E. Broadway	2	100 E. Broadway
Andrew Jackson	2	
Andrew Jackson 100 E. Broadway Monmouth, IL 6146	2	100 E. Broadway Monmouth, IL 61462
Andrew Jackson 100 E. Broadway Monmouth, IL 6146	2	100 E. Broadway Monmouth, IL 61462
Andrew Jackson 100 E. Broadway Monmouth, IL 6146	2	100 E. Broadway Monmouth, IL 61462
Andrew Jackson 100 E. Broadway Monmouth, IL 6146	2	100 E. Broadway Monmouth, IL 61462
Andrew Jackson 100 E. Broadway Monmouth, IL 6146	2	100 E. Broadway Monmouth, IL 61462
Andrew Jackson 100 E. Broadway Monmouth, IL 6146	2	100 E. Broadway Monmouth, IL 61462
Andrew Jackson 100 E. Broadway Monmouth, IL 6146	2	100 E. Broadway Monmouth, IL 61462
Andrew Jackson 100 E. Broadway Monmouth, IL 6146	2	100 E. Broadway Monmouth, IL 61462
Andrew Jackson 100 E. Broadway Monmouth, IL 6146	2	100 E. Broadway Monmouth, IL 61462

	County	Peoria
	Municipality	Brimfield
	Location	Peoria City/County Landfill #2
	Location 🕿	N/A
	Hours of operation	Mon Sat. 6 a.m 7 p.m.
	Wastes accepted	Landscape Waste Only
	Tipping fee	N/A
	Owner	Joint City and County of Peoria Solid Waste Disposal Board
	Operator	Waste Management of Illinois Inc.**
	Facili	ity Facts
	Identification number	1438165005
	Opened, year	2002
	Facility acreage	1.4
Opened 12-2-02.		
	Wastes Received	1: 2000, 2001, 2002
	Tons per year	Tons per day (average)
2000	0	0
2001	0	0
2002	0	0
	Insp	ections
	Facility inspected by	Illinois EPA, Peoria Regional Office
	Co.	ntacts
Owner		Operator
oint City and Coun	ty of Peoria Solid Waste Disposal Board	Waste Management of Illinois Inc.**
Steve Van Winkle	•	Steve Harenberg
119 Fulton		11501 W. Cottonwood
Peoria, IL 61602		Brimfield, IL 61517
≅ 309-494-8800		2 309-688-0760
	Vaste Management Inc. Midwest. 1001 Fam	nin, Suite 4000, Houston, TX 77002 * 713-512-6200. Regiona

Municipality Location Location Location Hours of operation Wastes accepted Tipping fee Owner Operator Maximum volume = 1,200 tons MW; 30 tons recyclables; two Facili	Peoria 4349 1/2 W. Southport Road B 309-676-4893 Mon Fri.: 5 a.m 9 p.m., Sat.: 5 a.m 2 p.m Municipal, recyclables, landscape waste* N/A Peoria Recycling and Transfer Facility Inc.** Peoria Recycling and Transfer Facility Inc.
Location Tax Hours of operation Wastes accepted Tipping fee Owner Operator Maximum volume = 1,200 tons MW; 30 tons recyclables; two	309-676-4893 Mon Fri.: 5 a.m 9 p.m., Sat.: 5 a.m 2 p.m Municipal, recyclables, landscape waste* N/A Peoria Recycling and Transfer Facility Inc.**
Hours of operation Wastes accepted Tipping fee Owner Operator aximum volume = 1,200 tons MW; 30 tons recyclables; two	Mon Fri.: 5 a.m 9 p.m., Sat.: 5 a.m 2 p.m Municipal, recyclables, landscape waste* N/A Peoria Recycling and Transfer Facility Inc.**
Wastes accepted Tipping fee Owner Operator Iaximum volume = 1,200 tons MW; 30 tons recyclables; two	Municipal, recyclables, landscape waste* N/A Peoria Recycling and Transfer Facility Inc.**
Tipping fee Owner Operator Maximum volume = 1,200 tons MW; 30 tons recyclables; two	N/A Peoria Recycling and Transfer Facility Inc.**
Owner Operator Maximum volume = 1,200 tons MW; 30 tons recyclables; two	Peoria Recycling and Transfer Facility Inc.**
Operator Maximum volume = 1,200 tons MW; 30 tons recyclables; two	
Maximum volume = 1,200 tons MW; 30 tons recyclables; two	Peoria Recycling and Transfer Facility Inc.
Facili	·
	ty Facts
Identification number	1438075007
Opened, year	UD*
Facility acreage	2.029
ev. Permit issued 7-26-00, Expected open late 2003.	
Wastes Received	: 2000, 2001, 2002
Tons per year	Tons per day (average)
0 0	0
0	0
0	0
Insp	ections
Facility inspected by	Illinois EPA, Peoria Regional Office
Con	ntacts
wner	Operator
eoria Recycling and Transfer Facility Inc.**	Peoria Recycling and Transfer Facility Inc.
on Edwards	Ron Edwards
O. Box 9071	P.O. Box 9071
oria, IL 61612-9071	Peoria, IL 61612-9071
309-676-4893	2 309-676-4893
A subsidiary of Coulter Companies, P.O. Box 9071, Peoria, Il	L 61612-9071 * 309-676-4893

	Municipality Location Location Hours of operation Wastes accepted Tipping fee Owner	Chillicothe 19908 N. Route 29 309-274-4589 Mon Fri.: 5:30 a.m 6 p.m.; Sat. 7a.m 2p.m. Municipal, recyclables, landscape waste N/A
	Location The Hours of operation Wastes accepted Tipping fee	309-274-4589 Mon Fri.: 5:30 a.m 6 p.m.; Sat. 7a.m 2p.m. Municipal, recyclables, landscape waste
	Hours of operation Wastes accepted Tipping fee	Mon Fri.: 5:30 a.m 6 p.m.; Sat. 7a.m 2p.m. Municipal, recyclables, landscape waste
	Wastes accepted Tipping fee	Municipal, recyclables, landscape waste
	Tipping fee	
		N/A
	Owner	
		Wigand Disposal Co.**
	Operator	Wigand Disposal Co.
	Facil	ity Facts
	Identification number	1430205031
	Opened, year	1998
	Facility acreage	2.1
	Wastes Received	d: 2000, 2001, 2002
<u>T</u>	ons per year	Tons per day (average)
2000	6,903	27
2001	0	0
2002	0	0
Active, but waste receipts	unknown.	
	Insp	pections
	Facility inspected by	Illinois EPA, Peoria Regional Office
	Co	ntacts
Owner		Operator
Wigand Disposal Co.**		Wigand Disposal Co.
Ron Edwards		Ron Edwards
P.O. Box 9071		P.O. Box 9071
Peoria, IL 61612-9071		Peoria, IL 61612-9071
3 309-676-4893 3 309-676-4893		3 309-676-4893
**A subsidiary of Coulter (Companies, P.O. Box 9071, Peoria, 1	IL 61612-9071 * 309-676-4893
2		

County	Knox	
Municipality	Wataga	
Location	one mile east of US 34 & IL 6	7
Location 2	309-375-6795	1
Hours of operation	Mon Sat. 5 a.m 6 p.m.	
Wastes Accepted	Landscape waste	
Owner	Knox County Landfill Dept.	
Operator	Knox County Landfill Dept.	
Facility Facts		
Identification number	0950600001	
Date/Year Open - Date/Year Closed	4-10-90 -	
Permit Expires	5-5-03	
Facility Inspected By	Illinois EPA, Peoria Regional	Office
Log #2003-046 received 5-6-03; permit renewal pending as of	9-25-03.	
Landscape Waste Received (cu. yds): 2000, 2001 & 2002		
Grass	Leaves	Brush
cu. yds.	cu. yds.	cu. yds.
0	0	0
2001 0 2002 0	0	0
Total Landscape Waste Received (tons): 2000, 2001 & 200 2000 tons per year 2001 tons per year 2002 tons per year	4,318 3,287 3,298	
2000 tons per year 2001 tons per year 2002 tons per year	4,318 3,287	
2000 tons per year 2001 tons per year	4,318 3,287	Chipped/Shredded
2000 tons per year 2001 tons per year 2002 tons per year	4,318 3,287 3,298	Chipped/Shredded
2000 tons per year 2001 tons per year 2002 tons per year 2002 Amounts Used/Sold (cubic yards) Land Reclamation	4,318 3,287 3,298 Composted	
2000 tons per year 2001 tons per year 2002 tons per year 2002 Amounts Used/Sold (cubic yards)	4,318 3,287 3,298 Composted 0	0
2000 tons per year 2001 tons per year 2002 tons per year 2002 Amounts Used/Sold (cubic yards) Land Reclamation Daily Landfill Cover	4,318 3,287 3,298 Composted 0 0	0
2000 tons per year 2001 tons per year 2002 tons per year 2002 Amounts Used/Sold (cubic yards) Land Reclamation Daily Landfill Cover Final Landfill Cover	4,318 3,287 3,298 Composted 0 0 810	0 0 0
2000 tons per year 2001 tons per year 2002 tons per year 2002 Amounts Used/Sold (cubic yards) Land Reclamation Daily Landfill Cover Final Landfill Cover Landscaping	4,318 3,287 3,298 Composted 0 0 810 0	0 0 0 0
2000 tons per year 2001 tons per year 2002 tons per year 2002 Amounts Used/Sold (cubic yards) Land Reclamation Daily Landfill Cover Final Landfill Cover Landscaping Land Application at Agronomic Rates	4,318 3,287 3,298 Composted 0 0 810 0 0	0 0 0 0
2000 tons per year 2001 tons per year 2002 tons per year 2002 Amounts Used/Sold (cubic yards) Land Reclamation Daily Landfill Cover Final Landfill Cover Landscaping Land Application at Agronomic Rates Other TOTAL	4,318 3,287 3,298 Composted 0 0 810 0 0 0 0	0 0 0 0 0
2000 tons per year 2001 tons per year 2002 tons per year 2002 Amounts Used/Sold (cubic yards) Land Reclamation Daily Landfill Cover Final Landfill Cover Landscaping Land Application at Agronomic Rates Other TOTAL	4,318 3,287 3,298 Composted 0 0 810 0 0 810 0 810	0 0 0 0 0
2000 tons per year 2001 tons per year 2002 tons per year 2002 Amounts Used/Sold (cubic yards) Land Reclamation Daily Landfill Cover Final Landfill Cover Landscaping Land Application at Agronomic Rates Other TOTAL Contacts Owner	4,318 3,287 3,298 Composted 0 0 810 0 0 810 0 O O O O O O O O O O O O O O O O O O	0 0 0 0 0
2000 tons per year 2001 tons per year 2002 tons per year 2002 Amounts Used/Sold (cubic yards) Land Reclamation Daily Landfill Cover Final Landfill Cover Landscaping Land Application at Agronomic Rates Other TOTAL Contacts Owner Knox County Landfill Dept.	4,318 3,287 3,298 Composted 0 0 810 0 810 0 810 O ORROW SHO ORROW	0 0 0 0 0
2000 tons per year 2001 tons per year 2002 tons per year 2002 Amounts Used/Sold (cubic yards) Land Reclamation Daily Landfill Cover Final Landfill Cover Landscaping Land Application at Agronomic Rates Other TOTAL Contacts Owner Knox County Landfill Dept. Larry Larson	4,318 3,287 3,298 Composted 0 0 810 0 810 0 810 O O Sample of the state of the sta	0 0 0 0 0
2000 tons per year 2001 tons per year 2002 tons per year 2002 Amounts Used/Sold (cubic yards) Land Reclamation Daily Landfill Cover Final Landfill Cover Landscaping Land Application at Agronomic Rates Other TOTAL Contacts Owner Knox County Landfill Dept.	4,318 3,287 3,298 Composted 0 0 810 0 810 0 810 O ORROW SHO ORROW	0 0 0 0 0

Coun	ty Peoria	
Municipali	V	
Locatio	•	f 4th P.M.
Location 7		
Hours of operation	on N/A	
Wastes Accept	ed Grass, Leaves, Brush*	
Own	er Anna L. Pille	
Operate	or LHF Compost Inc.	
*Maximum capacity equals 60,000 cu. yds. per year.		
Facility Facts		
Identification numb	er 1430655530	
Date/Year Open - Date/Year Close	ed 6-4-02 -	
Permit Expir		
-		-1 Off:
Facility Inspected Inspect	By Illinois EPA, Peoria Region	аі Опісе
*		
Landscape Waste Received (cu. yds): 2000, 2001 & 200		
Grass	Leaves	Brush
cu. yds. 2000 0	cu. yds. 0	cu. yds. 0
2001 0	0	0
2002 920	5,075	465
Estimated by operator based on 6,460 total cu. yds. receive		703
Total Landscape Waste Received (tons): 2000, 2001 &		
		0
2000 tons per ye		0
2001 tons per year 2002 tons per		-
2002 tons per yea	1,40	
2002 Amounts Used/Sold (cubic yards)		
2002 Amounts Used/Sold (cubic yards)		
	Composted	Chipped/Shredded
2002 Amounts Used/Sold (cubic yards) Land Reclamation	Composted 0	Chipped/Shredded
Land Reclamation	0	0
Land Reclamation Daily Landfill Cover Final Landfill Cover	0 0 0	0 0 0
Land Reclamation Daily Landfill Cover Final Landfill Cover Landscaping	0 0 0 0 145	0 0 0 0
Land Reclamation Daily Landfill Cover Final Landfill Cover Landscaping Land Application at Agronomic Rates	0 0 0 145 1,200	0 0 0 0
Land Reclamation Daily Landfill Cover Final Landfill Cover Landscaping Land Application at Agronomic Rates Other	0 0 0 145 1,200	0 0 0 0 0
Land Reclamation Daily Landfill Cover Final Landfill Cover Landscaping Land Application at Agronomic Rates	0 0 0 145 1,200	0 0 0 0
Land Reclamation Daily Landfill Cover Final Landfill Cover Landscaping Land Application at Agronomic Rates Other	0 0 0 145 1,200	0 0 0 0 0
Land Reclamation Daily Landfill Cover Final Landfill Cover Landscaping Land Application at Agronomic Rates Other	0 0 0 145 1,200	0 0 0 0 0
Land Reclamation Daily Landfill Cover Final Landfill Cover Landscaping Land Application at Agronomic Rates Other TOTAL	0 0 0 145 1,200	0 0 0 0 0
Land Reclamation Daily Landfill Cover Final Landfill Cover Landscaping Land Application at Agronomic Rates Other TOTAL Contacts Owner	0 0 0 145 1,200 0 1,345	0 0 0 0 0
Land Reclamation Daily Landfill Cover Final Landfill Cover Landscaping Land Application at Agronomic Rates Other TOTAL Contacts Owner Anna L. Pille	0 0 0 145 1,200 0 1,345 Operator LHF Compost Inc.	0 0 0 0 0
Land Reclamation Daily Landfill Cover Final Landfill Cover Landscaping Land Application at Agronomic Rates Other TOTAL Contacts Owner Anna L. Pille 11510 W. Grub Rd.	0 0 0 145 1,200 0 1,345 Operator LHF Compost Inc. Paul Rosenbohm	0 0 0 0 0
Land Reclamation Daily Landfill Cover Final Landfill Cover Landscaping Land Application at Agronomic Rates Other TOTAL Contacts Owner Anna L. Pille	0 0 0 145 1,200 0 1,345 Operator LHF Compost Inc.	0 0 0 0 0

Monmouth Municipal		
County	Warren	
Municipality	Monmouth	
Location	836 186th Ave.	
Location 2	309-734-2515	
Hours of operation	Mon Fri. 8 a.m 4 p.m.;	Sat.: 8 a.m noon
Wastes Accepted	Grass, Leaves, Brush	
Owner	City of Monmouth	
Operator	City of Monmouth	
Facility Facts		
Identification number	1878080001	
Date/Year Open - Date/Year Closed	6-15-90 -	
Permit Expires	6-20-03	
Facility Inspected By	Illinois EPA, Peoria Region	al Office
Log #2003-115 permit renewal pending.		
Landscape Waste Received (cu. yds): 2000, 2001 & 2002		
Grass	Leaves	Brush
cu. yds.	cu. yds.	cu. yds.
2000 4,161	3,551	0
2001 2,780 2002 3,238	2,998	4,073
Fotal Landscape Waste Received (tons): 2000, 2001 & 200 2000 tons per year	4,528 02 2,94	2,168
Fotal Landscape Waste Received (tons): 2000, 2001 & 200 2000 tons per year 2001 tons per year	02	11 23
Fotal Landscape Waste Received (tons): 2000, 2001 & 200 2000 tons per year 2001 tons per year 2002 tons per year	02 2,94 2,32	11 23
Fotal Landscape Waste Received (tons): 2000, 2001 & 200 2000 tons per year 2001 tons per year	2,94 2,32 2,52	11 23 26
Total Landscape Waste Received (tons): 2000, 2001 & 200 2000 tons per year 2001 tons per year 2002 tons per year 2002 Amounts Used/Sold (cubic yards)	02 2,94 2,32	11 23 26
Fotal Landscape Waste Received (tons): 2000, 2001 & 200 2000 tons per year 2001 tons per year 2002 tons per year	2,94 2,32 2,52	11 23 26
Total Landscape Waste Received (tons): 2000, 2001 & 200 2000 tons per year 2001 tons per year 2002 tons per year 2002 Amounts Used/Sold (cubic yards)	02 2,94 2,32 2,52 Composted	Chipped/Shredded
Total Landscape Waste Received (tons): 2000, 2001 & 200 2000 tons per year 2001 tons per year 2002 tons per year 2002 Amounts Used/Sold (cubic yards) Land Reclamation	2,94 2,32 2,52 Composted	Chipped/Shredded
Total Landscape Waste Received (tons): 2000, 2001 & 200 2000 tons per year 2001 tons per year 2002 tons per year 2002 Amounts Used/Sold (cubic yards) Land Reclamation Daily Landfill Cover	2,94 2,32 2,52 Composted 0	Chipped/Shredded
Total Landscape Waste Received (tons): 2000, 2001 & 200 2000 tons per year 2001 tons per year 2002 tons per year 2002 Amounts Used/Sold (cubic yards) Land Reclamation Daily Landfill Cover Final Landfill Cover	2,94 2,32 2,52 Composted 0 0	Chipped/Shredded 0 0 0
Total Landscape Waste Received (tons): 2000, 2001 & 200 2000 tons per year 2001 tons per year 2002 tons per year 2002 Amounts Used/Sold (cubic yards) Land Reclamation Daily Landfill Cover Final Landfill Cover Landscaping	2,94 2,32 2,52 Composted 0 0 0 391	Chipped/Shredded 0 0 0 133
Total Landscape Waste Received (tons): 2000, 2001 & 200 2000 tons per year 2001 tons per year 2002 tons per year 2002 Amounts Used/Sold (cubic yards) Land Reclamation Daily Landfill Cover Final Landfill Cover Landscaping Land Application at Agronomic Rates	2,94 2,32 2,52 Composted 0 0 0 391 0	Chipped/Shredded 0 0 0 133 0
Total Landscape Waste Received (tons): 2000, 2001 & 200 2000 tons per year 2001 tons per year 2002 tons per year 2002 Amounts Used/Sold (cubic yards) Land Reclamation Daily Landfill Cover Final Landfill Cover Landscaping Land Application at Agronomic Rates Other	02	Chipped/Shredded O O 133 O O
Total Landscape Waste Received (tons): 2000, 2001 & 200 2000 tons per year 2001 tons per year 2002 tons per year 2002 Amounts Used/Sold (cubic yards) Land Reclamation Daily Landfill Cover Final Landfill Cover Landscaping Land Application at Agronomic Rates Other	02	Chipped/Shredded 0 0 0 133 0 0
Total Landscape Waste Received (tons): 2000, 2001 & 200 2000 tons per year 2001 tons per year 2002 tons per year 2002 Amounts Used/Sold (cubic yards) Land Reclamation Daily Landfill Cover Final Landfill Cover Landscaping Land Application at Agronomic Rates Other TOTAL	02	Chipped/Shredded 0 0 0 133 0 0
Total Landscape Waste Received (tons): 2000, 2001 & 200 2000 tons per year 2001 tons per year 2002 tons per year 2002 Amounts Used/Sold (cubic yards) Land Reclamation Daily Landfill Cover Final Landfill Cover Landscaping Land Application at Agronomic Rates Other TOTAL	2,94 2,32 2,52 Composted 0 0 0 391 0 391	Chipped/Shredded 0 0 0 133 0 0
Total Landscape Waste Received (tons): 2000, 2001 & 200 2000 tons per year 2001 tons per year 2002 tons per year 2002 Amounts Used/Sold (cubic yards) Land Reclamation Daily Landfill Cover Final Landfill Cover Landscaping Land Application at Agronomic Rates Other TOTAL Contacts	02	Chipped/Shredded O O 133 O O
Total Landscape Waste Received (tons): 2000, 2001 & 200 2000 tons per year 2001 tons per year 2002 tons per year 2002 Amounts Used/Sold (cubic yards) Land Reclamation Daily Landfill Cover Final Landfill Cover Landscaping Land Application at Agronomic Rates Other TOTAL Contacts Owner City of Monmouth	2,94 2,32 2,52 Composted 0 0 0 391 0 391 Operator City of Monmouth	Chipped/Shredded O O 133 O O
Total Landscape Waste Received (tons): 2000, 2001 & 200 2000 tons per year 2001 tons per year 2002 tons per year 2002 Amounts Used/Sold (cubic yards) Land Reclamation Daily Landfill Cover Final Landfill Cover Landscaping Land Application at Agronomic Rates Other TOTAL Contacts Owner City of Monmouth Andrew Jackson	2,94 2,32 2,52 Composted 0 0 0 391 0 391 Operator City of Monmouth Andrew Jackson	Chipped/Shredded O O 133 O O

Count	v Tazewell	
Municipalit Municipalit	•	
Locatio		
Location 2		
Hours of operatio		p.m.
Wastes Accepte		
Owne	er Jerry Mahoney	
Operato	c City of Pekin	
Facility Facts		
Identification number	er 1790600019	
Date/Year Open - Date/Year Close	ed 4-13-94 -	
Permit Expire	es 4-12-04	
Facility Inspected B		Dept. & Illinois EPA, Peoria Regiona
Facility Inspected B	Office	Dept. & Illinois El A, l'eoria Regiona
Landscape Waste Received (cu. yds): 2000, 2001 & 2002 Grass	Leaves	Brush
cu. yds.	cu. yds.	cu. yds.
2,753	2,753	2,753
2,733	2,133	
2001 3.181	2.753	
2,351 Total Landscape Waste Received (tons): 2000, 2001 & 2		2,753 2,830
2002 2,351 Total Landscape Waste Received (tons): 2000, 2001 & 2 2000 tons per yea 2001 tons per yea	3,200 2002 ar 2,0 ar 2,0	2,753
2002 2,351 Fotal Landscape Waste Received (tons): 2000, 2001 & 2 2000 tons per yea 2001 tons per yea 2002 tons per yea	3,200 2002 ar 2,0 ar 2,0	2,753 2,830 013 246
2002 2,351 Total Landscape Waste Received (tons): 2000, 2001 & 2 2000 tons per yea 2001 tons per yea 2002 tons per yea	3,200 2002 ur 2,0 ur 2,0 ur 1,0	2,753 2,830 013 246 960
2002 2,351 Total Landscape Waste Received (tons): 2000, 2001 & 2 2000 tons per yea 2001 tons per yea 2002 tons per yea 2002 Amounts Used/Sold (cubic yards)	3,200 2002 ar 2,0 ar 2,0	2,753 2,830 013 246
2002 2,351 Total Landscape Waste Received (tons): 2000, 2001 & 2 2000 tons per yea 2001 tons per yea 2002 tons per yea 2002 Amounts Used/Sold (cubic yards) Land Reclamation	3,200 2002 ar 2,6 ar 1,5 Composted 0	2,753 2,830 013 246 960 Chipped/Shredded 0
2002 2,351 Total Landscape Waste Received (tons): 2000, 2001 & 2 2000 tons per yea 2001 tons per yea 2002 tons per yea 2002 Amounts Used/Sold (cubic yards) Land Reclamation Daily Landfill Cover	3,200 2002 ar 2,0 ar 2,0 ar 1,0 Composted 0 0	2,753 2,830 013 246 960 Chipped/Shredded 0 0
2002 2,351 Total Landscape Waste Received (tons): 2000, 2001 & 2 2000 tons per yea 2001 tons per yea 2002 tons per yea 2002 Amounts Used/Sold (cubic yards) Land Reclamation Daily Landfill Cover Final Landfill Cover	3,200 2002 Dr 2,0 Dr 2,0 Tr 1,5 Composted 0 0 0	2,753 2,830 013 246 960 Chipped/Shredded 0 0
2002 2,351 Total Landscape Waste Received (tons): 2000, 2001 & 2 2000 tons per yea 2001 tons per yea 2002 tons per yea 2002 Amounts Used/Sold (cubic yards) Land Reclamation Daily Landfill Cover Final Landfill Cover Landscaping	3,200 2002 ar 2,0 ar 2,0 ar 1,0 Composted 0 0 0 0	2,753 2,830 013 246 960 Chipped/Shredded 0 0 0
2002 2,351 Fotal Landscape Waste Received (tons): 2000, 2001 & 2 2000 tons per yea 2001 tons per yea 2002 tons per yea 2002 Amounts Used/Sold (cubic yards) Land Reclamation Daily Landfill Cover Final Landfill Cover Landscaping Land Application at Agronomic Rates	3,200 2002 or 2,0 or 2,7 or 1,5 Composted 0 0 0 0 8,381	2,753 2,830 013 246 960 Chipped/Shredded 0 0
2002 2,351 Total Landscape Waste Received (tons): 2000, 2001 & 2 2000 tons per yea 2001 tons per yea 2002 tons per yea 2002 Amounts Used/Sold (cubic yards) Land Reclamation Daily Landfill Cover Final Landfill Cover Landscaping	3,200 2002 ar 2,0 ar 2,0 ar 1,0 Composted 0 0 0 0	2,753 2,830 013 246 960 Chipped/Shredded 0 0 0
2002 2,351 Fotal Landscape Waste Received (tons): 2000, 2001 & 2 2000 tons per yea 2001 tons per yea 2002 tons per yea 2002 Amounts Used/Sold (cubic yards) Land Reclamation Daily Landfill Cover Final Landfill Cover Landscaping Land Application at Agronomic Rates	3,200 2002 or 2,0 or 2,7 or 1,5 Composted 0 0 0 0 8,381	2,753 2,830 013 246 960 Chipped/Shredded 0 0 0
2002 2,351 Total Landscape Waste Received (tons): 2000, 2001 & 2 2000 tons per yea 2001 tons per yea 2002 tons per yea 2002 Amounts Used/Sold (cubic yards) Land Reclamation Daily Landfill Cover Final Landfill Cover Landscaping Land Application at Agronomic Rates Other TOTAL	3,200 2002 ar 2,0 ar 2,0 ar 1,0 Composted 0 0 0 0 8,381 0	2,753 2,830 013 246 960 Chipped/Shredded 0 0 0 0
2002 2,351 Total Landscape Waste Received (tons): 2000, 2001 & 2 2000 tons per yea 2001 tons per yea 2002 tons per yea 2002 Amounts Used/Sold (cubic yards) Land Reclamation Daily Landfill Cover Final Landfill Cover Landscaping Land Application at Agronomic Rates Other TOTAL	3,200 2002 ar 2,0 ar 2,0 ar 1,0 Composted 0 0 0 0 8,381 0	2,753 2,830 013 246 960 Chipped/Shredded 0 0 0 0
2002 2,351 Total Landscape Waste Received (tons): 2000, 2001 & 2 2000 tons per yea 2001 tons per yea 2002 tons per yea 2002 Amounts Used/Sold (cubic yards) Land Reclamation Daily Landfill Cover Final Landfill Cover Landscaping Land Application at Agronomic Rates Other TOTAL Contacts Owner	3,200 2002 ar 2,0 ar 2,7 ar 1,9 Composted 0 0 0 8,381 0 8,381 Operator	2,753 2,830 013 246 960 Chipped/Shredded 0 0 0 0
2002 2,351 Total Landscape Waste Received (tons): 2000, 2001 & 2 2000 tons per yea 2001 tons per yea 2002 tons per yea 2002 Amounts Used/Sold (cubic yards) Land Reclamation Daily Landfill Cover Final Landfill Cover Landscaping Land Application at Agronomic Rates Other TOTAL Contacts Owner Jerry Mahoney	3,200 2002 ar 2,4 ar 2,5 ar 1,5 Composted 0 0 0 0 8,381 0 8,381 Operator City of Pekin	2,753 2,830 013 246 960 Chipped/Shredded 0 0 0 0
2002 2,351 Total Landscape Waste Received (tons): 2000, 2001 & 2 2000 tons per yea 2001 tons per yea 2002 tons per yea 2002 Amounts Used/Sold (cubic yards) Land Reclamation Daily Landfill Cover Final Landfill Cover Landscaping Land Application at Agronomic Rates Other TOTAL Contacts Owner Jerry Mahoney 14379 Illinois Route 29	3,200 2002 ar 2,0 ar 2,0 ar 2,7 ar 1,5 Composted 0 0 0 8,381 0 8,381 Operator City of Pekin Jerry Mahoney	2,753 2,830 013 246 960 Chipped/Shredded 0 0 0 0
2002 2,351 Total Landscape Waste Received (tons): 2000, 2001 & 2 2000 tons per yea 2001 tons per yea 2002 tons per yea 2002 Amounts Used/Sold (cubic yards) Land Reclamation Daily Landfill Cover Final Landfill Cover Landscaping Land Application at Agronomic Rates Other	3,200 2002 ar 2,4 ar 2,5 ar 1,5 Composted 0 0 0 0 8,381 0 8,381 Operator City of Pekin	2,753 2,830 013 246 960 Chipped/Shredded 0 0 0 0

Peoria City/County Landfill #1 Compost Site County Peoria Municipality Brimfield 11501 W. Cottonwood Road Location **Location** 309-688-0760 Hours of operation Mon. - Sat. 6 a.m. - 7 p.m. Wastes Accepted Grass, Leaves, Brush Owner City of Peoria/County of Peoria Joint Solid Waste Disposal Facility Board **Operator** Waste Management of Illinois Inc. ** New operator in 2001. **Facility Facts Identification number** 1438165005 Date/Year Open - Date/Year Closed 6-1-90 -**Permit Expires** 6-1-03 **Facility Inspected By** Illinois EPA, Peoria Regional Office Log #2003-074 to renew permit for five more years pending as of 9-25-03. Landscape Waste Received (cu. yds): 2000, 2001 & 2002 Grass Leaves Brush cu. yds. cu. yds. cu. yds. 2000 518 1,037 3,629 2001 1,933 7,732 36,083 2002 2,827 11,308 52,769 Total Landscape Waste Received (tons): 2000, 2001 & 2002 2000 tons per year 959 7,732 2001 tons per year 11,308 2002 tons per year 2002 Amounts Used/Sold (cubic yards) Composted Chipped/Shredded **Land Reclamation** 0 0 **Daily Landfill Cover** 0 150 **Final Landfill Cover** 0 0 0 0 Landscaping **Land Application at Agronomic Rates** 595 0 Other 0 0 **TOTAL** 595 150

Contacts

City of Peoria/County of Peoria Joint Solid Waste Disposal

Facility Board
Stephen VanWinkle
419 Fulton St., Room 307

Peoria, IL 61602 **2** 309-494-8800

Operator

Waste Management of Illinois Inc. **

Steven R. Harenberg 3550 E. Washington St. East Peoria, IL 61611 309-694-0295

**A subsidiary of Waste Management Inc. Midwest, 1001 Fannin, Suite 4000, Houston, TX 77002 * 713-512-6200. Regional Office: Waste Management of Illinois Inc., 720 Butterfield Road, Lombard, IL 60148 * 630-572-8800

County		
M: -i 1:4	Rock Island	
Municipality	East Moline	
Location	17201 20th Ave. North	
Location 2	309-496-2396	
Hours of operation	Mon Fri. 7 a.m 4 p.	m.; Sat.: 7 a.m noon
Wastes Accepted	Grass, Leaves, Brush	
Owner	Upper Rock Island Cou	•
Operator	Upper Rock Island Cou	inty Landfill**
acility Facts		
Identification number	1618100014	
Date/Year Open - Date/Year Closed	8-16-93 -	
Permit Expires	9-1-06*	
Facility Inspected By	Illinois EPA, Peoria Reg	gional Office
Permit renewal approved on 11-19-01. New permit #2001-3	54-DE/OP issued 12-13-01.	
Landscape Waste Received (cu. yds): 2000, 2001 & 2002		
Grass	Leaves	Brush
cu. yds.	cu. yds.	cu. yds.
000 6,408	1,131	1,258
001 4,395	0	605
2,718	2,718	1,629
otal Landscape Waste Received (tons): 2000, 2001 & 200)2	
2000 tons per year		2,098
2001 tons per year		1,923
2002 tons per year		1,876
		,,,,,,
002 Amounts Used/Sold (cubic yards)		
	Composted	Chipped/Shredded
Land Reclamation	0	0
Daily Landfill Cover	5,437	1,876
Final Landfill Cover	0	0
Landscaping	0	0
Land Application at Agronomic Rates	0	0
Other	0	0
TOTAL	5,437	1,876
~		
Contacts	Operator	
Owner Land Control of Control	Operator	. T 1011000
Jpper Rock Island County Landfill**	Upper Rock Island Cour	nty Landfill**
David Geier	David Geier	

**A subsidiary of Allied Waste Industries Inc., 15880 N. Greenway-Hayden Loop, Suite 100, Scottsdale, AZ 85260 * 480-627-2700. Regional Office: 13832 S. Kostner, Crestwood, IL 60445 * 708-824-3060

East Moline, IL 61244

2 309-496-2396

East Moline, IL 61244

2 309-496-2396

Region Four: East Central Illinois

Landfills Transfer Stations Compost Facilities



Groundwater monitoring wells, like these, are constructed around the site prior to it receiving waste. These wells are then sampled periodically during operation and post closure to ensure that groundwater is not being adversely impacted.

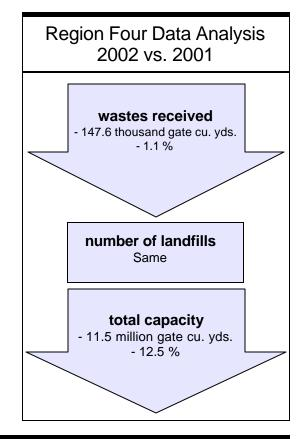
IVINGSTON LANDFILL HELPED ITS REGION REPORT THE SECOND highest waste share behind Chicago Metropolitan (Region Two) with more than 13.8 million gate cubic yards of wastes accepted during 2002.

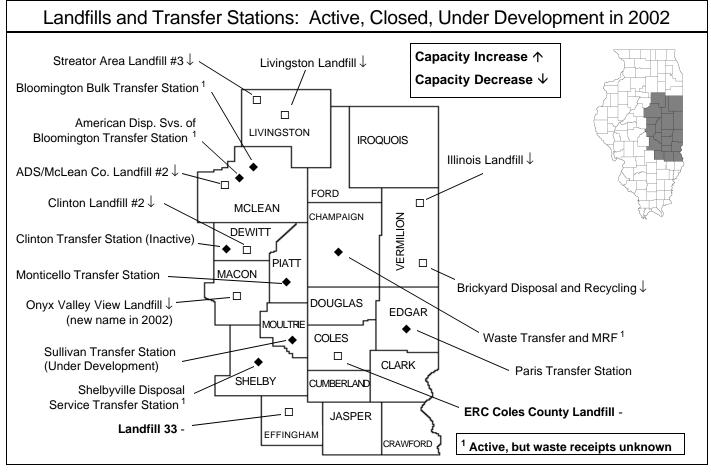
Livingston Landfill, Pontiac, accepted more waste than any other landfill in the State, a total of more than 9.6 million gate cubic yards, which is more than double that of the next largest recipient. Onyx/Orchard Hills Landfill, Davis Junction, took the number two slot, having accepted 4.4 million gate cubic yards of waste in 2002.

Illinois EPA approves landfill expansions at two landfills

As of Jan. 1, 2003, 80.7 million gate cubic yards of landfill capacity was available in Region Three. An expansion of almost 1.2 million in-place cubic yards was approved for Landfill 33, Effingham on June 28, 2002. Two lateral expansions totaling 1.6 million in-place cubic yards at ERC Coles County Landfill, Charleston, were approved on May 13th and September 10th in 2002.

Not included in the Jan. 1, 2003 capacity figure: Streator Area Landfill's expansion approved June 4, 2003, and a new cell which opened at Brickyard Disposal and Recycling, Danville, on Feb. 7, 2003. This means that Streator Area Landfill will not close in 2003.





Region Four Solid Waste Statistics

Counties 19
Area (square miles) 12,096
Population (est.) 857,253

Landfill life expectancy
Years remaining 6 ◆

Landfills

Active in 2002 9

Open past 2003 8

Transfer Stations
Active in 2002 6
Under development
in 2002 1

Compost facilities
Active in 2002 4
Became inactive in 2002 2

◆ Total remaining capacity (from table below) divided by total wastes accepted. Tells how long the region may be served by local landfills at current disposal rates, barring capacity adjustments, until capacity is depleted.

Three landfills rank in top 15 for capacity remaining

Three landfills in Region Four made the top 15 list for capacity remaining. Illinois Landfill, Hoopeston, ranked 9th in capacity as of Jan. 1, 2003; Brickyard Disposal and Recycling ranked 11th; and Livingston Landfill comes in at number 13.

Livingston Landfill dominated waste receipts in the region and in Illinois

During 2002, Region Four's nine active landfills accepted more than 13.8 million gate cubic yards of wastes, a reduction of some 147.6 thousand gate cubic yards under 2001's total, although only a 1.1 percent decline.

Livingston Landfill accepted 9.6 million gate cubic yards of wastes, or about 70 percent of wastes landfilled in the region. Livingston led the region and ranked first in the state for wastes received during the year.

Ambraw Valley, Macon and Vermilion counties have delegated duties

The Illinois EPA has delegated inspection authority to Ambraw Valley Solid Waste Agency, the Macon County Solid Waste Management Department and the Vermilion County Health Department.

Landfills: Wastes Accepted 2002; Remaining Capacities Jan. 1, 2003

			Was	tes	Capac		Disp. Area	Close
	Municipality	County	Cu. Yds.	Rank ¹	Cu. Yds.	Rank 2	Acres	Year
ADS/McLean County Landfill #23	Bloomington	McLean	517,121	26	836,000	40	31	2005
Brickyard Disp. and Recyc. ◆ 4	Danville	Vermilion	995,895	14	20,524,000	11	152	2023
Clinton Landfill #2 ◆	Clinton	DeWitt	881,215	17	5,270,000	29	63.9	2009
ERC Coles County Landfill 5	Charleston	Coles	298,080	34	1,814,000	36	43	2009
Illinois Landfill ◆	Hoopeston	Vermilion	281,469	36	22,154,000	9	120.5	2082
Landfill 33 ⁶	Effingham	Effingham	174,887	41	3,607,000	34	40.6	2024
Livingston Landfill	Pontiac	Livingston	9,630,512	1	19,351,000	13	254	2004
Onyx Valley View Landfill ◆ 7	Decatur	Macon	859,173	19	7,070,000	25	64.1	2011
Streator Area Landfill #3 ◆ 8	Streator	Livingston	173,077	42	86,000	47	20.4	2003
Totals			13,811,429		80,712,000			

- Five landfills accepted out-of-state wastes during 2002 totaling 46,621 gate cubic yards, or < 1% of the region's total.
- ¹ Standing among 51 landfills that accepted wastes during 2002.
- ² Standing among 51 landfills that reported capacity as of Jan. 1, 2003.
- ³ Site re-activated in June 2000 on a full-scale basis, estimated site average is 500 tons/day.
- ⁴ Operation of Cell 4C approved 2-7-03.
- ⁵ Permit for vertical expansion approved on 6-14-01; permits for lateral expansion of one million and 600,000 in-place cubic yards approved on 5-13-02 and 9-10-02.
- ⁶ Permit for a vertical expansion of 1.2 million in-place cubic yards approved on 6-28-02.
- ⁷ New name, new owners and new operators in 2002.
- ⁸ Expansion permit approved by Illinois EPA on 6-4-03, will not close in 2003.

Delegation agreements authorize these agencies to conduct many of the duties that would otherwise have to be performed by the Illinois EPA field office and reports of open dumping, and inspecting landfills, transfer: investigating and enforcing suspected violations of land pollution laws, landfills, transfer stations and compost facilities permitted through the Agency's Bureau of Land.

Ambraw Valley inspects one active landfill and several closed sites. Macon County has one active landfill, which changed owners, operators and its name in 2002. Macon County also inspects two compost facilities. Vermilion County has two active landfills and one compost facility within its borders. Neither county contains transfer stations.

Transfer Station reporting is voluntary

Only one of the Region's transfer stations voluntarily reported solid wastes accepted in 2002. A new transfer station in Sullivan has not received its operating permit. Clinton Transfer Station was inactive during 2001 and 2002, but was not certified closed. The 1,400 ton figure of waste receipts voluntarily reported underrepresents what is happening in the region.

Transfer Stations: Wastes Handled 2002						
	Municipality	County	Tons			
American Disp. Serv. TS ¹	Bloomington	McLean	0			
Bloomington Bulk Transfer ¹	Bloomington	McLean	0			
Monticello Transfer Station	Monticello	Piatt	1,400			
Paris Transfer Station ¹	Paris	Edgar	0			
Shelbyville Disposal Service ¹	Shelbyville	Shelby	0			
Waste Transfer & MRF 1	Champaign	Champaign	0			
Total						
¹ Active, but waste receipts unknown.						

Composting activity reported to Illinois EPA

Almost 18,000 gate tons of landscape wastes were processed at three compost facilities in Region Four. One site did not report in 2002, because it went out of business.

Compost Facilities: Wastes Accepted 2002					
	Municipality	County	Tons		
Brickyard Disposal & Recycling	Danville	Vermilion	6,008		
Coles County Landfill 1	Charleston	Coles	4		
Landscape Recycling Center	Urbana	Champaign	11,754		
Macon County Composting 1	Decatur	Macon	0		
Total			17,766		
¹ Did not report in 2002, out of bus	siness.				

Questions and Complaints

Illinois EPA Region Four personnel investigate reports of suspected illegal waste disposal, and inspect the region's landfills, transfer stations and compost facilities, except in **Crawford, Macon and Vermilion counties**, where joint responsibility has been delegated to local authorities.

Questions or complaints concerning pollution control facilities, open dumping or other incidents should be directed to the office having jurisdiction over the site:

Illinois EPA 2125 S. 1st St. Champaign, IL 61820 Phone: 217-278-5800 Fax: 217-278-5808

Ambraw Valley Solid Waste Agency (Crawford County)

P.O. Box 83, 1630-1700 S. Eaton St.

Robinson, IL 62454 Phone: 217-544-7045 Fax: 618-544-5027

Macon County Solid Waste Management Department Room 501 141 S. Main

Decatur, IL 62523 Phone: 217-425-1393 Fax: 217-424-1459

Vermilion County Health Department 200 S. College St., Suite A

Danville, IL 61832 Phone: 217-431-2662 Fax: 217-431-7483

Region Four's Inactive Compost Sites

Coles County Landfill Charleston

Macon County Landfill Decatur

¹ No longer operating after spring 2002

No longer operating as of June 2001, Certificate of Closure pending

Municipal Waste Management Plans

The Solid Waste Planning and Recycling Act requires all Illinois counties and the city of Chicago to develop, adopt and implement 20-year municipal waste management plans.

Plans include programs and recommendations to achieve solid waste management goals, which typically include waste reduction, recycling, incineration and landfilling as program options.

The law requires each plan to include a program designed to recycle 15 percent of municipal wastes by the end of the third year of the program and 25 percent of municipal wastes by the end of the fifth year, depending upon the availability of markets.

Every five years each plan must identify changes in planning areas, evaluate progress in plan implementation and, if necessary, revise plan recommendations and goals. The county also has the option of updating its solid waste generation rate. The plan is then submitted to the Illinois EPA for review and comment.

Five year plan updates were submitted by Champaign, Clark, Crawford, DeWitt, Douglas, Effingham, Fayette, Iroquois, Jasper, Livingston, Macon, McLean and Vermilion Counties. Champaign, Iroquois and McLean Counties completed ten year plan updates.

Questions concerning these plans and their availability should be directed to the appropriate local administrators listed in Appendix K in this report.

Details concerning Region Four landfills, transfer stations, and compost facilities follow on pages R4.5 through R4.26.

Old data affects region's recycling rate

The Agency does not regulate recycling nor does it possess any mechanism to compel county recycling coordinators to respond to Agency surveys seeking current waste generation and recycling information. Recycling rates in this region range from 4.1 percent to 30.9 percent.

In Region Four, only three of 19 county recycling coordinators offered data for 2002, a 16 percent response rate. Therefore, nearly 84 percent of the data date from before 2002.

The Region's multi-year average recycling rate is 20.4 percent. ◆

Municipal Wastes Recycled						
County	Estimated Population	Waste Ge Tons	nerated PCD	Waste F	Recycled Percent	
Champaign	168,473	194,569	6.3	43,948	22.6	
Clark	17,572	19,121	6.0	1,544	8.1	
Coles	51,312	68,300	7.3	5,010	7.3	
Crawford	20,452	17,169	4.6	2,900	16.9	
Cumberland	11,172	12,860	6.3	1,035	8.0	
DeWitt	16,516	11,303	3.7	999	8.8	
Douglas	19,922	13,082	3.6	538	4.1	
Edgar	19,905	22,339	6.1	1,091	4.9	
Effingham	33,700	18,451	3.0	4,925	26.7	
Ford	14,049	7,948	3.1	468	5.9	
Iroquois	30,787	28,093	5.0	3,669	13.1	
Jasper	10,117	3,323	1.8	245	7.4	
Livingston	39,678	46,344	6.4	8,800	19.0	
Macon	114,706	119,323	5.7	36,869	30.9	
McLean	151,878	231,474	8.4	67,796	29.3	
Moultrie	14,433	16,526	6.3	1,351	8.2	
Piatt	16,369	8,595	2.9	397	4.6	
Shelby	22,893	25,903	6.2	2,159	8.3	
Vermilion	83,319	98,837	6.5	13,044	13.2	
Totals	857,253	963,560	6.2	196,788	20.4% ¹	
¹ Regional average	:					

ADS/McLean County Landfill #2 County McLean Municipality Bloomington Location Interstate Route 55 at Oakland Avenue Location 2 309-828-3913 Hours of operation Mon.-Fri.: 7:30 a.m. - 3 p.m.; Sat.: 7:30 a.m. - 11 a.m. Municipal, nonhazardous special* Wastes accepted Tipping fee \$8.35 per cubic yard American Disposal Services of Illinois Inc.** Owner Operator American Disposal Services of Illinois Inc. *Site re-activated June 2000. Also known as American Disposal Services of Bloomington Landfill. **Facility Facts Identification number** 1130200042 Design capacity, airspace cu.yds. 1,900,000 Total permitted landfill area, acres 55 Permitted disposal area, acres 31 Highest permitted elevation, feet (msl) 790 4 Leachate monitoring stations **Groundwater monitoring wells** 19 Methane collection system None Years remaining, estimated by landfill Date/year to open -- Date/year to close 4-30-90 - 2005 Wastes Received: 2000, 2001, 2002 TOTAL WASTES ACCEPTED OUT-OF-STATE WASTES ACCEPTED gate cu. yds tons tons/day gate cu/yds. tons % of total 2000 189,942 57,558 221 0 0 0 2001 492,500 149,242 574 0 0 0 2002 517,121 156,703 603 0 2000 State of Origin: Illinois only 2001 State of Origin: Illinois only 2002 State of Origin: Illinois only Remaining Capacities: Jan. 1, 2002 and Jan. 1, 2003 2002 certified gate cu. yds. (tons) 1,325,000 (402,000)2003 certified gate cu. yds. (tons) 836,000 (253,000) **Audits and Inspections** Solid Waste Mgt. Fees paid in 2002 \$141,155 Last audited by Illinois EPA 8-8-00, 8-14-01 & 8-6-02 Facility inspected by Illinois EPA, Champaign Regional Office **Contacts** Owner

American Disposal Services of Illinois Inc.**

4340 Acre Grove Dr., Suite B Springfield, IL 62707

Contact: Paul Howe **2**17-787-6079

Operator

American Disposal Services of Illinois Inc.

Rural Route 3, P.O. Box 145 Bloomington, IL 61704 Contact: Dan Winters **2** 309-827-8631

**A subsidiary of Allied Waste Industries Inc., 15880 N. Greenway-Hayden Loop, Suite 100, Scottsdale, AZ 85260 * 480-627-

Brickyard Disposal and Recycling County Municipality

lunicipanty	Danville
Location	601 E. Brickyard Road

Vermilion

Location 2 217-443-3128

Hours of operationMon.-Fri.: 7 a.m. - 3:45 p.m.; Sat.: 7 a.m. - 11:45 a.m.Wastes acceptedMunicipal, nonhazardous special

Tipping fee \$25 per ton

Owner Brickyard Disposal and Recycling Inc.**

Operator Brickyard Disposal and Recycling Inc.

Facility Facts

racincy racis				
Identification number	1838040029			
Design capacity, airspace cu.yds.	14,200,000			
Total permitted landfill area, acres	293			
Permitted disposal area, acres	152*			
Highest permitted elevation, feet (msl)	716			
Leachate monitoring stations	6			
Groundwater monitoring wells	31			
Methane collection system	None			
Years remaining, estimated by landfill	21			
Date/year to open Date/year to close	12-31-72 - 2023			
D ' 1'C' ' 120 ' ' ' 1 ' ' ' 2.5	CILLA II CILLAD DOCOL LA LA LA			

^{*}Permit modification #32 grants operation authorization in 3.5 acres of Unit II, Cell 4B on 9-6-01; permit renewed to continue operating 7-13-00. Permit Mod. #37 granted on 2-7-03 the operation of Cell 4C.

Wastes Received: 2000, 2001, 2002

	TOTAL WASTES ACCEPTED			OUT-OF-STATE WASTES ACCEPTED		
	gate cu. yds	tons	tons/day	gate cu/yds.	tons	% of total
2000	953,620	288,976	1,111	70,689	21,421	7
2001	1,010,950	306,348	1,178	77,842	23,588	8
2002	995,895	301,786	1,161	40,202	12,182	4
2000 State	e of Origin: Illinois, Inc	diana 2001 State	of Origin: Illinois	, Indiana 2002 Stat	e of Origin: Illino	is, Indiana

Remaining Capacities: Jan. 1, 2002 and Jan. 1, 2003

2002 certified gate cu. yds. (tons)	21,506,000	(6,517,000)
2003 certified gate cu. yds. (tons)	20,524,000	(6,219,000)

Audits and Inspections

Solid Waste Mgt. Fees paid in 2002	\$221,927
Last audited by Illinois EPA	10-16-00, 7-23-01 & 5-16-02

Facility inspected by Vermilion County Health Department & Illinois EPA,

Champaign Regional Office

Contacts

Owner Operator

Brickyard Disposal and Recycling Inc.**

P.O. Box 985

Danville, IL 61834-0985 Contact: Paul Howe

Contact: Paul Howe **☎** 217-443-3128

Brickyard Disposal and Recycling Inc.

P.O. Box 985

Danville, IL 61834-0985 Contact: Paul Howe

217-443-3128 or 217-431-3272

**A subsidiary of Allied Waste Industries Inc., 15880 N. Greenway-Hayden Loop, Suite 100, Scottsdale, AZ 85260 * 480-627-2700. Regional Office: 4340 Acer Grove Dr., Suite B, Springfield, IL 62707 * 217-787-6079

Clintor	n Landfill #2					
			County	DeWitt		
			cipality	Clinton		
			ocation	Route 51 South		
		Loca	tion 🕿	217-935-8028		
		Hours of op	eration	MonFri.: 7 a.m 4	p.m.; Sat.: 7 a.m 11	a.m.
		Wastes ac		Municipal, nonhazard	ous special	
			ing fee	\$33 per ton		
			Owner	Clinton Landfill Inc.*		
		O _l	perator	Clinton Landfill Inc.*	*	
			Facilit	y Facts		
		Identification r	number	0398080007		
	Design	n capacity, airspace	cu.yds.	4,700,000		
	Total per	rmitted landfill area	a, acres	153		
	Per	mitted disposal area	a, acres	63.9		
		mitted elevation, fee		758		
		achate monitoring s		7		
	Gro	ındwater monitorin	g wells	16		
]	Methane collection	system	Yes		
	Years remai	ning, estimated by l	landfill	6		
	Date/year to	open Date/year t	to close	1990 - 2009		
		Wastes	Received:	2000, 2001, 2002		
		WASTES ACCEPT			STATE WASTES A	
	gate cu. yds	tons	tons/da	y gate cu/yds.	tons	% of total
2000	908,568	275,324	1,059	5,495	1,665	1
2001	882,859	267,533	1,029	2,311	700	0
2002	881,215	267,035	1,027	1,839	557	0
2000 State	of Origin: Arkansas,	Illinois, Indiana, Iow	a, Michigar	n, Missouri, Wisconsin	2001 State of Origin	n: Arkansas,
llinois, Ind	liana, Iowa, Missouri	2002 State of Ori	gin: Illinois	, Indiana, Iowa, Michig	an, Missouri	
		Remaining Capa	cities: Ja	n. 1, 2002 and Jan	1. 1, 2003	
	2002 c	ertified gate cu. yds	. (tons)	5,513,000	(1,6	571,000)
	2003 c	ertified gate cu. yds	. (tons)	5,270,000	(1,5	597,000)
		A	udits and	Inspections		
	Solid W	aste Mgt. Fees paid		\$241,714		
		ast audited by Illin		9-19-00, 7-31-01 & 7	-9-02	
		Facility inspe		Illinois EPA, Champa		
			~			
Overno :				Operator		
Owner				Operator		

Owner Clinton Landfill Inc.** Clinton Landfill Inc.** P.O. Box 9071 Peoria, IL 61612-9071 Contact: Ron L. Edwards

2 309-676-4893

P.O. Box 9071 Peoria, IL 61612-9071 Contact: Ron L. Edwards **2** 309-676-4893

**A separately incorporated affiliate of Peoria Disposal Co.

ERC Coles County Landfill County Coles Municipality Charleston Location 6351 W. State St. Location 2 217-345-7414 Hours of operation Mon.-Fri.: 6 a.m. - 3:30 p.m.; Sat.: 6 a.m. - 11 a.m. Wastes accepted Municipal, nonhazardous special Tipping fee \$10.05 per cubic yard Owner Environmental Reclamation Co. (ERC) Coles Co. LF** Environmental Reclamation Co. (ERC) Coles Co. LF** Operator New name in 2002. **Facility Facts Identification number** 0298050007 2,291,000 Design capacity, airspace cu.yds. Total permitted landfill area, acres 80 Permitted disposal area, acres 43 Highest permitted elevation, feet (msl) 735 **Leachate monitoring stations** Groundwater monitoring wells 19 Methane collection system Flares Years remaining, estimated by landfill 6 Date/year to open -- Date/year to close 1979 - 2009* *Permit (1994-524-LFM Mod. #14) for vertical expansion totaling 140,000 in-place cu. yds. approved 6-14-01; Permit 2001-152-LF approved on 5-13-02 a lateral expansion of one million in-place cu. yds.; on 9-10-02, a lateral expansion of 600,000 in-place cu. yds. was approved. Wastes Received: 2000, 2001, 2002 TOTAL WASTES ACCEPTED OUT-OF-STATE WASTES ACCEPTED tons/day % of total gate cu. yds tons gate cu/yds. tons 2000 332,631 100,797 388 0 2001 0 0 0 298,678 90,508 348 0 2002 298,080 90,327 347 2000 State of Origin: Illinois only 2001 State of Origin: Illinois only 2002 State of Origin: Illinois only Remaining Capacities: Jan. 1, 2002 and Jan. 1, 2003 2002 certified gate cu. yds. (tons) 73,000 (22,000)2003 certified gate cu. yds. (tons) 1,814,000 (550,000) Capacity as of 1-1-03 includes the expansions listed above in the footnotes. **Audits and Inspections** Solid Waste Mgt. Fees paid in 2002 \$90,366 Last audited by Illinois EPA 8-1-00, 8-1-01 & 5-30-02 Facility inspected by Illinois EPA, Champaign Regional Office **Contacts** Owner Operator Environmental Reclamation Co. (ERC) Coles Co. LF** Environmental Reclamation Co. (ERC) Coles Co. LF** P.O. Box 137 P.O. Box 137 Charleston, IL 61920 Charleston, IL 61920 Contact: Paul Howe Contact: Rich Galloway, General Mgr. **217-442-8139 217-345-7414**

**A subsidiary of Allied Waste Industries Inc., 15880 N. Greenway-Hayden Loop, Suite 100, Scottsdale, AZ 85260 * 480-627-2700. Regional Office: 4340 Acer Grove Dr., Suite B, Springfield, IL 62707 * 217-787-6079

Illinois	s Landfill						
			County	Vermilion			
		Mur	nicipality	Hoopeston			
			Location	County Road 4000 North			
			cation 🖀	217-442-5553			
		Hours of o	operation	MonFri.: 7 a.m 3:30 p	o.m.; Sat.: 7 a.m	- 11:30 a.m.	
			accepted	Municipal, nonhazardous	special		
		Ti	pping fee	\$9 per cubic yard	•		
			Owner	Illinois Landfill Inc.**			
		(Operator	Illinois Landfill Inc.**			
			_				
			Facility	y Facts			
		Identification		1830450009			
		capacity, airspac		11,400,000			
		mitted landfill ar		120.5			
	Peri	nitted disposal ar	rea, acres	120.5			
	Highest pern	nitted elevation, f	feet (msl)	807			
	Lea	chate monitoring	g stations	N/A			
	Grou	ndwater monitor	ring wells	N/A			
	N	Iethane collectio	on system	Gas-to-energy (planned)			
	Years remain	ning, estimated by	y landfill	79			
	Date/year to	open Date/yea	r to close	12-31-91 - 2082			
Permit Mo	od. #16, on 2-28-03, ap	proved the renew	al of the permi	t for five more years. Perm	it expires on 1-15	-08.	
		Waste	s Received:	2000, 2001, 2002			
	TOTAL	WASTES ACCEI	PTED	OUT-OF-ST	ATE WASTES A	CCEPTED	
	gate cu. yds	tons	tons/day	gate cu/yds.	tons	% of total	
2000	390,600	118,364	455	21,020	6,370	5	
2001	233,929	70,888	273	2,623	795	1	
2002	281,469	85,294	328	3,087	935	1	
	of Origin: Illinois, Inc		e of Origin: Ill	,	e of Origin: Illino		
	-		•	relocation of Tweedy Estat	-	ns, maiana	
01 tile 201		•		n. 1, 2002 and Jan. 1,			
		ertified gate cu. ye		22,517,000		823,000)	
		ertified gate cu. ye		22,154,000		713,000)	
	2003 CC	Tuneu gate cu. ye	us. (tons)	22,134,000	(0,	713,000)	
			Audits and	Inspections			
	Solid Wa	ste Mgt. Fees pai	id in 2002	\$53,260			
	L	ast audited by Illi	inois EPA	10-17-00, 7-24-01 & 5-15	5-02		
		Facility insp	pected by	Vermilion County Health	Department & Ill	inois EPA,	
				Champaign Regional Office	ce		
			Con	tacts			
Owner				Operator			
	ndfill Inc.**			Illinois Landfill Inc.**			
P.O. Box 2				P.O. Box 29			
	n, IL 60942			Hoopeston, IL 60942			
-	Kenny Samet			Contact: Kenny Samet			
€ 217.20	•			217 202 6242			

**A subsidiary of Allied Waste Industries Inc., 15880 N. Greenway-Hayden Loop, Suite 100, Scottsdale, AZ 85260 * 480-627-2700. Regional Office: 4340 Acer Grove Dr., Suite B, Springfield, IL 62707 * 217-787-6079

217-283-6242

217-283-6242

	33						
			County	Effingh			
			icipality	Effingh			
			Location		Willow St.		
		Hours of o	cation T	217-34:	2-3747 Fri.: 7 a.m 3 p.m.	Sat · 7 a m 11	a m
			accepted		pal, nonhazardous		a.III.
			ping fee		per cubic yard	урсстаг	
			Owner		l 33 Ltd. et. al.**		
	Operator			Landfil	1 33 Ltd.		
				y Facts			
	. .	Identification		049810			
		pacity, airspac	•	2,567,0 96.31	000		
		ted landfill ard ted disposal ard		40.6			
	Highest permitt			644			
		ate monitoring		5			
		water monitori		21			
		hane collection	_	None			
	Years remaining	g, estimated by	y landfill	21			
	Date/year to op	-			1 - 2024		
Permit 2001-2	248-LF mod. #9 appr	oved a vertical of	expansion of 1	1,175,00	0 in-place cu. yds. o	on 6-28-02.	
		Wastes	Received:	2000,	2001, 2002		
		STES ACCEP		_		TE WASTES A	
	gate cu. yds	tons	tons/day	<u>y</u>	gate cu/yds.	tons	% of total
2000	152,579	46,236	178		0	0	0
2001	169,784	51,450	198		0	0	0
2002	174,887	52,996	204		0	0	0
000 State of C	Origin: Illinois only	2001 State of	_			gin: Illinois only	
				ın. 1, 20	002 and Jan. 1,		
		fied gate cu. yd	· · · · · · · · · · · · · · · · · · ·		1,433,000		34,000)
		fied gate cu. yo	` ′	1	3,607,000	(1,0)	93,000)
capacity as of	1-1-03 includes the v						
	Solid Woote	Mgt. Fees paid	Audits and	\$60,81			
		audited by Illin)	
		addited by IIII	HUIS EFA		0, 8-29-01 & 5-3-02		
	Last	Facility insu	ected by	Illinois	EPA. Chamnaion k	legional Office	
	Last	Facility insp	pected by	Illinois	EPA, Champaign R	Regional Office	

OwnerOperatorLandfill 33 Ltd. et. al.**Landfill 33 Ltd.P.O. Box 703P.O. Box 703Effingham, IL 62401Effingham, IL 62401Contact: Brian HayesContact: Brian Hayes☎ 217-342-3747☎ 217-342-3747

^{**}Mildred Wendt Estate, Landfill 33 Ltd., and Richard Deibel co-owners

Livingston Landfill County Livingston Municipality Pontiac 14206 East 2100 North Road Location Location 2 815-844-3054 Hours of operation Mon.-Sat.: 5:30 a.m. - 6:30 p.m. Wastes accepted Municipal, nonhazardous special Tipping fee \$33 per ton Owner American Disposal Services of Illinois Inc.** Operator American Disposal Services of Illinois Inc. **Facility Facts Identification number** 1058210002 Design capacity, airspace cu.yds. 34,994,700 Total permitted landfill area, acres 550 Permitted disposal area, acres 254 Highest permitted elevation, feet (msl) 785 Leachate monitoring stations 36 **Groundwater monitoring wells** 44 Methane collection system Gas-to-energy operating Years remaining, estimated by landfill Date/year to open -- Date/year to close 1978 - 2004* *As site capacity decreases, it is anticipated that gate volume will be decreased, extending life of site until Feb. 2027. Wastes Received: 2000, 2001, 2002 TOTAL WASTES ACCEPTED OUT-OF-STATE WASTES ACCEPTED gate cu. yds tons tons/day gate cu/yds. tons % of total 2000 8,272,419 9,642 2,506,794 291 88 0 2001 9,747,743 2,953,862 11,361 654 198 0 2002 9,630,512 2,918,337 11,224 2000 State of Origin: Illinois, Indiana 2001 State of Origin: Illinois, Indiana 2002 State of Origin: Illinois, Indiana Remaining Capacities: Jan. 1, 2002 and Jan. 1, 2003 2002 certified gate cu. yds. (tons) 31,930,000 (9,676,000)2003 certified gate cu. yds. (tons) 19,351,000 (5,864,000)**Audits and Inspections** Solid Waste Mgt. Fees paid in 2002 \$2,963,389 Last audited by Illinois EPA 5-2-00, 8-28-01 & 6-13-02 Facility inspected by Illinois EPA, Champaign Regional Office **Contacts** Owner Operator American Disposal Services of Illinois Inc.** American Disposal Services of Illinois Inc.

13832 S. Kostner Ave. Crestwood, IL 60445 Contact: Brian Holcomb

2 708-824-3060

14206 East 2100 North Road, P.O. Box 646

Pontiac, IL 61764 Contact: Dave Bryant **2** 815-844-3054

^{**}A subsidiary of Allied Waste Industries Inc., 15880 N. Greenway-Hayden Loop, Suite 100, Scottsdale, AZ 85260 * 480-627-2700. Regional Office: 13832 S. Kostner, Crestwood, IL 60445 * 708-824-3060

Onyx Valley View Landfill County Macon Municipality Decatur Location 1363 Bear Road Location 2 217-963-2976 Hours of operation Mon.-Fri.: 6:30 a.m. - 3:30 p.m.; Sat.: 6:30 a.m. - 11:30 a.m. Municipal, nonhazardous special Wastes accepted Tipping fee \$33.34 per ton Owner Onyx Valley View Landfill Inc.** Onyx Valley View Landfill Inc.** Operator

Formerly Macon County Landfill; new owners & operators in 2002.

Facility Facts

= ### = ### = ### = ### = ### = ### = ### = ### = ### = ### = ### = ### = ### = ### = ### = ### = ### = ### =						
Identification number	1158040008					
Design capacity, airspace cu.yds.	3,491,540					
Total permitted landfill area, acres	234					
Permitted disposal area, acres	64.1					
Highest permitted elevation, feet (msl)	705					
Leachate monitoring stations	8					
Groundwater monitoring wells	45					
Methane collection system	Gas-to-energy					
Years remaining, estimated by landfill	8					
Date/year to open Date/year to close	1978 - 2011					

As of 12-10-01, under permit Mod. #22, Area 4, Sect. IV may operate. Mod. #28, issued 8-28-03 approves the expansion of the landfill gas extraction system and installation of the initial portion of a leachate recirculation system.

Wastes Received: 2000, 2001, 2002

	TOTAL WASTES ACCEPTED			OUT-OF-STATE WASTES ACCEPTED		
	gate cu. yds	tons	tons/day	gate cu/yds.	tons	% of total
2000	897,773	272,052	1,046	0	0	0
2001	906,383	274,662	1,056	0	0	0
2002	859,173	260,355	1,001	90	27	0
2000 State	e of Origin: Illinois only	2001 State of	Origin: Illinois only	2002 State of Or	igin: Illinois, Ind	iana, Missouri

Remaining Capacities: Jan. 1, 2002 and Jan. 1, 2003

2002 certified gate cu. yds. (tons)	7,676,000	(2,326,000)	
2003 certified gate cu. yds. (tons)	7,070,000	(2,142,000)	

Audits and Inspections

Solid Waste Mgt. Fees paid in 2002	\$142,296
Last audited by Illinois EPA	5-16-00, 6-5-01 & 4-11-02
Facility inspected by	Macon County Solid Waste Management Department & Illinois

EPA, Champaign Regional Office

Contacts

Owner Operator

Onyx Valley View Landfill Inc.** Onyx Valley View Landfill Inc.** 1363 Bear Road 1363 Bear Road

Decatur, IL 62522 Decatur, IL 62522 Contact: Jeff London Contact: Jeff London **2**17-963-2976 **217-963-2976**

^{**}An affiliate of Onyx North America, 125 S. 84th St., Suite 200, Milwaukee, WI 53214 and a subsidiary of Vivendi Environmental, France * 414-479-7800 * Regional office: 1525 Kautz Road, Suite 1000, West Chicago, IL 60185 * 630-762-8000

Streator Area Landfill #3 County Livingston Municipality Streator 2111 Coalville Road Location **Location** 815-672-0097 Mon.-Fri.: 6 a.m. - 4 p.m. Hours of operation Municipal, nonhazardous special Wastes accepted Tipping fee \$37.50 per ton Streator Area Landfill Inc.** Owner Streator Area Landfill Inc. Operator **Facility Facts Identification number** 1054900003 Design capacity, airspace cu.yds. 2,352,723 Total permitted landfill area, acres 42.3 Permitted disposal area, acres 20.4 Highest permitted elevation, feet (msl) 657 7 Leachate monitoring stations Groundwater monitoring wells 20

*Authorized operation of landfill gas utilization facility granted 6-22-00. Permit for a vertical expansion to allow for the disposal of an additional 480,000 in-place cu. yds. and permit renewal for another five years 6-4-03.

Wastes Received: 2000, 2001, 2002

	TOTAL WASTES ACCEPTED			OUT-OF-STATE WASTES ACCEPTED		
	gate cu. yds	tons	tons/day	gate cu/yds.	tons	% of total
2000	674,652	204,440	786	2,070	627	0
2001	216,229	65,524	252	640	194	0
2002	173,077	52,448	202	1,403	425	1
	173,077	- , -		I 1' 2002 G		· • •

2000 State of Origin: Illinois, Indiana 2001 State of Origin: Illinois, Indiana 2002 State of Origin: Illinois, Indiana

Remaining Capacities: Jan. 1, 2002 and Jan. 1, 2003

2002 certified gate cu. yds. (tons)	273,000	(83,000)
2003 certified gate cu. yds. (tons)	86,000	(26,000)

Gas-to-energy (operating)*

Capacity on 1-1-03 does not include vertical expansion permitted on 6-4-03 (see above footnote).

Methane collection system

Years remaining, estimated by landfill

Audits and Inspections

Solid Waste Mgt. Fees paid in 2002	\$45,921
Last audited by Illinois EPA	11-13-00, 5-14-01 & 6-3-02
·	

Facility inspected by Illinois EPA, Champaign Regional Office

Contacts

Owner Operator

Streator Area Landfill Inc.**Streator Area Landfill Inc.13832 South Kostner Avenue2111 Coalville RoadCrestwood, IL 60445Streator, IL 61364Contact: Brian HolcombContact: Dave Bryant☎ 708-824-3060☎ 815-672-0097

**A subsidiary of Allied Waste Industries Inc., 15880 N. Greenway-Hayden Loop, Suite 100, Scottsdale, AZ 85260 * 480-627-2700. Regional Office: 13832 S. Kostner, Crestwood, IL 60445 * 708-824-3060

	County	McLean
	Municipality	Bloomington
	Location	Rural Route 9 West
	Location 🖀	309-828-4214
	Hours of operation	Mon Fri.: 7:30 a.m 3:30 p.m.; Sat.: 7:30 a.m 11:30 p.m
	Wastes accepted	Municipal, recyclables, medical waste
	Tipping fee	N/A
	Owner	American Disposal Services of Illinois Inc.**
	Operator	American Disposal Services of Illinois Inc.
	Facili	ity Facts
	Identification number	1138040002
	Opened, year	1978
	Facility acreage	7
	Wastes Received	1: 2000, 2001, 2002
	Tons per year	Tons per day (average)
2000	94,676	220
2001	0	0
2002	0	0
Active, but wast	e receipts unknown.	
	Insp	ections
	Facility inspected by	Illinois EPA, Champaign Regional Office
	Со	ntacts
Owner		Operator
American Dispo	sal Services of Illinois Inc.**	American Disposal Services of Illinois Inc.
Paul Howe		Dan Winters
4340 Acer Grov	e Dr., Suite B	Rural Route #3, Box 145
Springfield, IL		Bloomington, IL 61704
2 17-787-607		3 309-827-8631
-	of Allied Waste Industries Inc., 15880 N. Greer Office: 4340 Acer Grove Dr., Suite B, Springfi	nway-Hayden Loop, Suite 100, Scottsdale, AZ 85260 * 480-627

	County	McLean
	Municipality	Bloomington
	Location	401 S. East St.
	Location 🖀	309-434-4220
	Hours of operation	Mon Fri.: 7 a.m 3 p.m.
	Wastes accepted	White goods, scrap metal, furniture, C & D debris and landscap
		waste
	Tipping fee	\$0
	Owner	City of Bloomingt on, Public Service Department
	Operator	City of Bloomington, Public Service Department
	Facili	ity Facts
	Identification number	1130200073
	Opened, year	1997
	Facility acreage	<1
	Wastes Received	1: 2000, 2001, 2002
	Tons per year	Tons per day (average)
2000	0	0
	0	0
2001	0	0
2002	0	0
2002	te receipts unknown.	0
2002	te receipts unknown.	·
2002	te receipts unknown.	0
2002	0 te receipts unknown. Insp Facility inspected by	pections
2002	0 te receipts unknown. Insp Facility inspected by	0 Dections Illinois EPA, Champaign Regional Office
2002 Active, but was Owner	0 te receipts unknown. Insp Facility inspected by Co	0 Dections Illinois EPA, Champaign Regional Office Intacts Operator
2002 Active, but was Owner City of Bloomin	0 te receipts unknown. Insp Facility inspected by Co ngton, Public Service Department	0 Dections Illinois EPA, Champaign Regional Office Intacts Operator City of Bloomington, Public Service Department
2002 Active, but was Owner City of Bloomin	0 te receipts unknown. Insp Facility inspected by Co ngton, Public Service Department , P.O. Box 3157	0 Dections Illinois EPA, Champaign Regional Office Intacts Operator

	County	DeWitt	
	Municipality	Clinton	
	Location	Route 51 South	
	Location 🕿	309-676-4893	
	Hours of operation	N/A	
	Wastes accepted	N/A	
	Tipping fee	N/A	
	Owner	Clinton Landfill Inc.**	
	Operator	Clinton Landfill Inc.	
	Facili	ity Facts	
	Identification number	0398080006	
	Opened, year	1982	
	Facility acreage	N/A	
Inactive in 2001 & 2002.			
	Wastes Received	1: 2000, 2001, 2002	
	Tong non woon	Tons per day (average)	
	<u>Fons per year</u>	Tons per day (average)	
	0	10iis per day (average)	
2000			
2000 2001	0	0	
2000 2001	0 0 0	0 0	
2000 2001	0 0 0	0 0 0	
2000 2001	0 0 0 Insp	0 0 0	
2000 2001 2002	0 0 0 Insp	0 0 0 ections	
2000 2001 2002 Owner	0 0 0 Insp	0 0 0 ections Illinois EPA, Champaign Regional Office	
2000 2001 2002 Owner Clinton Landfill Inc.**	0 0 0 Insp	0 0 0 0 Ections Illinois EPA, Champaign Regional Office ntacts Operator	
2000 2001 2002 Owner Clinton Landfill Inc.** Ron Edwards	0 0 0 Insp	0 0 0 0 Ections Illinois EPA, Champaign Regional Office ntacts Operator Clinton Landfill Inc.	
2000 2001 2002 Owner Clinton Landfill Inc.** Ron Edwards P.O. Box 9071 Peoria, IL 61612-9071 309-676-4893	0 0 0 Insp	0 0 0 0 Ections Illinois EPA, Champaign Regional Office ntacts Operator Clinton Landfill Inc. Ron Edwards	

	County	Piatt
	Municipality	Monticello
	Location	Allerton Road near William Street (at Monticello Landfill)
	Location 🕿	N/A
	Hours of operation	Limited*
	Wastes accepted	Municipal
	Tipping fee	\$0
	Owner	City of Monticello
	Operator	City of Monticello
Open two weeks each	year for clean-up days: one week in the	
	Facil	ity Facts
	Identification number	1478040003
	Opened, year	1984
	Facility acreage	1.8
	Wastes Received	d: 2000, 2001, 2002
	Tons per year	Tons per day (average)
2000	1,320	0
	*	
	1,400	0
2001 2002		0
2001	1,400 1,400	
2001 2002	1,400 1,400 unknown.	
2001 2002	1,400 1,400 unknown.	0
2001 2002	1,400 1,400 unknown. Insp Facility inspected by	pections
2001 2002	1,400 1,400 unknown. Insp Facility inspected by	0 Dections Illinois EPA, Champaign Regional Office
2001 2002 Average tons per day is Owner	1,400 1,400 unknown. Insp Facility inspected by	Dections Illinois EPA, Champaign Regional Office Intacts Operator
2001 2002 Average tons per day is Owner City of Monticello	1,400 1,400 unknown. Insp Facility inspected by	Dections Illinois EPA, Champaign Regional Office Intacts Operator City of Monticello
2001 2002 Average tons per day is Owner	1,400 1,400 unknown. Insp Facility inspected by	Dections Illinois EPA, Champaign Regional Office Intacts Operator

	County	Edgar
	Municipality	Paris
	Location	Two miles west on Springfield Road
	Location 🖀	217-463-9220
	Hours of operation	Mon Fri.: 9 a.m 4 p.m.
	Wastes accepted	Municipal
	Tipping fee	N/A
	Owner	City of Paris
	Operator	Ingrum Waste Disposal**
	Facili	ity Facts
	Identification number	0458080003
	Opened, year	1979
	Facility acreage	2
	Wastes Received	1: 2000, 2001, 2002
	Tons per year	Tons per day (average)
2000	20,800	80
2001	16,900	65
2002	0	0
Active, but waste red	-	
	Insp	ections
	Facility inspected by	Illinois EPA, Champaign Regional Office
	Со	ntacts
Owner		Operator
City of Paris		Ingrum Waste Disposal**
City Building		Scott Ingrum
Paris, IL 61944		501 Grandview Ave., P.O. Box 1088
2 17-465-7601		Paris, IL 61944
		2 17-465-3335
	llied Waste Industries Inc., 15880 N. Greer ce: 4340 Acer Grove Dr., Suite B, Springfi	nway-Hayden Loop, Suite 100, Scottsdale, AZ 85260 * 480-62

Municipality Shelbyville Location West Route 16 Location E Location Menicipal Municipal M		County	Shelby
Location		Municipality	•
Hours of operation Mon Fri.: 5:30 a.m 3 p.m.; Sat.: 5:30 a.m noon			
Wastes accepted Municipal Tipping fee N/A		Location 2	217-744-5625
Tipping fee		Hours of operation	Mon Fri.: 5:30 a.m 3 p.m.; Sat.: 5:30 a.m noon
Owner Shelbyville Disposal Service Inc.		Wastes accepted	Municipal
Contacts		Tipping fee	N/A
		Owner	
Identification number 1738170003 1984		Operator	Shelbyville Disposal Service Inc.
Opened, year 1984		Facil	lity Facts
Wastes Received: 2000, 2001, 2002 Tons per year Tons per day (average) 2000 0 0 0 2001 6,000 17 2002 0 0 Active, but waste receipts unknown. Inspections Facility inspected by Illinois EPA, Champaign Regional Office Contacts Owner Operator Shelbyville Disposal Service Inc. Marsha L. Grubb West Route 16, P.O. Box 143 Shelbyville, IL 62565 Shelbyville, IL 62565		Identification number	1738170003
Wastes Received: 2000, 2001, 2002 Tons per year Tons per day (average) 2000 0 0 2001 6,000 17 2002 0 0 Active, but waste receipts unknown. Inspections Facility inspected by Illinois EPA, Champaign Regional Office Contacts Owner Operator Shelbyville Disposal Service Inc. Marsha L. Grubb West Route 16, P.O. Box 143 Shelbyville, IL 62565 Shelbyville, IL 62565			1984
Tons per year Tons per day (average) 2000 0 0 2001 6,000 17 2002 0 0 Active, but waste receipts unknown. Taspections Facility inspected by Illinois EPA, Champaign Regional Office Contacts Owner Operator Shelbyville Disposal Service Inc. Marsha L. Grubb West Route 16, P.O. Box 143 Shelbyville, IL 62565 Shelbyville, IL 62565		Facility acreage	1
2000 0 0 2001 6,000 17 2002 0 0 Active, but waste receipts unknown. Inspections Facility inspected by Illinois EPA, Champaign Regional Office Contacts Owner Operator Shelbyville Disposal Service Inc. Marsha L. Grubb West Route 16, P.O. Box 143 Shelbyville, IL 62565 Shelbyville, IL 62565		Wastes Receive	d: 2000, 2001, 2002
2001 6,000 0 Active, but waste receipts unknown. Inspections Facility inspected by Illinois EPA, Champaign Regional Office Contacts Owner Operator Shelbyville Disposal Service Inc. Marsha L. Grubb West Route 16, P.O. Box 143 Shelbyville, IL 62565 Shelbyville, IL 62565		Tons per year	Tons per day (average)
Contacts Contacts Co	2000	0	0
Tactive, but waste receipts unknown. Inspections Facility inspected by Illinois EPA, Champaign Regional Office Contacts Operator Shelbyville Disposal Service Inc. Marsha L. Grubb West Route 16, P.O. Box 143 Shelbyville, IL 62565 Shelbyville, IL 62565	2001	6,000	17
Inspections Facility inspected by Illinois EPA, Champaign Regional Office Contacts Owner Operator Shelbyville Disposal Service Inc. Marsha L. Grubb West Route 16, P.O. Box 143 Shelbyville, IL 62565 Shelbyville, IL 62565	2002	0	0
Contacts Owner Shelbyville Disposal Service Inc. Marsha L. Grubb West Route 16, P.O. Box 143 Shelbyville, IL 62565 Shelbyville, IL 62565 Shelbyville, IL 62565 Shelbyville, IL 62565 Illinois EPA, Champaign Regional Office Contacts Shelbyville Disposal Service Inc. Marsha L. Grubb West Route 16, P.O. Box 143 Shelbyville, IL 62565	Active, but was		
Contacts Owner Operator Shelbyville Disposal Service Inc. Marsha L. Grubb Marsha L. Grubb West Route 16, P.O. Box 143 Shelbyville, IL 62565 Shelbyville, IL 62565 Contacts Operator Shelbyville Disposal Service Inc. Marsha L. Grubb		Ins	pections
Owner Operator Shelbyville Disposal Service Inc. Marsha L. Grubb Marsha L. Grubb West Route 16, P.O. Box 143 Shelbyville, IL 62565 West Route 16, P.O. Box 143 Shelbyville, IL 62565		Facility inspected by	Illinois EPA, Champaign Regional Office
Shelbyville Disposal Service Inc. Marsha L. Grubb West Route 16, P.O. Box 143 Shelbyville, IL 62565 Shelbyville, IL 62565 Shelbyville, IL 62565		Co	ontacts
Marsha L. Grubb West Route 16, P.O. Box 143 West Route 16, P.O. Box 143 Shelbyville, IL 62565 Shelbyville, IL 62565	Owner		Operator
Marsha L. Grubb West Route 16, P.O. Box 143 West Route 16, P.O. Box 143 Shelbyville, IL 62565 Shelbyville, IL 62565		posal Service Inc.	Shelbyville Disposal Service Inc.
Shelbyville, IL 62565 Shelbyville, IL 62565	Shelbyville Dis	1	Marsha L. Grubb
		ob .	W + D + 16 D O D + 142
2 17-774-5625 2 17-774-5625	Marsha L. Gru West Route 16	P.O. Box 143	
	Marsha L. Grul West Route 16 Shelbyville, IL	P.O. Box 143 62565	Shelbyville, IL 62565
	Marsha L. Grul West Route 16 Shelbyville, IL	P.O. Box 143 62565	Shelbyville, IL 62565
	Marsha L. Grul West Route 16 Shelbyville, IL	P.O. Box 143 62565	Shelbyville, IL 62565
	Marsha L. Grul West Route 16 Shelbyville, IL	P.O. Box 143 62565	Shelbyville, IL 62565
	Marsha L. Grul West Route 16 Shelbyville, IL	P.O. Box 143 62565	Shelbyville, IL 62565
	Marsha L. Grul West Route 16 Shelbyville, IL	P.O. Box 143 62565	Shelbyville, IL 62565
	Marsha L. Grul West Route 16 Shelbyville, IL	P.O. Box 143 62565	Shelbyville, IL 62565
	Marsha L. Grul West Route 16 Shelbyville, IL	P.O. Box 143 62565	Shelbyville, IL 62565
	Marsha L. Grul West Route 16 Shelbyville, IL	P.O. Box 143 62565	Shelbyville, IL 62565
	Marsha L. Grul Vest Route 16 Shelbyville, IL	P.O. Box 143 62565	Shelbyville, IL 62565
	larsha L. Grul Vest Route 16 nelbyville, IL	P.O. Box 143 62565	Shelbyville, IL 62565

	Count	nty Moultrie
	Municipalit	ity Sullivan
	Locatio	ion N/A
	Location 7	■ N/A
	Hours of operation	ion Mon Sat.: 6 a.m 6 p.m.
	Wastes accepte	ted Municipal
	Tipping fe	fee N/A
	Owne	ner Allied Waste Transportation Inc.**
	Operato	tor Allied Waste Transportation Inc.
	F	Facility Facts
	Identification number	
	Opened, yes	
	Facility acreas	_
Permit to devel	op issued 4-22-99, Permit to operate not y	
		eived: 2000, 2001, 2002
-	Tons per year	Tons per day (average)
2000	0	0
2001	0	0
2002	0	0
	I	Inspections
	Facility inspected b	by Illinois EPA, Champaign Regional Office
		Contacts
Owner		Operator
Allied Waste Tra	ansportation Inc.**	Allied Waste Transportation Inc.
Rich Galloway		Rich Galloway
P.O. Box 137		P.O. Box 137
Charleston, IL 6	51920	Charleston, IL 61920
217-345-740	4	2 17-345-7404
	of Allied Waste Industries Inc., 15880 N. C Office: 4340 Acer Grove Dr., Suite B, Spri	Greenway-Hayden Loop, Suite 100, Scottsdale, AZ 85260 * 480-62 ringfield. IL 62707 * 217-787-6079

001 8,800 35 002 0 0 active, but waste receipts unknown. Inspections
Hours of operation Mon Fri.: 7 a.m 3:30 p.m. Wastes accepted Recyclables & waste from University only Tipping fee \$7.29/cu. yd. Owner University of Illinois; Physical Plant Services Bld Operator University of Illinois; Waste Transfer & MRF Facility Facts Identification number 0190105219 Opened, year 1996 Facility acreage 2.2 Wastes Received: 2000, 2001, 2002 Tons per year Tons per day (average) O00 9,100 36 O01 8,800 35 O02 0 0 Accive, but waste receipts unknown. Inspections
Hours of operation Mon Fri.: 7 a.m 3:30 p.m. Wastes accepted Recyclables & waste from University only Tipping fee \$7.29/cu. yd. Owner University of Illinois; Physical Plant Services Bld Operator University of Illinois; Waste Transfer & MRF Facility Facts Identification number 0190105219 Opened, year 1996 Facility acreage 2.2 Wastes Received: 2000, 2001, 2002 Tons per year Tons per day (average) 2000 9,100 36 2001 8,800 35 2002 0 0 Active, but waste receipts unknown.
Wastes accepted Recyclables & waste from University only Tipping fee \$7.29/cu. yd. Owner University of Illinois; Physical Plant Services Bld Operator University of Illinois; Waste Transfer & MRF Facility Facts Identification number 0190105219 Opened, year 1996 Facility acreage 2.2 Wastes Received: 2000, 2001, 2002 Tons per year Tons per day (average) 000 9,100 36 001 8,800 35 002 0 0 0 Active, but waste receipts unknown. Inspections
Tipping fee \$7.29/cu. yd. Owner University of Illinois; Physical Plant Services Bld Operator University of Illinois; Waste Transfer & MRF Facility Facts Identification number 0190105219 Opened, year 1996 Facility acreage 2.2 Wastes Received: 2000, 2001, 2002 Tons per year Tons per day (average) 2000 9,100 36 2001 8,800 35 2002 0 0 Active, but waste receipts unknown. Inspections
Owner University of Illinois; Physical Plant Services Bld University of Illinois; Waste Transfer & MRF Facility Facts Identification number 0190105219 Opened, year 1996 Facility acreage 2.2 Wastes Received: 2000, 2001, 2002 Tons per year Tons per day (average) 1000 9,100 36 1001 8,800 35 1002 0 0 Active, but waste receipts unknown. Inspections
Operator University of Illinois; Waste Transfer & MRF
Identification number 0190105219 Opened, year 1996 Facility acreage 2.2
Identification number 0190105219
Opened, year 1996 Facility acreage 2.2
Wastes Received: 2000, 2001, 2002 Tons per year Tons per day (average)
Tons per year Tons per day (average)
Tons per year Tons per day (average)
2000 9,100 36 2001 8,800 35 2002 0 0 Active, but waste receipts unknown. Inspections
2001 8,800 35 2002 0 0 Active, but waste receipts unknown. Inspections
2002 0 0 Active, but waste receipts unknown. Inspections
Active, but waste receipts unknown. Inspections
Inspections
Facility inspected by Illinois EPA, Champaign Regional Office
Contacts
Owner Operator
University of Illinois; Physical Plant Services Bldg. University of Illinois; Waste Transfer & MRF
Tim Hoss Tim Hoss
1501 S. Oak St. 1501 S. Oak St.
Champaign, IL 61820 Champaign, IL 61820

	County	Vermilion	
	Municipality	Danville	
	Location	601 E. Brickyard Road	
	Location The Locat	217-431-2384	
	Hours of operation	Mon Fri. : 7 a.m 6 p.n	n.: Sat.: 7 a.m noon
	Wastes Accepted	Grass, Leaves, Brush	
	Owner	Brickyard Disposal & Rec	ycling Inc.**
	Operator	City of Danville	<u> </u>
City of Danvi	lle leases this property from the landfill.	•	
Facility Facts	8		
	Identification number	1838040029	
	Date/Year Open - Date/Year Closed	6-1-90 -	
	Permit Expires	4-1-06	
	Facility Inspected By		Dept. & Illinois EPA, Champaign
Renewal of pe	ermit issued 4-9-01.		
Landscape W	Vaste Received (cu. yds): 2000, 2001 & 2002		
	Grass	Leaves	Brush
	cu. yds.	cu. yds.	cu. yds.
2000	2 225	1,491	2.920
	3,235	1,491	2,830
2001	2,494 2,795	1,681 1,523	1,687 1,690
2001 2002	2,494 2,795	1,681 1,523	1,687
2001 2002	2,494 2,795 ape Waste Received (tons): 2000, 2001 & 20	1,681 1,523	1,687 1,690
2001 2002	2,494 2,795 ape Waste Received (tons): 2000, 2001 & 20 2000 tons per year	1,681 1,523 102	1,687 1,690
2001 2002	2,494 2,795 ape Waste Received (tons): 2000, 2001 & 20	1,681 1,523	1,687 1,690
2001 2002	2,494 2,795 ape Waste Received (tons): 2000, 2001 & 20 2000 tons per year 2001 tons per year	1,681 1,523 102 2,0 1,5	1,687 1,690
2001 2002 Total Landse	2,494 2,795 ape Waste Received (tons): 2000, 2001 & 20 2000 tons per year 2001 tons per year	1,681 1,523 102 2,0 1,5	1,687 1,690
2001 2002 Total Landse	2,494 2,795 ape Waste Received (tons): 2000, 2001 & 20 2000 tons per year 2001 tons per year 2002 tons per year	1,681 1,523 102 2,0 1,5	1,687 1,690
2001 2002 Total Landse	2,494 2,795 ape Waste Received (tons): 2000, 2001 & 20 2000 tons per year 2001 tons per year 2002 tons per year	1,681 1,523 102 2,0 1,5 6,0	1,687 1,690
2001 2002 Total Landse	2,494 2,795 ape Waste Received (tons): 2000, 2001 & 20 2000 tons per year 2001 tons per year 2002 tons per year is Used/Sold (cubic yards) Land Reclamation	1,681 1,523 002 2,0 1,5 6,0 Composted	1,687 1,690
2001 2002 Total Landse	2,494 2,795 ape Waste Received (tons): 2000, 2001 & 20 2000 tons per year 2001 tons per year 2002 tons per year ss Used/Sold (cubic yards) Land Reclamation Daily Landfill Cover	1,681 1,523 102 2,0 1,5 6,0 Composted 0 0	1,687 1,690
2001 2002 Total Landso	2,494 2,795 ape Waste Received (tons): 2000, 2001 & 20 2000 tons per year 2001 tons per year 2002 tons per year ts Used/Sold (cubic yards) Land Reclamation Daily Landfill Cover Final Landfill Cover	1,681 1,523 002 2,0 1,5 6,0 Composted 0 0	1,687 1,690
2001 2002 Total Landso	2,494 2,795 ape Waste Received (tons): 2000, 2001 & 20 2000 tons per year 2001 tons per year 2002 tons per year ss Used/Sold (cubic yards) Land Reclamation Daily Landfill Cover Final Landfill Cover Landscaping	1,681 1,523 1,523 2,0 1,5 6,0 Composted 0 0 0 651	1,687 1,690
2001 2002 Total Landso	2,494 2,795 ape Waste Received (tons): 2000, 2001 & 20 2000 tons per year 2001 tons per year 2002 tons per year sts Used/Sold (cubic yards) Land Reclamation Daily Landfill Cover Final Landfill Cover Landscaping lication at Agronomic Rates	1,681 1,523 002 2,0 1,5 6,0 Composted 0 0 0 651	1,687 1,690
2001 2002 Total Landso	2,494 2,795 ape Waste Received (tons): 2000, 2001 & 20 2000 tons per year 2001 tons per year 2002 tons per year 2002 tons per year ts Used/Sold (cubic yards) Land Reclamation Daily Landfill Cover Final Landfill Cover Landscaping lication at Agronomic Rates Other	1,681 1,523 1,523 2,0 1,5 6,0 Composted 0 0 0 0 651 0 0	1,687 1,690
2001 2002 Total Landso	2,494 2,795 ape Waste Received (tons): 2000, 2001 & 20 2000 tons per year 2001 tons per year 2002 tons per year sts Used/Sold (cubic yards) Land Reclamation Daily Landfill Cover Final Landfill Cover Landscaping lication at Agronomic Rates	1,681 1,523 002 2,0 1,5 6,0 Composted 0 0 0 651	1,687 1,690
2001 2002 Total Landso 2002 Amount	2,494 2,795 ape Waste Received (tons): 2000, 2001 & 20 2000 tons per year 2001 tons per year 2002 tons per year 2002 tons per year ts Used/Sold (cubic yards) Land Reclamation Daily Landfill Cover Final Landfill Cover Landscaping lication at Agronomic Rates Other	1,681 1,523 1,523 2,0 1,5 6,0 Composted 0 0 0 0 651 0 0	1,687 1,690
2001 2002 Total Landsc 2002 Amount Land App Contacts	2,494 2,795 ape Waste Received (tons): 2000, 2001 & 20 2000 tons per year 2001 tons per year 2002 tons per year 2002 tons per year ts Used/Sold (cubic yards) Land Reclamation Daily Landfill Cover Final Landfill Cover Landscaping lication at Agronomic Rates Other	1,681 1,523 1,523 2,0 1,5 6,0 Composted 0 0 0 0 651 0 0	1,687 1,690
2001 2002 Total Landso 2002 Amount Land App Contacts Owner	2,494 2,795 ape Waste Received (tons): 2000, 2001 & 20 2000 tons per year 2001 tons per year 2002 tons per year 2002 tons per year ts Used/Sold (cubic yards) Land Reclamation Daily Landfill Cover Final Landfill Cover Landscaping lication at Agronomic Rates Other TOTAL	1,681 1,523 2,0 2,0 1,5 6,0 Composted 0 0 0 651 0 0 651	1,687 1,690
2001 2002 Total Landso 2002 Amount Land App Contacts Owner Brickyard Dis	2,494 2,795 ape Waste Received (tons): 2000, 2001 & 20 2000 tons per year 2001 tons per year 2002 tons per year 2002 tons per year ts Used/Sold (cubic yards) Land Reclamation Daily Landfill Cover Final Landfill Cover Landscaping lication at Agronomic Rates Other	1,681 1,523 002 2,0 1,5 6,0 Composted 0 0 0 651 0 0 651 Operator City of Danville	1,687 1,690
2001 2002 Total Landso 2002 Amount Land App Contacts Owner Brickyard Dis Kenny Samet	2,494 2,795 ape Waste Received (tons): 2000, 2001 & 20 2000 tons per year 2001 tons per year 2002 tons per year 2002 tons per year ts Used/Sold (cubic yards) Land Reclamation Daily Landfill Cover Final Landfill Cover Landscaping lication at Agronomic Rates Other TOTAL	1,681 1,523 002 2,0 1,5 6,0 Composted 0 0 0 651 0 0 651 Operator City of Danville Dennis Cool	1,687 1,690
2001 2002 Total Landso 2002 Amount Land App Contacts Owner Brickyard Dis	2,494 2,795 ape Waste Received (tons): 2000, 2001 & 20 2000 tons per year 2001 tons per year 2002 tons per year 2002 tons per year Is Used/Sold (cubic yards) Land Reclamation Daily Landfill Cover Final Landfill Cover Landscaping lication at Agronomic Rates Other TOTAL	1,681 1,523 002 2,0 1,5 6,0 Composted 0 0 0 651 0 0 651 Operator City of Danville	1,687 1,690

^{**}A subsidiary of Allied Waste Industries Inc., 15880 N. Greenway-Hayden Loop, Suite 100, Scottsdale, AZ 85260 * 480-627-2700. Regional Office: 4340 Acer Grove Dr., Suite B, Springfield, IL 62707 * 217-787-6079

County	Coles	
Municipality	Charleston	
Location	6351 W. State St.	
Location 🖀	217-345-7404	
Hours of operation	Mon Fri.: 6 a.m3:	30 p.m.; Sat.: 6 a.m 11 a.m.
Wastes Accepted	Grass, Leaves, Brush	
Owner		nation Co. (ERC), Coles Co. LF*
Operator	Environmental Reclam	nation Co. (ERC), Coles Co. LF*
Facility Facts		
Identification number	0298050007	
Date/Year Open - Date/Year Closed	8-25-89 -	
Permit Expires	10-31-02	
Facility Inspected By	Illinois EPA, Champai	gn Regional Office
Permit renewal and Certificate of Closure still needed.	· · · · · ·	
Landscape Waste Received (cu. yds): 2000, 2001 & 2002		
Grass	Leaves	Brush
cu. yds.	cu. yds.	cu. yds.
2000 1,220	1,500	9,415
2001 485	728	3,882
2002 5	5	10
Total Landscape Waste Received (tons): 2000, 2001 & 2002	2	
2000 tons per year		2,097
2001 tons per year		863
2002 tons per year		4
2002 Amounts Used/Sold (cubic yards)		
	Composted	Chipped/Shredded
Land Reclamation	0	0
Daily Landfill Cover	0	0
Final Landfill Cover	0	0
Landscaping	0	20
Land Application at Agronomic Rates	0	0
·	0	0
Other	<u> </u>	<u> </u>

Owner Operator

Environmental Reclamation Co. (ERC), Coles Co. LF**

Richard Galloway P.O. Box 137

Charleston, IL 61920 **☎** 217-345-7404 Rich Galloway P.O. Box 137

Environmental Reclamation Co. (ERC), Coles Co. LF**

Charleston, IL 61920 **☎** 217-345-7404

**A subsidiary of Allied Waste Industries Inc., 15880 N. Greenway-Hayden Loop, Suite 100, Scottsdale, AZ 85260 * 480-627-2700. Regional Office: 4340 Acer Grove Dr., Suite B, Springfield, IL 62707 * 217-787-6079

Danasca	pe Recycling Center		
	County	Champaign	
	Municipality	Urbana	
	Location	1210 E. University Ave	
	Location 2	217-384-2342	
	Hours of operation	Mon Sun.: 6 a.m 10	-
	Wastes Accepted	Grass, Leaves, Mixed B	
	Owner Operator	City of Urbana, Public V	
*Maximum ar	nount received may not exceed 60,000 cu. yds.	City of Orbana, I done	works Dept.
Facility Facts	·		
	Identification number	0198270001	
	Date/Year Open - Date/Year Closed	6-22-90 -	
	Permit Expires	9-1-07	
	Facility Inspected By	Illinois EPA, Champaigr	n Regional Office
	V I V	, 10	
Landscape W	(aste Received (cu. yds): 2000, 2001 & 2002		
	Grass	Leaves	Brush
	cu. yds.	cu. yds.	cu. yds.
2000	294	12,921	1,671
2001	442	38,827	11,743
2002	796	38,769	1,513
compacted.	50% mixed material is processed into lwood m		tional 10,760 cu. yds. of incomin
compacted.	ape Waste Received (tons): 2000, 2001 & 20	02	
compacted.	ape Waste Received (tons): 2000, 2001 & 20 2000 tons per year	02	3,735
compacted.	ape Waste Received (tons): 2000, 2001 & 20 2000 tons per year 2001 tons per year	8 12	3,735 2,054
compacted.	ape Waste Received (tons): 2000, 2001 & 20 2000 tons per year	8 12	3,735
compacted. Fotal Landsc	ape Waste Received (tons): 2000, 2001 & 20 2000 tons per year 2001 tons per year	8 12	3,735 2,054
compacted. Fotal Landsc	ape Waste Received (tons): 2000, 2001 & 20 2000 tons per year 2001 tons per year 2002 tons per year	8 12	3,735 2,054
compacted. Total Landsc	ape Waste Received (tons): 2000, 2001 & 20 2000 tons per year 2001 tons per year 2002 tons per year	02 8 12 11	3,735 2,054 1,754
compacted. Total Landsc	ape Waste Received (tons): 2000, 2001 & 20 2000 tons per year 2001 tons per year 2002 tons per year is Used/Sold (cubic yards)	02 8 12 11 Composted	3,735 2,054 1,754 Chipped/Shredded
compacted. Total Landsc	2000 tons per year 2001 tons per year 2002 tons per year 2002 tons per year 2015 Sold (cubic yards) Land Reclamation	02 8 12 11 Composted 0	2,054 1,754 Chipped/Shredded
compacted. Total Landsc	ape Waste Received (tons): 2000, 2001 & 20 2000 tons per year 2001 tons per year 2002 tons per year is Used/Sold (cubic yards) Land Reclamation Daily Landfill Cover	02 8 12 11 Composted 0 800	2,054 1,754 Chipped/Shredded 0 300
compacted. Total Landsc 2002 Amount	2000 tons per year 2001 tons per year 2002 tons per year 2002 tons per year 2004 tons per year 2005 tons per year 2006 tons per year 2007 tons per year 2008 tons per year 2008 tons per year 2008 tons per year 2008 tons per year 2009 tons per year 2009 tons per year 2008 tons per year 2009 tons per year	02 8 12 11 Composted 0 800 0	Chipped/Shredded 0 300 0
compacted. Total Landsc 2002 Amount	ape Waste Received (tons): 2000, 2001 & 20 2000 tons per year 2001 tons per year 2002 tons per year ss Used/Sold (cubic yards) Land Reclamation Daily Landfill Cover Final Landfill Cover Landscaping	02 8 12 11 Composted 0 800 0 800	2,054 1,754 Chipped/Shredded 0 300 0 4,012
compacted. Total Landsc 2002 Amount	2000 tons per year 2001 tons per year 2002 tons per year 2002 tons per year 2002 tons per year 2015 Used/Sold (cubic yards) Land Reclamation Daily Landfill Cover Final Landfill Cover Landscaping lication at Agronomic Rates	02 8 12 11 Composted 0 800 0 800 0	Chipped/Shredded 0 300 0 4,012
compacted. Total Landsc 2002 Amount	ape Waste Received (tons): 2000, 2001 & 20 2000 tons per year 2001 tons per year 2002 tons per year s Used/Sold (cubic yards) Land Reclamation Daily Landfill Cover Final Landfill Cover Landscaping lication at Agronomic Rates Other	02 8 12 11 Composted 0 800 0 800 0 0 0 0	2,054 1,754 Chipped/Shredded 0 300 0 4,012 0 0
Compacted. Total Landsc 2002 Amount	ape Waste Received (tons): 2000, 2001 & 20 2000 tons per year 2001 tons per year 2002 tons per year s Used/Sold (cubic yards) Land Reclamation Daily Landfill Cover Final Landfill Cover Landscaping lication at Agronomic Rates Other	02 8 12 11 Composted 0 800 0 800 0 0 0 0	2,054 1,754 Chipped/Shredded 0 300 0 4,012 0 0
compacted. Total Landsc 2002 Amount	ape Waste Received (tons): 2000, 2001 & 20 2000 tons per year 2001 tons per year 2002 tons per year s Used/Sold (cubic yards) Land Reclamation Daily Landfill Cover Final Landfill Cover Landscaping lication at Agronomic Rates Other	02 8 12 11 Composted 0 800 0 800 0 0 0 0	2,054 1,754 Chipped/Shredded 0 300 0 4,012 0 0
Contacts Owner	ape Waste Received (tons): 2000, 2001 & 20 2000 tons per year 2001 tons per year 2002 tons per year s Used/Sold (cubic yards) Land Reclamation Daily Landfill Cover Final Landfill Cover Landscaping lication at Agronomic Rates Other TOTAL	02 Composted	Chipped/Shredded 0 300 0 4,012 0 4,312
Contacts Owner	ape Waste Received (tons): 2000, 2001 & 20 2000 tons per year 2001 tons per year 2002 tons per year s Used/Sold (cubic yards) Land Reclamation Daily Landfill Cover Final Landfill Cover Landscaping lication at Agronomic Rates Other TOTAL	02 8 12 11 Composted 0 800 0 800 0 1,600	Chipped/Shredded 0 300 0 4,012 0 4,312
Contacts Owner City of Urban	ape Waste Received (tons): 2000, 2001 & 20 2000 tons per year 2001 tons per year 2002 tons per year ss Used/Sold (cubic yards) Land Reclamation Daily Landfill Cover Final Landfill Cover Landscaping lication at Agronomic Rates Other TOTAL a, Public Works Dept.	02 8 12 11 Composted 0 800 0 800 0 1,600 Operator City of Urbana, Public W	Chipped/Shredded 0 300 0 4,012 0 4,312
Contacts City of Urban Michael J. Bru	ape Waste Received (tons): 2000, 2001 & 20 2000 tons per year 2001 tons per year 2002 tons per year s Used/Sold (cubic yards) Land Reclamation Daily Landfill Cover Final Landfill Cover Landscaping lication at Agronomic Rates Other TOTAL a, Public Works Dept. Ink Ave. 1802	02 8 12 11 Composted 0 800 0 800 0 1,600 Operator City of Urbana, Public W Michael J. Brunk	Chipped/Shredded 0 300 0 4,012 0 4,312

17-384-2393

17-384-2393

Macon County Composting Facility		
County	Macon	
Municipality	Decatur	
Location	4225 N. Bearsdale Road	
Location 2	N/A	
Hours of operation	Mon Fri. : 7:30 a.m 4:	30 p.m.; Sat.: 8 a.m noon
Wastes Accepted	Grass, Leaves, Brush	
Owner	Larry Garver	
Operator	Evans Recycling Inc.	
New operator in 2003.		
Facility Facts	1150150066	
Identification number	1150150066	
Date/Year Open - Date/Year Closed	6-15-90 -	
Permit Expires	2-1-03	
Facility Inspected By	Macon County Solid Was Champaign Regional Office	te Mgt. Dept. & Illinois EPA e
Log #2002-257 pending application to renew permit for five n	nore years.	
Landscape Waste Received (cu. yds): 2000, 2001 & 2002		
Grass	Leaves	Brush
cu. yds.	cu. yds.	cu. yds.
2000 800	1,700	16,000
2001 2,100	9,600	20,000
2002 0	0	0
Did not report in 2002, former operator went out of business.		
Total Landscape Waste Received (tons): 2000, 2001 & 200)2	
2000 tons per year	3,0	
2001 tons per year	5,7	
2002 tons per year		0
2002 Amounts Used/Sold (cubic yards)		
	Composted	Chipped/Shredded
Land Reclamation	0	0
Daily Landfill Cover	0	0
Final Landfill Cover	0	0
Landscaping	0	0
Land Application at Agronomic Rates	0	0
Other	0	0
TOTAL	0	0
TOTAL	0	0
Contacts		
Owner	Operator	
Larry Garver	Evans Recycling Inc.	
4225 N. Bearsdale Road	Rex D. Evans	
Decatur, IL 62526	1868 Midway Road	
2 217-428-1039	Murrayville, IL 62988	
	☎ 217 002 2001	

217-882-2081

Co	ounty Macon	
Municip	pality Decatur	
Loc	ation 1363 Bear Road	
Locatio	on 2 217-963-2976	
Hours of operation	ation N/A*	
Wastes Acco	epted Grass, Leaves, Brush	
0.	wner Macon County Landfi	-
-	rator Macon County Landfi	ill Corp.
*No longer accepts yard waste as of June 2001.		
Facility Facts		
Identification num	mber 1158040008	
Date/Year Open - Date/Year C	losed 3-26-90 -	
Permit Ex	pires 3-26-03	
Facility Inspecte	ed By Macon County Solid V Champaign Regional C	Waste Mgt. Dept. & Illinois EPA,
Permit allowed to expire. Certificate of Closure still nee	ded.	
Landscape Waste Received (cu. yds): 2000, 2001 & 2	2002	
Grass	Leaves	Brush
cu. yds.	cu. yds.	cu. yds.
2000 0	0	0
2001 0	0	0
2002 0	0	0
Total Landscape Waste Received (tons): 2000, 2001	& 2002	
2000 tons per	year	3,797
2001 tons per	year	729
2002 tons per	year	0
2002 Amounts Used/Sold (cubic yards)		
	Composted	Chipped/Shredded
Land Reclamation	0	0
Daily Landfill Cover	0	0
Final Landfill Cover	0	0
Landscaping	0	0
	0	0
Land Application at Agronomic Rates		
	0	0

Owner Operator

Macon County Landfill Corp.** Macon County Landfill Corp.

Jeff London Jeff London

Rural Route 8, P.O. Box 115-Hill Road Rural Route 8, P.O. Box 115-Hill Road

 Decatur, IL 62522
 Decatur, IL 62522

 ☎ 217-963-2976
 ☎ 217-963-2976

^{**}An affiliate of Onyx North America, 125 S. 84th St., Suite 200, Milwaukee, WI 53214 and a subsidiary of Vivendi Environmental, France * 414-479-7800 * Regional office: 1525 Kautz Road, Suite 1000, West Chicago, IL 60185 * 630-762-8000

Region Five: West Central Illinois

Landfills Transfer Stations Compost Facilities



Using a hydraulic "tipper" greatly reduces unloading times at Litchfield-Hillsboro Landfill. With a "tipper", a 110 cubic yard semi-trailer can be emptied in less time than a standard garbage compactor truck.

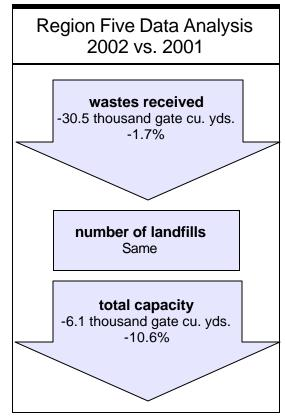
ASTES LANDFILLED IN WEST CENTRAL ILLINOIS (REGION Five) during 2002 amounted to only 3.2 percent of the state's total, the second lowest in the State, ahead of Southern Illinois.

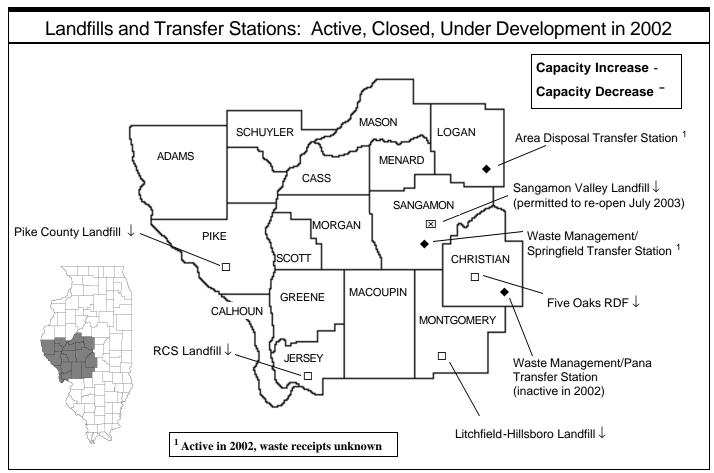
Region Five's four active landfills accepted less than 1.7 million gate cubic yards of wastes during 2002. This volume differed slightly from 2001's total wastes landfilled by 1.7 percent, or a decline of just more than 30,500 gate cubic yards.

Landfill life exceeds statewide average

As a region, West Central Illinois has the second most landfill life remaining: 29 years; Region Three (Peoria/Quad Cities) has more landfill life at 44 years. On the low end, Chicago Metropolitan Area (Region Two) has five years remaining and Region Four (East Central Illinois) has six.

Thirty miles from Springfield, in nearby Christian County, Five Oaks Recycling and Disposal Facility, Taylorville, ranked fifth in the state in available capacity. Five Oaks, along with 28th ranked Pike County Landfill, Baylis, and Litchfield-Hillsboro Landfill ranked 32nd have the potential to provide to Region Five citizens almost 30 years of landfill capacity. Litchfield-Hillsboro Landfill, Litchfield, opened a new 4.5 acre cell on May 22, 2002.





Region Five Solid Waste Statistics

Counties 17
Area (square miles) 9,408
Population (est.) 560,176

Landfill life expectancy
Years remaining 29 ◆

Landfills
Active in 2002 4
Reactivated in mid-2003 1
Open past 2003 5

Transfer Stations
Active in 2002 3

Compost facilities
Active in 2002 2

Region Five Landfill Capacity

Litchfield-Hillsboro LF New 4.5 ac. cell

opened on May 22,

2002

Sangamon Valley LF

Decrease

Reduced capacity by 3.4 million inplace cubic yards by permit

Inactive landfill distorts capacity figures

As of Jan. 1, 2003, the Region's landfills reported a total landfill capacity of 51.5 million gate cubic yards, a decline of about 10.6 percent from the year before. Capacity was reduced by 3.4 million in-place cubic yards at Sangamon Valley Landfill due to permit modifications.

Sangamon Valley Landfill has reported capacity since the site was deactivated in 1995. Considered inactive in 2002, new owners reported a certified capacity of 9.2 million gate cubic yards as of Jan. 1, 2003. The facility was never formally closed, and on Oct. 24, 2002, the Agency approved the landfill's significant modification permit.

More changes in 2003

Sangamon Valley Landfill's owners re-activated the site with Illinois EPA's approval on July 7, 2003. That was the date the operators opened Cell 1A, Area II. Average receipts might meet 500,000 gate cubic yards of waste per year upon re-opening, according to the site's owner and operator.

New cell opens at another landfill

A new 4.5 acre cell opened at Litchfield-Hillsboro Landfill, Litchfield and its capacity was added to the regional total reported on Jan. 1, 2003.

Three counties have delegation agreements

The Illinois EPA has delegated inspection authority to the Christian County Solid Waste Management Department, Montgomery County Coordinated Services Office and Sangamon County Department of Public Health.

Delegation agreements authorize these agencies to conduct many of the duties that would otherwise have to be performed by the Illinois

Landfills: Wastes Accepted 2002; Remaining Capacities Jan. 1, 2003

			Was	stes	Capa	city	Disp. Area	Close
	Municipality	County	Cu. Yds.	Rank ¹	Cu. Yds.	Rank ²	Acres	Year
Five Oaks RDF	Taylorville	Christian	841,367	20	29,188,000	5	175	2037
Litchfield-Hillsboro Landfil	I Litchfield	Montgomery	468,325	27	4,258,000	32	62	2014
Pike County Landfill •	Baylis	Pike	329,660	32	5,736,000	28	69	2021
RCS Landfil	l Jerseyville	Jersey	108,522	45	3,073,000	35	23.6	2031
IA Sangamon Valley Landfill	3 Springfield	Sangamon	0	N/A	9,244,000	20	74.42	2027
Totals			1,747,874		51,499,000			

- Two landfills accepted out-of-state wastes during 2002 totaling 56,036 gate cubic yards, or 3.2% of the region's total.
- ¹ Standing among 51 landfills that accepted wastes during 2002.
- ² Standing among 51 landfills that reported capacity as of Jan. 1, 2003.
- ³ Although inactive, permits were approved on Oct. 24, 2002, reducing capacity remaining by 3.4 million in-place cu. yds.

[◆]Total remaining capacity (from table below) divided by total wastes accepted. Tells how long the region may be served by local landfills at current disposal rates, barring capacity adjustments, until capacity is depleted.

EPA field office: investigating and enforcing suspected violations of land pollution laws and reports of open dumping, and inspecting landfills, transfer stations and compost facilities permitted through the Agency's Bureau of Land.

(Inspections also include industrial landfills, or monofills, and landfills that closed prior to 2000; these facilities are not included in this report.)

Christian and Montgomery counties each have an active landfill, whereas Sangamon County's sole landfill was inactive in 2002. It was still inspected however.

Sangamon County has an active transfer station; Montgomery County and Christian County do not. Of the three, only Sangamon County has a compost facility.

Transfer station's activity in 2002 is largely Springfield's waste

Two of Region Five's three transfer stations voluntarily reported accepting municipal waste during 2002.

In 2002, nearly one hundred percent of these transfers took place at Waste Management/Springfield reflecting the inability of Sangamon Valley Landfill to take Springfield's wastes.

Waste Management/Pana became inactive during 2002 for business reasons and took only a small amount of waste in 2002.

Transfer Stations: Wastes Handled 2002							
Municipality County Tons							
Area Disposal 1	Lincoln	Logan	0				
Waste Mgt./Pana ²	Pana	Christian	179				
Waste Mgt./Springfield	Sangamon	167,517					
Total 167,696							
1 Active in 2002, waste receipts unknown. 2 Now inactive, as of April 2002.							

Compost facilities

More than 12,000 gate tons of landscape wastes (an amount less than one percent of regional wastes landfilled) were processed through two facilities which were active in Region Five in 2002. Sangamon One allowed its composting permit to expire in 2000.

Compost Facilities: Wastes Accepted 2002							
Municipality County Tons							
Dirksen Parkway Compost	Springfield	Sangamon	11				
Quincy Compost Facility Quincy Adams 12,980							
Total			12,991				

Questions and Complaints

Illinois EPA Region Five personnel investigate reports of suspected illegal waste disposal, and inspect the region's landfills, transfer stations and compost facilities, except in **Christian**, **Montgomery and Sangamon counties**, where joint responsibility has been delegated to local authorities.

Questions or complaints concerning pollution control facilities, open dumping or other incidents should be directed to the office having jurisdiction over the site:

Illinois EPA 4500 South Sixth Street Road Springfield, IL 62706 Phone: 217-786-6892 Fax: 217-786-6357

Christian County Solid Waste Management Department 214 W. Market St. Taylorville, IL 62568 Phone: 217-287-2334

Fax: 217-287-7755

Montgomery County Coordinated Services

#1 Courthouse Square P.O. Box 122 Hillsboro, IL 62049

Phone: 217-532-9577 Fax: 217-532-9585

Sangamon County Department of Public Health

2501 N. Dirksen Parkway Springfield, IL 62702-1405

Phone: 217-535-3100 Fax: 217-535-3104

Municipal Waste Management Plans

The Solid Waste Planning and Recycling Act requires all Illinois counties and the city of Chicago to develop, adopt and implement 20-year municipal waste management plans.

Plans include programs and recommendations to achieve solid waste management goals, which typically include waste reduction, recycling, incineration and landfilling as program options.

The law requires each plan to include a program designed to recycle 15 percent of municipal wastes by the end of the third year of the program and 25 percent of municipal wastes by the end of the fifth year, depending upon the availability of markets.

Every five years each plan must identify changes in planning areas, evaluate progress in plan implementation and, if necessary, revise plan recommendations and goals. The county also has the option of updating its solid waste generation rate. The plan is then submitted to the Illinois EPA for review and comment.

Five year plan updates have been adopted by Brown, Calhoun, Cass, Christian, Greene, Logan, Macoupin, Mason, Menard, Montgomery, Morgan, Pike, Sangamon, Schuyler, and Scott Counties. Adams and Jersey counties have not.

Additionally, Sangamon County completed its ten year plan update.

Questions concerning these plans and their availability should be directed to the appropriate local administrators listed in Appendix K of this report.

Details concerning Region Five landfills, transfer stations and compost facilities follow on pages R5.5 through R5.15.

Recycling rates range from more than 1.3 to 43.8 percent, for an average rate of 24.4 percent

The Illinois EPA encourages but does not regulate recycling, and is not obligated to collect and report recycling data; it does, however, as a public service, seek this information from county recycling coordinators.

Only two recycling coordinators (out of 17 counties) in Region Five provided data for 2002.

The multi-year average for the full region, which includes recycling data reaching back to 1992, is 24.4 percent. ◆

Municipal Wastes Recycled								
County	Estimated Population	Waste Ge Tons	enerated PCD	Waste F Tons	Recycled Percent			
Adams	68,277	74,763	6.0	19,438	26.0			
Brown ¹	6,345	2,965	2.6	90	3.0			
Calhoun	4,960	2,879	3.2	36	1.3			
Cass ¹	13,223	7,245	3.0	117	1.6			
Christian	35,372	23,187	2.0	10,160	43.8			
Greene	14,573	10,904	4.1	211	1.9			
Jersey	21,832	19,921	5.0	1,188	6.0			
Logan ^{1 & 2}	31,183	20,500	3.6	5,000	24.4			
Macoupin	49,019	18,786	2.1	3,243	17.3			
Mason ¹	16,885	9,193	3.0	242	2.6			
Menard	12,345	6,485	2.9	103	1.6			
Montgomery	30,652	17,436	3.1	4,039	23.2			
Morgan	36,056	28,295	4.3	6,547	23.1			
Pike ¹	17,287	9,709	3.1	293	3.0			
Sangamon	188,951	404,081	11.7	111,311	27.5			
Schuyler ¹	7,625	4,217	3.0	112	2.7			
Scott 1	5,591	3,192	3.1	85	2.7			
Totals	560,176	663,758	6.5	162,215	24.4% ³			

¹ Has residential recycling ordinance.

² Has commercial recycling ordinance.

³ Regional average.

Five Oaks Recycling and Disposal Facility County Christian Municipality Taylorville Location 890 E. 1500 North Road Location 2 217-824-3942 Ext. 115 Hours of operation Mon.-Fri.: 7 a.m. - 3 p.m. Wastes accepted Municipal, nonhazardous special, liquids for solidification Tipping fee \$32 per ton Owner Waste Management of Illinois Inc.** Waste Management of Illinois Inc.** Operator **Facility Facts Identification number** 0218160006 13,887,700 Design capacity, airspace cu.yds. Total permitted landfill area, acres 213 Permitted disposal area, acres 175 Highest permitted elevation, feet (msl) 685 **Leachate monitoring stations** 3 Groundwater monitoring wells Methane collection system Active extraction with flare Years remaining, estimated by landfill 35 Date/year to open -- Date/year to close 12-31-78 - 2037 Mod. #31 to permit on 2-13-03, approves operation of active gas management system in Unit 6, Ph. III, Units 7-I and 7-II. Wastes Received: 2000, 2001, 2002 TOTAL WASTES ACCEPTED OUT-OF-STATE WASTES ACCEPTED gate cu. yds tons tons/day gate cu/yds. tons % of total 2000 1,047,350 317,379 1.221 3,467 0 1.051 976,615 2001 295,944 3,517 1,138 11,605 1 2002 841,367 254,960 12,580 3.812 1 981 2000 State of Origin: Illinois, Kentucky, Missouri 2001 State of Origin: Georgia, Illinois, Indiana, Kansas, Kentucky, Missouri, Wisconsin 2002 State of Origin: Georgia, Illinois, Indiana, Kansas, Kentucky, Missouri, Wisconsin Remaining Capacities: Jan. 1, 2002 and Jan. 1, 2003 2002 certified gate cu. yds. (tons) 29,830,000 (9,039,000)2003 certified gate cu. yds. (tons) 29,188,000 (8,845,000) **Audits and Inspections** Solid Waste Mgt. Fees paid in 2002 \$220,140 Last audited by Illinois EPA 10-10-00, 8-21-01 & 6-6-02 Facility inspected by Christian County Solid Waste Management Department & Illinois EPA, Springfield Regional Office **Contacts** Owner Operator Waste Management of Illinois Inc.** Waste Management of Illinois Inc.** 890 East 1500 North Road 890 East 1500 North Road

Taylorville, IL 62568 Taylorville, IL 62568

Contact: Mark Baccadutre Contact: Mark Baccadutre ☎ 217-824-3942 Ext. 115 **2**17-824-3942 Ext. 115

^{**}A subsidiary of Waste Management Inc. Midwest, 1001 Fannin, Suite 4000, Houston, TX 77002 * 713-512-6200. Regional Office: Waste Management of Illinois Inc., 720 Butterfield Road, Lombard, IL 60148 * 630-572-8800

Litchfield-Hillsboro Landfill County Montgomery Municipality Litchfield Location Route 16 East Location 2 217-324-2811 Hours of operation Mon.-Fri.: 7 a.m. - 4 p.m. Wastes accepted Municipal, nonhazardous special Tipping fee \$18.34 per ton Owner Envotech-Illinois LLC** Operator Envotech-Illinois LLC** AKA Envotech-Illinois.

Facility Facts					
Identification number	1358150007				
Design capacity, airspace cu.yds.	5,546,400				
Total permitted landfill area, acres	4.5				
Permitted disposal area, acres	62				
Highest permitted elevation, feet (msl)	723				
Leachate monitoring stations	3				
Groundwater monitoring wells	13				
Methane collection system	Gas-to-energy (Active)*				
Years remaining, estimated by landfill	9				
Date/year to open Date/year to close	1976 - 2014				

Mod. #24 to permit issued on 4-18-02 approved the design of the landfill gas collection and disposal system. Mod. #25 approved on 5-22-02, the operation for Cell 7, Phase 2A (4.5 ac.). *Permit Mod. #27 approved the active landfill gas collection and disposal system on 7-1-03.

Wastes	Received:	2000,	2001, 2002

	TOTAL WASTES ACCEPTED		— OUT-OF-STATE WASTES ACCEPT			
	gate cu. yds	tons	tons/day	gate cu/yds.	tons	% of total
2000	350,000	106,061	408	2,733	828	1
2001	399,935	121,192	466	564	171	0
2002	468,325	141,917	546	0	0	0
	0011 771 1 371				~ ^^	

2000 State of Origin: Illinois, Missouri 2001 State of Origin: Illinois, Missouri 2002 State of Origin: Illinois only

Remaining Capacities: Jan. 1, 2002 and Jan. 1, 2003

2002 certified gate cu. yds. (tons)	4,726,000	(1,432,000)
2003 certified gate cu. yds. (tons)	4,258,000	(1,290,000)

Audits and Inspections

Solid Waste Mgt. Fees paid in 2002	\$149,617
Last audited by Illinois EPA	9-26-00, 8-22-01 & 8-13-02
Facility inspected by	Montgomery County Health Department & Illinois EPA.

Facility inspected by Montgomery County Health Department & Illinois EPA Springfield Regional Office

Contacts

Owner Operator

Envotech-Illinois LLC**

2782 Landfill Trail, P.O. Box 97

Litchfield, IL 62056

Envotech-Illinois LLC**

2782 Landfill Trail, P.O. Box 97

Litchfield, IL 62056

Contact: Tim Curry

Contact: Tim Johnson

217-324-2811

217-324-2811

**A subsidiary of Allied Waste Industries Inc., 15880 N. Greenway-Hayden Loop, Suite 100, Scottsdale, AZ 85260 * 480-627-2700. Regional Office: 12976 St. Charles Rock Road, Bridgeton, MO 63044 * 314-739-5099

Pike Co	unty Landfill							
			County	Pike				
		Munio	cipality	Baylis				
		L	ocation	Rural Route 1				
		Loca	tion 🕿	217-833-2732				
		Hours of op	eration	MonFri.: 7	a.m 3 p	.m.		
		Wastes ac	ccepted	Municipal, no	nhazardo	ous special		
		ing fee	\$34 per cubic	yard				
Owner Pike County Landfill Inc.**								
		O _l	perator	Pike County I	andfill Iı	nc.**		
				y Facts				
	Design (Identification n capacity, airspace		1498160001 6,000,000				
		nitted landfill area		77				
		itted disposal area		69				
		itted elevation, fee		836				
		hate monitoring s		5				
		nate momtoring s dwater monitorin		11				
		ethane collection		Yes				
		ing, estimated by l		17				
				12-31-75 - 20	21			
	Date/year to 0	open Date/year t	to close	12-31-73 - 20.	21			
		Wastes 1	Received	: 2000, 2001	, 2002			
	TOTAL V	VASTES ACCEPT	ED	0	UT-OF-	STATE WASTE	S ACCEPT	ED
	gate cu. yds	tons	tons/da	y gate	cu/yds.	tons	%	of total
2000	326,155	98,835	380	35	5,083	10,631		11
2001	319,498	96,818	372	18	3,628	5,645		6
2002	329,660	99,897	384	43	3,456	13,168		13
	f Origin: Illinois, Iow		ska 2001	State of Origin	: Illinois	, Iowa, Missouri,	Nebraska	2002 State
of Origin: III	linois, Iowa, Missouri	emaining Capa	cities: Is	n 1 2002 a	nd Ian	1 2003		
		tified gate cu. yds		,	47,000	,	(2,196,000)	
				·				
	2003 cer	tified gate cu. yds	. (tons)	5,7	36,000		(1,738,000)	<u> </u>
		A	udits and	Inspections				
	Solid Was	te Mgt. Fees paid		\$98,686				
		st audited by Illino		6-13-00, 6-12	-01 & 4-1	18-02		
		Facility inspe	cted by	Illinois EPA, S	Springfiel	d Regional Office	e	
0				Onemater				
Owner	Landfill Inc **			Operator	ndfill I-	a **		
Pike County P.O. Box 90'	Landfill Inc.**			Pike County La P.O. Box 9071	anullii ine	υ. · ·		
1.O. DOX 90	/ I :1.612.0071				12 0071			

Peoria, IL 61612-9071 Contact: Ron L. Edwards

2 309-676-4893

Peoria, IL 61612-9071 Contact: Ron L. Edwards

2 309-676-4893

^{**}A separately incorporated affiliate of Peoria Disposal Co.

RCS I						
	Landfill					
		Cour	nty Je	rsey		
		Municipal	ity Je	rseyville		
		Locati	ion 13	36 W. Crystal Lake Roa	d	
		Location	2 61	8-498-2024		
		Hours of operati	ion M	onFri.: 7 a.m 5 p.m.		
		Wastes accep	ted M	unicipal, nonhazardous s	pecial	
		Tipping	fee \$3	5 per ton		
		Owi	ner RO	CS Inc.**		
		Opera	tor RO	CS Inc.**		
]	Facility F	acts		
		Identification numb	ber 08	30250012		
	Design o	capacity, airspace cu.y	ds. 2,	526,239		
		nitted landfill area, ac		0.6		
	Perm	itted disposal area, ac	res 23	.6		
	Highest permi	itted elevation, feet (m	isl) 66	2		
	Leac	hate monitoring statio	ons 2			
	Groun	dwater monitoring we	ells 9			
	M	ethane collection syst	em No	one		
	Years remaini	ng, estimated by land	fill 28			
	Date/year to o	pen Date/year to clo	ose 1-	31-95 - 2031		
		Wastes Rec	eived: 2	000, 2001, 2002		
	TOTAL W	VASTES ACCEPTED		—OUT-OF-STA	TE WASTES A	CCEDEED
	_					
	gate cu. yds	tons t	ons/day	gate cu/yds.	tons	% of total
2000	gate cu. yds 47,416	tons t	ons/day 55			
2000 2001				gate cu/yds.	tons	% of total
2001	47,416	14,368	55	gate cu/yds.	tons 0	% of total
2001 2002	47,416 82,331 108,522	14,368 24,949 32,885	55 96 126	gate cu/yds. 0 0 0	tons 0 0 0	% of total 0 0
2001 2002	47,416 82,331 108,522 e of Origin: Illinois only	14,368 24,949 32,885 2001 State of Origin	55 96 126 n: Illinois o	gate cu/yds. 0 0 0	tons 0 0 0 gin: Illinois only	% of total 0 0
2001 2002	47,416 82,331 108,522 e of Origin: Illinois only	14,368 24,949 32,885 2001 State of Origin	55 96 126 n: Illinois c	gate cu/yds. 0 0 0 only 2002 State of Ori	tons 0 0 0 gin: Illinois only 2003	% of total 0 0
2001 2002	47,416 82,331 108,522 e of Origin: Illinois only R 2002 cer	14,368 24,949 32,885 2001 State of Originemaining Capacities tified gate cu. yds. (to	55 96 126 n: Illinois c es: Jan.	gate cu/yds. 0 0 0 0 nly 2002 State of Ori 1, 2002 and Jan. 1, 3,194,000	tons 0 0 0 gin: Illinois only 2003	% of total 0 0 0 0
2001 2002	47,416 82,331 108,522 e of Origin: Illinois only R 2002 cer	14,368 24,949 32,885 2001 State of Origin emaining Capacitie	55 96 126 n: Illinois c es: Jan.	9 0 0 0 nly 2002 State of Ori 1, 2002 and Jan. 1,	tons 0 0 0 gin: Illinois only 2003	% of total 0 0 0
2001 2002	47,416 82,331 108,522 e of Origin: Illinois only R 2002 cer	14,368 24,949 32,885 2001 State of Originemaining Capacitic tified gate cu. yds. (togething the cut of the cut	55 96 126 i: Illinois o es: Jan. ns)	gate cu/yds. 0 0 0 0 nly 2002 State of Ori 1, 2002 and Jan. 1, 3,194,000	tons 0 0 0 gin: Illinois only 2003	% of total 0 0 0 0
2001 2002	47,416 82,331 108,522 e of Origin: Illinois only R 2002 cer 2003 cer	14,368 24,949 32,885 2001 State of Originemaining Capacitic tified gate cu. yds. (togething the cut of the cut	55 96 126 n: Illinois ces: Jan. ns) ns)	gate cu/yds. 0 0 0 0 nly 2002 State of Ori 1, 2002 and Jan. 1, 3,194,000 3,073,000	tons 0 0 0 gin: Illinois only 2003	% of total 0 0 0 0
2001 2002	47,416 82,331 108,522 e of Origin: Illinois only R 2002 cer 2003 cer	14,368 24,949 32,885 2001 State of Originemaining Capacition tified gate cu. yds. (to the state of the state	55 96 126 n: Illinois ces: Jan. ns) ns) cs and In 002 \$6	gate cu/yds. 0 0 0 0 1, 2002 State of Ori 1, 2002 and Jan. 1, 3,194,000 3,073,000	tons 0 0 0 gin: Illinois only 2003	% of total 0 0 0 0
2001 2002	47,416 82,331 108,522 e of Origin: Illinois only R 2002 cer 2003 cer	14,368 24,949 32,885 2001 State of Origin emaining Capacitic etified gate cu. yds. (to tified gate cu. yds. (to the Audit te Mgt. Fees paid in 20	55 96 126 n: Illinois ces: Jan. ns) ns) 25 and In 26 QPA 6-	gate cu/yds. 0 0 0 0 1, 2002 State of Ori 1, 2002 and Jan. 1, 3,194,000 3,073,000 spections	tons 0 0 0 gin: Illinois only 2003 (9	% of total 0 0 0 0
2001 2002 2000 State	47,416 82,331 108,522 e of Origin: Illinois only R 2002 cer 2003 cer	14,368 24,949 32,885 2001 State of Originemaining Capacition tified gate cu. yds. (together tified gate cu. yds. (together tified gate cu. yds.) Audited Mgt. Fees paid in 20 st audited by Illinois Facility inspected	55 96 126 n: Illinois ces: Jan. ns) ns) S and In 002 \$0 CPA 6- by Ill	gate cu/yds. 0 0 0 1, 2002 State of Ori 1, 2002 and Jan. 1, 3,194,000 3,073,000 spections 1,00 20-00, 6-19-01 & 4-25-0 inois EPA, Springfield R	tons 0 0 0 gin: Illinois only 2003 (9	% of total 0 0 0 0
2001 2002 2000 State	47,416 82,331 108,522 e of Origin: Illinois only R 2002 cer 2003 cer Solid Was	14,368 24,949 32,885 2001 State of Originemaining Capacition tified gate cu. yds. (together tified gate cu. yds. (together tified gate cu. yds.) Audited Mgt. Fees paid in 20 st audited by Illinois Facility inspected	55 96 126 128: Illinois ces: Jan. ns) ns) cs and In 002 \$0 CPA 6- by Ill Contac	gate cu/yds. 0 0 0 0 1, 2002 State of Ori 1, 2002 and Jan. 1, 3,194,000 3,073,000 spections 1,00 20-00, 6-19-01 & 4-25-0 inois EPA, Springfield R	tons 0 0 0 gin: Illinois only 2003 (9	% of total 0 0 0 0
2001 2002 2000 State	47,416 82,331 108,522 e of Origin: Illinois only R 2002 cer 2003 cer Solid Was Late	14,368 24,949 32,885 2001 State of Originemaining Capacition tified gate cu. yds. (together tified gate cu. yds. (together tified gate cu. yds.) Audited Mgt. Fees paid in 20 st audited by Illinois Facility inspected	55 96 126 126 128: Illinois coes: Jan. ns) ns) 28 and In 2002 \$0 2PA 6- by Ill Contact Op	gate cu/yds. 0 0 0 0 1, 2002 State of Ori 1, 2002 and Jan. 1, 3,194,000 3,073,000 spections 0.00 20-00, 6-19-01 & 4-25-0 inois EPA, Springfield R	tons 0 0 0 gin: Illinois only 2003 (9	% of total 0 0 0 0
2001 2002 2000 State Fees were Owner RCS Inc.	47,416 82,331 108,522 e of Origin: Illinois only R 2002 cer 2003 cer Solid Was La:	14,368 24,949 32,885 2001 State of Originemaining Capacition tified gate cu. yds. (together tified gate cu. yds. (together tified gate cu. yds.) Audited Mgt. Fees paid in 20 st audited by Illinois Facility inspected	55 96 126 126 1: Illinois ces: Jan. ns) ns) cs and In 002 \$0 CPA 6- by Ill Contact Op RC	gate cu/yds. 0 0 0 1, 2002 State of Ori 1, 2002 and Jan. 1, 3,194,000 3,073,000 spections 20-00, 6-19-01 & 4-25-0 inois EPA, Springfield R ets erator S Inc.**	tons 0 0 0 gin: Illinois only 2003 (9 (9	% of total 0 0 0 0
Pees were Owner RCS Inc.: 1336 W.	47,416 82,331 108,522 e of Origin: Illinois only R 2002 cer 2003 cer Solid Was Last e over paid at one time, a	14,368 24,949 32,885 2001 State of Originemaining Capacition tified gate cu. yds. (together tified gate cu. yds. (together tified gate cu. yds.) Audited Mgt. Fees paid in 20 st audited by Illinois Facility inspected	55 96 126 126 n: Illinois ces: Jan. ns) ns) Cs and In 002 \$0 CPA 6- by Ill Contac Op RC 133	gate cu/yds. 0 0 0 1, 2002 State of Ori 1, 2002 and Jan. 1, 3,194,000 3,073,000 spections 20-00, 6-19-01 & 4-25-0 inois EPA, Springfield R ets erator S Inc.** 6 W. Crystal Lake Road	tons 0 0 0 gin: Illinois only 2003 (9 (9	% of total 0 0 0 0
2001 2002 2000 State Fees were Owner RCS Inc.* 1336 W. (Jerseyvill	47,416 82,331 108,522 e of Origin: Illinois only R 2002 cer 2003 cer Solid Was La: e over paid at one time, a	14,368 24,949 32,885 2001 State of Originemaining Capacition tified gate cu. yds. (together tified gate cu. yds. (together tified gate cu. yds.) Audited Mgt. Fees paid in 20 st audited by Illinois Facility inspected	55 96 126 126 1: Illinois ces: Jan. ns) ns) CS and In 002 \$0 CPA 6- by Ill Contact Op RC 133 Jers	gate cu/yds. 0 0 0 1, 2002 State of Ori 1, 2002 and Jan. 1, 3,194,000 3,073,000 spections 20-00, 6-19-01 & 4-25-0 inois EPA, Springfield R ets erator S Inc.** 6 W. Crystal Lake Road seyville, IL 62052	tons 0 0 0 gin: Illinois only 2003 (9 (9	% of total 0 0 0 0
Fees were Owner RCS Inc.' 1336 W. Gerseyvill	47,416 82,331 108,522 e of Origin: Illinois only R 2002 cer 2003 cer Solid Was Late e over paid at one time, a *** Crystal Lake Road e, IL 62052 Jay Ross	14,368 24,949 32,885 2001 State of Originemaining Capacition tified gate cu. yds. (together tified gate cu. yds. (together tified gate cu. yds.) Audited Mgt. Fees paid in 20 st audited by Illinois Facility inspected	55 96 126 126 128: Illinois ces: Jan. ns) ns) CS and In 002 \$0 CPA 6- by Ill Contact Op RC 133 Jers Cot	gate cu/yds. 0 0 0 1, 2002 State of Ori 1, 2002 and Jan. 1, 3,194,000 3,073,000 spections 20-00, 6-19-01 & 4-25-0 inois EPA, Springfield R ets erator S Inc.** 6 W. Crystal Lake Road	tons 0 0 0 gin: Illinois only 2003 (9 (9	% of total 0 0 0 0

**A subsidiary of Allied Waste Industries Inc., 15880 N. Greenway-Hayden Loop, Suite 100, Scottsdale, AZ 85260 * 480-627-2700. Regional Office: 12976 St. Charles Rock Road, Bridgeton, MO 63044 * 314-739-5099

Sangamon Valley Landfill (Inactive)* County Sangamon Municipality Springfield Location 2565 Sand Hill Road Location 2 217-528-9256 Hours of operation Mon. - Fri.: 7 a.m. - 4 p.m.; Sat.: 7 a.m. - noon Wastes accepted Municipal, nonhazardous special Tipping fee N/A Owner Sangamon Valley Landfill Inc.** Sangamon Valley Landfill Inc.** Operator *Permitted to re-open July 7, 2003. **Facility Facts Identification number** 1678220037 Design capacity, airspace cu.yds. 1,405,222 (Area I) + 5,135,625 (Area II) Total permitted landfill area, acres 198.24 Permitted disposal area, acres 24.1 (Area I) + 50.31 (Area II) = 74.42**Highest permitted elevation, feet (msl)** 668 (Area I); 654 (Area II) Leachate monitoring stations 4 **Groundwater monitoring wells** 34 Methane collection system Gas-to-energy Years remaining, estimated by landfill Date/year to open -- Date/year to close 3-12-81 - 2027 Permit 2000-131-LFM approved 10-24-02 reduced capacity remaining to 9.2 million gate cu. yds. Permit Mod. #4 issued 7-7-03 allowed Cell 1A, Area II to operate. Wastes Received: 2000, 2001, 2002 TOTAL WASTES ACCEPTED OUT-OF-STATE WASTES ACCEPTED gate cu/yds. % of total gate cu. yds tons tons/day tons 2000 0 0 0 0 0 0 2001 0 0 0 0 0 0 2002 0 0 0 0 0 2000 State of Origin: N/A 2001 State of Origin: N/A 2002 State of Origin: N/A Remaining Capacities: Jan. 1, 2002 and Jan. 1, 2003 2002 certified gate cu. yds. (tons) 12,618,000 (3,824,000)2003 certified gate cu. yds. (tons) 9.244.000 Reduced capacity of almost 3.4 million cu. yds. due to permit modification which reduces the lateral waste disposal boundary (Area II yet to be constructed). **Audits and Inspections** Solid Waste Mgt. Fees paid in 2002 \$0 Last audited by Illinois EPA None Facility inspected by Sangamon County Department of Public Health & Illinois EPA, Springfield Regional Office **Contacts** Owner Operator Sangamon Valley Landfill Inc.** Sangamon Valley Landfill Inc.** 4340 Acer Grove Dr., Suite B 2565 Sand Hill Road Springfield, IL 62707

Springfield, IL 62707 Contact: Paul Howe Contact: Bryan Deming

217-787-6079 217-522-7797

^{**}A subsidiary of Allied Waste Industries Inc., 15880 N. Greenway-Hayden Loop, Suite 100, Scottsdale, AZ 85260 * 480-627-2700. Regional Office: 4340 Acer Grove Dr., Suite B, Springfield, IL 62707 * 217-787-6079

Area Disposal Transfer Station (Active) County Logan Municipality Lincoln Location 835 1575th St. Location 2 217-735-5881 Hours of operation Mon. - Fri.: 8 a.m. - 5 p.m. Wastes accepted Municipal, recyclables Tipping fee N/A Owner Area Disposal Co.** Operator Area Disposal Co.** **Facility Facts Identification number** 1078160001 Opened, year 1982 Facility acreage 15-20

Wastes Received: 2000, 2001, 2002

	Tons per year	Tons per day (average)
2000	0	0
2001	0	0
2002	0	0
Active but	wasta receints are unknown	

Inspections

Facility inspected by Illinois EPA, Springfield Regional Office

Contacts

Owner Operator

Area Disposal Co.** Area Disposal Co.** Ron Edwards Ron Edwards P.O. Box 9071 P.O. Box 9071 Peoria, IL 61612-9071 Peoria, IL 61612-9071

2 309-676-4893 **2** 309-676-4893

^{**}A subsidiary of Coulter Companies, P.O. Box 9071, Peoria, IL 61612-9071 * 309-676-4893

	County	Christian
	Municipality	Pana
	Location	500 N. Hickory
	Location 🖀	217-562-4011
	Hours of operation	N/A
	Wastes accepted	Municipal
	Tipping fee	N/A
	Owner	Waste Management of Illinois Inc.**
	Operator	Waste Management of Illinois Inc.**
*Now inactive as of April 20	002.	
	Facili	ity Facts
	Identification number	0218100002
	Opened, year	1978
	Facility acreage	2
	Wastes Received	1: 2000, 2001, 2002
To	ons per year	Tons per day (average)
2000	1,076	5
2001	1,102	18
2002	179	14
	Insp	ections
	Facility inspected by	Illinois EPA, Springfield Regional Office & Christian County Solid Waste Management Department
		Solid waste Management Department
	Co	ntacts
Owner	Co	ž i
		ntacts
Waste Management of Illino		ntacts Operator
Waste Management of Illino Mark Baccadutre		ntacts Operator Waste Management of Illinois Inc.**
Owner Waste Management of Illino Mark Baccadutre 890 E. 1500 N. Road Taylorville, IL 62568		ntacts Operator Waste Management of Illinois Inc.** Mark Baccadutre

^{**}A subsidiary of Waste Management Inc. Midwest, 1001 Fannin, Suite 4000, Houston, TX 77002 * 713-512-6200. Address given above is for Five Oaks Recycling & Disposal Facility.

Waste Management/Springfield Transfer Station (Active) County Sangamon Municipality Springfield 3000 E. Ash St. Location Location 2 217-523-5497 Hours of operation Mon. - Fri.: 7 a.m. - 3 p.m.; Sat.: 8 a.m. - 11 a.m. Wastes accepted Municipal, recyclables, solid waste Tipping fee \$42/ton Owner Waste Management of Illinois Inc.** Operator Waste Management of Illinois Inc.** **Facility Facts Identification number** 1671200127 Opened, year 1980 Facility acreage 3.6 Wastes Received: 2000, 2001, 2002 Tons per year Tons per day (average) 2000 0 2001 0 0 167,517 2002 500 Waste receipts not voluntarily reported in 2000 & 2001. **Inspections** Facility inspected by Illinois EPA, Springfield Regional Office & Sangamon County

Facility inspected by Illinois EPA, Springfield Regional Office & Sangamon County
Department of Public Health

Contacts

Operator

Waste Management of Illinois Inc.**	Waste Management of Illinois Inc.**
Roy Whittinghill	Roy Whittinghill
3000 E. Ash St.	3000 E. Ash St.

 Springfield, IL 62703
 Springfield, IL 62703

 ☎ 217-523-5498 Ext. 102
 ☎ 217-523-5498 Ext. 102

Owner

^{**}A subsidiary of Waste Management Inc. Midwest, 1001 Fannin, Suite 4000, Houston, TX 77002 * 713-512-6200. Regional Office: Waste Management of Illinois Inc., 720 Butterfield Road, Lombard, IL 60148 * 630-572-8800

	County	Sangamon	
	Municipality	Springfield	
	Location	2901 S. Dirksen Parkway	
	Location 🖀	N/A	
	Hours of operation	N/A	
	Wastes Accepted	Grass, Leaves, Brush	
	Owner	Secretary of State, Physica	l Services
	Operator	Secretary of State, Physica	l Services
Facility Facts			
	Identification number	1671200110	
	Date/Year Open - Date/Year Closed	6-22-90 -	
	Permit Expires	1-11-04	
	Facility Inspected By	Sangamon County Dept. of Springfield Regional Office	of Public Health & Illinois EPA,
Landscape W	Taste Received (cu. yds): 2000, 2001 & 2002		
	Grass	Leaves	Brush
	cu. yds.	cu. yds.	cu. yds.
2000	16	17	7
2001	15	20	9
Total Landsc	ape Waste Received (tons): 2000, 2001 & 200	02	
	2000 tons per year		11
	2001 tons per year		11
	2002 tons per year		11
2002 Amount	s Used/Sold (cubic yards)		
		Composted	Chipped/Shredded
	Land Reclamation	0	0
	Daily Landfill Cover	0	0
	Final Landfill Cover	0	0
	Landscaping	32	0
Land Appl	lication at Agronomic Rates	0	0
	Other	0	0
	TOTAL	32	0
Contacts			
Owner		Operator	
Secretary of St	tate, Physical Services	Secretary of State, Physical	Services
Dave Rusciole		Dave Rusciolelli	20111000
	owlett Building	2901 S. Dirksen Parkway	
	_		
Springfield, IL	02/30	Springfield, IL 62702	

217-782-6530

217-782-6530

·	Quincy Compost Facility (Active, Nov	v closed)	
Location	County	Adams	
Location		Quincy	
Hours of operation N/A Wastes Accepted Grass, Leaves, Brush Owner Oity of Quincy		200 E. Lock & Dam Ro	oad
Wastes Accepted Orner	Location 🖀	217-228-4555	
Owner Operator	Hours of operation	N/A	
City of Quincy	Wastes Accepted	Grass, Leaves, Brush	
	Owner	City of Quincy	
Identification number 0010650038	Operator	City of Quincy	
Identification number 0010650038	Facility Facts		
Permit Expires 9-24-03		0010650038	
Facility Inspected By	Date/Year Open - Date/Year Closed	2-27-90 - 7-30-03	
Certificate of Closure issued on 7-30-03. Candscape Waste Received (cu. yds): 2000, 2001 & 2002 Cu. yds. Cu. yds.	Permit Expires	9-24-03	
Caras Caras Cu. yds. Cu.	Facility Inspected By	llinois EPA, Springfield	l Regional Office
Grass cu, yds. Leaves cu, yds. Brush cu, yds. 2000 2,745 6,380 0 2001 2,485 6,867 70,000 2002 2,873 6,656 70,000 Estimated volumes; No scale is available to weigh. Amounts dropped off by public is also estimated. Total Landscape Waste Received (tons): 2000, 2001 & 2002 2000 tons per year 2,374 2001 tons per year 13,022 2002 tons per year 12,980 Data was incorrect in 2001 annual report, now corrected. 2002 Amounts Used/Sold (cubic yards) Composted Chipped/Shredded Land Reclamation 0 0 Daily Landfill Cover 0 0 Obiq 0 Land Reclamation 0 0 Land Reclamation 0 0 Composited Chipped/Shredded Land Application at Agronomic Rates 0 0 Other 0 0 <td>Certificate of Closure issued on 7-30-03.</td> <td></td> <td></td>	Certificate of Closure issued on 7-30-03.		
cu. yds. cu. yds. cu. yds. 2000 2,745 6,380 0 2001 2,485 6,867 70,000 2002 2,873 6,656 70,000 Estimated volumes; No scale is available to weigh. Amounts dropped off by public is also estimated. Total Landscape Waste Received (tons): 2000, 2001 & 2002 2000 tons per year 2,374 2001 tons per year 13,022 2002 dons per year 12,980 Data was incorrect in 2001 annual report, now corrected. Composted Chipped/Shredded Land Reclamation 0 0 Daily Landfill Cover 0 0 Composted Chipped/Shredded Land Reclamation 0 0 Land Reclamation 0 0 Landscaping 1,000 2,000 Land Application at Agronomic Rates 0 0 Other 0 10,000 Contacts			

730 Maine St., Suite 215 200 E. Lock & Dam Road Quincy, IL 62301 Quincy, IL 62301 **2**17-228-4555 **2**17-228-4555

Sangamon One (Closed)		
County	Sangamon	
Municipality	Springfield	
Location	Rural Route 4, Recreation I	Drive
Location 2	N/A	
Hours of operation	N/A	
Wastes Accepted		ermit required)
Owner	City of Springfield	
Operator	City of Springfield	
Facility Facts		
Identification number	1671200134	
Date/Year Open - Date/Year Closed	8-7-91 - 10-19-01	
Permit Expires	Expired	
Facility Inspected By	Sangamon County Dept. of	Public Health & Illinois EPA,
	Springfield Regional Office	
Certificate of Closure issued 10-19-01.		
Landscape Waste Received (cu. yds): 2000, 2001 & 2002		
Grass	Leaves	Brush
cu. yds.	cu. yds.	cu. yds.
2000 0	0	35,000
2001 0 2002 0	0 0	0
		50
Total Landscape Waste Received (tons): 2000, 2001 & 20 2000 tons per year 2001 tons per year 2002 tons per year	5,25	50 0 0
2000 tons per year 2001 tons per year 2002 tons per year		0
2000 tons per year 2001 tons per year		0
2000 tons per year 2001 tons per year 2002 tons per year	5,25	0
2000 tons per year 2001 tons per year 2002 tons per year 2002 Amounts Used/Sold (cubic yards)	5,25 Composted	0 0 Chipped/Shredded
2000 tons per year 2001 tons per year 2002 tons per year 2002 Amounts Used/Sold (cubic yards) Land Reclamation	Composted 0	O O O O O O O O O O O O O O O O O O O
2000 tons per year 2001 tons per year 2002 tons per year 2002 Amounts Used/Sold (cubic yards) Land Reclamation Daily Landfill Cover	Composted 0 0	O O O O O O O O O O O O O O O O O O O
2000 tons per year 2001 tons per year 2002 tons per year 2002 Amounts Used/Sold (cubic yards) Land Reclamation Daily Landfill Cover Final Landfill Cover	5,25 Composted 0 0 0	Chipped/Shredded 0 0 0
2000 tons per year 2001 tons per year 2002 tons per year 2002 Amounts Used/Sold (cubic yards) Land Reclamation Daily Landfill Cover Final Landfill Cover Landscaping	Composted 0 0 0 0	0 0 Chipped/Shredded 0 0 0
2000 tons per year 2001 tons per year 2002 tons per year 2002 Amounts Used/Sold (cubic yards) Land Reclamation Daily Landfill Cover Final Landfill Cover Landscaping Land Application at Agronomic Rates	5,25 Composted 0 0 0 0 0	0 0 Chipped/Shredded 0 0 0
2000 tons per year 2001 tons per year 2002 tons per year 2002 Amounts Used/Sold (cubic yards) Land Reclamation Daily Landfill Cover Final Landfill Cover Landscaping Land Application at Agronomic Rates Other	5,25 Composted 0 0 0 0 0 0 0	0 0 Chipped/Shredded 0 0 0
2000 tons per year 2001 tons per year 2002 tons per year 2002 Amounts Used/Sold (cubic yards) Land Reclamation Daily Landfill Cover Final Landfill Cover Landscaping Land Application at Agronomic Rates Other TOTAL	5,25 Composted 0 0 0 0 0 0 0 0	0 0 Chipped/Shredded 0 0 0
2000 tons per year 2001 tons per year 2002 tons per year 2002 Amounts Used/Sold (cubic yards) Land Reclamation Daily Landfill Cover Final Landfill Cover Landscaping Land Application at Agronomic Rates Other TOTAL	5,25 Composted 0 0 0 0 0 0 0	0 0 Chipped/Shredded 0 0 0
2000 tons per year 2001 tons per year 2002 tons per year 2002 Amounts Used/Sold (cubic yards) Land Reclamation Daily Landfill Cover Final Landfill Cover Landscaping Land Application at Agronomic Rates Other TOTAL Contacts Owner City of Springfield	Composted 0 0 0 0 0 0 0 O O O O Composted O Composted	0 0 Chipped/Shredded 0 0 0
2000 tons per year 2001 tons per year 2002 tons per year 2002 Amounts Used/Sold (cubic yards) Land Reclamation Daily Landfill Cover Final Landfill Cover Landscaping Land Application at Agronomic Rates Other TOTAL Contacts Owner City of Springfield Wynne Coplea	Composted 0 0 0 0 0 0 0 0 O O O O O O O O O Wynne Coplea	0 0 Chipped/Shredded 0 0 0
2000 tons per year 2001 tons per year 2002 tons per year 2002 Amounts Used/Sold (cubic yards) Land Reclamation Daily Landfill Cover Final Landfill Cover Landscaping Land Application at Agronomic Rates Other TOTAL Contacts Owner City of Springfield Wynne Coplea Municipal Center West	Composted 0 0 0 0 0 0 0 O O O O O O O Mo O O O Mo O O Mo O O Mo O O Mo O O O Mo O O O O	0 0 Chipped/Shredded 0 0 0
2000 tons per year 2001 tons per year 2002 tons per year 2002 Amounts Used/Sold (cubic yards) Land Reclamation Daily Landfill Cover Final Landfill Cover Landscaping Land Application at Agronomic Rates Other TOTAL Contacts Owner City of Springfield Wynne Coplea	Composted 0 0 0 0 0 0 0 0 O O O O O O O O O Wynne Coplea	0 0 Chipped/Shredded 0 0 0

Region Six: Metropolitan East St. Louis

Landfills Transfer Stations Compost Facilities



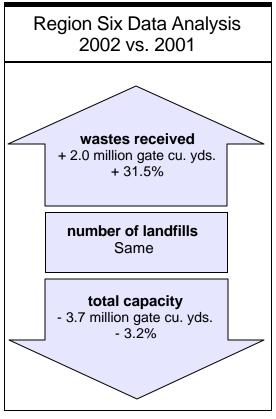
Handling waste is an equipment intensive operation. This view shows just some of the equipment necessary to get the trash from your curb into a cell at the landfill.

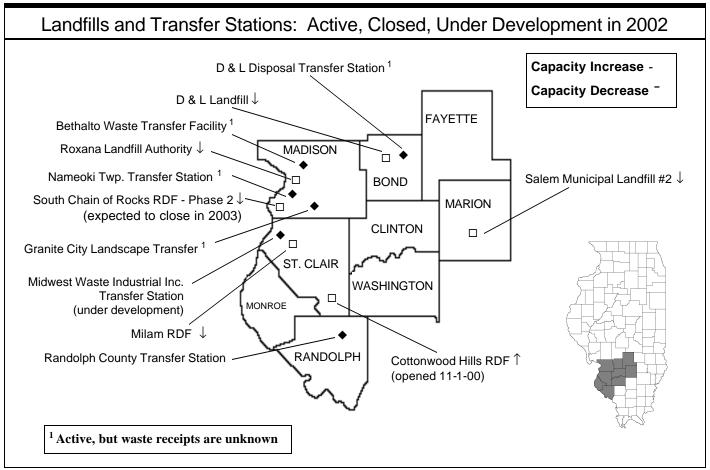
HREE YEARS AGO, ON JAN. 1, 2000, REGION SIX landfills reported a total capacity explosion of 159.3 percent over the previous year, because of the opening of Cottonwood Hills Recycling and Disposal Facility, Marissa. The available capacity of 130.6 million gate cubic yards was the highest capacity increase of any region recorded at the beginning of 2001.

On Jan. 1, 2003, the capacity dropped just 3.2 percent, in the amount of 3.7 million gate cubic yards from the previous year.

The 82.7 million gate cubic yards reported on Jan. 1, 2003 by Cottonwood Hills RDF, Marissa is 73.6 percent of the landfill capacity available in the Region. On the lower end, South Chain of Rocks RDF-Phase 2, is nearing closure, but is not closed yet.

During 2002, the six Metropolitan East St. Louis facilities received 14.9 percent of solid wastes landfilled statewide, but the amount disposed in 2002 increased 31.5 percent from the previous year. Almost 8.2 million gate cubic yards of wastes were landfilled in the Metropolitan East St. Louis area in 2002. Figures differed by two million gate cubic yards year to year, raising the figure 31.5 percent.





Region Six Solid Waste Statistics

Counties 9
Area (square miles) 5,061
Population (est.) 714,289

Landfill life expectancy
Years remaining 14 ◆

Landfills
New in 2000 1
Active in 2002 6
Open past 2002 6

Transfer Stations
Active in 2002 5
Under Devlpmt. in 2002 1

Compost facilities
Active in 2002 7
Inactive in 2002 2

New landfill opened in St. Clair County in 2000

The Region's capacity received an enormous boost when Cottonwood Hills Recycling and Disposal Facility (RDF), near Marissa, began accepting wastes, and became number two in the state in terms of capacity. The facility occupies a total area of 437 acres and has a permitted disposal area of 206 acres, and a design airspace capacity of 39.3 million cubic yards. Airspace is the area that will be filled by wastes, by daily cover (soil or alternative materials spread atop the wastes at the end of each working day) and, finally, by the landfill's final clay and topsoil cap.

Expansion permits pending

Roxana Landfill Authority, Roxana, submitted in February 2003 a permit application for horizontal and vertical expansion. This effort is still under Agency review. New cells have opened in 2002-2003.

Owners of Milam RDF, East St. Louis, report an additional 4.75 million cubic yards expansion proposal, pending Illinois EPA approval expected in Fall of 2003.

Greater than half of wastes came from out of state

Salem Municipal Landfill #2 was the only active facility in the region that did not accept out-of-state wastes. Of total wastes accepted in Region Six, 4.1 million cubic yards, or 50.8 percent, originated elsewhere, indicating the region's close proximity to the Missouri border and the city of St. Louis.

Landfills: Wastes Accepted 2002; Remaining Capacities Jan. 1, 2003

			Was	tes	Capa	city	Disp. Area	Close
	Municipality	County	Cu. Yds.	Rank	Cu. Yds.	Rank 2	Acres	Year
Cottonwood Hills RDF ◆ 3	Marissa	St. Clair	1,035,802	13	82,877,000	2	206	2040
D & L Landfill ◆	Greenville	Bond	227,549	40	8,451,000	22	63	2040
Milam Recyc. and Disp. Facility * 4	East St. Louis	St. Clair	3,975,535	4	11,867,000	17	176	2012
Roxana Landfill ◆ 5	Roxana	Madison	2,477,125	6	8,651,000	21	72.4	2007
Salem Municipal Landfill #2	Salem	Marion	73,819	47	551,000	45	22	2012
S. Chain of Rocks RDF-Phase 2 * 6	Granite City	Madison	378,319	30	73,000	48	64	2003
Totals			8,168,149		112,470,000			

- Five landfills accepted out-of-state wastes during 2002 totaling 4,151,605 gate cubic yards, or 50.8% of the region's total.
- ¹ Standing among 51 landfills that accepted wastes during 2002.
- ² Standing among 51 landfills that reported capacity as of Jan. 1, 2003.
- ³ Permit Mod. #9 approved Phase 1A South on 8-26-02 and Phase 1A North on 5-8-03.
- ⁴ Mod. #26 approved on 2-25-03 Phase IV Northwest.
- ⁵ Permit Modifications 29, 31, 32 and 34 approved new cells in 2002 and 2003.
- ⁶ Still open as of Sept. 2003.

[•] Total remaining capacity (from table below) divided by total wastes accepted. Tells how long the region may be served by local landfills at current disposal rates, barring capacity adjustments, until capacity is depleted.

Fully 80 percent of wastes interred in 2002 at Cottonwood Hills RDF, Marissa came from out-of-state sources. The percentage of out-of-state waste disposed at South Chain of Rocks RDF, Granite City was 67.

Milam RDF had the distinction of ranking 4th in the state in quantities of wastes disposed during 2002, and Roxana Landfill Authority, Roxana, ranked 6th. South Chain of Rocks RDF ranked number 48 of 51 landfills in terms of waste accepted, as it neared closure.

Madison and St. Clair counties conduct inspections

The Illinois EPA has delegated inspection authority to the Madison County Planning and Development Department and the St. Clair County Health Department.

Delegation agreements authorize these agencies to conduct many of the duties that would otherwise be performed by the Illinois EPA field office: investigating and enforcing suspected violations of land pollution laws and reports of open dumping, and inspecting landfills, transfer stations and compost facilities permitted through the Agency's Bureau of Land.

(Inspections also include industrial landfills, or monofills, and landfills that closed prior to 2000; these facilities are not included in this report.)

Both Madison and St. Clair Counties have two active landfills each. Both counties also have compost facilities, but only Madison County has transfer stations (three).

Six transfer stations were open for business, but only two voluntarily reported

Only two of the five transfer stations in Region Six voluntarily reported 73,606 tons handled during 2002. The amount of waste transferred by these facilities is underrepresented.

Transfer Stations: Wastes Handled 2002						
	Municipality	County	Tons			
Bethalto Waste Transfer 1	Bethalto	Madison	0			
D & L Disposal	Greenville	Bond	44,872			
Granite City Landscape 1	Granite City	Madison	0			
Nameoki Township ¹	Granite City	Madison	0			
Randolph County	Sparta	Randolph	28,734			
Total			73,606			
¹ Active, but waste receipts unknown						

Questions and Complaints

Illinois EPA Region Six field office personnel investigate reports of suspected illegal waste disposal, and inspect the region's landfills, transfer stations and compost facilities, except in **Madison and St. Clair counties**, where joint responsibility has been delegated to local authorities.

Questions or complaints concerning pollution control facilities, open dumping or other incidents should be directed to the office having jurisdiction over the site:

Illinois EPA 2009 Mall St. Collinsville, IL 62234 Phone: 618-346-5120

Fax: 618-346-5155

Madison County Planning & Development Dept.

Edwardsville, IL 62025 Phone: 618-692-7040 Ext. 4663

157 N. Main. Suite 254

Fax: 618-692-8982

St. Clair County Health Department 19 Public Square, Suite 150 Belleville, IL 62220

Phone: 618-233-7769 Fax: 618-236-0676

Expansions Proposed			
Landfill	Details		
Roxana Landfill Authority	Horizontal & Vertical		
Milam RDF	4.75 million cu. yds.		

Municipal Waste Management Plans

The Solid Waste Planning and Recycling Act requires all Illinois counties and the city of Chicago to develop, adopt and implement 20-year municipal waste management plans.

Plans include programs and recommendations to achieve solid waste management goals, which typically include waste reduction, recycling, incineration and landfilling as program options.

The law requires each plan to include a program designed to recycle 15 percent of municipal wastes by the end of the third year of the program and 25 percent of municipal wastes by the end of the fifth year, depending upon the availability of markets.

Every five years each plan must identify changes in planning areas, evaluate progress in plan implementation and, if necessary, revise plan recommendations and goals. The county also has the option of updating its solid waste generation rate. The plan is then submitted to the Illinois EPA for review and comment.

Five year plan updates have been adopted by all the Region Six counties.

Additionally, Madison, Monroe and St. Clair counties have also completed ten year plan updates.

Questions concerning these plans and their availability should be directed to the appropriate local administrators listed in Appendix K of this report.

Details concerning Region Six landfills, transfer stations and compost facilities follow on pages R6.5 through R6.25.

Composting followed familiar pattern

Five active compost facilities processed more than 34,000 gate tons of landscape wastes, an amount equal to about 1.3 percent of all wastes landfilled in Region Six.

Milan RDF Compost Site accepted the most landscape waste in the region, 65.7 percent of the total.

Compost Facilities: Wastes Accepted 2002					
	Municipality	County	Tons		
Centralia Landscape 1	Centralia	Marion	78		
Milam RDF	East St. Louis	St. Clair	22,394		
Nashville Municipal	Nashville	Washington	244		
Roxana Landfill Compost	Roxana	Madison	10,531		
Salem Municipal Landfill #2	Salem	Marion	798		
Total			34,045		
¹ Permit renewal and certificate of closure needed.					

Recycling rates varied from less than one to 40.5 percent

The Illinois EPA encourages but does not regulate recycling, and is not obligated to collect and report recycling data; it does, however, as a public service, seek this information from county recycling coordinators. Seven counties did not voluntarily respond to the recycling survey in 2002.

Recycling rates in Region Six ranged from a low of less than one percent to a high of 40.5 percent. The regional average recycling rate was 29.6 percent. ◆

M	unicipal V	Vastes I	Recyc	led	
County	Estimated Population	Waste Ge Tons	enerated PCD	Waste Tons	Recycled Percent
Bond	17,070	6,577	2.1	2,602	39.6
Clinton	34,777	17,215	2.7	3,000	17.4
Fayette	21,604	19,657	5.0	4,158	21.2
Madison ¹	258,941	357,741	7.6	109,294	30.6
Marion	40,500	39,912	5.4	6,840	17.1
Monroe	27,652	17,662	3.5	2,013	11.4
Randolph	33,893	26,598	4.3	2,624	9.9
St. Clair	256,082	140,205	3.0	56,847	40.5
Washington	15,149	6,912	2.5	60	0.9
Totals	705,668	632,479	4.9	187,438	29.6% ²

¹ Has residential recycling ordinance.

² Regional average.

Cottonwood Hills RDF

Municipality Marissa Location 10400 Hillstown Road Location 708-409-3548 Hours of operation SunSat.: 3 a.m midnight Wastes accepted Municipal, nonhazardous special Tipping fee \$27.50 per ton Owner Waste Management of Illinois Inc.**	County	St. Clair
Location	Municipality	Marissa
Hours of operation SunSat.: 3 a.m midnight Wastes accepted Municipal, nonhazardous special Tipping fee \$27.50 per ton Owner Waste Management of Illinois Inc.**	Location	10400 Hillstown Road
Wastes accepted Municipal, nonhazardous special Tipping fee \$27.50 per ton Owner Waste Management of Illinois Inc.**	Location 🕿	708-409-3548
Tipping fee \$27.50 per ton Owner Waste Management of Illinois Inc.**	Hours of operation	SunSat.: 3 a.m midnight
Owner Waste Management of Illinois Inc.**	Wastes accepted	Municipal, nonhazardous special
<u>C</u>	Tipping fee	\$27.50 per ton
O (XX - X - CXII) 1 T deli	Owner	Waste Management of Illinois Inc.**
Operator Waste Management of Illinois Inc.**	Operator	Waste Management of Illinois Inc.**

*Modification #1 approved 3-3-00 removed Village of Marissa as owner.

Facili	ity Facts
Identification number	1630755017
Design capacity, airspace cu.yds.	39,336,000
Total permitted landfill area, acres	437
Permitted disposal area, acres	206
Highest permitted elevation, feet (msl)	575
Leachate monitoring stations	10
Groundwater monitoring wells	10
Methane collection system	67 extraction wells
Years remaining, estimated by landfill	37
Date/year to open Date/year to close	11-1-00 - 2040*

^{*}Facility excepts to receive more refuse in the future. Permit Mod. #9 approves, on 8-26-02, the operation of Phase 1A South; and on 5-8-03, the operation of Phase 1A North.

Wastes Received: 2000, 2001, 2002

	TOTAL WASTES ACCEPTED			OUT-OF-ST	TATE WASTES A	CCEPTED
	gate cu. yds	tons		gate cu/yds.	tons	% of total
2000	13,925	4,220	16	3,691	1,118	27
2001	940,191	284,906	1,096	613,782	185,995	65
2002	1,035,802	313,879	1,207	694,809	210,548	67
2000 State	e of Origin: Missouri	2001 State of Or	igin: Illinois, Missouri	2002 State o	f Origin: Arkansas	s, Illinois, Kentucky

2000 State of Origin: Missouri 2001 State of Origin: Illinois, Missouri 2002 State of Origin: Arkansas, Illinois, Kentucky Missouri

Remaining Capacities: Jan	n. 1, 2002 and Jan. 1, 20	03
2002 certified gate cu. yds. (tons)	80,501,000	(24,394,000)
2003 certified gate cu. yds. (tons)	82,877,000	(25,114,000)

Jan. 1, 2003 capacity includes approval of new areas mentioned in footnotes above. Capacity increase due to increased compaction.

Audits and Inspections				
Solid Waste Mgt. Fees paid in 2002	\$274,335			
Last audited by Illinois EPA	7-17-01 & 7-11-02			
Facility inspected by	St. Clair County Health Department & Illinois EPA,			

Contacts

OwnerOperatorWaste Management of Illinois Inc.**Waste Management

601 Madison Road East St. Louis, IL 62201 Contact: Ernest H. Dennison 618-271-6788 Ext. 122

^{**}A subsidiary of Waste Management Inc. Midwest, 1001 Fannin, Suite 4000, Houston, TX 77002 * 713-512-6200.

County Bond	
Municipality Greenville Location 825 Willard Street, R.R. 3 Location 618-664-2587 Hours of operation MonFri.: 7 a.m 4 p.m. Wastes accepted Municipal, nonhazardous special Tipping fee \$18 per ton Owner D & L Landfill Inc. Operator D & L Landfill Inc. Facility Facts Identification number 0050050001 Design capacity, airspace cu.yds. 4,500,000 Total permitted landfill area, acres 217 Permitted disposal area, acres 63 Highest permitted elevation, feet (msl) 605 Leachate monitoring stations 1 Groundwater monitoring wells 26 Methane collection system None Years remaining, estimated by landfill 37 Date/year to open Date/year to close 1974 - 2040	
Location 825 Willard Street, R.R. 3 Location 618-664-2587 Hours of operation MonFri.: 7 a.m 4 p.m. Wastes accepted Municipal, nonhazardous special Tipping fee \$18 per ton Owner D & L Landfill Inc. Operator D & L Landfill Inc. Facility Facts Identification number 0050050001 Design capacity, airspace cu.yds. 4,500,000 Total permitted landfill area, acres 217 Permitted disposal area, acres 63 Highest permitted elevation, feet (msl) 605 Leachate monitoring stations 1 Groundwater monitoring wells 26 Methane collection system None Years remaining, estimated by landfill 37 Date/year to open Date/year to close 1974 - 2040	
Hours of operation Wastes accepted MonFri.: 7 a.m 4 p.m. Wastes accepted Tipping fee Owner Owner D & L Landfill Inc. Operator D & L Landfill Inc. Facility Facts Identification number Design capacity, airspace cu.yds. Total permitted landfill area, acres Permitted disposal area, acres Highest permitted elevation, feet (msl) Groundwater monitoring wells Groundwater monitoring wells Wastes accepted Municipal, nonhazardous special Municip	
Hours of operation Wastes accepted MonFri.: 7 a.m 4 p.m. Wastes accepted Tipping fee	
Wastes accepted Municipal, nonhazardous special Tipping fee \$18 per ton Owner D & L Landfill Inc. Operator D & L Landfill Inc. Facility Facts Identification number 0050050001 Design capacity, airspace cu.yds. 4,500,000 Total permitted landfill area, acres 217 Permitted disposal area, acres 63 Highest permitted elevation, feet (msl) 605 Leachate monitoring stations 1 Groundwater monitoring wells 26 Methane collection system None Years remaining, estimated by landfill 37 Date/year to open Date/year to close 1974 - 2040	
Wastes accepted Municipal, nonhazardous special Tipping fee \$18 per ton Owner D & L Landfill Inc. Operator D & L Landfill Inc. Facility Facts Identification number 0050050001 Design capacity, airspace cu.yds. 4,500,000 Total permitted landfill area, acres 217 Permitted disposal area, acres 63 Highest permitted elevation, feet (msl) 605 Leachate monitoring stations 1 Groundwater monitoring wells 26 Methane collection system None Years remaining, estimated by landfill 37 Date/year to open Date/year to close 1974 - 2040	
Tipping fee Owner D & L Landfill Inc. Operator D & L Landfill Inc. Design capacity, airspace cu.yds. Total permitted landfill area, acres Permitted disposal area, acres 63 Highest permitted elevation, feet (msl) 605 Leachate monitoring stations 1 Groundwater monitoring wells 26 Methane collection system None Years remaining, estimated by landfill 37 Date/year to open Date/year to close 1974 - 2040	
Owner D & L Landfill Inc. Operator D & L Landfill Inc. Facility Facts Identification number 0050050001 Design capacity, airspace cu.yds. 4,500,000 Total permitted landfill area, acres 217 Permitted disposal area, acres 63 Highest permitted elevation, feet (msl) 605 Leachate monitoring stations 1 Groundwater monitoring wells 26 Methane collection system None Years remaining, estimated by landfill 37 Date/year to open Date/year to close 1974 - 2040	
Facility Facts Identification number 0050050001 Design capacity, airspace cu.yds. 4,500,000 Total permitted landfill area, acres 217 Permitted disposal area, acres 63 Highest permitted elevation, feet (msl) 605 Leachate monitoring stations 1 Groundwater monitoring wells 26 Methane collection system None Years remaining, estimated by landfill 37 Date/year to open Date/year to close 1974 - 2040	
Facility Facts Identification number 0050050001 Design capacity, airspace cu.yds. 4,500,000 Total permitted landfill area, acres 217 Permitted disposal area, acres 63 Highest permitted elevation, feet (msl) 605 Leachate monitoring stations 1 Groundwater monitoring wells 26 Methane collection system None Years remaining, estimated by landfill 37 Date/year to open Date/year to close 1974 - 2040	
Identification number 0050050001 Design capacity, airspace cu.yds. 4,500,000 Total permitted landfill area, acres 217 Permitted disposal area, acres 63 Highest permitted elevation, feet (msl) 605 Leachate monitoring stations 1 Groundwater monitoring wells 26 Methane collection system None Years remaining, estimated by landfill 37 Date/year to open Date/year to close 1974 - 2040	
Design capacity, airspace cu.yds. 4,500,000 Total permitted landfill area, acres 217 Permitted disposal area, acres 63 Highest permitted elevation, feet (msl) 605 Leachate monitoring stations 1 Groundwater monitoring wells 26 Methane collection system None Years remaining, estimated by landfill 37 Date/year to open Date/year to close 1974 - 2040	
Total permitted landfill area, acres 217 Permitted disposal area, acres 63 Highest permitted elevation, feet (msl) 605 Leachate monitoring stations 1 Groundwater monitoring wells 26 Methane collection system None Years remaining, estimated by landfill 37 Date/year to open Date/year to close 1974 - 2040	
Permitted disposal area, acres 63 Highest permitted elevation, feet (msl) 605 Leachate monitoring stations 1 Groundwater monitoring wells 26 Methane collection system None Years remaining, estimated by landfill 37 Date/year to open Date/year to close 1974 - 2040	
Highest permitted elevation, feet (msl) 605 Leachate monitoring stations 1 Groundwater monitoring wells 26 Methane collection system None Years remaining, estimated by landfill 37 Date/year to open Date/year to close 1974 - 2040	
Leachate monitoring stations Groundwater monitoring wells Methane collection system Years remaining, estimated by landfill Date/year to open Date/year to close 1974 - 2040	
Groundwater monitoring wells 26 Methane collection system None Years remaining, estimated by landfill 37 Date/year to open Date/year to close 1974 - 2040	
Methane collection system None Years remaining, estimated by landfill 37 Date/year to open Date/year to close 1974 - 2040	
Years remaining, estimated by landfill 37 Date/year to open Date/year to close 1974 - 2040	
Date/year to open Date/year to close 1974 - 2040	
Wastes Received: 2000, 2001, 2002	
Wastes Received: 2000, 2001, 2002	
TOTAL WASTES ACCEPTED OUT-OF-STATE WASTES ACCEPT	ГЕD
gate cu. yds tons tons/day gate cu/yds. tons %	of total
2000 193,234 58,556 225 50,191 15,209	26
2001 202,122 61,249 236 4,372 1,325	2
2002 227,549 68,954 265 3,863 1,171	2
2000 State of Origin: Illinois, Missouri 2001 State of Origin: Illinois, Missouri 2002 State of Origin: Illinois, I	Missouri
Remaining Capacities: Jan. 1, 2002 and Jan. 1, 2003	
2002 certified gate cu. yds. (tons) 8,544,000 (2,589,000))
2003 certified gate cu. yds. (tons) 8,451,000 (2,561,000))
Audits and Inspections	
Solid Waste Mgt. Fees paid in 2002 \$25,000	
Last audited by Illinois EPA 11-8-00, 5-29-01 & 6-11-02	
Facility inspected by Illinois EPA, Collinsville Regional Office	
Contacts	

D & L Landfill Inc. 825 Willard St., Rural Route 3 Greenville, IL 62246 Contact: Lee Roy McCray ☎ 618-664-2587

Owner

Operator

D & L Landfill Inc.
825 Willard St., Rural Route 3
Greenville, IL 62246
Contact: Don McCray

☎ 618-664-2587

Milam Recycling and Disposal Facility County St. Clair Municipality East St. Louis Location 601 Madison Road Location 2 618-271-6788 Ext. 122 Hours of operation Mon.-Fri.: 4 a.m. - 4 p.m.; Sat.: 5 a.m. - 2 p.m. Wastes accepted Municipal, nonhazardous special Tipping fee \$30.33 per ton Waste Management of Illinois Inc.** Owner Operator Waste Management of Illinois Inc.** **Facility Facts Identification number** 1630450001 Design capacity, airspace cu.yds. 14,700,000 208 Total permitted landfill area, acres 176 Permitted disposal area, acres Highest permitted elevation, feet (msl) Leachate monitoring stations 1 **Groundwater monitoring wells** 26 Methane collection system Gas-to-energy Years remaining, estimated by landfill 3 Date/year to open -- Date/year to close 1974 - 2012* *Expansion permit pending. Mod. #26, on 2-25-03 approved operation of Phase IV Northwest. Wastes Received: 2000, 2001, 2002 TOTAL WASTES ACCEPTED **OUT-OF-STATE WASTES ACCEPTED** tons/day % of total gate cu. yds tons gate cu/yds. tons 2000 3,512,150 1,064,288 4,093 2,159,586 654,420 61 2001 2,742,205 830,971 3,196 1,577,620 478,067 58 2002 3,975,535 1,204,708 2.389.397 4.633 724,060 2000 State of Origin: Illinois, Indiana, Missouri 2001 State of Origin: Illinois, Indiana, Missouri 2002 State of Origin: Illinois, Indiana, Missouri, Tennessee Remaining Capacities: Jan. 1, 2002 and Jan. 1, 2003 2002 certified gate cu. yds. (tons) 15,679,000 (4,751,000)2003 certified gate cu. yds. (tons) 11,867,000 (3,596,000)

Audits and Inspections			
Solid Waste Mgt. Fees paid in 2002	\$932,858		
Last audited by Illinois EPA	10-23-00, 9-25-01 & 10-16-02		
Facility inspected by	St. Clair County Health Department & Illinois EPA, Collinsville Regional Office		

Contacts

Waste Management of Illinois Inc.** 601 Madison Road

East St. Louis, IL 62201 Contact: Ernest H. Dennison **2** 618-271-6788 Ext. 122

Owner

Operator

Waste Management of Illinois Inc.** 601 Madison Road East St. Louis, IL 62201 Contact: Ernest H. Dennison **2** 618-271-6788 Ext. 122

^{**}A subsidiary of Waste Management Inc. Midwest, 1001 Fannin, Suite 4000, Houston, TX 77002 * 713-512-6200.

Roxana Landfill Authority

County	Madison
Municipality	Roxana
Location	4600 Cahokia Creek Road
Location 🖀	618-656-6912
Hours of operation	MonFri.: 5 a.m 4 p.m.; Sat.: 7 a.m noon
Wastes accepted	Municipal, nonhazardous special, C & D debris
Tipping fee	\$35.35 per ton
Owner	Roxana Landfill Authority Inc.**
Operator	Roxana Landfill Authority Inc.**

Facility Facts			
Identification number	1190900002		
Design capacity, airspace cu.yds.	9,790,000		
Total permitted landfill area, acres	104		
Permitted disposal area, acres	72.4		
Highest permitted elevation, feet (msl)	592		
Leachate monitoring stations	1		
Groundwater monitoring wells	14		
Methane collection system	Flares & gas-to-energy		
Years remaining, estimated by landfill	3.5		
Date/year to open Date/year to close	1975 - 2007		

Permit Mod. #29 approved operation of Module 6A (4.5 ac.) on 4-8-02; Mod. #31 approved operation of Module 5A-South on 9-25-02; Mod. #32 approved operation of Module 5A-North and southern half of Module 3B on 11-18-02. Sig mod to permit for vertical and horizontal expansion application pending as of 9-10-03, submitted 2-14-03, Log #2002-341.

Wastes Received: 2000, 2001, 2002

	TOTAL WASTES ACCEPTED			OUT-OF-STATE WASTES ACCEPTED		
	gate cu. yds	tons	tons/day	gate cu/yds.	tons	% of total
2000	930,658	282,018	1,085	20,442	6,195	2
2001	1,068,491	323,785	1,245	26,099	7,909	2
2002	2,477,125	750,644	2,887	761,646	230,802	31
2000 State	e of Origin: Illinois, N	Iissouri 2001 St	ate of Origin: Illin	ois, Missouri 2	2002 State of Origin:	Illinois, Missouri

Remaining Capacities: Jan. 1, 2002 and Jan. 1, 2003

2002 certified gate cu. yds. (tons)	10,558,000	(3,199,000)
2003 certified gate cu. yds. (tons)	8,651,000	(2,622,000)

Jan. 1, 2003 capacity doesn't include Mod. #34, operation of Module 7A (4.8 ac.) on 2-27-03.

Audits and Inspections

Solid Waste Mgt. Fees paid in 2002	\$490,782
Last audited by Illinois EPA	5-23-00, 6-19-01 & 4-25-02
Facility inspected by	Madison County Planning & Development & Illinois EPA,
	Collinsville Regional Office

Contacts

Owner Operator

Roxana Landfill Authority Inc.**
4600 Cahokia Creek Road, P. O. Box 97

Roxana, IL 62084-0097 Contact: Jay Ross 618-656-6912 Roxana Landfill Authority Inc.** 4600 Cahokia Creek Road, P.O. Box 97 Roxana, IL 62084-0097

Contact: Jay Ross **☎** 618-656-6912

**A subsidiary of Allied Waste Industries Inc., 15880 N. Greenway-Hayden Loop, Suite 100, Scottsdale, AZ 85260 * 480-627-2700. Regional Office: 12976 St. Charles Rock Road, Bridgeton, MO 63044 * 314-739-5099

			Tounty	Marion			
		Munic	County	Salem	<u> </u>		
			ocation		Lake St.		
			tion 2	618-54			
		Hours of ope	-		Fri.: 8 a.m 3 p.m.		
		Wastes ac		Munici			
			ing fee		per cubic yard		
			Owner		Salem, Mayor's Of	fice	
		Or	perator		Salem, Public Wor		
					,		
			Facili	ty Fact	S		
		Identification n	umber	121813	30007		
		pacity, airspace o		457,00	0		
		tted landfill area		49			
		ted disposal area		22			
	Highest permitt	ted elevation, fee	t (msl)	574			
	Leach	ate monitoring st	tations	2			
	Ground	water monitoring	g wells	12			
	Me	thane collection s	system	None			
		g, estimated by la		7.5			
		en Date/year t		1977 -			
Permit M	od. #15, approved on 8-22	-03 the renewal o	f the perm	it for five	more years.		
		Wastes I	Received	: 2000	, 2001, 2002		
		ASTES ACCEPT		_		TE WASTES A	
	gate cu. yds	tons	tons/da	ay	gate cu/yds.	tons	% of total
2000	68,578	20,781	80		0	0	0
2001	64,858	19,654	76		0	0	0
2002	73,819	22,369	86		0	0	0
2000 State	e of Origin: Illinois only	2001 State of O	rigin: Illir	nois only	2002 State of O	rigin: Illinois only	/
	Ren	naining Capac	cities: J	an. 1, 2	002 and Jan. 1,	2003	
	2002 certi	fied gate cu. yds.	. (tons)		624,000	(1	89,000)
	2003 certi	fied gate cu. yds.	(tons)		551,000	(1	67,000)
		Λ.	ıdits and	Inche	etions		
		Au		\$11,30			
	Solid Woste	Mat Foot poid		\$11,50	U		
		Mgt. Fees paid i		7 11 0	1 8 5 2 02		
		audited by Illino	ois EPA		1 & 5-2-02	D : 1000	
			ois EPA		1 & 5-2-02 EPA, Collinsville	Regional Office	
		audited by Illino	ois EPA cted by	Illinois		Regional Office	
0		audited by Illino	ois EPA cted by	Illinois	EPA, Collinsville	Regional Office	
Owner		audited by Illino	ois EPA cted by	Illinois ntacts Operate	EPA, Collinsville		

City of Salem, Mayor's Office

City of Salem, Mayor's Office

101 S. Broadway

101 S. Broadway Ave.

Salem, IL 62881

Contact: Roger D. Kinney

618-548-2222

618-548-2222

South Chain of Rocks RDF-Phase 2 County Madison Municipality Granite City Location 3399 W. Chain of Rocks Road Location 2 618-797-0405 Hours of operation Mon.-Fri.: 5 a.m. - 3 p.m. Municipal, nonhazardous special Wastes accepted Tipping fee \$30.33 per ton Waste Management of Illinois Inc.** Owner Operator Waste Management of Illinois Inc.** **Facility Facts Identification number** 1198010002 Design capacity, airspace cu.yds. 2,767,100 Total permitted landfill area, acres 102 Permitted disposal area, acres 64 Highest permitted elevation, feet (msl) 500 **Leachate monitoring stations** 2 **Groundwater monitoring wells** 16 Methane collection system Active Years remaining, estimated by landfill < 1 Date/year to open -- Date/year to close 1978 - 2003 Still open as of Sept. 2003. Wastes Received: 2000, 2001, 2002 TOTAL WASTES ACCEPTED **OUT-OF-STATE WASTES ACCEPTED** tons/day % of total gate cu. yds tons gate cu/yds. tons 1,651,243 2000 1,925 354,951 71 500,377 1,171,339 2001 1,194,946 362,105 1,393 808,360 244.958 68 301,888 2002 378.319 114,642 441 91,481 2001 State of Origin: Illinois, Missouri 2000 State of Origin: Illinois, Missouri 2002 State of Origin: Illinois, Missouri Remaining Capacities: Jan. 1, 2002 and Jan. 1, 2003 2002 certified gate cu. yds. (tons) 285,000 (86,000)2003 certified gate cu. yds. (tons) 73,000 (22,000)

Audits and Inspections			
Solid Waste Mgt. Fees paid in 2002	\$103,509		
Last audited by Illinois EPA	10-24-00, 9-25-01 & 10-17-02		
Facility inspected by	Madison County Planning & Development & Illinois EPA, Collinsville Regional Office		

Contacts

Waste Management of Illinois Inc.** 601 Madison Road East St. Louis, IL 62201

Contact: Ernest H. Dennison **2** 618-271-6788 Ext. 122

Owner

Operator

Waste Management of Illinois Inc.**

601 Madison Road East St. Louis, IL 62201 Contact: Ernest H. Dennison **2** 618-271-6788 Ext. 122

**A subsidiary of Waste Management Inc. Midwest, 1001 Fannin, Suite 4000, Houston, TX 77002 * 713-512-6200.

Bethalto Waste Transfer Facility (Active) County Madison Municipality Bethalto Location Albers Lane & Culp Lane Location 2 608-377-8013 By appointment Hours of operation Wastes accepted Bulk municipal Tipping fee N/A Village of Bethalto, Public Works Owner Operator Village of Bethalto, Public Works **Facility Facts Identification number** 1190150006 1991 Opened, year Facility acreage 16 Wastes Received: 2000, 2001, 2002 Tons per year Tons per day (average) 2000 2001 0 0 2002 0 0 Active, but waste receipts unknown. **Inspections** Facility inspected by Illinois EPA, Collinsville Regional Office & Madison County Planning & Development **Contacts** Owner Operator Village of Bethalto, Public Works Village of Bethalto, Public Works 213 N. Prairie 213 N. Prairie Bethalto, IL 62010 Bethalto, IL 62010 **2** 618-377-8013 **2** 618-377-8013

D & L Disposal Transfer Station (Active)

County	Bond
Municipality	Greenville
Location	815 Willard St.
Location 🖀	618-664-3185
Hours of operation	Mon Sat.: 5 a.m 8 p.m.
Wastes accepted	Municipal
Tipping fee	N/A
Owner	D & L Disposal LLC**
Operator	D & L Disposal LLC**

Facility Facts

Identification number	0050055049
Opened, year	1994
Facility acreage	<1

Wastes Received: 2000, 2001, 2002

	Tons per year	Tons per day (average)
2000	41,670	165
2001	0	0
2002	44,872	157

Inspections

Facility inspected by Illinois EPA, Collinsville Regional Office

Contacts

Owner Operator

D & L Disposal LLC**

Mark C. Taylor

D & L Disposal LLC**

Mark C. Taylor

900 Willard St.; P.O. Box 405 Greenville, IL 62231 Greenville, IL 62231 Greenville, IL 62231 ☎ 618-664-3185 Ext. 106 ☎ 618-664-3185 Ext. 106

^{**}A subsidiary of Allied Waste Industries Inc., 15880 N. Greenway-Hayden Loop, Suite 100, Scottsdale, AZ 85260 * 480-627-2700. Regional Office: 12976 St. Charles Rock Road, Bridgeton, MO 63044 * 314-739-5099

Granite City Landscape Transfer (Active) County Madison Municipality Granite City Location 800 25th St. Location 2 618-452-6222 Hours of operation Spring & Fall, M - F: 8 a.m. - 4 p.m. Summer, M - F 8 a.m. - 8 Wastes accepted Landscape waste Tipping fee N/A Owner Granite City Operator Granite City Street Department **Facility Facts** 1190405136 **Identification number** Opened, year 1997 Facility acreage 5.2 Wastes Received: 2000, 2001, 2002 Tons per year Tons per day (average) 2000 8,320 40 2001 8,320 40 2002 0 Active, but waste receipts unknown. **Inspections** Facility inspected by Illinois EPA, Collinsville Regional Office & Madison County Planning & Development **Contacts** Owner Operator Granite City Granite City Street Department 2000 Edison 2301 Adams St. Granite City, IL 62040 Granite City, IL 62040 **2** 618-452-6214 **2** 618-452-6222

Midwest Waste Industrial Inc. (Under Development)* County St. Clair Municipality Cahokia 3950 Mississippi Ave. Location Location 2 618-337-6455 Hours of operation Mon. - Sat.: 24 hours/day Wastes accepted N/A Tipping fee N/A Midwest Land Development Corp. Owner Midwest Waste RDF Inc. Operator *Under development during 2000, 2001 and 2002. Facility Facts 1630200019 **Identification number** Opened, year UD Facility acreage N/A Permit #1994-224-DE to develop was issued in 1994. Wastes Received: 2000, 2001, 2002 Tons per year Tons per day (average) 2000 0 2001 0 0 2002 0 0 **Inspections** Facility inspected by Illinois EPA, Collinsville Regional Office & St. Clair Co. Health Dept. Contacts

Contacts			
Owner	Operator		
Midwest Land Development Corp.	Midwest Waste RDF Inc.		
Casey Powers	Casey Powers		
3950 Mississippi Ave.	3950 Mississippi Ave.		
Cahokia, IL 62206	Cahokia, IL 62206		
2 618-337-6455	2 618-337-6455		

Nameoki Township Transfer Station (Active) County Madison Municipality Granite City Location 4250 Highway 162 Location 2 618-931-1290 Hours of operation First Monday of the month, twice per year Wastes accepted Bulk Municipal Tipping fee N/A Nameoki Township Highway Department Owner Operator Nameoki Township Highway Department **Facility Facts Identification number** 1198130023 1992 Opened, year Facility acreage N/A Wastes Received: 2000, 2001, 2002 Tons per year Tons per day (average) 2000 0 2001 0 0 2002 0 0 Active, but waste receipts unknown. **Inspections** Facility inspected by Illinois EPA, Collinsville Regional Office & Madison County Planning & Development **Contacts** Owner Operator Nameoki Township Highway Department Nameoki Township Highway Department Otis O'Brian Otis O'Brian 4250 Highway 162 4250 Highway 162 Granite City, IL 62040 Granite City, IL 62040 **2** 618-931-1290 **2** 618-931-1290

Randolph County Transfer Station (Active) County Randolph Municipality Sparta 8384 Valley Steel Road Location Location 2 618-443-2802 Hours of operation Mon. - Fri.: 7 a.m. - 4 p.m.; Sat.: 7 a.m. - noon Municipal, recyclables Wastes accepted Tipping fee N/A Larry Henderson Owner Operator Continental Waste Industries of Illinois Inc.** **Facility Facts Identification number** 1570600020 Opened, year 1994 Facility acreage 26.5

Wastes	Received:	2000.	2001.	2002
vv asics	IXCCCIVCU.	4 000.	4001.	2002

	Tons per year	Tons per day (average)
2000	0	0
2001	0	0
2002	28,734	95

Inspections

Illinois EPA, Collinsville Regional Office Facility inspected by

Contacts

Owner	Operator

Continental Waste Industries of Illinois Inc.** Larry Henderson 102 Patricia Lane 1540 Landfill Road DeSoto, IL 62924 Sparta, IL 62286 **☎** N/A **2** 618-867-2356

^{**}A subsidiary of Republic Services Inc., 110 SE 6th St., Suite 2800, Ft. Lauderdale, FL 33301 * 954-769-2400

BFI Modern Landfill Compost Facility (Expired permit) County St. Clair Municipality Belleville Location 3521 Centerville Ave. Location 2 618-257-1651 Hours of operation Mon. - Sat.: 5:30 a.m. - 5:30 p.m. Wastes Accepted Grass, Leaves, Brush* Owner BFI Waste Systems of N. America Inc.** Operator Pioneer Southern Inc. (Affiliate of the Good Earth Inc.) *Maximum annual processing capacity cannnot exceed 354,000 cu. yds. **Facility Facts Identification number** 1630100022 Date/Year Open - Date/Year Closed 5-2-96 -**Permit Expires** 5-1-01* **Facility Inspected By** St. Clair County Health Department & Illinois EPA, Collinsville Regional Office *Permit expired. Renewal is pending per Log #2003-281, under new operator, St. Louis Composting Inc. Landscape Waste Received (cu. yds): 2000, 2001 & 2002 Grass **Brush** Leaves cu. yds. cu. yds. cu. yds. 2000 0 0 0 2001 0 0 0 2002 0 0 Amount unknown for landscape waste components. Total Landscape Waste Received (tons): 2000, 2001 & 2002 2000 tons per year 9,177 7,218 2001 tons per year 2002 tons per year 0 Operator not report amounts received in 2002. 2002 Amounts Used/Sold (cubic yards) Composted Chipped/Shredded **Land Reclamation** 0 0 0 **Daily Landfill Cover** Final Landfill Cover 0 0 Landscaping 0 0 **Land Application at Agronomic Rates** 0 0 0 0 Other **TOTAL** 0 0 Operator did not report amounts used or sold in 2002.

Contacts

Owner Operator

BFI Waste Systems of N. America Inc.**

Rodd Bloese

12976 St. Charles Rock Road Bridgeton, MO 63044 ☎ 314-739-7517 Pioneer Southern Inc. (Affiliate of the Good Earth Inc.)

Guenther Burkhardt 5960 Broadway, P.O. Box 266

5960 Broadway, P.O. Box 266 Lancaster, NY 14086 ₹ 716-684-8111

**A subsidiary of Allied Waste Industries Inc., 15880 N. Greenway-Hayden Loop, Suite 100, Scottsdale, AZ 85260 * 480-627-2700. Regional Office: 12976 St. Charles Rock Road, Bridgeton, MO 63044 * 314-739-5099

Centralia Landscape & Waste Recycling (Active, Now inactive) County Marion Municipality Centralia Location 300 E & 200 N Township Road Location 2 Hours of operation N/A Wastes Accepted Grass, Leaves City of Centralia, Public Works City of Centralia, Public Works Operator **Facility Facts Identification number** 1218020012 Date/Year Open - Date/Year Closed 2-28-90 -**Permit Expires** 7-14-03 **Facility Inspected By** Illinois EPA, Collinsville Regional Office Permit was allowed to expire. Permit renewal and Certificate of Closure still needed. Landscape Waste Received (cu. yds): 2000, 2001 & 2002 Grass Leaves **Brush** cu. yds. cu. yds. cu. yds. 2000 145 50 0 2001 60 0 150 2002 160 70 0 Total Landscape Waste Received (tons): 2000, 2001 & 2002 2000 tons per year 68 72 2001 tons per year 2002 tons per year 78 2002 Amounts Used/Sold (cubic yards) Chipped/Shredded Composted **Land Reclamation Daily Landfill Cover** 0 0 Final Landfill Cover 0 0 18 0 Landscaping **Land Application at Agronomic Rates** 0 0 Other 0 90 **TOTAL** 18 90

*Mulch is used on city property, none sold to the public.

Contacts

Owner Operator

City of Centralia, Public Works Donald E. Copple 222 S. Poplar St. Centralia, IL 62801 ☎ 618-533-7640

Donald E. Copple 222 S. Poplar St. Centralia, IL 62801 ☎ 618-533-7640

City of Centralia, Public Works

Cottonwood Hills Compost Facility (Under Development) St. Clair County Municipality Marissa Location 10400 Hillstown Road Location 2 708-409-3548 Hours of operation N/A Wastes Accepted Grass, Leaves, Brush, Tree limbs* Owner Waste Management of Illinois Inc.** Operator Waste Management of Illinois Inc.** *Maximum volume of landscape waste may not exceed 36,000 cu. yds./year. **Facility Facts Identification number** 1630755017 Date/Year Open - Date/Year Closed UD* -**Permit Expires** 11-15-06 **Facility Inspected By** St. Clair County Health Department & Illinois EPA, Collinsville Regional Office *Permit 2001-244-DE/OP to develop and operate issued 11-21-01, expected to open sometime in autumn 2003 or in 2004. Landscape Waste Received (cu. yds): 2000, 2001 & 2002 Grass Leaves **Brush** cu. yds. cu. yds. cu. yds. 2000 0 0 0 2001 0 0 0 2002 0 0 0 Total Landscape Waste Received (tons): 2000, 2001 & 2002 2000 tons per year 0 0 2001 tons per year 2002 tons per year 0 2002 Amounts Used/Sold (cubic yards) Composted Chipped/Shredded **Land Reclamation** 0 0 **Daily Landfill Cover** 0 0 Final Landfill Cover 0 0 Landscaping 0 0 **Land Application at Agronomic Rates** 0 0 0 0 Other

Owner Operator

TOTAL

Waste Management of Illinois Inc.** Joe Durako 601 Madison Road

East St. Louis, IL 62201 **2** 618-271-6788 Ext. 122

Waste Management of Illinois Inc.**
Joe Durako

0

601 Madison Road East St. Louis, IL 62201 **2** 618-271-6788 Ext. 122

0

^{**}A subsidiary of Waste Management Inc. Midwest, 1001 Fannin, Suite 4000, Houston, TX 77002 * 713-512-6200.

D & L Landfill Compost Facility (Inactive)* County Bond Municipality Greenville Location 825 Willard St., Rural Route 3 Location 2 618-664-2587 Hours of operation N/A Wastes Accepted N/A Owner D & L Landfill Inc. Operator D & L Landfill Inc. *Inactive 1996-2002, permit has not expired. **Facility Facts Identification number** 0050050007 Date/Year Open - Date/Year Closed N/A - N/A **Permit Expires** 6-23-03 **Facility Inspected By** Illinois EPA, Collinsville Regional Office Permit renewal and Certificate of Closure still needed. Landscape Waste Received (cu. yds): 2000, 2001 & 2002 Brush Grass Leaves cu. yds. cu. yds. cu. yds. 2000 0 0 0 2001 0 0 0 2002 0 0 0 Total Landscape Waste Received (tons): 2000, 2001 & 2002 2000 tons per year 0 0 2001 tons per year 2002 tons per year 2002 Amounts Used/Sold (cubic yards) Chipped/Shredded Composted **Land Reclamation Daily Landfill Cover** 0 0 **Final Landfill Cover** 0 0 0 0 Landscaping **Land Application at Agronomic Rates** 0 0

Contacts

Owner Operator

Other

TOTAL

D & L Landfill Inc. Lee Roy McCray 825 Willard St., Rural Route 3 Greenville, IL 62246 (2012) 618-664-2587 D & L Landfill Inc. Lee Roy McCray 825 Willard St., Rural Route 3 Greenville, IL 62246 ☎ 618-664-2587 0

0

0

0

Milam RDF Compost Facility County St. Clair Municipality East St. Louis Location 601 Madison Road Location 2 618-271-6788 Ext. 122 Hours of operation Mon. - Sun.: 3 a.m. - 12 midnight Wastes Accepted Grass, Leaves, Brush* Owner Waste Management of Illinois Inc.** Waste Management of Illinois Inc.** Operator *May not accept more than 160,000 cu. yds. of landscape waste per year. **Facility Facts Identification number** 1630450001 Date/Year Open - Date/Year Closed 4-16-90 -**Permit Expires** 4-1-06 **Facility Inspected By** St. Clair County Health Department & Illinois EPA, Collinsville Regional Office The old compost area has been completely closed as of 7-17-02. Landscape Waste Received (cu. yds): 2000, 2001 & 2002 Grass Leaves **Brush** cu. yds. cu. yds. cu. yds. 2000 28,847 14,423 28,847 2001 32,134 32,134 16,067 2002 41.130 41,130 20,565 Estimated at 40% grass, 20% leaves and 40% brush. Total Landscape Waste Received (tons): 2000, 2001 & 2002 2000 tons per year 16,391 17,906 2001 tons per year 2002 tons per year 22,394 2002 Amounts Used/Sold (cubic yards) Composted Chipped/Shredded **Land Reclamation Daily Landfill Cover** 102,825 0 Final Landfill Cover 0 0 Landscaping 0 0 **Land Application at Agronomic Rates** 0 0 0 Other **TOTAL** 0 102,825

Owner Operator

Waste Management of Illinois Inc.**
Joe Durako
601 Madison Road
East St. Louis, IL 62201

2 618-271-6788 Ext. 122

Waste Management of Illinois Inc.** Joe Durako 601 Madison Road East St. Louis, IL 62201

2 618-271-6788 Ext. 122

**A subsidiary of Waste Management Inc. Midwest, 1001 Fannin, Suite 4000, Houston, TX 77002 * 713-512-6200.

Nashville Municipal Compost Facility Washington County Municipality Nashville 9384 N. Washington Road Location Location 2 Hours of operation Wed.-Sat.: 8 a.m. - 4 p.m. Wastes Accepted Grass, Leaves City of Nashville, Mayor's Office Owner Operator City of Nashville Annual processing capacity of 5,300 cu. yds. **Facility Facts Identification number** 1890300009 Date/Year Open - Date/Year Closed 6-11-90 -**Permit Expires** 7-1-07 **Facility Inspected By** Illinois EPA, Collinsville Regional Office Permit 2002-142-DE/OP was renewed on 8-6-02 for five more years. Landscape Waste Received (cu. yds): 2000, 2001 & 2002 Grass **Brush** Leaves cu. yds. cu. yds. cu. yds. 509 2000 610 0 2001 736 0 368 2002 306 606 0 Total Landscape Waste Received (tons): 2000, 2001 & 2002 2000 tons per year 346 294 2001 tons per year 244 2002 tons per year 2002 Amounts Used/Sold (cubic yards) Chipped/Shredded Composted **Land Reclamation Daily Landfill Cover** 0 0

Contacts

Owner	Operator

Landscaping

Other

TOTAL

Final Landfill Cover

Land Application at Agronomic Rates

City of Nashville, Mayor's Office Mayor Raymond Kolweier 190 N. East Court St. Nashville, IL 62263

2 618-327-3058

City of Nashville Lindsey Lietz 190 N. East Court St. Nashville, IL 62263 618-327-8621

99

110

121

330

0

0

0

0

0

0

	County	Madison	
	Municipality	Roxana	
	Location	500 Cahokia Creek Ros	ad
	Location T	618-656-6912	
	Hours of operation	Mon Fri.: 5 a.m 4	p.m.; Sat.: 7 a.m noon
	Wastes Accepted	Grass, Leaves, Brush	
	Owner	Roxana Landfill Inc.**	
	Operator	Roxana Landfill Inc.	
	Waste Systems Cahokia Road Composting Fac	ility.	
Facility Facts			
	Identification number	1190250011	
	Date/Year Open - Date/Year Closed	5-1-90 -	
	Permit Expires	5-1-03	
	Facility Inspected By	Madison County Planning & Development & Illinois EPA, Collinsville Regional Office	
Permit renewa	al for five more years pending as of 9-11-03.		
Landscape W	Vaste Received (cu. yds): 2000, 2001 & 2002		
	Grass	Leaves	Brush
	cu. yds.	cu. yds.	cu. yds.
2000	25,077	18,199	2,707
2001	49,043	39,234	9,809
2002	18,859	14,668	8,384
Total Landso	cape Waste Received (tons): 2000, 2001 & 200		
	2000 tons per year		88,608
	2001 tons per year		
	2002 tons per year	1	0,531
2002 Amount	ts Used/Sold (cubic yards)		
2002 Amount	ts Used/Sold (cubic yards)	Composted	Chipped/Shredded
2002 Amount	ts Used/Sold (cubic yards) Land Reclamation	Composted 0	Chipped/Shredded
2002 Amount		-	
2002 Amount	Land Reclamation	0	0
2002 Amount	Land Reclamation Daily Landfill Cover	0 41,911	0
	Land Reclamation Daily Landfill Cover Final Landfill Cover	0 41,911 0	0 0 0

	Compostea	Cinppea/Sureadea
Land Reclamation	0	0
Daily Landfill Cover	41,911	0
Final Landfill Cover	0	0
Landscaping	0	0
Land Application at Agronomic Rates	0	0
Other	0	0
TOTAL	41,911	0

Contacts

Owner Operator Roxana Landfill Inc.** Roxana Landfill Inc. Matt Kingsley Matt Kingsley

4600 Cahokia Creek Road 4600 Cahokia Creek Road Roxana, IL 62084 Roxana, IL 62084 **2** 618-656-6912 **2** 618-656-6912

^{**}A subsidiary of Allied Waste Industries Inc., 15880 N. Greenway-Hayden Loop, Suite 100, Scottsdale, AZ 85260 * 480-627-2700. Regional Office: 12976 St. Charles Rock Road, Bridgeton, MO 63044 * 314-739-5099

Salem Municipal Landfill #2 Compost Facility County Marion Municipality Salem Location 900 E. Lake St Location 2 618-548-2222 Hours of operation Mon. - Fri.: 8 a.m. - 3 p.m. Wastes Accepted Grass, Leaves, Brush Owner City of Salem, Public Works Operator City of Salem, Public Works **Facility Facts Identification number** 1218130007 Date/Year Open - Date/Year Closed 5-16-90 -**Permit Expires** 7-30-03 **Facility Inspected By** Illinois EPA, Collinsville Regional Office Permit renewal for five more years is pending as of 9-11-03. Landscape Waste Received (cu. yds): 2000, 2001 & 2002 Brush Grass Leaves cu. yds. cu. yds. cu. yds. 2000 557 1,221 368 2001 1,282 134 670 2002 555 2,867 22 Total Landscape Waste Received (tons): 2000, 2001 & 2002 2000 tons per year 522 545 2001 tons per year 798 2002 tons per year 2002 Amounts Used/Sold (cubic yards) Chipped/Shredded Composted **Land Reclamation Daily Landfill Cover** 1,000 0 Final Landfill Cover 0 0 0 0 Landscaping **Land Application at Agronomic Rates** 0 0 Other 0 0 **TOTAL** 0 1,000

Con	to	ete
CUII	lla	CLO

Owner Operator

City of Salem, Public Works John Pruden 101 S. Broadway Salem, IL 62881

☎ 618-548-2222 Ext. 232

City of Salem, Public Works John Pruden 101 S. Broadway

☎ 618-548-2222 Ext. 232

Salem, IL 62881

South Chain of Rocks RDF-Phase 2 Compost Facility (Closed) County Madison Municipality Granite City Location 3399 W. Chain of Rocks Road Location 2 618-797-0405 Hours of operation Mon. - Fri.: 5 a.m. - 3 p.m. Wastes Accepted Grass, Leaves, Brush Owner Waste Management of Illinois Inc.** Waste Management of Illinois Inc.** Operator **Facility Facts** 1198010002 **Identification number** Date/Year Open - Date/Year Closed 4-17-90 - 8-01* **Permit Expires Facility Inspected By** Madison County Planning & Development & Illinois EPA, Collinsville Regional Office Certificates of Closure approved on 3-6-02 & 4-17-02 for old and active composting area. Landscape Waste Received (cu. yds): 2000, 2001 & 2002 Grass Leaves **Brush** cu. yds. cu. yds. cu. yds. 2000 15,965 7,982 15,965 2001 7,884 3,942 7,884 2002 0 Total Landscape Waste Received (tons): 2000, 2001 & 2002 2000 tons per year 9,695 2001 tons per year 4,664 2002 tons per year 2002 Amounts Used/Sold (cubic yards) Composted Chipped/Shredded **Land Reclamation** 0 **Daily Landfill Cover** 0 0 Final Landfill Cover 0 0 Landscaping 0 0 **Land Application at Agronomic Rates** 0 0 0 0 Other

\sim	_	_
Cini	nta	icts

Owner Operator

TOTAL

Waste Management of Illinois Inc.**
Joe Durako
601 Madison Road

East St. Louis, IL 62201 618-271-6788 Ext. 122

Waste Management of Illinois Inc.**
Joe Durako
601 Madison Road
East St. Louis, IL 62201
618-271-6788 Ext. 122

0

0

^{**}A subsidiary of Waste Management Inc. Midwest, 1001 Fannin, Suite 4000, Houston, TX 77002 * 713-512-6200.

Region Seven: Southern Illinois

Landfills Transfer Stations Compost Facilities



Being at higher elevations and employment of "in air" unloading methods add to problems with wind blown litter. Southern Illinois Regional Landfill utilizes tall, portable litter fences placed close to the active area to address this situation.

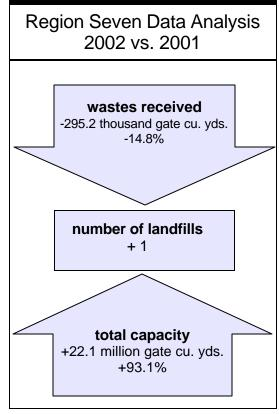
EGION SEVEN'S FOUR ACTIVE LANDFILLS ACCEPTED almost 1.7 million gate cubic yards of wastes during 2002. This volume was down 14.8 percent, or about 295.2 thousand gate cubic yards less than 2001's total.

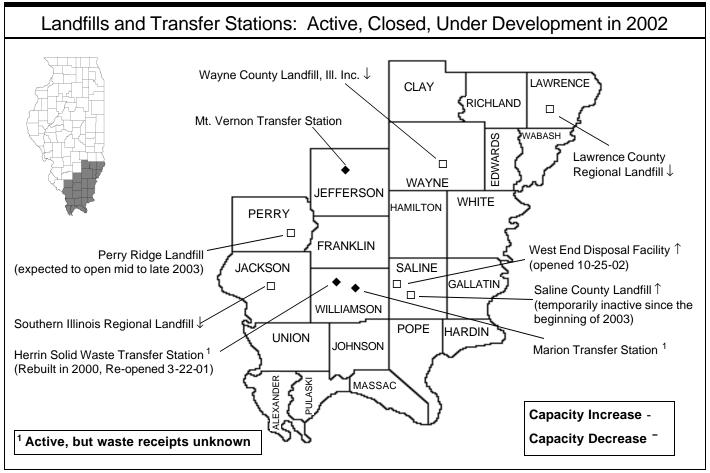
In terms of municipal wastes landfilled statewide, Region Seven received the least: 3.1 percent of 2002's total volume. Regions Two (Chicago Metropolitan) and Four (East Central Illinois) took in the most: 25.6 and 25.3 percent, respectfully.

Southern Illinois Regional Landfill, near DeSoto, moved up from 12th place in 2001 to 11th place in 2002, and accounted for nearly 66 percent of the wastes landfilled in the region during the year.

Of the more than 1.1 million gate cubic yards of wastes received by Southern Illinois Regional Landfill in 2002, almost 357 thousand gate cubic yards, or 32 percent, came from Kentucky and Missouri.

Lawrence County Regional Landfill, Sumner, accepted about 20 percent of its wastes in 2002 from Indiana. The regional percentage of such wastes is 24.2 percent, considerably less than Region Six (Metropolitan East St. Louis), where out-of-state wastes comprised 50.8 percent of total wastes landfilled. The state-wide average is ten percent.





Region Seven Solid Waste Statistics

Counties	22
Area (square miles)	8,421
Population (est.)	436,414
Landfill life expectancy Years remaining	27 *

Landfills
Active in 2002 5
Open past 2002 5
New in 2002 1

Transfer Stations
Active in 2002 3
Re-opened in 2001 1

Compost facilities
Active in 2002 1

New facilities in Southern Illinois

See pages 6 and 7 of this Report's introduction

Capacity almost doubles

As of Jan. 1, 2003, the Region's landfills reported a total capacity of 46.0 million gate cubic yards, virtually doubling the regional capacity (22.1 million gate cubic yards more than what was reported on Jan. 1, 2002).

Lawrence County Regional Landfill added a new cell on Nov. 26, 2002 through Permit Modification #11.

New landfills proposed in Perry and Saline Counties

The need for capacity in Region Seven will be eased in the coming years by the opening of two landfills: West End Disposal Facility, Galatia, in October 2002 and Perry Ridge Landfill in DuQuoin.

West End Disposal Facility expects to operate for 40 years. The landfill has an initial design capacity of 14.5 million airspace cubic yards. The site was permitted to operate on Oct. 24, 2002.

Perry Ridge Landfill expects to operate for 20 years. This landfill has an initial design capacity of 14.9 million airspace cubic yards. It proposes to open in late 2003.

New capacity proposed

Saline County Landfill has been inactive since the beginning of 2003. It and Southern Illinois Regional Landfill both plan to expand.

In addition, a permit application for a new landfill in Williamson County, named Marion Ridge, has been submitted to Illinois EPA for consideration.

Landfills: Wastes Accepted 2002; Remaining Capacities Jan. 1, 2003

			Was	tes	Capa	city	Disp. Area	Close
	Municipality	County	Cu. Yds.	Rank ¹	Cu. Yds.	Rank ²	Acres	Year
Lawrence County Regional LF ◆	Sumner	Lawrence	268,977	38	9,614,000	19	42	2039
UD Perry Ridge Landfill ³	DuQuoin	Perry	0	N/A	0	N/A	141	2023
Saline County Landfill	Harrisburg	Saline	19,593	49	67,000	49	20.5	2006
Southern Illinois Regional Landfill **4	DeSoto	Jackson	1,117,400	11	3,793,000	33	113.4	2006
Wayne County Landfill, Ill. Inc.	Fairfield	Wayne	278,880	37	8,031,000	23	82.93	2032
NEW West End Disposal Facility 5	Thompsonville	Saline	9,657	50	24,289,000	6	125	2042
Totals			1,694,507		45,794,000			

- Two landfills accepted out-of-state wastes from Indiana, Kentucky and Missouri during 2002, totaling 411,573 gate cubic yards, or 24.2% of the region's total.
- ¹ Standing among 51 landfills that accepted wastes during 2002.
- ² Standing among 51 landfills that reported capacity as of 1-1-03.
- ³ Permit to develop granted 9-28-01.
- ⁴ Permit to operate Phase II side-slope cell approved as of 11-27-02; south unit expansion pending as of 9-10-03.
- ⁵ Permit to develop granted 5-16-01; site opened 10-24-02.
- UD = Under Development
- New = Landfill just opened.

Total remaining capacity (from table below) divided by total wastes accepted. Tells how long the region may be served by local landfills at current disposal rates, barring capacity adjustments, until capacity is depleted.

County agencies inspect facilities; investigate dumping

The Illinois EPA has delegated inspection authority to health departments in Jackson, Perry and Wayne counties. A multiple county delegated agent is Ambraw Valley Solid Waste Agency, on board in August 1999, inspecting Lawrence County Regional Landfill and several closed sites in Crawford, Lawrence and Richland counties.

Dele gation agreements authorize these agencies to conduct many of the duties that would otherwise have to be performed by the Illinois EPA field office: investigating and enforcing suspected violations of land pollution laws and reports of open dumping, and inspecting landfills, transfer stations and compost facilities permitted through the Agency's Bureau of Land. (Inspections also include industrial landfills, or monofills, and landfills that closed prior to 2000; none of which are included in this report.)

Transfer station's activity is underrepresented

In 2003, even though active transfer stations number only three, they nevertheless play an important role in such a large region having so few landfills. During 2002, two of the three facilities voluntarily reported handling nearly 60,000 tons of municipal wastes, an amount equal to about 3.4 percent of wastes landfilled in Region Seven that year. But since reporting is voluntary, the actual amount of wastes received at one facility in 2002 is unknown.

Transfer Stations: Wastes Handled 2002				
	Municipality	County	Tons	
Herrin Solid Waste 1	Herrin	Williamson	0	
Marion Transfer Station	Marion	Williamson	35,783	
Mt. Vernon TS	Mt. Vernon	Jefferson	22,296	
Total			58,079	
¹ Active, but waste receipts ι	unknown.			

New Earth: Region Seven's only compost site

The Region's one compost facility reported handling less than 1,059 tons of landscape waste, which is negligible compared to the municipal wastes that entered Region Seven's landfills in 2002, and 17.7 percent less than amount accepted the year before.

Ashalex Recycling Compost Site is under development as of April 4, 2002.

lity: Waste	s Accepted 2	2002
Municipality	County	Tons
Carterville	Williamson	1,059
		1,059
	Municipality	' '

Questions and Complaints

Illinois EPA Region Seven field office personnel investigate reports of suspected illegal waste disposal, and inspect the region's landfills, transfer stations and compost facilities, except in Crawford, Jackson, Perry, Lawrence, Richland and Wavne counties, where joint responsibility has been delegated to local authorities.

Questions or complaints concerning pollution control facilities, open dumping or other incidents should be directed to the office having jurisdiction over the site:

Illinois EPA 2309 W. Main St., Suite 116 Marion. IL 62959 Phone: 618-993-7200

Fax: 618-997-1281

Ambraw Valley Solid Waste Agency for Crawford, Lawrence & Richland counties

777th and State St., P.O. Box 62

Bridgeport, IL 62417 Phone: 618-945-7707 Fax: 618-945-7118

Jackson County Health Department 415 Health Dept. Road

P.O. Box 307

Murphysboro, IL 62966-0307 Phone: 618-684-3143, Ext. 138

Fax: 618-684-6023

Perry County Health Department 907 S. Main St., Box 49

Pincknevville, IL 62274-1700

Phone: 618-357-5371 Fax: 618-357-3190

Wavne County Health Department 405 N. Basin Road, Box 645

Fairfield, IL 62837 Phone: 618-842-5166 Fax: 618-842-3305

Municipal Waste Management Plans

The Solid Waste Planning and Recycling Act requires all Illinois counties and the city of Chicago to develop, adopt and implement 20-year municipal waste management plans.

Plans include programs and recommendations to achieve solid waste management goals, which typically include waste reduction, recycling, incineration and landfilling as program options.

The law requires each plan to include a program designed to recycle 15 percent of municipal wastes by the end of the third year of the program and 25 percent of municipal wastes by the end of the fifth year, depending upon the availability of markets.

Every five years, each plan must identify changes in planning areas, evaluate progress in plan implementation and, if necessary, revise plan recommendations and goals. The county also has the option of updating its solid waste generation rate. The plan is then submitted to the Illinois EPA for review and comment.

Five year plan updates have been adopted by Clay, Edwards, Franklin, Gallatin, Hardin, Jackson, Jefferson, Lawrence, Massac, Perry, Richland, Saline, Union, Wabash, Wayne, and White Counties.

No ten year plan updates have been completed.

Questions concerning these plans and their availability should be directed to the appropriate local administrators listed in Appendix K of this report.

Details concerning Region Seven landfills, transfer stations and compost facilities follow on pages R7.5 through R7.16.

Average recycling rate is 13.8 percent

The Agency does not regulate recycling nor does it possess any mechanism to compel county recycling coordinators to respond to Agency surveys seeking current recycling rates, or otherwise attest to the viability of local recycling programs.

Recycling rates in Southern Illinois were the lowest of all seven regions, probably because of inaccessible markets for recycled materials. Rates ranged from less than one to a high of 35 percent, yielding a multi-year average of 13.8 percent.

Five of 22 counties in the region offered data for 2002. The average recycling rate for counties reporting 2002 data was 19.2 percent, 5.9 percent above the region's multi-year average. ◆

Municipal Wastes Recycled						
	Estimated	Waste Ge		Waste	Waste Recycled	
County	Population	Tons	PCD	Tons	Percent	
Alexander	9,590	10,151	5.8	463	4.6	
Clay	14,450	12,778	4.8	2,989	23.4	
Edwards	6,950	7,823	6.2	2,735	35.0	
Franklin	40,679	30,841	4.1	4,720	15.3	
Gallatin	6,909	7,427	5.9	3	0.0	
Hamilton ¹	8,621	N/A	N/A	N/A	N/A	
Hardin	5,189	5,487	5.8	226	4.1	
Jackson ^{1 & 2}	59,612	59,051	5.4	14,199	24.0	
Jefferson	38,966	36,800	5.2	9,680	26.3	
Johnson	12,878	12,926	5.5	484	3.7	
Lawrence	15,452	12,972	4.6	1,000	7.7	
Massac	15,161	15,218	5.5	642	4.2	
Perry	21,368	16,430	4.2	1,847	11.2	
Pope	4,681	6,826	8.0	191	2.8	
Pulaski	7,348	7,644	5.7	328	4.3	
Richland	16,149	13,557	4.6	1,903	14.0	
Saline	26,551	24,422	5.0	2,441	10.0	
Union	18,293	18,362	5.5	766	4.2	
Wabash	12,731	14,518	6.2	2,955	20.4	
Wayne	17,151	11,581	3.7	1,479	12.8	
White	16,522	15,770	5.2	150	1.0	
Williamson	61,163	47,595	4.3	4,465	9.4	
Totals	436,414	388,179	4.9	53,666	13.8% ³	

¹ Hamilton County has not collected any data.

² Has residential and commercial recycling ordinances.

Regional average.

OTTIMO	nao County Da	ogional I and	J#11			
∠awrei	nce County Ro	egionai Land				
		3.5	County	Lawrence		
			icipality	Sumner U	750 E . 4	
			Location ation 🕿	Illinois Route 250, Road 5 618-936-9400	550 East	
		Hours of o		MonFri.: 7 a.m 4 p.m	· Sat · 7 a m - noc	nn .
		Wastes a	_	Municipal, nonhazardous)II
			ping fee	\$31.50 per ton	special	
			Owner	Waste Management of Illi	nois Inc.**	
		C	perator	Waste Management of Illi		
				<u> </u>		
			Facility	y Facts		
		Identification	number	1010100002		
	Design	capacity, airspace	e cu.yds.	4,788,000		
		nitted landfill are		75		
		nitted disposal are		42		
		itted elevation, fe		620		
		chate monitoring		1		
		ndwater monitori		23		
		lethane collection		None 36		
		ing, estimated by open Date/year		4-1-98 - 2039		
Permit Mo	d. #11 on 11-26-02, ap			4-1-70 - 2037		
				2000, 2001, 2002		
	TOTAL V	VASTES ACCEP			ATE WASTES A	CCEPTED
	gate cu. yds	tons	tons/day		tons	% of total
000	257,545	78,044	300	47,236	14,314	18
001	228,677	69,296	267	55,981	16,964	24
002	268,977	81,508	313	55,012	16,670	20
	of Origin: Illinois, Ind				e of Origin: Illino	
				n. 1, 2002 and Jan. 1,	_	,
		rtified gate cu. yd		9,684,000		935,000)
		rtified gate cu. yd		9,614,000		913,000)
		,	()	,,,,,,,,,,,,,,,,,,,,,,,,,,,,,,,,,,,,,,,		- , ,
		A	Audits and	Inspections		
	Solid Was	ste Mgt. Fees paid	l in 2002	\$70,918		
		st audited by Illir		3-20-01 & 5-13-02		
		Facility insp		Ambraw Valley Solid Wa Regional Office	ste Agency & Illin	nois EPA, Marion

Owner Operator

Waste Management of Illinois Inc.**

601 Madison Road

East St. Louis, IL 62201

Contact: Ernest H. Dennison or Joe Durako

2 618-271-6788 Ext. 122

Waste Management of Illinois Inc.**

601 Madison Road East St. Louis, IL 62201

Contact: Ernest H. Dennison or Joe Durako

☎ 618-271-6788 Ext. 122

^{**}A subsidiary of Waste Management Inc. Midwest, 1001 Fannin, Suite 4000, Houston, TX 77002 * 713-512-6200. New owner and operator as of March 28, 2002 and July 9, 2002. Permit 1994-529-LF, modification #9 and #10.

	Ridge Landfill		_			
				erry		
		Munici		ouQuoin		
				305 Sacred Heart Road		
		Locati		18-357-5599		
		Hours of ope		IonFri.: 7 a.m 5 p.n	n.; Sat.: // a.m n	oon
		Wastes acc		I/A		
				I/A		
				ERE Properties Inc.		
		Ор	erator P	erry Ridge Landfill Inc.		
			Facility 1	Facts		
		Identification nu	-	450105039		
	Design o	capacity, airspace c		4,872,900		
		nitted landfill area,	•	73		
		itted disposal area,		41		
		tted elevation, feet		16		
		hate monitoring st				
		dwater monitoring				
		ethane collection s		lares (under construction	n)	
		ng, estimated by la	-	`	11)	
		pen Date/year to		D* - 2023		
*Permit 20	00-064-LF issued 9-28					
1 CHIII 20	00-004-L1 Issued 3-28			-		
				2000, 2001, 2002		
		ASTES ACCEPTI		00-0-0-	TATE WASTES A	
	gate cu. yds	tons	tons/day	gate cu/yds.	tons	% of total
2000	0	0	0	0	0	0
2001	0	0	0	0	0	0
2002	0	0	0	0	0	0
2000 State	of Origin: N/A 200	1 State of Origin: N	/A 2002 S	tate of Origin: N/A		
			ities: Jan.	1, 2002 and Jan. 1	, 2003	
	Re	emaining Capac				(0)
		emaining Capac tified gate cu. yds.		0		(0)
	2002 cer		(tons)	0		(0)
	2002 cer	tified gate cu. yds. tified gate cu. yds.	(tons)	0		· · · · · · · · · · · · · · · · · · ·
	2002 cer 2003 cer	tified gate cu. yds. tified gate cu. yds. Au	(tons) (tons) dits and In	nspections		· · · · · · · · · · · · · · · · · · ·
	2002 cer 2003 cer Solid Wast	tified gate cu. yds. tified gate cu. yds. Au te Mgt. Fees paid i	(tons) (tons) dits and In 2002 \$	nspections		· · · · · · · · · · · · · · · · · · ·
	2002 cer 2003 cer Solid Wast	tified gate cu. yds. tified gate cu. yds. Au te Mgt. Fees paid i	(tons) (tons) dits and In 2002 \$ is EPA N	nspections 0	portmont & III:	(0)
	2002 cer 2003 cer Solid Wast	tified gate cu. yds. tified gate cu. yds. Au te Mgt. Fees paid i	(tons) (tons) dits and In 2002 \$ is EPA N ted by F	nspections	partment & Illinoi	(0)
	2002 cer 2003 cer Solid Wast	tified gate cu. yds. tified gate cu. yds. Au te Mgt. Fees paid i	(tons) (tons) dits and In 2002 \$ is EPA N ted by F	nspections 0 I/A erry County Health De legional Office	partment & Illinoi	(0)
Owner	2002 cer 2003 cer Solid Wast	tified gate cu. yds. tified gate cu. yds. Au te Mgt. Fees paid i	(tons) (tons) dits and In 2002 \$ is EPA N ted by F Conta	nspections 0 I/A Perry County Health De degional Office	partment & Illinoi	(0)
	2002 cer 2003 cer Solid Wast Las	tified gate cu. yds. tified gate cu. yds. Au te Mgt. Fees paid i	(tons) (tons) dits and In 2002 \$ is EPA N ted by F Conta	nspections 0 I/A erry County Health De degional Office cts perator	partment & Illinoi	(0)
GERE Pro	2002 cer 2003 cer Solid Wast Las	tified gate cu. yds. tified gate cu. yds. Au te Mgt. Fees paid i	(tons) (tons) dits and In 2002 \$ is EPA N ted by F Conta Op	nspections 0 I/A erry County Health De degional Office cts perator rry Ridge Landfill Inc.	partment & Illinoi	(0)
GERE Pro 290 S. Mai	2002 cer 2003 cer Solid Wass Las perties Inc. n Place, #101	tified gate cu. yds. tified gate cu. yds. Au te Mgt. Fees paid i	(tons) (tons) dits and In 2002 \$ is EPA N ted by F Conta Op Pe 29	nspections 0 I/A erry County Health De legional Office cts perator rry Ridge Landfill Inc. 0 S. Main Place, #101	partment & Illinoi	(0)
290 S. Mai Carol Strea	2002 cer 2003 cer Solid Wast Las	tified gate cu. yds. tified gate cu. yds. Au te Mgt. Fees paid i	(tons) (tons) dits and In 2002 \$ is EPA N ted by F Conta Op Pe 29 Ca	nspections 0 I/A erry County Health De degional Office cts perator rry Ridge Landfill Inc.	partment & Illinoi	(0)

Saline						
			County Sal	ne		
		Mun	•	risburg		
]	Location 500	0 Whitesville Road		
		Loc	cation 🕿 618	-252-0237		
		Hours of o	peration Mo	nFri.: 7 a.m 4 p.m	.; Sat.: 8 a.m 11	l a.m.*
		Wastes	accepted Mu	nicipal, nonhazardous	special	
		Tip	oping fee \$33	.50 per ton		
			Owner Sal	ne County Landfill IL	Inc.**	
		(Operator Sal	ne County Landfill IL	Inc.**	
*Site inac	tive in 2003, as it waits	for permits to be i	issued (see below)	,		
			Facility Fa	acts		
		Identification	number 165	8080001		
	Design	capacity, airspac	e cu.yds. 2,1	15,000		
	Total peri	nitted landfill ar	ea, acres 29.	2		
	Pern	nitted disposal ar	ea, acres 20.	5*		
	Highest perm	itted elevation, f	'eet (msl) 478			
	Lead	chate monitoring	stations 6			
		ndwater monitori	_			
		lethane collection		place active system, 9	wells	
	Years remain	Years remaining, estimated by landfill				
Date/year to open Date/year to close 9-15						
reduced ir	Date/year to ing granted in 2000 for a 2002. ***Illinois EPA	a 4.6-million-cubic permits for latera	r to close 9-1 - yard expansion t 1 (Unit 2) and vert	ical expansions pendir		
reduced ir	ing granted in 2000 for a 2002. ***Illinois EPA	a 4.6-million-cubic permits for latera Wastes	r to close 9-1 - yard expansion t 1 (Unit 2) and vert 5 Received: 20	nat could extend landfical expansions pendir	ng per Log #2001-	362 and Log #20
reduced ir	ing granted in 2000 for a 2002. ***Illinois EPA	wastes WASTES ACCEP	r to close 9-1 - yard expansion t 1 (Unit 2) and vert Received: 20	nat could extend landfical expansions pendir 00, 2001, 2002 OUT-OF-ST	ag per Log #2001-	362 and Log #200
reduced in 113.	ing granted in 2000 for a 2002. ***Illinois EPA TOTAL V gate cu. yds	Wastes VASTES ACCEP	r to close 9-1 - yard expansion t 1 (Unit 2) and vert 5 Received: 20 TED	nat could extend landfical expansions pendir 00, 2001, 2002 OUT-OF-ST gate cu/yds.	ATE WASTES A	362 and Log #200 ACCEPTED % of total
reduced ir 113.	TOTAL V gate cu. yds 253,318	Wastes WASTES ACCEP tons 76,763	r to close 9-1 - yard expansion t 1 (Unit 2) and vert S Received: 20 TED tons/day 295	nat could extend landfical expansions pendir 00, 2001, 2002 OUT-OF-ST gate cu/yds. 15,202	ATE WASTES A tons 4,607	362 and Log #200 ACCEPTED % of total
2000 2001	TOTAL V gate cu. yds 177,803	Wastes VASTES ACCEP tons 76,763 53,880	r to close 9-1 - yard expansion t 1 (Unit 2) and vert Received: 20 TED tons/day 295 207	nat could extend landfical expansions pendir 00, 2001, 2002 OUT-OF-ST gate cu/yds. 15,202 22,402	ATE WASTES A tons 4,607 6,788	362 and Log #200 ••••••••••••••••••••••••••••••••••
2000 2001 2002	TOTAL V gate cu. yds 253,318 177,803 19,593	Wastes WASTES ACCEP tons 76,763 53,880 5,937	r to close 9-1 - yard expansion t 1 (Unit 2) and vert S Received: 20 TED tons/day 295 207 23	nat could extend landfical expansions pendir 00, 2001, 2002 OUT-OF-ST gate cu/yds. 15,202 22,402 0	ATE WASTES A tons 4,607 6,788	362 and Log #200 CCEPTED % of total 6 13 0
2000 2001 2002	TOTAL V gate cu. yds 253,318 177,803 19,593 e of Origin: Illinois, Ke	Wastes WASTES ACCEP tons 76,763 53,880 5,937 ntucky 2001 St	r to close 9-1 - yard expansion t 1 (Unit 2) and vert S Received: 20 TED tons/day 295 207 23 tate of Origin: Illin	nat could extend landfical expansions pendir 00, 2001, 2002 OUT-OF-ST gate cu/yds. 15,202 22,402 0 nois, Kentucky 200	ATE WASTES A tons 4,607 6,788 0 2 State of Origin:	362 and Log #200 CCEPTED % of total 6 13 0
2000 2001 2002	TOTAL V gate cu. yds 253,318 177,803 19,593 e of Origin: Illinois, Ke	Wastes WASTES ACCEP tons 76,763 53,880 5,937 ntucky 2001 Stemaining Cap	r to close 9-1 - yard expansion to l (Unit 2) and verto served: 20 TED tons/day 295 207 23 tate of Origin: Illinacities: Jan. 1	nat could extend landfical expansions pendir 00, 2001, 2002 OUT-OF-ST gate cu/yds. 15,202 22,402 0 nois, Kentucky 200 , 2002 and Jan. 1	ATE WASTES A tons 4,607 6,788 0 2 State of Origin:	362 and Log #200 CCEPTED % of total 6 13 0 Illinois only
2000 2001 2002	TOTAL V gate cu. yds 253,318 177,803 19,593 e of Origin: Illinois, Ke	Wastes Wastes VASTES ACCEP tons 76,763 53,880 5,937 ntucky 2001 St Cemaining Cap	r to close 9-1 r- yard expansion to 1 (Unit 2) and verton serious Received: 20 rece	nat could extend landfical expansions pendir 00, 2001, 2002 OUT-OF-ST gate cu/yds. 15,202 22,402 0 nois, Kentucky 200 , 2002 and Jan. 1 56,000	ATE WASTES A tons 4,607 6,788 0 2 State of Origin:	362 and Log #200 ACCEPTED % of total 6 13 0 Illinois only
2000 2001 2002 2000 State	TOTAL V gate cu. yds 253,318 177,803 19,593 e of Origin: Illinois, Ke R 2002 ce 2003 ce	Wastes Wastes WASTES ACCEP tons 76,763 53,880 5,937 ntucky 2001 Stemaining Cap rtified gate cu. your stified g	r to close 9-1 r- yard expansion to 1 (Unit 2) and vertous Received: 20 TED tons/day 295 207 23 tate of Origin: Illinocities: Jan. 1 ds. (tons) ds. (tons)	nat could extend landfical expansions pendir 00, 2001, 2002 OUT-OF-ST gate cu/yds. 15,202 22,402 0 nois, Kentucky 200 , 2002 and Jan. 1 56,000 67,000	ATE WASTES A tons 4,607 6,788 0 2 State of Origin:	362 and Log #200 CCEPTED % of total 6 13 0 Illinois only
2000 2001 2002 2000 State	TOTAL V gate cu. yds 253,318 177,803 19,593 e of Origin: Illinois, Ke	Wastes WASTES ACCEP tons 76,763 53,880 5,937 ntucky 2001 St Remaining Cap rtified gate cu. yo waste settlement	r to close 9-1 - yard expansion to l (Unit 2) and verto served: 20 - TED tons/day - 295 - 207 - 23 - tate of Origin: Illinocities: Jan. 1 - ds. (tons)	nat could extend landfical expansions pendir 00, 2001, 2002 OUT-OF-ST gate cu/yds. 15,202 22,402 0 nois, Kentucky 200 , 2002 and Jan. 1 56,000 67,000 waste received.	ATE WASTES A tons 4,607 6,788 0 2 State of Origin:	362 and Log #200 ACCEPTED % of total 6 13 0 Illinois only
2000 2001 2002 2000 State	TOTAL V gate cu. yds 253,318 177,803 19,593 e of Origin: Illinois, Ke R 2002 ce 2003 ce increase reported due to	Wastes Vastes Va	r to close 9-1 r- yard expansion to 1 (Unit 2) and verton to 1 (Unit 2)	nat could extend landfical expansions pendir 00, 2001, 2002 OUT-OF-ST gate cu/yds. 15,202 22,402 0 nois, Kentucky 200 , 2002 and Jan. 1 56,000 67,000 waste received.	ATE WASTES A tons 4,607 6,788 0 2 State of Origin:	362 and Log #200 ACCEPTED % of total 6 13 0 Illinois only
2000 2001 2002 2000 State	TOTAL V gate cu. yds 253,318 177,803 19,593 e of Origin: Illinois, Ke R 2002 ce 2003 ce increase reported due to	Wastes Wastes WASTES ACCEP tons 76,763 53,880 5,937 ntucky 2001 St Remaining Cap rtified gate cu. yo waste settlement	to close 9-1 - yard expansion to 1 (Unit 2) and vertes Received: 20 TED tons/day 295 207 23 tate of Origin: Illinacities: Jan. 1 ds. (tons) being greater than Audits and Insection 1000 1100 1100 1100 1100 1100 1100 11	nat could extend landfical expansions pendir 00, 2001, 2002 OUT-OF-ST gate cu/yds. 15,202 22,402 0 nois, Kentucky 200 , 2002 and Jan. 1 56,000 67,000 waste received. pections ,131	ATE WASTES A tons 4,607 6,788 0 2 State of Origin: , 2003	362 and Log #200 ACCEPTED % of total 6 13 0 Illinois only
2000 2001 2002 2000 State	TOTAL V gate cu. yds 253,318 177,803 19,593 e of Origin: Illinois, Ke R 2002 ce 2003 ce increase reported due to	Wastes Vastes Va	r to close 9-1 r- yard expansion to 1 (Unit 2) and verton to 1 (Unit 2)	00, 2001, 2002 OUT-OF-ST gate cu/yds. 15,202 22,402 0 nois, Kentucky 200 67,000 waste received. pections ,131 7-00, 7-9-01 & 6-24-0	ATE WASTES A tons 4,607 6,788 0 2 State of Origin: , 2003	362 and Log #200 **CCEPTED % of total 6 13 0 Illinois only 17,000) 20,000)
2000 2001 2002 2000 State	TOTAL V gate cu. yds 253,318 177,803 19,593 e of Origin: Illinois, Ke R 2002 ce 2003 ce increase reported due to	Wastes Wastes WASTES ACCEP tons 76,763 53,880 5,937 ntucky 2001 St Remaining Cap rtified gate cu. yo waste settlement	r to close 9-1 r- yard expansion to 1 (Unit 2) and verton to 1 (Unit 2)	nat could extend landfical expansions pendir 00, 2001, 2002 OUT-OF-ST gate cu/yds. 15,202 22,402 0 nois, Kentucky 200 , 2002 and Jan. 1 56,000 67,000 waste received. pections ,131	ATE WASTES A tons 4,607 6,788 0 2 State of Origin: , 2003	362 and Log #20 **CCEPTED ** of total 6 13 0 Illinois only 17,000) 20,000)
2000 2001 2002 2000 State	TOTAL V gate cu. yds 253,318 177,803 19,593 e of Origin: Illinois, Ke R 2002 ce 2003 ce increase reported due to	Wastes Vastes Va	r to close 9-1 r- yard expansion to 1 (Unit 2) and verton to 1 (Unit 2)	00, 2001, 2002 OUT-OF-ST gate cu/yds. 15,202 22,402 0 10is, Kentucky 200 67,000 waste received. pections ,131 7-00, 7-9-01 & 6-24-0 ptian Health Dept. & I	ATE WASTES A tons 4,607 6,788 0 2 State of Origin: , 2003	362 and Log #20 **CCEPTED ** of total 6 13 0 Illinois only 17,000) 20,000)
2000 2001 2002 2000 State	TOTAL V gate cu. yds 253,318 177,803 19,593 e of Origin: Illinois, Ke R 2002 ce 2003 ce increase reported due to	Wastes Vastes Va	to close 9-1 - yard expansion to l (Unit 2) and verto l (Unit 2) and ver	00, 2001, 2002 OUT-OF-ST gate cu/yds. 15,202 22,402 0 10is, Kentucky 200 67,000 waste received. pections ,131 7-00, 7-9-01 & 6-24-0 ptian Health Dept. & I	ATE WASTES A tons 4,607 6,788 0 2 State of Origin: , 2003	362 and Log #20 **CCEPTED ** of total 6 13 0 Illinois only 17,000) 20,000)
2000 2001 2002 2000 State Capacity	TOTAL V gate cu. yds 253,318 177,803 19,593 e of Origin: Illinois, Ke R 2002 ce 2003 ce increase reported due to	Wastes Vastes Va	to close 9-1 - yard expansion to l (Unit 2) and verto l (Unit 2) and ver	00, 2001, 2002 OUT-OF-ST gate cu/yds. 15,202 22,402 0 nois, Kentucky 200 67,000 waste received. pections ,131 7-00, 7-9-01 & 6-24-0 ptian Health Dept. & I	ATE WASTES A tons 4,607 6,788 0 2 State of Origin: , 2003 ((()	362 and Log #200 **CCEPTED % of total 6 13 0 Illinois only 17,000) 20,000)
2000 2001 2002 2000 State Capacity Owner Saline Co	TOTAL V gate cu. yds 253,318 177,803 19,593 of Origin: Illinois, Ke R 2002 ce 2003 ce increase reported due to	Wastes Vastes Va	to close 9-1 - yard expansion to l (Unit 2) and verto l (Unit 2) and ver	nat could extend landfical expansions pendir 00, 2001, 2002 OUT-OF-ST gate cu/yds. 15,202 22,402 0 nois, Kentucky 200 67,000 waste received. pections ,131 7-00, 7-9-01 & 6-24-0 ptian Health Dept. & I	ATE WASTES A tons 4,607 6,788 0 2 State of Origin: , 2003 ((()	362 and Log #20 **CCEPTED ** of total 6 13 0 Illinois only 17,000) 20,000)
2000 2001 2002 2000 State Capacity Owner Saline Co 5000 Whi Harrisbur,	TOTAL V gate cu. yds 253,318 177,803 19,593 e of Origin: Illinois, Ke R 2002 ce 2003 ce increase reported due to Solid Was La unty Landfill IL Inc.** tesville Road g, IL 62946	Wastes Vastes Va	r to close 9-1 r- yard expansion to 1 (Unit 2) and vertous Received: 20 TED tons/day 295 207 23 tate of Origin: Illinous Recities: Jan. 1 ds. (tons) being greater than Audits and Insertion Reparts 1 (Sected by Eye) Contact Ope Salin 5000 Harri	nat could extend landfical expansions pendir 00, 2001, 2002 OUT-OF-ST gate cu/yds. 15,202 22,402 0 nois, Kentucky 200 , 2002 and Jan. 1 56,000 67,000 waste received. pections ,131 7-00, 7-9-01 & 6-24-0 potian Health Dept. & I	ATE WASTES A tons 4,607 6,788 0 2 State of Origin: , 2003 ((((((((((((((((((362 and Log #200 **CCEPTED % of total 6 13 0 Illinois only 17,000) 20,000)
2000 2001 2002 2000 State Capacity Owner Saline Co 5000 Whi Harrisbur,	TOTAL V gate cu. yds 253,318 177,803 19,593 e of Origin: Illinois, Ke R 2002 ce 2003 ce increase reported due to Solid Was La unty Landfill IL Inc.** tesville Road g, IL 62946 Kenneth Wuehler	Wastes Vastes Va	to close 9-1 - yard expansion to 1 (Unit 2) and verto 2 (Unit 2) and ver	nat could extend landfical expansions pendir 00, 2001, 2002 OUT-OF-ST gate cu/yds. 15,202 22,402 0 nois, Kentucky 200 67,000 waste received. pections ,131 7-00, 7-9-01 & 6-24-0 potian Health Dept. & I s rator ne County Landfill IL I Whitesville Road	ATE WASTES A tons 4,607 6,788 0 2 State of Origin: , 2003 ((((((((((((((((((362 and Log #200 **CCEPTED % of total 6 13 0 Illinois only 17,000) 20,000)

**A subsidiary of Allied Waste Industries Inc., 15880 N. Greenway-Hayden Loop, Suite 100, Scottsdale, AZ 85260 * 480-627-

Southern Illinois Regional Landfill County Jackson Municipality DeSoto Location 1540 Landfill Road Location 2 618-867-2356 Hours of operation Mon.-Fri.: 6:30 a.m. - 4 p.m.; Sat.: 6:30 a.m. - noon Wastes accepted Municipal, nonhazardous special Tipping fee \$7.50 per cubic yard Owner Southern Illinois Regional Landfill Inc.** Operator Southern Illinois Regional Landfill Inc.**

Facili	Facility Facts		
Identification number	0770200002		
Design capacity, airspace cu.yds.	4,400,000		
Total permitted landfill area, acres	147 (290.5 pending)		
Permitted disposal area, acres	113.4		
Highest permitted elevation, feet (msl)	520		
Leachate monitoring stations	6		
Groundwater monitoring wells	51		
Methane collection system	Gas-to-energy (planned)		
Years remaining, estimated by landfill	3		
Date/year to open Date/year to close	1975 - 2006		

Log #2002-280 (expansion of South Unit) will increase footprint by 143.5 acres and add 22.9 million cubic yards of airspace, adding 29 years life expectancy. This permit application is pending as of 8-23-03.

Wastes Received: 2000, 2001, 2002

	TOTAL WASTES ACCEPTED			OUT-OF-STATE WASTES ACCEPTED		
	gate cu. yds	tons	tons/day	gate cu/yds.	tons	% of total
2000	1,109,000	336,061	1,293	337,388	102,239	30
2001	1,135,200	344,000	1,323	346,540	105,012	31
2002	1,117,400	338,606	1,302	356,561	108,049	32
2000 State	of Origin: Illinois K	antucky Missouri	2001 State of Or	igin: Illingis Kantu	eky Missouri	2002 State of Origin

2000 State of Origin: Illinois, Kentucky, Missouri 2001 State of Origin: Illinois, Kentucky, Missouri 2002 State of Origin: Illinois, Kentucky, Missouri

Remaining C	apacities: .	Jan. 1, 2002	and Jan.	1, 2003
-------------	--------------	--------------	----------	---------

2002 certified gate cu. yds. (tons)	4,933,000	(1,495,000)
2003 certified gate cu. yds. (tons)	3,793,000	(1,149,000)

Permit Mod. #23 and #27 permitted Cell J and Phase II side slope cell to operate as of 1-15-02 and 11-27-02.

Audits and Inspections

Solid Waste Mgt. Fees paid in 2002	\$300,150
Last audited by Illinois EPA	3-28-00, 7-10-01 & 6-25-02
F214-1	I I C (II I/I D) (O III' ' EDAM '

Facility inspected by Jackson County Health Department & Illinois EPA, Marion Regional Office

Contacts

vner Operator

Southern Illinois Regional Landfill Inc.** Southern Illinois Regional Landfill Inc.**

 1540 Landfill Road
 1540 Landfill Road

 DeSoto, IL 62924
 DeSoto, IL 62924

 Contact: Gary Pearson
 Contact: Gary Pearson

 ☎ 618-867-2356
 ☎ 618-867-2356

**A subsidiary of Republic Services Inc., 110 SE 6th St., Suite 2800, Ft. Lauderdale, FL 33301 * 954-769-2400

Wayne County Landfill, Ill. Inc.

County	Wayne
Municipality	Fairfield
Location	State Route 15 West RR 1
Location 🖀	618-842-4294
Hours of operation	MonFri.: 7 a.m 3 p.m.; Sat.: 7 a.m 11 a.m.
Wastes accepted	Municipal, nonhazardous special
Tipping fee	\$26 per ton
Owner	Wayne County Landfill, Ill. Inc.**
Operator	Wayne County Landfill, Ill. Inc.**

Facility Facts			
Identification number	1918040003		
Design capacity, airspace cu.yds.	6,239,276.5		
Total permitted landfill area, acres	182.7		
Permitted disposal area, acres	82.93		
Highest permitted elevation, feet (msl)	530		
Leachate monitoring stations	4		
Groundwater monitoring wells	32		
Methane collection system	Flares (planned)		
Years remaining, estimated by landfill	29*		
Date/year to open Date/year to close	1989 - 2032		

^{*}Waste relocation reduced total remaining capacity. Volume is not reflected in gate yards received and site life is shortened. Actual life of site is still approximately 29 years. Permit Mod. #16 on 12-12-02 approved Area IIC to operate.

Wastes Received: 2000, 2001, 2002

	TOTAL WASTES ACCEPTED		OUT-OF-STATE WASTES ACCEPTED			
	gate cu. yds	tons	tons/day	gate cu/yds.	tons	% of total
2000	318,210	96,427	371	123	37	0
2001	448,161	135,806	522	0	0	0
2002	278,880	84,509	325	0	0	0
2000 State	e of Origin: Illinois, Ind	liana 2001 State	of Origin: Illinois or	nly 2002 State of	Origin: Illinois only	y

Remaining Capacities: Jan. 1, 2002 and Jan. 1, 2003 2002 certified gate cu. yds. (tons) 9,038,000 (2,739,000) 2003 certified gate cu. yds. (tons) 8,031,000 (2,434,000)

Audits and Inspections			
Solid Waste Mgt. Fees paid in 2002	\$153,317		
Last audited by Illinois EPA	10-31-00, 3-21-01 & 5-14-02		
Facility inspected by	Wayne County Health Department & Illinois EPA, Marion		

Contacts

OwnerOperatorWayne County Landfill, Ill. Inc.**Wayne Co

State Route 15 West, RR #1, Box 214

Fairfield, IL 62837 Contact: Ken Wuehler 618-842-4294 Wayne County Landfill, Ill. Inc.** State Route 15 West, RR #1, Box 214

Fairfield, IL 62837 Contact: Ken Wuehler ☎ 618-842-4294

**A subsidiary of Allied Waste Industries Inc., 15880 N. Greenway-Hayden Loop, Suite 100, Scottsdale, AZ 85260 * 480-627-2700. Regional Office: 13832 S. Kostner, Crestwood, IL 60445 * 708-824-3060

West End Disposal Facility (New) County Saline Municipality Thompsonville Location 1710 McFarland Road Location 2 618-268-9412 Hours of operation Mon.-Fri.: 6 a.m. - 4 p.m.; Sat.: 7 a.m. - 3 p.m. Wastes accepted Municipal, nonhazardous special Upon request Tipping fee Owner Landfill L.L.C. Operator Landfill L.L.C. **Facility Facts Identification number** 1650155005 Design capacity, airspace cu.yds. 14,464,000 Total permitted landfill area, acres 252 Permitted disposal area, acres 125 Highest permitted elevation, feet (msl) 505 **Leachate monitoring stations** 5 Groundwater monitoring wells 33 Methane collection system None Years remaining, estimated by landfill 40 Date/year to open -- Date/year to close 10-25-02 - 2042 *Permit to develop granted May 16, 2001 and to operate on Oct. 25, 2002. Wastes Received: 2000, 2001, 2002 TOTAL WASTES ACCEPTED OUT-OF-STATE WASTES ACCEPTED tons/day % of total gate cu. yds tons gate cu/yds. tons 2000 0 0 0 0 0 2001 0 0 0 0 0 0 2002 9,657 2,926 11 0 0 0 2000 State of Origin: N/A 2001 State of Origin: N/A 2002 State of Origin: Illinois only Remaining Capacities: Jan. 1, 2002 and Jan. 1, 2003 2002 certified gate cu. yds. (tons) (0)24,289,000 2003 certified gate cu. yds. (tons) (7,360,000)**Audits and Inspections** Solid Waste Mgt. Fees paid in 2002 \$125 Last audited by Illinois EPA N/A Facility inspected by Eyptian Health Dept. & Illinois EPA, Marion Regional Office **Contacts** Owner Operator Landfill L.L.C. Landfill L.L.C. 105 S. Commercial St., P.O. Box 544 P.O. Box 544, 105 S. Commercial St. Harrisburg, IL 62946 Harrisburg, IL 62946 Contact: Robert C. Wilson Contact: Robert C. Wilson

2 618-252-1776

2 618-252-1776

Ashalex Recycling C & D Transfer Station (Under Development) County Williamson Municipality Marion Location Abandoned county road near Skyline Road Location 2 Hours of operation Mon. - Fri.: 8 a.m. - 5 p.m. Wood, C & D debris Wastes accepted Tipping fee N/A Owner McVicker Enterprise Inc. Operator McVicker Custom Grinding Inc. **Facility Facts Identification number** 1990555107 Opened, year UD Facility acreage N/A Permit 2001-136-DE issued on 2-19-02 to develop site. Wastes Received: 2000, 2001, 2002 Tons per year Tons per day (average) 2000 0 2001 0 0 0 2002 0 **Inspections** Facility inspected by Illinois EPA, Marion Regional Office **Contacts** Owner Operator McVicker Enterprise Inc. McVicker Custom Grinding Inc. Jim McVicker Jim McVicker 111 S. McVicker Dr. 111 S. McVicker Dr. Energy, IL 62933 Energy, IL 62933 **2** 618-942-3880 **2** 618-942-3880

Herrin Solid Waste Transfer Station (Active) County Williamson Municipality Herrin Location Cemetery Road & College Street Location 2 Hours of operation Mon. - Fri.: 6 a.m. - 3 p.m.; Sat.: 8 a.m. - 11:30 a.m.* Wastes accepted Municipal Tipping fee N/A Owner City of Herrin, Mayor Operator Southern Illinois Transfer Stations Inc.** *Rebuilt in 2000 and re-opened in March 2001. **Facility Facts Identification number** 1990400014 Re-opened 2001* Opened, year Facility acreage *Supplemental permit approved a facility re-development plan on 11-12-99 and waste acceptance on 3-22-01. Wastes Received: 2000, 2001, 2002 Tons per year Tons per day (average) 2000 0 2001 0 0 2002 0 0 Active, but waste receipts unknown. **Inspections** Facility inspected by Illinois EPA, Marion Regional Office **Contacts** Owner Operator City of Herrin, Mayor Southern Illinois Transfer Stations Inc.** 300 N. Park Ave. 716 Skyline Drive Herrin, IL 62948 Marion, IL 62959 **2** 618-942-6166 **2** 618-997-9561 **A subsidiary of Midwest Waste

Marion Transfer Station (Active) County Williamson Municipality Marion 1410 W. Longstreet Road Location 618-993-8029 Location 2 Hours of operation Mon. - Fri.: 8 a.m. - 4 p.m.; Sat.: 8 a.m. - noon Wastes accepted Municipal Tipping fee N/A Owner City of Marion Operator Continental Waste Industries of Illinois Inc.** **Facility Facts Identification number** 1998560011 Opened, year 1987 Facility acreage 2.9 Wastes Received: 2000, 2001, 2002

	Tons per year	Tons per day (average)
2000	0	0
2001	0	0
2002	35,783	115

Inspections

Facility inspected by Illinois EPA, Marion Regional Office

Contacts

Operator

City of Marion Continental Waste Industries of Illinois Inc.**

100 Tower Square Plaza 1540 Landfill Road

Marion, IL 62959 DeSoto, IL 62924

618-997-2592 618-867-2356

^{**}A subsidiary of Republic Services Inc., 110 SE 6th St., Suite 2800, Ft. Lauderdale, FL 33301 * 954-769-2400

Mt. Vernon Transfer Station (Active) County Jefferson Municipality Mt. Vernon Location 1106 Rackaway Location 2 618-242-3654 Hours of operation Mon. - Fri.: 8 a.m. - 4 p.m.; Sat.: 8 a.m. - noon Wastes accepted Municipal* Tipping fee N/A Owner Republic Services Inc. Operator Continental Waste Industries of Illinois Inc.** *Restricted to wastes generated within Mt. Vernon's city limits. **Facility Facts Identification number** 0818100011 1985 Opened, year Facility acreage 7.8 Wastes Received: 2000, 2001, 2002 Tons per year Tons per day (average) 2000 0 2001 0 0 22,296 2002 75 **Inspections** Facility inspected by Illinois EPA, Marion Regional Office

Contacts

Owner	Operator

Republic Services Inc.
Will Flower

110 S.E. 6th St., 28th Floor Ft. Lauderdale, Fla. 33301

2 954-769-2400

Continental Waste Industries of Illinois Inc.**

1540 Landfill Road DeSoto, IL 62924 ☎ 618-867-2356

**A subsidiary of Republic Services Inc., 110 SE 6th St., Suite 2800, Ft. Lauderdale, FL 33301 * 954-769-2400

	post Site (Unde	Williamson	
	County Municipality	Williamson Marion	
	Location	Abandoned county road nea	r Skylina Driva
	Location 2	N/A	i Skyllic Diive
	Hours of operation	MonFri.: 8 a.m 5 p.m.	
	Wastes Accepted	Grass, Leaves, Brush	
	Owner	McVicker Enterprise Inc.	
	Operator	McVicker Custom Grinding	Inc.
Maximum capacity 1,500 tons/year.			
Facility Facts			
Id	dentification number	1990555107	
Date/Year Oper	n - Date/Year Closed	UD -	
	Permit Expires	4-1-07	
]	Facility Inspected By	Illinois EPA, Marion Region	nal Office
Development and construction permit			
Landscape Waste Received (cu. yds)		•	•
Grass	,	Leaves	Brush
cu. yds.		cu. yds.	cu. yds.
2000 0		0	0
2001 0		0	0
2002 0		0	0
Total Landscape Waste Received (to	ons): 2000, 2001 & 200	2	
	2000 tons per year		0
	2001 tons per year		0
	2002 tons per year	(0
0000 A 4 T. UC 11 (. L.	2002 tons per year	(
2002 Amounts Used/Sold (cubic yar	2002 tons per year ds)		0
2002 Amounts Used/Sold (cubic yar	2002 tons per year ds)	Composted	Chipped/Shredded
2002 Amounts Used/Sold (cubic yar Land Reclam	2002 tons per year ds)		0
·	2002 tons per year ds)	Composted	Chipped/Shredded
Land Reclam	2002 tons per year ds) ation Cover	Composted ()	Chipped/Shredded
Land Reclam Daily Landfill (2002 tons per year ds) ation Cover	Composted 0 0	Chipped/Shredded 0 0
Land Reclam Daily Landfill (Final Landfill (2002 tons per year ds) ation Cover Cover aping	Composted 0 0 0	Chipped/Shredded 0 0 0
Land Reclam Daily Landfill (Final Landfill (Landsca Land Application at Agronomic I	2002 tons per year ds) ation Cover Cover aping Rates	Composted 0 0 0 0 0 0	Chipped/Shredded 0 0 0 0 0 0
Land Reclam Daily Landfill (Final Landfill (Landsca Land Application at Agronomic I	2002 tons per year ds) ation Cover Cover aping Rates Other	Composted 0 0 0 0 0 0 0 0	Chipped/Shredded 0 0 0 0 0 0 0
Land Reclam Daily Landfill (Final Landfill (Landsca Land Application at Agronomic I	2002 tons per year ds) ation Cover Cover aping Rates	Composted 0 0 0 0 0 0	Chipped/Shredded 0 0 0 0 0 0
Land Reclam Daily Landfill (Final Landfill (Landsca Land Application at Agronomic I C	2002 tons per year ds) ation Cover Cover aping Rates Other	Composted 0 0 0 0 0 0 0 0	Chipped/Shredded 0 0 0 0 0 0 0
Land Reclam Daily Landfill (Final Landfill (Landsca Land Application at Agronomic I TO	2002 tons per year ds) ation Cover Cover aping Rates Other	0 0 0 0 0 0 0 0	Chipped/Shredded 0 0 0 0 0 0 0
Land Reclam Daily Landfill (Final Landfill (Landsca Land Application at Agronomic I	2002 tons per year ds) ation Cover Cover aping Rates Other	Composted 0 0 0 0 0 0 0 0	Chipped/Shredded 0 0 0 0 0 0 0
Land Reclam Daily Landfill (Final Landfill (Landsca Land Application at Agronomic I TO Contacts Owner McVicker Enterprise Inc.	2002 tons per year ds) ation Cover Cover aping Rates Other	Composted 0 0 0 0 0 0 0 0 0 O O O O O O O O O O	Chipped/Shredded 0 0 0 0 0 0 0 0
Land Reclam Daily Landfill C Final Landfill C Landsca Land Application at Agronomic I TO Contacts Owner McVicker Enterprise Inc. Jim McVicker	2002 tons per year ds) ation Cover Cover aping Rates Other	Composted 0 0 0 0 0 0 0 0 0 O O O O O O J O O O J O O J O O O O	Chipped/Shredded 0 0 0 0 0 0 0 0
Land Reclam Daily Landfill C Final Landfill C Landsca Land Application at Agronomic I TO Contacts Owner McVicker Enterprise Inc.	2002 tons per year ds) ation Cover Cover aping Rates Other	Composted 0 0 0 0 0 0 0 0 0 O O O O O O O O O O	Chipped/Shredded 0 0 0 0 0 0 0 0

	County Williamson	
	Municipality Carterville	
	Location 11189 Samuel Ro	oad
	Location 618-985-5007	
Hou	rs of operation Wed. & Sun: No	oon to 4 p.m.; by appointment 8 a.m 6 p.m
	seven days a wee	ek
W	astes Accepted Grass, Leaves, B	rush
	Owner New Earth	
	Operator New Earth	
Facility Facts		
Identifi	cation number 1998520006	
Date/Year Open - Dat	te/Year Closed 4-4-90 -	
I	Permit Expires 4-1-08	
Facility	y Inspected By Illinois EPA, Ma	rion Regional Office
Permit renewed for five more years as of 7-30	• •	
Landscape Waste Received (cu. yds): 2000), 2001 & 2002	
Grass	Leaves	Brush
cu. yds.	cu. yds.	cu. yds.
2000 400	3,037	1,172
2001 580	4,427	1,265
2002 300	3,837	1,120
Fotal Landscape Waste Receive d (tons): 2	2000 2001 & 2002	
_	tons per year	799
	tons per year	1,287
	2 tons per year	1,059
2002 Amounts Used/Sold (cubic yards)		
	Composted	Chipped/Shredded
Land Reclamation	0	0
		<u> </u>
Daily Landfill Cover	0	0
	0	
Daily Landfill Cover		0
Daily Landfill Cover Final Landfill Cover	0	0
Daily Landfill Cover Final Landfill Cover Landscaping	0 325	0 0 0
Daily Landfill Cover Final Landfill Cover Landscaping Land Application at Agronomic Rates	0 325 0	0 0 0 0
Daily Landfill Cover Final Landfill Cover Landscaping Land Application at Agronomic Rates Other	0 325 0 0	0 0 0 0
Daily Landfill Cover Final Landfill Cover Landscaping Land Application at Agronomic Rates Other	0 325 0 0	0 0 0 0
Daily Landfill Cover Final Landfill Cover Landscaping Land Application at Agronomic Rates Other TOTAL	0 325 0 0	0 0 0 0
Daily Landfill Cover Final Landfill Cover Landscaping Land Application at Agronomic Rates Other TOTAL	0 325 0 0 325	0 0 0 0
Daily Landfill Cover Final Landfill Cover Landscaping Land Application at Agronomic Rates Other TOTAL Contacts Owner	0 325 0 0 325 Operator	0 0 0 0
Daily Landfill Cover Final Landfill Cover Landscaping Land Application at Agronomic Rates Other TOTAL Contacts Owner New Earth	0 325 0 0 325 Operator New Earth	0 0 0 0 0

Solid Waste Landfills

Appendices A, B, C & D



Solid Waste Landfill's Owners and Operators Alphabetic by Facility

Landfill Name	Municipality	Owner	Operator	Status	Page
ADS/McLean County Landfill #2	Bloomington	American Disposal Services of Illinois 1	American Disposal Services of Illinois	1 A	R4.5
Brickyard Disp. and Recyc.	Danville	Brickyard Disposal and Recycling Inc. 1	Brickyard Disposal and Recycling Inc.	¹ A	R4.6
CDT Landfill Corp. Exp. Site	Joliet	CDT Landfill Corp.	CDT Landfill Corp.	С	R2.9
CID RDF #3 & #4	Chicago	Waste Management of Illinois Inc. ²	Waste Management of Illinois Inc. 2	Α	R2.10
Clinton Landfill #2	Clinton	Clinton Landfill Inc. 3	Clinton Landfill Inc. 3	Α	R4.7
Cottonwood Hills RDF	Marissa	Waste Management of Illinois Inc. 2	Waste Management of Illinois Inc. 2	Α	R6.5
Countryside Landfill	Grayslake	Countryside Landfill Inc. ²	Countryside Landfill Inc. ²	Α	R2.11
D & L Landfill	Greenville	D & L Landfill Inc.	D & L Landfill Inc.	Α	R6.6
DeKalb County Landfill	DeKalb	Waste Management of Illinois Inc. 2	Waste Management of Illinois Inc. ²	Α	R1.5
Envirofil of Illinois Landfill	Macomb	Waste Management of Illinois Inc. ²	Waste Management of Illinois Inc. ²	Α	R3.5
Environtech Inc.	Morris	Environtech Inc. ¹	Environtech Inc. ¹	Α	R2.12
ERC Coles County Landfill	Charleston	Environmental Reclamation Co. 1	Environmental Reclamation Co. ¹	Α	R4.8
Five Oaks Recyc. and Disp. Facility	Taylorville	Waste Management of Illinois Inc. ²	Waste Management of Illinois Inc. ²	A	R5.5
Freeport Municipal Landfill #4	Freeport	City of Freeport	City of Freeport	Α	R1.6
Illinois Landfill	Hoopeston	Illinois Landfill Inc. 1	Illinois Landfill Inc. ¹	Α	R4.9
Kankakee Recyc. and Disp. Facility	Chebanse	Waste Management of Illinois Inc. ²	Waste Management of Illinois Inc. ²	A	R2.13
Knox County Landfill #3	Oneida	Knox County Landfill Committee	Knox County Landfill #3	A	R3.6
LandComp Landfill	Ottawa	LandComp Corp. 1	LandComp Corp. 1	A	R1.7
Landcomp Landfill 33	Effingham	Landfill 33 Ltd. et. al.	Landfill 33 Ltd.	A	R4.10
Laraway Recyc. and Disp. Facility	Elwood	Waste Management of Illinois Inc. 2	Waste Management of Illinois Inc. ²	A	R2.14
	Sumner	Waste Management of Illinois Inc. 2	Waste Management of Illinois Inc. ²	A	R7.5
Lawrence County Regional LF		Lee County Landfill Inc. 1	Lee County Landfill Inc. 1		R1.8
Lee County Landfill Litchfield-Hillsboro Landfill	Dixon Litchfield	Envotech-Illinois LLC 1	Envotech-Illinois LLC 1	A	R1.6
		American Disposal Services of Illinois ¹		A 1 ,	R4.11
Livingston Landfill Mallard Lake Landfill	Pontiac Hanover Park	Forest Preserve Dist. of DuPage Co.	American Disposal Services of Illinois BFI Wst. Stms. of North America Inc.	' A ¹ C	R4.11
			2		
Milam Recyc. and Disp. Facility	East St. Louis	Waste Management of Illinois Inc. ²	Waste Management of Illinois Inc. 2	A	R6.7
Morris Community Landfill	Morris	City of Morris Onyx Orchard Hills Landfill Inc. 4	Community Landfill Co.	A	R2.16
Onyx Orchard Hills Landfill	Davis Junction	· /	Onyx Orchard Hills Landfill Inc. 4	A	R1.9
Onyx Valley View Landfill	Decatur	Onyx Valley View Landfill Inc. 4	Onyx Valley View Landfill Inc. 4	A	R4.12
Onyx Zion Landfill	Zion	Onyx Zion Landfill Inc. 4	Onyx Zion Landfill Inc. 4	A	R2.17
Peoria City/County Landfill #2	Brimfield	Joint City and County of Peoria	Peoria City/County LF #2 ²	A	R3.7
Peoria Disposal Co. #1	Peoria	Peoria Disposal Co.	Peoria Disposal Co.	A	R3.8
Perry Ridge Landfill	DuQuoin	GERE Properties Inc.	Perry Ridge Landfill Inc.	UD	R7.6
Pike County Landfill	Baylis	Pike County Landfill Inc.	Pike County Landfill Inc. 3	A	R5.7
Prairie Hill Recyc. and Disp. Facility	Morrison	Whiteside County	Waste Management of Illinois Inc. 2	A	R1.10
Prairie View Recyc. and Disp. Facility	Wilmington	Will County Land Use Department	Waste Management of Illinois Inc. ²	PP	R2.18
Quad Cities Landfill, Phase IV	Milan 	Millennium Waste Inc.	Millennium Waste Inc.	A	R3.9
RCS Landfill	Jerseyville	RCS Inc. ¹	RCS Inc. ¹	Α	R5.8
River Bend Prairie Landfill	Dolton	Land & Lakes Co.	Land & Lakes Co.	A	R2.19
Rochelle Municipal Landfill #2	Dement Twp.	City of Rochelle	Rochelle Waste Disposal	Α	R1.11
Roxana Landfill	Roxana	Roxana Landfill Authority Inc. 1	Roxana Landfill Authority Inc. 1	Α	R6.8
Salem Municipal Landfill #2	Salem	City of Salem, Mayor's Office	City of Salem, Public Works Office	A	R6.9
Saline County Landfill	Harrisburg	Saline County Landfill IL Inc.	Saline County Landfill IL Inc.	Α	R7.7
Sangamon Valley Landfill	Springfield	Sangamon Valley Landfill Inc.	Sangamon Valley Landfill Inc.	IA	R5.9
Settler's Hill Recyc. and Disp. Facility	Batavia	Kane Co. Dept. of Environmental Mgmt.	=	Α	R2.20
Sexton #2	Hillside	Congress Development Co.	John Sexton Sand & Gravel Corp.	Α	R2.21
South Chain of Rocks RDF-Phase 2 7		Waste Management of Illinois Inc. 2	Waste Management of Illinois Inc. 2	A	R6.10
Southern Illinois Regional Landfill	DeSoto	Southern Illinois Regional Landfill Inc. ³	Southern Illinois Regional Landfill Inc.	⁵ А	R7.8
Spoon Ridge Landfill	Fairview	BFI Wst. Stms. of North America Inc.	BFI Wst. Stms. of North America Inc.	' A	R3.10

Landfill Name	Municipality	Owner	Operator	Status	Page
Streator Area Landfill #3	Streator	Streator Area Landfill Inc. 1	Streator Area Landfill Inc. 1	Α	R4.13
Tazewell Recyc. and Disp. Facility	East Peoria	Waste Management of Illinois Inc. 2	Waste Management of Illinois Inc. 2	Α	R3.11
Upper Rock Island County Landfill	East Moline	Upper Rock Island County Landfill Inc.	¹ Upper Rock Island County Landfill Inc	:. 1	R3.12
Wayne County Landfill, Ill. Inc.	Fairfield	Wayne County Landfill, Ill. Inc. ¹	Wayne County Landfill, Ill. Inc. 1	Α	R7.9
West End Disposal Facility ⁸	Thompsonville	Landfill L.L.C.	Landfill L.L.C.	Α	R7.10
Wheatland Prairie RDF 9	Plainfield	Waste Management of Illinois Inc. 2	Waste Management of Illinois Inc. 2	С	R2.22
Winnebago Reclamation Service	Rockford	Winnebago Reclamation Service Inc.	Winnebago Reclamation Service Inc.	Α	R1.12
Woodland Recyc. & Disp. Facility 10	South Elgin	Oak Brook Bank, Trust #8-1735	Waste Management of Illinois Inc. 2	Α	R2.23
4					
¹ A subsidiary of Allied Waste Industri	es Inc.				

² A subsidiary of Waste Management Inc. Midwest

Status: A = Active C = Closed IA = Inactive UD = Under Development PP = Permit Pending as of August 2003

 $^{^{3}\,\}mathrm{A}$ separately incorporated affiliate of Peoria Disposal Co.

⁴ An affiliate of Onyx North America and a subsidiary of Vivendi Environmental, France

⁵ A subsidiary of Republic Services Inc.

⁶ Closed, 4-5-03

⁷ Still open as of Sept. 2003

 $^{^{\}rm 8}$ Permit to develop 5-16-01; permit to operate 10-25-02

⁹ Closed in June 18, 2001; cert. closed 9-19-02

¹⁰ Ceased accepting waste 11-5-02

Solid Waste Landfill's Owners and Operators Alphabetic by County

County	Facility		
Municipality	Identification No.	Owner	Operator
Bond Greenville	D & L Landfill 0050050001	D & L Landfill Inc. 825 Willard St., Rural Route 3 Greenville, IL 62246 Contact: Lee Roy McCray 618-664-2587	D & L Landfill Inc. 825 Willard St., Rural Route 3 Greenville, IL 62246 Contact: Don McCray 618-664-2587
Christian Taylorville	Five Oaks Recycling and Disposal Facility 0218160006	Waste Management of Illinois Inc. 890 East 1500 North Road Taylorville, L 62568 Contact: Mark Baccadutre 217-824-3942 Ext. 115	Waste Management of Illinois Inc. 890 East 1500 North Road Taylorville, IL 62568 Contact: Mark Baccadutre 217-824-3942 Ext. 115
Coles Charleston	ERC Coles County Landfill 0298050007 (Expansions approved 6- 14-01, 5-13-02, 9-10-02)	Environmental Reclamation Co. (ERC) Coles Co. LF P.O. Box 137 Charleston,	Environmental Reclamation Co. (ERC) Coles Co. LF P.O. Box 137 Charleston, L 61920 Contact: Rich Galloway, General Mgr. 217-345-7414
Cook Chicago & Calumet City	CID Recycling and Disposal Facility #3 and #4 0310390001	Waste Management of Illinois Inc. P.O. Box 1309 Calumet City,	Waste Management of Illinois Inc. P.O. Box 1309 Calumet City,
Cook Dolton	River Bend Prairie Landfill 0310690003	Land & Lakes Co. 123 N. Northwest Highway, P.O. Box 778 Park Ridge, IL 60068 Contact: James J. Cowhey, Jr. 847-825-5000	Land & Lakes Co. 123 N. Northwest Highway, P.O. Box 778 Park Ridge, L 60068 Contact: James J. Cowhey, Jr. 847-825-5000
Cook Hillside	Sexton #2 0318170002 (Nearing closure)	Congress Development Co. 4415 W. Harrison Street, Suite 535 Hillside, L. 60162-1900 Contact: James Butler 708-547-3703	John Sexton Sand & Gravel Corp. 4415 W. Harrison Street, Suite 535 Hillside, IL 60162-1900 Contact: James Butler 708-547-3703
DeKalb DeKalb	DeKalb County Landfill 0378020001 (County wastes only)	Waste Management of Illinois Inc. 18370 Somonauk Road DeKalb,	Waste Management of Illinois Inc. 18370 Somonauk Road DeKalb, IL 60115-8738 Contact: Mike Wiersema or Dale Hoekstra 630-232-7664
DeWitt Clinton	Clinton Landfill #2 0398080007	Clinton Landfill Inc. P.O. Box 9071 Peoria, IL 61612-9071 Contact: Ron L. Edwards 309-676-4893	Clinton Landfill Inc. P.O. Box 9071 Peoria, IL 61612-9071 Contact: Ron L. Edwards 309-676-4893
DuPage Hanover Park	Mallard Lake Landfill (Closed) 0438010004 (Certified closed 9-30-02)	Forest Preserve District of DuPage County 3 S. 580 Naperville Road Wheaton, IL 60187-8761 Contact: Joseph Benedict 630-462-5653	BFI Waste Systems of North America Inc. 26 W. 580 Schick Road Hanover Park, IL 60133 Contact: Drew Bergenthal 630-894-9000
Effingham Effingham	Landfill 33 0498100007 (Expansion approved 6-28-02)	Landfill 33 Ltd. et. al. P.O. Box 703 Effingham, L 62401 Contact: Brian Hayes 217-342-3747	Landfill 33 Ltd. P.O. Box 703 Effingham, IL 62401 Contact: Brian Hayes 217-342-3747
Fulton Fairview	Spoon Ridge Landfill 0578080002	BFI Waste Systems of North America Inc. Route 1, Highway 97 North Fairview , IL 61432 Contact: Drew Bergenthal 309-778-2787 or 708-824-3073	BFI Waste Systems of North America Inc. Route 1, Highway 97 North Fairview , IL 61432 Contact: Drew Bergenthal 309-778-2787 or 708-824-3073

County Municipality	Facility Identification No.	Owner	Operator
Grundy	Environtech Inc.	Environtech Inc.	Environtech Inc.
Morris	0638140002	13832 S. Kostner	1800 N. Ashley Road
		Crestwood, L 60445	Morris, IL 60450
		Contact: Brian Holcomb	Contact: Mark Dykema
		708-824-3060	815-942-1800
Grundy	Morris Community	City of Morris	Community Landfill Co.
Morris	Landfill	320 Wauponsee St.	13903 S. Ashland Ave.
	0630600001	Morris, IL 60450	Riverdale, L 60827
		Contact: Mayor Richard Kopczick 815-942-0103	Contact: Robert J. Pruim 708-489-1900
	0 4 1111 1		
Jackson	Southern Illinois	Southern Illinois Regional Landfill Inc.	Southern Illinois Regional Landfill Inc.
DeSoto	Regional Landfill	1540 Landfill Road	1540 Landfill Road
	0770200002 (Expansion permit under	DeSoto, IL 62924	DeSoto, IL 62924
	review)	Contact: Gary Pearson 618-867-2356	Contact: Gary Pearson 618-867-2356
	ieview)	010-007-2330	010-007-2330
Jersey	RCS Landfill	RCS Inc.	RCS Inc.
Jerseyville	0830250012	1336 W. Crystal Lake Road	1336 W. Crystal Lake Road
		Jerseyville, L 62052	Jerseyville, IL 62052
		Contact: Jay Ross	Contact: Jay Ross
		618-656-6912	618-656-6912
Kane	Settler's Hill Recycling	Kane County Dept. of Environmental	Waste Management of Illinois Inc.
Batavia	and Disposal Facility	Management	1031 E. Fabyan Parkway
	0890100009	719 S. Batavia Ave.	Batavia, L 60510
		Geneva, L 60134	Contact: Doug Hopkins or Dale Hoekstra or
		Contact: Tim Harbaugh	lan Johnson
		630-208-5173	630-232-7664
Kane	Woodland Recycling and	Oak Brook Bank, Trust #8-1735	Waste Management of Illinois Inc.
South Elgin	Disposal Facility (Now	1400 W. 16th St.	7 N. 500 Route 25, P.O. Box 364
	Closed)	Oak Brook, IL 60521	South Elgin, IL 60177
	0894830005	Contact: Adriana Rodek	Contact: Ian Johnson
	(closed 10-5-02)	630-571-1050	630-232-7664
Kankakee	Kankakee Recycling and	Waste Management of Illinois Inc.	Waste Management of Illinois Inc.
Chebanse	Disposal Facility	6259 S. Route 45 & 52	6259 S. Route 45 & 52
	0910550006	Chebanse, L 60922	Chebanse, L 60922
	(County wastes only)	Contact: Mark Batherson	Contact: Mark Batherson
		815-937-5539	815-937-5539
Knox	Knox County Landfill #3	Knox County Landfill Committee	Knox County Landfill #3
Oneida	0958160003 (LF expansion 11-21-01)	Knox County Courthouse Galesburg, IL 61401	P.O. Box 407 Wataga,
	(LF expansion 11-21-01)	Contact: Larry Larson	Contact: Greg Ingle
		309-341-0901	309-375-6795
Laka	Countryside Landfill	Country side Landfill Inc	Countryolds Landfill Inc
Lake Grayslake	0970250003	Countryside Landfill Inc. 31725 N. Route 83	Countryside Landfill Inc. 31725 N. Route 83
Graysiake	0970230003	Grayslake, IL 60030	Grayslake, IL 60030
		Contact: Chris Rubak	Contact: Chris Rubak
		847-223-9282	847-223-9282
Lake	Onyx Zion Landfill	Onyx Zion Landfill Inc.	Onyx Zion Landfill Inc.
Zion	0978020002	701 N. Green Bay Road	701 N. Green Bay Road
21011	337 3020302	Zion, IL 60099	Zion, IL 60099
		Contact: James A. Lewis	Contact: James A. Lewis
		847-731-5110 Ext. 224	847-731-5110 Ext. 224
LaSalle	LandComp Landfill	LandComp Corp.	LandComp Corp.
Ottawa	0990808103	13832 S. Kostner Ave.	P.O. Box 520
2		Crestwood, IL 60445	Ottawa, IL 61350
		Contact: Brian Holcomb	Contact: Mark Dykema
		708-824-3060	815-434-1808

County	Facility		
Municipality	Identification No.	Owner	Operator
Lawrence Sumner	Lawrence County Regional Landfill 1010100002 (New owner & operator, 2002)	Waste Management of Illinois Inc. 601 Madison Road East St. Louis, IL 62201 Contact: Ernest H. Dennison or Joe Durako 618-271-6788 Ext. 122	Waste Management of Illinois Inc. 601 Madison Road East St. Louis,
Lee Dixon	Lee County Landfill 1030205110	Lee County Landfill Inc. 13832 S. Kostner Crestwood, IL 60445 Contact: Brian Holcomb 708-824-3060	Lee County Landfill Inc. 1214 S. Bataan Road Dixon, L 61021 Contact: Dave Geier 815-288-4607
Livingston Pontiac	Livingston Landfill 1058210002	American Disposal Services of Illinois Inc. 13832 S. Kostner Ave. Crestwood, IL 60445 Contact: Brian Holcomb 708-824-3060	American Disposal Services of Illinois Inc. 14206 East 2100 North Road, P.O. Box 646 Pontiac, IL 61764 Contact: Dave Bryant 815-844-3054
Livingston Streator	Streator Area Landfill #3 1054900003 (Expansion approved 6-4- 03)	Streator Area Landfill Inc. 13832 S. Kostner Avenue Crestwood, IL 60445 Contact: Brian Holcomb 708-824-3060	Streator Area Landfill Inc. 2111 Coalville Road Streator, L 61364 Contact: Dave Bryant 815-672-0097
Macon Decatur	Onyx Valley View Landfill 1158040008 (New name, owners & operators)	Onyx Valley View Landfill Inc. 1363 Bear Road Decatur, IL 62522 Contact: Jeff London 217-963-2976	Onyx Valley View Landfill Inc. 1363 Bear Road Decatur, IL 62522 Contact: Jeff London 217-963-2976
Madison Roxana	Roxana Landfill Authority 1190900002 (New cells opened in 2002 & 2003)	Roxana Landfill Authority Inc. 4600 Cahokia Creek Road, P. O. Box 97 Roxana, IL 62084-0097 Contact: Jay Ross 618-656-6912	Roxana Landfill Authority Inc. 4600 Cahokia Creek Road, P.O. Box 97 Roxana, L 62084-0097 Contact: Jay Ross 618-656-6912
Madison Granite City	South Chain of Rocks RDF-Phase 2 1198010002 (Nearing closure; still open in Sept. 2003)	Waste Management of Illinois Inc. 601 Madison Road East St. Louis, IL 62201 Contact: Ernest H. Dennison or Joe Durako 618-271-6788 Ext. 122	Waste Management of Illinois Inc. 601 Madison Road East St. Louis,
Marion Salem	Salem Municipal Landfill #2 1218130007 (Permit renewed 8-22-03)	City of Salem, Mayor's Office 101 S. Broadway Salem, IL 62881 Contact: Roger D. Kinney 618-548-2222	City of Salem, Public Works Office 101 S. Broadway Ave. Salem, IL 62881 Contact: John Pruden 618-548-2222
McDonough Macomb	Envirofil of Illinois Landfill 1098100003 (Expansion permit under review)	Waste Management of Illinois Inc. 13998 E. 1400th St., P.O. Box 375 Macomb, IL 61455 Contact: Steve Harenberg 309-836-2728	Waste Management of Illinois Inc. 13998 E. 1400th St., P.O. Box 375 Macomb, IL 61455 Contact: Steve Harenberg 309-836-2728
McLean Bloomington	ADS/McLean County Landfill #2 1130200042 (Site re-activated June 2000)	American Disposal Services of Illinois Inc. 4340 Acre Grove Dr., Suite B Springfield, IL 62707 Contact: Paul Howe 217-787-6079	American Disposal Services of Illinois Inc. Rural Route 3, P.O. Box 145 Bloomington, IL 61704 Contact: Dan Winters 309-827-8631
Montgomery Litchfield	Litchfield-Hillsboro Landfill 1358150007 (4.5 ac. cell opened 5-22- 02)	Envotech-Illinois LLC 2782 Landfill Trail, P.O. Box 97 Litchfield, IL 62056 Contact: Tim Curry 217-324-2811	Envotech-Illinois LLC 2782 Landfill Trail, P.O. Box 97 Litchfield, L 62056 Contact: Tim Johnson 217-324-2811

County	Facility		
Municipality	Identification No.	Owner	Operator
Ogle Davis Junction	Onyx Orchard Hills Landfill 1410175005 (Expansion permit under review)	Onyx Orchard Hills Landfill Inc. 8290 Highway 251 South Davis Junction, IL 61020 Contact: Chris Peters, General Manager 815-874-9000	Onyx Orchard Hills Landfill Inc. 8290 Highway 251 South Davis Junction, IL 61020 Contact: Chris Peters, General Manager 815-874-9000
Ogle Dement Township	Rochelle Municipal Landfill #2 1418030020	City of Rochelle Sixth Street & Fifth Avenue Rochelle, IL 61068 Contact: Joe Salitros 815-561-2000	Rochelle Waste Disposal 5450 Wansford Way, Ste. 201B Rockford, L 61109 Contact: Clyde Gelderloos 815-562-6718
Peoria Brimfield	Peoria City/County Landfill #2 1438165003	Joint City and County of Peoria Solid Waste Disposal Board 419 Fulton St., Room 307 Peoria, IL 61602 Contact: Stephen Van Winkle 309-494-8800	Peoria City/County LF #2 11501 W. Cottonwood Road Brimfield, IL 61517 Contact: Steve Harenberg 309-565-4281
Peoria Peoria	Peoria Disposal Co. #1 1438120003 (Hazardous wastes also)	Peoria Disposal Co. 4700 N. Sterling Ave. Peoria, L. 61614 Contact: Ron L. Edwards 309-676-4893	Peoria Disposal Co. 4700 N. Sterling Ave. Peoria, L. 61614 Contact: Ron L. Edwards 309-676-4893
Perry DuQuoin	Perry Ridge Landfill (Under Development) 1450105039 (Permit to develop issued 9-28-01)	GERE Properties Inc. 290 S. Main Place, #101 Carol Stream, IL 60188 Contact: Patrick Mazza 630-653-3700	Perry Ridge Landfill Inc. 290 S. Main Place, #101 Carol Stream, IL 60188 Contact: Patrick Mazza 630-653-3700
Pike Baylis	Pike County Landfill 1498160001	Pike County Landfill Inc. P.O. Box 9071 Peoria, IL 61612-9071 Contact: Ron L. Edwards 309-676-4893	Pike County Landfill Inc. P.O. Box 9071 Peoria, L 61612-9071 Contact: Ron L. Edwards 309-676-4893
Rock Island Milan	Quad Cities Landfill, Phase IV 1610400018 (49% out-of-state waste)	Millennium Waste Inc. 13606 Knoxville Road Milan, IL 61264 Contact: Dominic Remmes 309-787-2303	Millennium Waste Inc. 13606 Knoxville Road Milan, IL 61264 Contact: Dominic Remmes 309-787-2303
Rock Island East Moline	Upper Rock Island County Landfill 1618100014 (Expansion permitted 10-6- 00)	Upper Rock Island County Landfill Inc. P.O. Box 159 East Moline,	Upper Rock Island County Landfill Inc. P.O. Box 159 East Moline,
Saline Harrisburg	Saline County Landfill 1658080001 (Expn. under review)	Saline County Landfill IL Inc. 5000 Whitesville Road Harrisburg, IL 62946 Contact: Kenneth Wuehler 618-842-4294	Saline County Landfill IL Inc. 5000 Whitesville Road Harrisburg,
Saline Thompsonville	West End Disposal Facility (New) 1650155005 (Opened Oct. 24, 2002)	Landfill L.L.C. 105 S. Commercial St., P.O. Box 544 Harrisburg, L 62946 Contact: Robert C. Wilson 618-252-1776	Landfill L.L.C. P.O. Box 544, 105 S. Commercial St. Harrisburg,
Sangamon Springfield	Sangamon Valley Landfill (Inactive) 1678220037 (Permitted to re-open July 7, 2003)	Sangamon Valley Landfill Inc. 4340 Acer Grove Dr., Suite B Springfield, L 62707 Contact: Paul Howe 217-787-6079	Sangamon Valley Landfill Inc. 2565 Sand Hill Road Springfield, L 62707 Contact: Bryan Deming 217-522-7797

County Municipality	Facility Identification No.	Owner	Operator
St. Clair Marissa	Cottonwood Hills RDF 1630755017 (67% out-of-state waste; new cells in 8-26-02 & 5-8- 03)	Waste Management of Illinois Inc. 601 Madison Road East St. Louis, IL 62201 Contact: Ernest H. Dennison or Joe Durako 618-271-6788 Ext. 122	Waste Management of Illinois Inc. 601 Madison Road East St. Louis, IL 62201 Contact: Ernest H. Dennison or Joe Durako 618-271-6788 Ext. 122
St. Clair East St. Louis	Milam Recycling and Disposal Facility 1630450001 (60% out-of-state waste)	Waste Management of Illinois Inc. 601 Madison Road East St. Louis, IL 62201 Contact: Ernest H. Dennison or Joe Durako 618-271-6788 Ext. 122	Waste Management of Illinois Inc. 601 Madison Road East St. Louis, IL 62201 Contact: Ernest H. Dennison or Joe Durako 618-271-6788 Ext. 122
Stephenson Freeport	Freeport Municipal Landfill #4 (Now Closed) 1770200015 (Closed 4-5-03)	City of Freeport 230 W. Stephenson St. Freeport, IL 61032 Contact: Reggie A. Taylor 815-599-5816	City of Freeport 230 W. Stephenson St. Freeport, L 61032 Contact: Reggie A. Taylor 815-599-5816
Tazewell East Peoria	Tazewell Recycling and Disposal Facility 1798060004 (Nearing closure)	Waste Management of Illinois Inc. 3550 E. Washington St. East Peoria,	Waste Management of Illinois Inc. 3550 E. Washington St. East Peoria,
Vermilion Danville	Brickyard Disposal and Recycling 1838040029 (Operation of Cell 4C, 2-7- 03)	Brickyard Disposal and Recycling Inc. P.O. Box 985 Danville, IL 61834-0985 Contact: Paul Howe 217-443-3128	Brickyard Disposal and Recycling Inc. P.O. Box 985 Danville, IL 61834-0985 Contact: Paul Howe 217-443-3128 or 217-431-3272
Vermilion Hoopeston	Illinois Landfill 1830450009 (Permit renewed)	Illinois Landfill Inc. P.O. Box 29 Hoopeston, IL 60942 Contact: Kenny Samet 217-283-6242	Illinois Landfill Inc. P.O. Box 29 Hoopeston, IL 60942 Contact: Kenny Samet 217-283-6242
Wayne Fairfield	Wayne County Landfill, Ill. Inc. 1918040003 (New cell in Dec. 2002)	Wayne County Landfill, III. Inc. State Route 15 West, RR #1, Box 214 Fairfield, IL 62837 Contact: Ken Wuehler 618-842-4294	Wayne County Landfill, III. Inc. State Route 15 West, RR #1, Box 214 Fairfield, IL 62837 Contact: Ken Wuehler 618-842-4294
Whiteside Morrison	Prairie Hill Recycling and Disposal Facility 1950350014	Whiteside County Whiteside County Courthouse 200 E. Knox St. Morrison,	Waste Management of Illinois Inc. 18762 Lincoln Road Morrison, IL 61270 Contact: Ian Johnson 630-232-7664
Will Joliet	CDT Landfill Corp. Expansion Site (Closed) 1978170006 (Closed 6-9-00; Cert. of Closure pending)	CDT Landfill Corp. 2851 Mound Road Joliet, IL 60436 Contact: Danny L. Geiss 815-741-0736	CDT Landfill Corp. 2851 Mound Road Joliet, IL 60436 Contact: Danny L. Geiss 815-741-0736
Will Elwood	Laraway Recycling and Disposal Facility 1970450002 (Nearing closure)	Waste Management of Illinois Inc. 21101 W. Laraway Road Elwood, IL 60421 Contact: Mark Batherson or Scott Combis 815-727-6148	Waste Management of Illinois Inc. 21101 W. Laraway Road Elwood, IL 60421 Contact: Mark Batherson or Scott Combis 815-727-6148
Will Wilmington	Prairie View Recycling and Disposal Facility (Permit Pending) 1971105050	Will County Land Use Department, Waste Services Div. 58 E. Clinton, Suite 500 Joliet, IL 60432 Contact: Dean Olson 815-727-8834	Waste Management of Illinois Inc. 720 Butterfield Rd. Lombard, IL 60148 Contact: Chris Rubak 847-223-9282

County Municipality	Facility Identification No.	Owner	Operator
Will Plainfield	Wheatland Prairie Recycling and Disposal Facility (Closed) 1978200004 (Closed 6-18-01; Cert. of Closure 9-19-02)	Waste Management of Illinois Inc. N 96 W 13600 County Line Rd. Germantown, WI 53022 Contact: Michael Peterson 262-253-8626 Ext. 115	Waste Management of Illinois Inc. N 96 W 13600 County Line Rd. Germantown, WI 53022 Contact: Michael Peterson 262-253-8626 Ext. 115
Winnebago Rockford	Winnebago Reclamation Service 2018080001 (Expansion permit under review)	Winnebago Reclamation Service Inc. 8403 Lindenwood Road Rockford, IL 61109 Contact: John Lichty 815-874-4806	Winnebago Reclamation Service Inc. 8403 Lindenwood Road Rockford, IL 61109 Contact: John Lichty 815-874-4806

Appendix C

Solid Waste Landfills Ranked by Wastes Received

2002

Landfill Name	Municipality	County	Gate Cu. Yds.	Calculated Tons	Rank	Remarks	Page
Livingston Landfill	Pontiac	Livingston	9,630,512	2,918,337	1		R4.11
Onyx Orchard Hills Landfill	Davis Junction	Ogle	4,413,427	1,337,402	2	Expn. permit under review	R1.9
Settler's Hill Recyc. and Disp. Facility	Batavia	Kane	4,299,246	1,302,802	3		R2.20
Milam Recyc. and Disp. Facility	East St. Louis	St. Clair	3,975,535	1,204,708	4	60% out-of-state waste	R6.7
Lee County Landfill	Dixon	Lee	3,444,057	1,043,654	5		R1.8
Roxana Landfill	Roxana	Madison	2,477,125	750,644	6	New cells opened 2002/2003	3 R6.8
Onyx Zion Landfill	Zion	Lake	2,463,544	746,528	7		R2.17
Environtech Inc.	Morris	Grundy	1,835,948	556,348	8		R2.12
Countryside Landfill	Grayslake	Lake	1,803,372	546,476	9		R2.11
Winnebago Reclamation Service	Rockford	Winnebago	1,369,926	415,129	10	Expn. permit under review	R1.12
Southern Illinois Regional Landfill	DeSoto	Jackson	1,117,400	338,606	11	Expn. permit under review	R7.8
CID RDF #3 & #4	Chicago	Cook	1,038,830	314,797	12		R2.10
Cottonwood Hills RDF	Marissa	St. Clair	1,035,802	313,879	13	67% out-of-state waste	R6.5
Brickyard Disp. and Recyc.	Danville	Vermilion	995,895	301,786	14	Operation of Cell 4C, 2-7-03	
Woodland Recyc. & Disp. Facility	South Elgin	Kane	928,610	281,397	15	Closed 10-5-02	R2.23
Upper Rock Island County Landfill	East Moline	Rock Island	926,911	280,882	16	LF expansion on 10-6-00	R3.12
Clinton Landfill #2	Clinton	DeWitt	881,215	267,035	17		R4.7
Quad Cities Landfill, Phase IV	Milan	Rock Island	877,625	265,947	18	49% out-of-state waste	R3.9
Onyx Valley View Landfill	Decatur	Macon	859,173	260,355	19	New name, O/O	R4.12
Five Oaks Recyc. and Disp. Facility	Taylorville	Christian	841,367	254,960	20		R5.5
Tazewell Recyc. and Disp. Facility	East Peoria	Tazewell	774,567	234,717	21	Nearing closure	R3.11
Prairie Hill Recyc. and Disp. Facility	Morrison	Whiteside	648,129	196,403	22		R1.10
LandComp Landfill	Ottawa	LaSalle	629,947	190,893	23		R1.7
River Bend Prairie Landfill	Dolton	Cook	620,753	188,107	24		R2.19
Peoria City/County Landfill #2	Brimfield	Peoria	596,422	180,734	25		R3.7
ADS/McLean County Landfill #2	Bloomington	McLean	517,121	156,703	26	Site re-activated June 2000	R4.5
Litchfield-Hillsboro Landfill	Litchfield	Montgomery	468,325	141,917	27	4.5 ac. cell opened 5-22-02	R5.6
Sexton #2	Hillside	Cook	452,925	137,250	28	Nearing closure	R2.21
Knox County Landfill #3	Oneida	Knox	435,720	132,036	29	LF expansion 11-21-01	R3.6
South Chain of Rocks RDF-Phase 2	Granite City	Madison	378,319	114,642	30	Nearing closure	R6.10
Kankakee Recyc. and Disp. Facility	Chebanse	Kankakee	373,956	113,320	31	County wastes only	R2.13
Pike County Landfill	Baylis	Pike	329,660	99,897	32		R5.7
Rochelle Municipal Landfill #2	Dement Twp.	Ogle	328,000	99,394	33		R1.11
ERC Coles County Landfill	Charleston	Coles	298,080	90,327	34	Expn. appr. 5-13-02/9-10-02	
Envirofil of Illinois Landfill	Macomb	McDonough	285,788	86,602	35	Expn. permit under review	R3.5
Illinois Landfill	Hoopeston	Vermilion	281,469	85,294	36	Permit renewed	R4.9
Wayne County Landfill, Ill. Inc.	Fairfield	Wayne	278,880	84,509	37	New cell in Dec. 2002	R7.9
Lawrence County Regional LF	Sumner	Lawrence	268,977	81,508	38	New owner & operator, 2002	
DeKalb County Landfill	DeKalb	DeKalb	265,839	80,557	39	County wastes only	R1.5
D & L Landfill	Greenville	Bond	227,549	68,954	40	- · · · · · · · · · · · · · · · · · · ·	R6.6
Landfill 33	Effingham	Effingham	174,887	52,996	41	Expansion approved 6-28-02	
Streator Area Landfill #3	Streator	Livingston	173,077	52,448	42	Expansion approved 6-4-03	
Peoria Disposal Co. #1	Peoria	Peoria	139,075	42,144	43	Hazardous wastes also	R3.8
Freeport Municipal Landfill #4	Freeport	Stephenson	122,232	37,040	44	Closed 4-5-03	R1.6
RCS Landfill	Jerseyville	Jersey	108,522	32,885	45		R5.8
Morris Community Landfill	Morris	Grundy	87,426	26,493	46 47	Dormit rongwad 0.00.00	R2.16
Salem Municipal Landfill #2	Salem	Marion	73,819	22,369	47	Permit renewed 8-22-03	R6.9
Laraway Recyc. and Disp. Facility	Elwood	Will	65,819	19,945	48	Nearing closure	R2.14
Saline County Landfill	Harrisburg	Saline	19,593	5,937	49 50	Expn. under review	R7.7
West End Disposal Facility	Thompsonville	Saline	9,657	2,926	50 51	Opened Oct. 24, 2002	R7.10
Spoon Ridge Landfill	Fairview	Fulton	13	4	51		R3.10
Totals Averages			54,650,066 1,071,570	16,560,623 324,718			

Appendix D

Solid Waste Landfills Ranked by Remaining Capacities as of Jan. 1, 2003

			Gate	Calculated			
Landfill Name	Municipality	County	Cu. Yds.	Tons	Rank	Remarks	Page
Spoon Ridge Landfill	Fairview	Fulton	130,465,000	39,535,000	1		R3.10
Cottonwood Hills RDF	Marissa	St. Clair	82,877,000	25,114,000	2	67% out-of-state waste	R6.5
Onyx Orchard Hills Landfill	Davis Junction	Ogle	56,197,000	17,029,000	3	Expn. permit under review	R1.9
Prairie Hill Recyc. and Disp. Facility	Morrison	Whiteside	50,005,000	15,153,000	4		R1.10
Five Oaks Recyc. and Disp. Facility	Taylorville	Christian	29,188,000	8,845,000	5		R5.5
West End Disposal Facility	Thompsonville	Saline	24,289,000	7,360,000	6	Opened Oct. 24, 2002	R7.10
Countryside Landfill	Grayslake	Lake	23,711,000	7,185,000	7	, , , , , , , , , , , , , , , , , , , ,	R2.11
Onyx Zion Landfill	Zion	Lake	22,337,000	6,769,000	8		R2.17
Illinois Landfill	Hoopeston	Vermilion	22,154,000	6,713,000	9	Permit renewed	R4.9
LandComp Landfill	Ottawa	LaSalle	21,002,000	6,364,000	10		R1.7
Brickyard Disp. and Recyc.	Danville	Vermilion	20,524,000	6,219,000	11	Operation of Cell 4C	R4.6
Lee County Landfill	Dixon	Lee	20,361,000	6,170,000	12	operation of con 10	R1.8
Livingston Landfill	Pontiac	Livingston	19,351,000	5,864,000	13		R4.11
Upper Rock Island County Landfill	East Moline	Rock Island	15,366,000	4,656,000	14	Expn. permitted 10-6-00	R3.12
Settler's Hill Recyc. and Disp. Facility	Batavia	Kane	12,448,000	3,772,000	15	<u> 2</u> дри роликов то о оо	R2.20
Quad Cities Landfill, Phase IV	Milan	Rock Island	11,986,000	3,632,000	16	49% out-of-state waste	R3.9
Milam Recyc. and Disp. Facility	East St. Louis	St. Clair	11,867,000	3,596,000	17	60% out-of-state waste	R6.7
Peoria City/County Landfill #2	Brimfield	Peoria	10,135,000	3,071,000	18	00 / 0 Out of State Waste	R3.7
Lawrence County Regional LF	Sumner	Lawrence	9,614,000	2,913,000	19	New O/O, 2002	R7.5
Sangamon Valley Landfill	Springfield	Sangamon	9,244,000	2,801,000	20	Permit to re-open 7-7-03	R5.9
Roxana Landfill	Roxana	Madison	8,651,000	2,622,000	21	New cells opened 2002/200	
D & L Landfill	Greenville	Bond	8,451,000	2,561,000	22	rvew cens opened 2002/200	R6.6
Wayne County Landfill, Ill. hc.	Fairfield	Wayne	8,031,000	2,434,000	23	New cell in Dec. 2002	R7.9
River Bend Prairie Landfill	Dolton	Cook	7,517,000	2,278,000	24	14CW CCII III DCC. 2002	R2.19
Onyx Valley View Landfill	Decatur	Macon	7,070,000	2,142,000	25	New name, O/O	R4.12
Knox County Landfill #3	Oneida	Knox	6,349,000	1,924,000	26	LF expansion 11-21-01	R3.6
Winnebago Reclamation Service	Rockford	Winnebago	5,816,000	1,762,000	27	Expn. permit under review	R1.12
Pike County Landfill	Baylis	Pike	5,736,000	1,738,000	28	Expri. permit under review	R5.7
Clinton Landfill #2	Clinton	DeWitt	5,270,000	1,597,000	29		R4.7
Environtech Inc.	Morris	Grundy	5,266,000	1,596,000	30		R2.12
DeKalb County Landfill	DeKalb	DeKalb	4,327,000	1,311,000	31	County wastes only	R1.5
Litchfield-Hillsboro Landfill	Litchfield	Montgomery	4,258,000	1,290,000	32	4.5 ac. cell opened 5-22-02	R5.6
Southern Illinois Regional Landfill	DeSoto	Jackson	3,793,000	1,149,000	33	Expn. permit under review	R7.8
Landfill 33	Effingham	Effingham	3,607,000	1,093,000	34	Expn. approved 6-28-02	R4.10
RCS Landfill	Jerseyville	_		931,000	35	Ехрії. арріочец 0-20-02	R5.8
ERC Coles County Landfill	Charleston	Jersey Coles	3,073,000 1,814,000	550,000	36	Expn. appr. 5-13-02/9-10-02	
Tazewell Recyc. and Disp. Facility	East Peoria		1,395,000	423,000			R3.11
Rochelle Municipal Landfill #2	Dement Twp.	Tazewell Ogle	1,270,000	385,000	37 38	Nearing closure	R1.11
-	Chebanse	Kankakee	1,063,000		39	County wastes only	R2.13
Kankakee Recyc. and Disp. Facility ADS/McLean County Landfill #2		McLean		322,000 253,000		County wastes only Site re-activated 6/00	
Envirofil of Illinois Landfill	Bloomington	McDonough	836,000	•	40 41		R4.5 R3.5
	Macomb Peoria		775,000 724,000	235,000	41	Expn. permit under review	
Peoria Disposal Co. #1 Sexton #2	Hillside	Peoria Cook	•	219,000	42 43	Hazardous wastes also	R3.8 R2.21
			715,000	217,000		Nearing closure	
Morris Community Landfill	Morris	Grundy	589,000	178,000	44	Dit	R2.16
Salem Municipal Landfill #2	Salem	Marion	551,000 535,000	167,000	45 46	Permit renewed 8-22-03	R6.9
CID RDF #3 & #4	Chicago	Cook	525,000	159,000	46	Evenencies assessed 0.4.00	R2.10
Streator Area Landfill #3	Streator	Livingston Madison	86,000	26,000	47 40	Expansion approved 6-4-03	
South Chain of Rocks RDF-Phase 2	Granite City	Madison	73,000	22,000	48	Nearing closure	R6.10
Saline County Landfill	Harrisburg	Saline	67,000	20,000	49 50	Expn. under review	R7.7
Laraway Recyc. and Disp. Facility	Elwood	Will	60,000	18,000	50	Nearing closure	R2.14
Freeport Municipal Landfill #4	Freeport	Stephenson	20,000	6,000	51	Closed 4-5-03	R1.6
Totals			700,899,000	212,389,000			
Averages			13,743,118	4,164,490			

Solid Waste Transfer Stations

Appendices E, F, & G



Appendix E

Solid Waste Transfer Station Owners and Operators

Alphabetic by Facility

Transfer Station Name	Municipality	Owner	Operator S	status	Page
34th Street Mat'l. Recov. & Recyc. a	Chicago	Chicago Department of Strs. & San.	Allied Waste Transportation Inc. 1	Α	R2.24
American Disp. Serv. TS	Bloomington	American Disposal Services of Illinois ¹	American Disposal Services of Illinois ¹	Α	R4.14
American Wood Recycling TS	Hoffman Estates	American Wood Recycling Inc.	American Wood Recycling Inc.	Α	R2.25
Apollo Disposal Service TS	Momence	Allied Waste Transportation Inc. 1	Allied Waste Transportation Inc. ¹	Α	R2.26
ARC Disposal & Recycling	Mt. Prospect	ARC Disposal & Recycling ² ARC Disposal & Recycling ²		Α	R2.27
Area Disposal Transfer Station	Lincoln	Area Disposal Co. ³	Area Disposal Co. ³	Α	R5.10
Ashalex Recycling C & D TS b	Marion	McVicker Enterprise Inc.	McVicker Custom Grinding Inc.	UD	R7.11
Banner-Western Trans. & Recyc.	Rockdale	Waste Management of Illinois Inc. 4	Waste Management of Illinois Inc. 4	Α	R2.28
Best Lawns Trans. Stn.	Streamwood	Best Lawns Inc.	Best Lawns Inc.	Α	R2.29
Bethalto Waste Transfer Facility	Bethalto	Village of Bethalto, Public Works	Village of Bethalto, Public Works	Α	R6.11
Bloomington Bulk Transfer Station	Bloomington	City of Bloomington, Public Service	City of Bloomington, Public Service	Α	R4.15
C & L LSW Trans. Stn.	Chicago Heights	C & L LLC	Skyline Disposal Co. Inc.	Α	R2.30
Calumet Transfer Station	Chicago	Liberty Waste Services of Illinois LLC 1	Liberty Waste Services of Illinois LLC ¹	Α	R2.31
CID Mat'l. Recovery & Recycling	Chicago	Waste Management of Illinois Inc. 4	Waste Management of Illinois Inc. 4	Α	R2.32
Citiwaste Transfer Station	Joliet	Citiwaste Inc. ¹	Citiwaste Inc. ¹	Α	R2.33
City Waste Transfer ^c	Chicago	American Disposal Transfer Services ¹	United Transfer Inc.	Α	R2.34
Clinton Transfer Station	Clinton	Clinton Landfill Inc. 3	Clinton Landfill Inc. 3	IA	R4.16
Cloverleaf Farms Transfer	Elgin	Midwest Compost LLC	Midwest Compost LLC	Α	R2.35
D & D Loop Transfer-Laflin d	Chicago	Allied Waste North America Inc. 1	Allied Waste Transportation Inc. ¹	Α	R2.36
D & L Disposal Trans. Stn.	Greenville	D & L Disposal LLC ¹	D & L Disposal LLC ¹	Α	R6.12
Des Plaines LSW Trans. Stn.	Des Plaines	City of Des Plaines, City Hall	City of Des Plaines, Public Works	Α	R2.37
DK Transfer Station	Lake Bluff	Scott Byron & Co.	DK Recycling Systems Inc.	Ν	R2.38
DuKane Transfer Facility	West Chicago	Groot Industries Inc.	Crown Recycling & Waste Services Inc	. А	R2.39
DuPage Yard Waste Trans. Stn.	West Chicago	Midwest Compost LLC	Midwest Compost LLC	Α	R2.40
E.C. Rizzi & Assoc.	Bolingbrook	Joan Tameling	E.C. Rizzi & Assoc. Inc.	Α	R2.41
EMCO Spec. Waste T.S.	North Chicago	EMCO Chemical Distributors Inc.	EMCO Chemical Distributors Inc.	Ν	R2.42
Glencoe Water Tower Site	Glencoe	Village of Glencoe, Public Works Dept.	Village of Glencoe, Public Works Dept.	Ν	R2.43
Gonzales Transfer Station	Chicago	LaSalle National Bank	Gonzales Construction Co.	UD	R2.44
Granite City Landscape Transfer	Granite City	Granite City	Granite City Street Department	Α	R6.13
Great Lakes Disposal Svs. TS	Blue Island	Great Lakes Disposal Inc. 1	Great Lakes Disposal Inc. 1	IA	R2.45
Groen Waste Services Trans. Stn.	Blue Island	Illinois Development Corporation	Allied Waste Industries (Midwest) Inc. 1	С	R2.46
Groen Waste Services/Crestwood TS	S Crestwood	Allied Waste Transportation Inc. 1	Groen Waste Services	Α	R2.47
Groot Industries/Chicago TS	Chicago	Groot Industries Inc.	Groot Industries Inc.	Α	R2.48
Groot Industries/McCook TS	McCook	Groot Industries Inc.	Groot Industries Inc.	Α	R2.49
Harvey Transfer Station	Harvey	J & L Enterprises	J & L Enterprises	Ν	R2.50
Herrin Solid Waste Trans. Stn.	Herrin	City of Herrin, Mayor	Southern Illinois Transfer Stations Inc.	⁵ A	R7.12
Highland Park Trans. Stn.	Highland Park	City of Highland Park, Public Services	City of Highland Park, Public Services	N	R2.51
Homewood Scavenger Service TS	East Hazel Crest	Homewood Scavenger Service Inc.	Homewood Scavenger Service Inc.	Α	R2.52
Kewanee Solid Waste Trans. Stn.	Kewanee	City of Kewanee	City of Kewanee	Α	R3.13
Kucera Disposal Company	Cicero	Frank F. Kucera Co.	Frank F. Kucera Co.	Α	R2.53

Transfer Station Name	Municipality	Owner	Operator S	tatus	Page
Lake Forest Transfer Facility	Lake Forest	City of Lake Forest	DK Recycling Systems Inc.	ΙΑ	R2.54
Land Restoration Products TS ^e	Lake Bluff	MBL Development	DK Recycling Systems Inc.	Α	R2.55
Lee Co. LF LSW TF	Dixon	Lee County Landfill Inc. 1	Lee County Landfill Inc. 1	N	R1.13
Liberty Waste/McCook Trans. Stn.	McCook	West Suburban Recycling & Energy	Liberty Waste Services of McCook LLC	¹ A	R2.56
Loop Transfer-64th Street	Chicago	Allied Waste North America Inc. 1	Loop Transfer Inc.	Α	R2.57
Marion Transfer Station	Marion	City of Marion	Continental Waste Industries of Illinois	² A	R7.13
MDI Environmental Systems TS	Lanark	Moring Disposal Inc.	MDI Environmental Systems	Α	R1.14
Medill Mat'l. Recov. & Recyc. a	Chicago	Chicago Department of Strs. & San.	Allied Waste Transportation Inc. 1	Α	R2.58
Mendota Solid Waste Trans. Stn.	Mendota	City of Mendota	Waste Management of Illinois Inc. 4	IA	R1.15
Midtown Transfer	Chicago	BFI Waste Systems of North America 1	BFI Waste Systems of North America 1	Α	R2.59
Midwest Waste Ind. Inc.	Cahokia	Midwest Land Development Corp.	Midwest Waste RDF Inc.	UD	R6.14
Monmouth Municipal Trans. Stn.	Monmouth	City of Monmouth	City of Monmouth	Α	R3.14
Montgomery Landscape Wst. Coll.	Montgomery	Village of Montgomery, Public Works	Village of Montgomery, Public Works	Α	R2.60
Montgomery Trucking	Elizabeth	Montgomery Trucking	Montgomery Trucking	Α	R1.16
Monticello Transfer Station	Monticello	City of Monticello	City of Monticello	Α	R4.17
Mr. K's Garden & Mat'l. Center TS	Park Ridge	Mr. K's Garden & Material Center	Mr. K's Garden & Material Center	Α	R2.61
Mt. Vernon Transfer Station	Mt. Vernon	Republic Services Inc.	Continental Waste Industries of Illinois	Α	R7.14
Nameoki Township Transfer Station	Granite City	Nameoki Township Highway Dept.	Nameoki Township Highway Dept.	Α	R6.15
National-Speelman Transfer Station f	Chicago	National Waste Services Inc. 1	National Waste Services Inc. 1	С	R2.62
Northwest Mat'l. Recov. & Recyc. a	Chicago	Chicago Department of Strs. & San.	Allied Waste Transportation Inc. 1	Α	R2.63
Onyx Wst. Svs./Evanston Trans.	Evanston	Onyx Waste Services Inc. 6	Onyx Waste Services Inc. 6	Α	R2.64
Onyx Wst. Svs./Melrose Park Trans.	Melrose Park	Onyx Waste Services Inc. 6	Onyx Waste Services Inc. 6	Α	R2.65
Onyx Wst. Svs./Northbrook Transfer	Northbrook	Onyx Waste Services Inc. 6	Onyx Waste Services Inc. 6	Α	R2.66
Paris Transfer Station	Paris	City of Paris	Ingrum Waste Disposal 1	Α	R4.18
Peoria City/Co. Comp. LSW TS ^g	Brimfield	Joint City and County of Peoria	Waste Management of Illinois Inc. 4	Ν	R3.15
Peoria Recycl. & Trans. Facility h	Peoria	Peoria Recycling and Transfer Facility ³	Peoria Recycling and Transfer Facility	³ UD	R3.16
Planet Recovery Transfer Station	Chicago	Allied Waste North America Inc. 1	Allied Waste Transportation Inc. 1	Α	R2.67
Princeton Solid Waste Trans. Stn.	Princeton	City of Princeton	City of Princeton	Α	R1.17
Randolph County Trans. Stn.	Sparta	Larry Henderson	Continental Waste Industries of Illinois	² A	R6.16
Ravenswood Disposal Service TS	Chicago	Ravenswood Disposal Service Inc.	Ravenswood Disposal Service Inc.	Α	R2.68
River Bend Prairie Recyc. & Trans.	Chicago	Marina Developments Inc. ⁷	Land & Lakes Co.	Α	R2.69
Riverdale Recycling	Riverdale	Riverdale Recycling Inc.	Tri-State Disposal Inc.	Α	R2.70
Rolling Meadows Trans. Stn.	Rolling Meadows	sCity of Rolling Meadows	Onyx Waste Services Inc. 6	Α	R2.71
Savanna Solid Waste Trans. Stn.	Savanna	City of Savanna	City of Savanna	Α	R1.18
Shelbyville Disposal Service TS	Shelbyville	Shelbyville Disposal Service Inc.	Shelbyville Disposal Service Inc.	Α	R4.19
Shred-All Recycling Systems TS	Chicago	Allied Waste North America Inc. 1	National Waste Services Inc. 1	Α	R2.72
Skyline Disposal Co. Inc.	Chicago Heights	Skyline Disposal Co. Inc.	Skyline Disposal Co. Inc.	IA	R2.73
SRS North Lot	Chicago	E.L.K. Corporation	Shred-All Recycling Systems Inc. 1	Α	R2.74
Star Disposal Service TS	Park Forest	Homewood Scavenger Service Inc.	Homewood Scavenger Service Inc.	Α	R2.75

Transfer Station Name	Municipality	Owner	Operator	Status	Page
Sullivan Transfer Station i	Sullivan	Allied Waste Transportation Inc. 1	Allied Waste Transportation Inc. 1	UD	R4.20
United Disposal of Bradley TS	Bradley	United Disposal of Bradley Inc.	United Disposal of Bradley Inc.	Α	R2.76
Waste Management/Elburn TS ^j	Elburn	Waste Management of Illinois Inc. 4	Waste Management of Illinois Inc. 4	Α	R2.77
Waste Management/Joliet TS k	Joliet	Waste Management of Illinois Inc. 4	Waste Management of Illinois Inc. 4	Α	R2.78
Waste Management/Pana TS	Pana	Waste Management of Illinois Inc. 4	Waste Management of Illinois Inc. 4	Α	R5.11
Waste Management/Rockford TS	Roscoe	Waste Management of Wisconsin Inc. 4	Waste Management of Wisconsin Inc	.4 A	R1.19
Waste Management/Springfield TS	Springfield	Waste Management of Illinois Inc. 4	Waste Management of Illinois Inc. 4	Α	R5.12
Waste MgtMetro/Chicago TS	Chicago	Waste Management of Illinois Inc. 4	Waste Management of Illinois Inc. 4	Α	R2.79
Waste MgtMetro/Stickney TS	Stickney	Waste Management of Illinois Inc. 4	Waste Management of Illinois Inc. 4	Α	R2.80
Waste MgtNorth/McHenry TS	McHenry	Waste Management of Illinois Inc. 4	Waste Management - North/McHenry	⁴ A	R2.81
Waste MgtNorthwest/Wheeling TS	Wheeling	Waste Management of Illinois Inc. 4	Waste Management of Illinois Inc. 4	Α	R2.82
Waste MgtSo. Suburbs/Rec. Am.	Alsip	Waste Management of Illinois Inc. 4	Waste Management of Illinois Inc. 4	Α	R2.83
Waste Transfer & Mat'l. Recovery	Champaign	U of I; Physical Plant Services Bldg.	U of I; Waste Transfer & MRF	Α	R4.21
West Cook Transfer Station	Forest View	Town and Country Transfer LLC	Heartland Recycling LLC	Α	R2.84
Wheeling Township Transfer Stn.	Glenview	Solid Wst. Agency of No. Cook Co.	Groot Industries Inc.	Α	R2.85
Wigand Recycl. & Trans. Facility	Chillicothe	Wigand Disposal Co. ³	Wigand Disposal Co. ³	Α	R3.17
Wilmette Village Yard	Wilmette	Village of Wilmette	Village of Wilmette	Α	R2.86
Winnetka Municipal LSW Trans.	Winnetka	Village of Winnetka, Public Works	Village of Winnetka, Public Works	Ν	R2.87
Woodland LSW Trans. Stn.	South Elgin	Oak Brook Bank, Trust #8-1735	Waste Management of Illinois Inc. 4	С	R2.88
Zion Municipal Trans. Stn.	Zion	City of Zion, Public Works Dept.	City of Zion, Public Works Dept.	Α	R2.89
Owner/Operator Footnotes:					

Owner/Operator Footnotes:

Site Information Footnotes:

- a. 34th Street Mat'l. Recov. & Recyc./Medill Mat'l Recov. & Recyc./Northwest Mat'l. Recov. & Recyc. new operator as of 2-15-03
- b. Ashalex Recycling C & D TS permit to develop issued 2-19-02
- c. AKA United Transfer
- d. AKA Loop Transfer-Laflin
- e. Land Rest. Prod. became inactive as of 10/02
- f. National Speelman certified closed on 10-20-00
- g. Peoria City/County Compost LSW TS open 12-2-02
- h. Peoria Recycling & Transfer expected to operate late 2003
- i. Sullivan Transfer Station permit to develop issued 4-22-99
- j. Waste Mgt.-Elburn formerly Speedway Disposal and Recycling
- k. Waste Mgt.-Joliet formerly CDT Transfer Material Recovery Facility
- I. Waste Mgt/Pana TS inactive as of April 2002

Status: A = Active C = Closed IA = Inactive N = New UD = Under Development

¹ A subsidiary of Allied Waste Industries Inc.

² A subsidiary of Republic Services Inc.

 $^{^{3}}$ A separately incorporated affiliate of Peoria Disposal Co.

⁴ A subsidiary of Waste Management Inc. Midwest

⁵ A subsidiary of Midwest Waste

 $^{^{\}rm 6}$ An affiliate of Onyx/North America Inc. and a subsidiary of Vivendi Environmental, France

 $^{^{7}\,\}mathrm{An}$ affiliate of Land & Lakes Co.

Appendix F

Solid Waste Transfer Station Owners and Operators

Alphabetic by County

0	F996		
County Municipality	Facility Identification No.	Owner	Operator
Bond	D & L Disposal Transfer	D & L Disposal LLC	D & L Disposal LLC
Greenville	Station (Active)	Mark C. Taylor	Mark C. Taylor
Giccivilic	0050055049	900 Willard St.; P.O. Box 405	900 Willard St.; P.O. Box 405
	0030033049	Greenville, IL 62231	Greenville, IL 62231
		618-664-3185 Ext. 106	618-664-3185 Ext. 106
		010-004-3103 EXI. 100	010-004-3103 Ext. 100
Bureau	Princeton Solid Waste	City of Princeton	City of Princeton
Princeton	Transfer Station (Active)	Steve Wright	Steve Wright
Filliceton		2 S. Main St.	· ·
	0110850012		2 S. Main St.
		Princeton, IL 61356	Princeton, IL 61356
		815-875-2631	815-875-2631
Carroll	MDI Environmental	Moring Disposal Inc.	MDI Environmental Systems
Lanark	Systems Transfer Station	Dennis R. Pate	Dennis R. Pate
Lanark		306 E. Main	P.O. Box 158
	(Active)		
	0150100001	Forreston, IL 61030	Forreston, IL 61030
		815-938-3602	815-493-6331
Carroll	Savanna Solid Waste	City of Savanna	City of Savanna
Savanna	Transfer Station (Active)	101 Main St.	101 Main St.
Javailla	0150250005	Savanna, IL 61074	Savanna, IL 61074
	0150250005	,	815-273-2251
		815-273-2251	010-273-2201
Champaign	Waste Transfer &	University of Illinaia, Dhysical Dlant	University of Illinaia, Wests Transfer 9
Champaign Champaign	Material Recovery	University of Illinois; Physical Plant Services Bldg.	University of Illinois; Waste Transfer & MRF
Champaign	,	<u> </u>	
	Facility (Active)	Tim Hoss	Tim Hoss
	0190105219	1501 S. Oak St.	1501 S. Oak St.
		Champaign, IL 61820	Champaign, IL 61820
		217-244-7283	217-244-7283
Christian	Wasta Managament/Pana	Wasta Managament of Illinois Inc	Wasta Managament of Illinois Inc
	Waste Management/Pana	Waste Management of Illinois Inc. Mark Baccadutre	Waste Management of Illinois Inc. Mark Baccadutre
Pana	Transfer Station (Active)		
	0218100002	890 E. 1500 N. Road	890 E. 1500 N. Road
	(Inactive, 4-02)	Taylorville, IL 62568	Taylorville, IL 62658
		217-824-3942 Ext. 115	217-824-3942 Ext. 115
Cook	34th Street Material	Chicago Department of Streets &	Allied Waste Transportation Inc.
	Recovery & Recycling	Sanitation	Robert Kalebich
Chicago	Facility (Active)		
	0316300004	John Sullivan	3757 W. 34th St.
		121 N. LaSalle St., Room 704	Chicago, IL 60623
	(New operator, 2-15-03)	Chicago, IL 60602	773-843-3341
		312-744-4566	
Cook	American Wood	American Wood Recycling Inc.	American Wood Recycling Inc.
Hoffman	Recycling Transfer	2560 Beverly Rd.	16077 Depot Place
Estates	Station (Active)	Hoffman Estates, IL 60192	Prairie View, IL 60069
Lotatos	0314490002	847-426-6354	847-426-6354
	0314490002	047-420-0004	047-420-0304
Cook	ARC Disposal &	ARC Disposal & Recycling	ARC Disposal & Recycling
Mt. Prospect	Recycling (Active)	Dan Bulthuis, Operations Manager	Dan Bulthuis, Operations Manager
With T Toopoot	0318040001	2101 S. Busse Road	2101 S. Busse Road
	0310040001	Mt. Prospect, IL 60056	Mt. Prospect, IL 60056
		847-981-0091	847-981-0091
		047-981-0091	047-901-0091
Cook	Best Lawns Transfer	Best Lawns Inc.	Best Lawns Inc.
Streamwood	Station (Active)	1435 Yorkshire Drive	1435 Yorkshire Drive
Otroaniwood	0313065042	Streamwood, IL 60137	Streamwood, IL 60107
	331000072	630-213-7900	630-213-7900
Cook	C & L Landscape Waste	C & L LLC	Skyline Disposal Co. Inc.
Chicago	Trans. Stn. (Active)	Clem DeLuca	Gary Blue
Heights	0310455101	66 E. 24th St.	66 E. 24th St.
i ioigi its	(Opened, 9-15-00)	Chicago Heights, IL 60411	Chicago Heights, IL 60411
	(Sporiou, 5 10 00)	630-879-3006	708-754-5460
		000 010 0000	. 50 104 0400

County	Facility		
Municipality	Identification No.	Owner	Operator
Cook Chicago	Calumet Transfer Station (Active) 0316005603 (AKA Liberty Waste)	Liberty Waste Services of Illinois LLC 625 Liberty Ave., Suite 3100 Pittsburgh, PA 15222 312-284-5201	Liberty Waste Services of Illinois LLC 625 Liberty Ave., Suite 3100 Pittsburgh, PA 15222 312-284-5201
Cook Chicago	CID Material Recovery & Recycling Facility (Active) 0310395011 (Blue Bag program)	Waste Management of Illinois Inc. Dan McDonald or Scott Combis 13707 S. Jeffrey Chicago, IL 60633 773-646-0200	Waste Management of Illinois Inc. Dan McDonald or Scott Combis 13707 S. Jeffrey Chicago, IL 60633 773-646-0200
Cook Chicago	City Waste Transfer (Active) 0316310003 (AKA United Transfer)	American Disposal Transfer Services 745 McClintoch Dr., Suite 230 Burr Ridge, IL 60521 708-449-1250	United Transfer Inc. Javier Descoto 1919 S. Blue Island Ave., 2nd Floor Chicago, IL 60608 312-491-1154
Cook Elgin	Cloverleaf Farms Transfer (Active) 0314385091 (Open, 4-24-01)	Midwest Compost LLC Charles J. Murphy 1320 Spaulding Road Elgin, IL 60120 847-931-2900	Midwest Compost LLC Charles J. Murphy 1320 Spaulding Road Elgin, IL 60120 847-931-2900
Cook Chicago	D & D Loop Transfer- Laflin (Active) 0316310014 (AKA Loop Transfer-Laflin)	Allied Waste North America Inc. James Lanenga 2400 S. Loomis St. Chicago, IL 60608 312-492-0014	Allied Waste Transportation Inc. James Lanenga 2400 S. Loomis St. Chicago, IL 60608 312-492-0014
Cook Des Plaines	Des Plaines Landscape Waste Trans. Stn. (Active) 0310630073	City of Des Plaines, City Hall 1420 Miner St. Des Plaines, IL 60016 847-391-5300	City of Des Plaines, Public Works Christine Wolski 1111 Joseph Schwab Road Des Plaines, IL 60016 847-391-5464/847-391-5650
Cook Glencoe	Glencoe Water Tower Site & Material Storage Facility (New) 0310995024 (Open, 9-26-02)	Village of Glencoe, Public Works Dept. David C. Mau 675 Village Court Glencoe, IL 60022 847-835-4111	Village of Glencoe, Public Works Dept. David C. Mau 675 Village Court Glencoe, IL 60022 847-835-4111
Cook Chicago	Gonzales Transfer Station (Under Development) 0316585166 (Permit under review)	LaSalle National Bank 135 LaSalle St., Suite 1840 Chicago, IL 60603 312-904-2000	Gonzales Construction Co. Alphonse Gonzales 3725 S. Maplewood Chicago, IL 60632 N/A
Cook Blue Island	Great Lakes Disposal Services Transfer Station (Inactive) 0310240028 (Inactive, 2001 & 2002)	Great Lakes Disposal Inc. 13546 S. Western Ave. Blue Island, IL 60406 708-388-9999	Great Lakes Disposal Inc. 13546 S. Western Ave. Blue Island, IL 60406 708-388-9999
Cook Blue Island	Groen Waste Services/Blue Island (Closed) 0310240006 (Certified Closed, 11-15- 00)	Illinois Development Corporation 3100 W. Wireton Road Blue Island, IL 60406 773-978-7800	Allied Waste Industries (Midwest) Inc. 3100 W. Wireton Road Blue Island, IL 60406 773-978-7800
Cook Crestwood	Groen Waste Services/Crestwood Transfer Station (Active) 0310600001	Allied Waste Transportation Inc. 13832 S. Kostner Crestwood, IL 60445 708-824-3060	Groen Waste Services Zaied Aballah 13701 S. Kostner Ave. Crestwood, IL 60445 708-385-8252

County Municipality	Facility Identification No.	Owner	Operator
Cook Chicago	Groot Industries/Chicago Transfer Station (Active) 0316760001	Groot Industries Inc. Robert Cordell 2500 Landmeier Road Elk Grove Village, IL 60007 773-569-3011	Groot Industries Inc. Robert Cordell 2500 Landmeier Road Elk Grove Village, IL 60007 773-569-3011
Cook McCook	Groot Industries/McCook Transfer Station (Active) 0311740016	Groot Industries Inc. Robert Cordell 2500 Landmeier Road Elk Grove Village, IL 60007 773-569-3011	Groot Industries Inc. Robert Cordell 2500 Landmeier Road Elk Grove Village, IL 60007 773-569-3011
Cook Harvey	Harvey Transfer Station (New) 0311110039 (New, 3-26-02)	J & L Enterprises Louis Meneghin 298 E. 152nd St.; P. O. Box 2308 Harvey, IL 60426	J & L Enterprises Louis Meneghin 298 E. 152nd St., P.O. Box 2308 Harvey, IL 60426
Cook East Hazel Crest	Homewood Scavenger Service Transfer Station (Active) 0310750002	Homewood Scavenger Service Inc. 17415 S. Ashland Ave. East Hazel Crest, IL 60429 708-798-1004	Homewood Scavenger Service Inc. 17415 S. Ashland Ave. East Hazel Crest, IL 60429 708-798-1004
Cook Cicero	Kucera Disposal Company (Active) 0310510004	Frank F. Kucera Co. 1800 S. Laramie Ave. Cicero, IL 60850 708-652-0025	Frank F. Kucera Co. 1800 S. Laramie Ave. Cicero, IL 60850 708-652-0025
Cook McCook	Liberty Waste/McCook Transfer Station (Active) 0311745027	West Suburban Re cycling & Energy Center LP c/o EAC Systems Inc. 79 N. Pearl St. Albany, NY 12207 N/A	Liberty Waste Services of McCook LLC 625 Liberty Ave., Suite 3100 Pittsburgh, PA 15222 708-728-0331
Cook Chicago	Loop Transfer - 64th Street (Active) 0316680003	Allied Waste North America Inc. James Lanenga 2400 S. Loomis St. Chicago, IL 60608 312-492-0014	Loop Transfer Inc. James Lanenga 2400 S. Loomis St. Chicago, IL 60608 312-492-0014
Cook Chicago	Medill Material Recovery & Recycling Facility (Active) 0316075074 (Blue Bag program; New operator 2-15-03)	Chicago Department of Streets & Sanitation John Sullivan 121 N. LaSalle St., Room 704 Chicago, IL 60602 312-744-4566	Allied Waste Transportation Inc. Robert Kalebich 3757 W. 34th St. Chicago, IL 60623 773-843-3341
Cook Chicago	Midtown Transfer (Active) 0316280008 (Formerly BFI - Midtown)	BFI Waste Systems of North America Inc. James Lanenga 1850 W. Carroll Chicago, IL 60612 312-492-0014	BFI Waste Systems of North America Inc. James Lanenga 1850 W. Carroll Chicago, IL 60612 312-492-0014
Cook Park Ridge	Mr. K's Garden & Material Center Transfer Station (Active) 0312460019	Mr. K's Garden & Material Center 1440 W. Higgins Road Park Ridge, IL 60068 847-692-2118	Mr. K's Garden & Material Center 1440 W. Higgins Road Park Ridge, IL 60068 847-692-2118
Cook Chicago	National - Speelman Transfer Station (Closed) 0316270025 (Cert. closed, 10-20-00)	National Waste Services Inc. 2400 S. Loomis St. Chicago, IL 60608 773-579-3600	National Waste Services Inc. 2400 S. Loomis St. Chicago, IL 60608 773-579-3600
Cook Chicago	Northwest Material Recovery & Recycling Facility (Active) 0316265018 (Blue Bag program; New operator as of 2-15-03)	Chicago Department of Streets & Sanitation John Sullivan 121 N. LaSalle St., Room 704 Chicago, IL 60602 312-744-4566	Allied Waste Transportation Inc. Robert Kalebich 3757 W. 34th St. Chicago, IL 60623 773-843-3341

County	Facility		
Municipality	Identification No.	Owner	Operator
Cook	Onyx Waste	Onyx Waste Services Inc.	Onyx Waste Services Inc.
Evanston	Services/Evanston	Doug Engbers	Doug Engbers
	Transfer (Active)	1712 Church St.	1712 Church St.
	0310810003	Evanston, IL 60201	Evanston, IL 60201
		847-328-5100	847-328-5100
01-	O W 1 -	O W O	Owen Wasta Cambasa Inc
Cook Melrose Park	Onyx Waste Services/Melrose Park	Onyx Waste Services Inc. Mike Fenwick	Onyx Waste Services Inc. Mike Fenwick
Wellose Falk	Transfer (Active)	4700 W. Lake St.	4700 W. Lake St.
	0311865053	Melrose Park, IL 60160	Melrose Park, IL 60160
	0011000000	708-345-7735	708-345-7735
Cook	Onyx Waste	Onyx Waste Services Inc.	Onyx Waste Services Inc.
Northbrook	Services/Northbrook	Jeff Hayes	Jeff Hayes
	Transfer (Active)	2750 Shermer Road	2750 Shermer Road
	0312073004	Northbrook, IL 60062	Northbrook, IL 60062
		847-272-4145	847-272-4145
Cook	Planet Recovery Transfer	Allied Waste North America Inc.	Allied Waste Transportation Inc.
Chicago	Station (Active)	James Lanenga	James Lanenga
Orlicago	0316280012	2400 S. Loomis St.	2400 S. Loomis St.
	(New building, 11-13-02)	Chicago, IL 60608	Chicago, IL 60608
	(**************************************	312-492-0014	312-492-0014
Cook	Ravenswood Disposal	Ravenswood Disposal Service Inc.	Ravenswood Disposal Service Inc.
Chicago	Service Transfer Station	Branko Vardijan	Branko Vardijan
	(Active)	200 N. Talman Ave.	200 N. Talman Ave.
	0316270011	Chicago, IL 60612	Chicago, IL 60612
		773-638-7676	773-638-7676
Cook	River Bend Prairie	Marina Developments Inc.	Land & Lakes Co.
Chicago	Recycling & Transfer	Charlene J. Troyer	Charlene J. Troyer
Orlicago	Facility (Active)	123 N. Northwest Highway; P.O. Box 778	123 N. Northwest Highway, P.O. Box 778
	0316550016	Park Ridge, IL 60068	Park Ridge, IL 60068
	(AKA Land & Lakes TS)	847-825-5000	847-825-5000
	,		
Cook	Riverdale Recycling	Riverdale Recycling Inc.	Tri-State Disposal Inc.
Riverdale	(Active)	Robert Pruim	Tom Germany
	0312580014	13901 S. Ashland Ave.	13903 S. Ashland Ave.
		Riverdale, IL 60827	Riverdale, IL 60827
		708-489-1900	708-388-9910
Cook	Rolling Meadows	City of Rolling Meadows	Onyx Waste Services Inc.
Rolling	Transfer Station (Active)	3900 Berdnick St.	Marc Moxon
Meadows	0312730009	Rolling Meadows, IL 60008	3851 Berdnick St.
Moddowo	(New operators, 4-1-00)	847-963-0500	Rolling Meadows, IL 60008
	, , ,		847-776-7529
Cook	Shred-All Recycling	Allied Waste North America Inc.	National Waste Services Inc.
Chicago	Systems Transfer Station	James Lanenga	2400 S. Loomis St.
	(Active)	2400 S. Loomis St.	Chicago, IL 60608
	0316610042 (Assoc. with SRS North	Chicago, IL 60608 312-492-0014	773-579-3600
	Lot)	312-492-0014	
	LOI)		
Cook	Skyline Disposal Co. Inc.	Skyline Disposal Co. Inc.	Skyline Disposal Co. Inc.
Chicago	(Inactive)	Gary Blue	Gary Blue
Heights	0310453006	66 É. 24th St.	66 É. 24th St.
	(Certificate of Closure	Chicago Heights, IL 60411	Chicago Heights, IL 60411
	filed)	708-754-5460	708-754-5460
Cook	SRS North Lot (Active)	E.L.K. Corporation	Shred-All Recycling Systems Inc.
Chicago	0316595045	Eugene Kohn	James Lanenga
	(Associated with Shred-All	4230 S. Racine Ave.	4400 S. Racine Ave.
	Rec. Sys.)	Chicago, IL 60609 N/A	Chicago, IL 60609 312-492-0014
		: -	5.2 .02 00

County	Facility		
Municipality	Identification No.	Owner	Operator
Cook Park Forest	Star Disposal Service Transfer Station (Active) 0314740001	Homewood Scavenger Service Inc. 17415 S. Ashland Ave. East Hazel Crest, IL 60429 708-798-1004	Homewood Scavenger Service Inc. 17415 S. Ashland Ave. East Hazel Crest, IL 60429 708-798-1004
Cook Chicago	Waste Mgt Metro/Chicago Transfer Station (Active) 0316000052	Waste M anagement of Illinois Inc. Dean Van der Baan 720 E. Butterfield Road Lombard, IL 60521 630-572-8800	Waste Management of Illinois Inc. Henry Parker 1500 N. Hooker St. Chicago, IL 60622 312-915-4780
Cook Stickney	Waste Mgt Metro/Stickney Transfer Station (Active) 0313000001	Waste Management of Illinois Inc. Dean Van der Baan 720 E. Butterfield Road Lombard, IL 60521 630-572-8800	Waste Management of Illinois Inc. Tim Kuerschner 3815 S. Laramie Ave. Stickney, IL 60650 708-656-5350 or 217-222-5031
Cook Wheeling	Waste Mgt Northwest/Wheeling Transfer Station (Active) 0313240004	Waste Management of Illinois Inc. Dean Van der Baan 720 E. Butterfield Road Lombard, IL 60521 630-572-8800	Waste Management of Illinois Inc. John Gerger 1021 E. Green St., P.O. Box 278 Franklin Park, IL 60131 847-520-0059 Ext. 16
Cook Alsip	Waste MgtSouth Suburbs/Recycle America (Active) 0313360003	Waste Management of Illinois Inc. Dean Van der Baan 720 E. Butterfield Road Lombard, IL 60521 630-572-8800	Waste Management of Illinois Inc. Emie Lopez 11601 S. Austin Ave. Alsip, IL 60803 708-388-8855
Cook Forest View	West Cook Transfer Station (Active) 0310930005	Town and Country Transfer LLC 6201 W. Canal Bank Road Forest View, IL 60402 708-458-9800	Heartland Recycling LLC 6201 W. Canal Bank Road Forest View, IL 60402 708-458-9800
Cook Glenview	Wheeling Township Transfer Station (Active) 0310630059	Solid Waste Agency of Northern Cook Co. C. Brooke Beal 1616 E. Golf Road Des Plaines, IL 60016 847-296-9205	Groot Industries Inc. Fred Folkerts or Robert Cordell 2500 Landmeier Road Elk Grove Village, IL 60007 847-734-6406
Cook Wilmette	Wilmette Village Yard (Active) 0313305030	Village of Wilmette 1200 Wilmette Ave. Wilmette, IL 60091-0400 847-251-2700	Village of Wilmette 1200 Wilmette Ave. Wilmette, IL 60091-0400 847-251-2700
Cook Winnetka	Winnetka Municipal Landscape Waste Transfer Facility (New) 0313330001 (Permitted to operate, 4- 30-01)	Village of Winnetka, Public Works Steven Saunders 510 Green Bay Road Winnetka, IL 60093 847-501-6051	Village of Winnetka, Public Works Steven Saunders 510 Green Bay Road Winnetka, IL 60093 847-501-6051
DeWitt Clinton	Clinton Transfer Station (Inactive) 0398080006 (Inactive in 2001 & 2002)	Clinton Landfill Inc. Ron Edwards P.O. Box 9071 Peoria, IL 61612-9071 309-676-4893	Clinton Landfill Inc. Ron Edwards P.O. Box 9071 Peoria, IL 61612-9071 309-676-4893
DuPage West Chicago	DuKane Transfer Facility (Active) 0430905819 (New owner/operator, 3-1-00)	Groot Industries Inc. Robert Cordell 2500 Landmeier Road Elk Grove Village, IL 60007 773-569-3011	Crown Recycling & Waste Services Inc. 2500 Landmeier Road Elk Grove Village, IL 60007 887-775-1200
DuPage West Chicago	DuPage Yard Waste Transfer Station (Active) 0430905794 (New owner/operator, 11- 01)	Midwest Compost LLC Charles J. Murphy 1195 W. Washington St. West Chicago, IL 60185 630-876-8900	Midwest Compost LLC Charles Murphy 1195 W. Washington St. West Chicago, IL 60185 630-876-8900

County Municipality	Facility Identification No.	Owner	Operator
Edgar	Paris Transfer Station	City of Paris	Ingrum Waste Disposal
•			
Paris	(Active)	City Building	Scott Ingrum
	0458080003	Paris, IL 61944 217-465-7601	501 Grandview Ave., P.O. Box 1088
		217-400-7001	Paris, IL 61944
			217-465-3335
Henry	Kewanee Solid Waste	City of Kewanee	City of Kewanee
Kewanee		Kip Spear	Kip Spear
Rewallee	Transfer Station (Active)	401 E. Third St.	
	0730650023		401 E. Third St.
		Kewanee, IL 61443	Kewanee, IL 61443
		309-852-2611	309-852-2611
Jefferson	Mt. Vernon Transfer	Republic Services Inc.	Continental Waste Industries of Illinois
Mt. Vernon	Station (Active)	Will Flower	Inc.
WIL. VEITION	0818100011	110 S.E. 6th St., 28th Floor	1540 Landfill Road
	0616100011	•	
		Ft. Lauderdale, Fla. 33301	DeSoto, IL 62924
		954-769-2400	618-867-2356
JoDaviess	Montgomery Trucking	Montgomery Trucking	Montgomery Trucking
Elizabeth		929 Fulton St.	929 Fulton St.
Elizabetti	(Active)		
	0850155009	Galena, IL 61036	Galena, IL 61036
		815-777-0672	815-777-0672
Kane	Montgomery Landscape	Village of Montgomery, Public Works	Village of Montgomery, Public Works
Montgomery	Waste Collection Site	· · · · · · · · · · · · · · · · · · ·	
Monigoniery		Dept. Mike Pubentz	Dept. Mike Pubentz
	(Active) 0894690004	1300 S. Broadway	
		•	1300 S. Broadway
	(Opened, 1-21-00)	Montgomery, IL 60538	Montgomery, IL 60538
		630-896-1354	630-896-1354
Kane	Waste Management-	Waste Management of Illinois Inc.	Waste Management of Illinois Inc.
Elburn	Elburn Transfer (Active)	Dean Van der Baan	720 E. Butterfield Road
Elbuill	0898030004	720 E. Butterfield Road	Lombard, IL 60148
		Lombard, IL 60521	630-572-8800
	(AKA Speedway Disp.)	630-572-8800	030-372-0000
		030-372-0000	
Kane	Woodland RDF	Oak Brook Bank, Trust #8-1735	Waste Management of Illinois Inc.
South Elgin	Landscape Waste	Kathy Blumenthal or Adriana Rodek	lan Johnson or Michael J. Wiersema
Oodiii Ligiii	Transfer Area (Closed)	1400 W. 16th St.	7 N. 500 Route 25, P.O. Box 364
	0894830005	Oak Brook, IL 60521	South Elgin, IL 60177
	(Cert. Closure pending)	630-571-1050	630-232-7664
	(Cert. Closure periding)	030-371-1030	030-232-7004
Kankakee	Apollo Disposal Service	Allied Waste Transportation Inc.	Allied Waste Transportation Inc.
Momence	Transfer Station (Active)	Steven Smith	Scott Evenhouse
Womened	0910650003	120 E. Industrial Dr.	120 E. Industrial Dr.
	0310030003	Momence, IL 60954	Momence, IL 60954
		815-472-3332	815-472-3332
		813-472-3332	013-472-3332
Kankakee	United Disposal of	United Disposal of Bradley Inc.	United Disposal of Bradley Inc.
Bradley	Bradley Transfer Station	Mike Watson	Mike Watson
,	(Active)	1000 E. Liberty, P.O. Box 179	1000 E. Liberty, P.O. Box 179
	0910200013	Bradley, IL 60915	Bradley, IL 60915
	0010200010	815-933-0081	815-933-0017
Lake	DK Transfer Station	Scott Byron & Co.	DK Recycling Systems Inc.
Lake Bluff	(New)	Scott Byron	Thomas Scheidt
	0970750009	30088 N. Skokie Hwy.	P.O. Box 412
	(Open, 10-1-02)	Lake Bluff, IL 60044	Lake Bluff, IL 60044
	(550.1, 10 1 02)		847-234-5499
Lake	EMCO Special Waste	EMCO Chemical Distributors Inc.	EMCO Chemical Distributors Inc.
North Chicago	Transfer Station (New,	Jerry Fabian	Jerry Fabian
ŭ	Now Closed)	9114 58th Place, Ste. 900	9114 58th Place, Ste. 900
	0971255088	Kenosha, WI 53144	Kenosha, WI 53144
	001 1200000		

County Municipality	Facility Identification No.	Owner	Operator
Lake Highland Park	Highland Park LSW Transfer Station (New) 0970500007 (Open, 12-13-01; services only Highland Park)	City of Highland Park, Public Services Center Bob McCraren, Facilities Manager 1150 Half Day Road Highland Park, IL 60035 847-432-0807	City of Highland Park, Public Services Center Bob McCraren 1150 Half Day Road Highland Park, IL 60035 847-432-0807
Lake Lake Forest	Lake Forest Transfer Facility (Inactive) 0970805082 (New operator, 2-15-03; services only Lake Forest)	City of Lake Forest 220 E. Deer Path Lake Forest, IL 60045 847-615-4218	DK Recycling Systems Inc. Thomas Scheidt P.O. Box 412 Lake Bluff, IL 60044 847-234-5499
Lake Lake Bluff	Land Restoration Products Transfer Station (Active) 0970750013 (Inactive, 10-02)	MBL Development 1950 Beverly Highland Park, IL 60035 708-634-9561	DK Recycling Systems Inc. Thomas Scheidt P.O. Box 412 Lake Bluff, IL 60044 847-234-5499
Lake Zion	Zion Municipal Transfer Station (Active) 0972005048 (Opened, 8-27-01; services only Zion)	City of Zion, Public Works Dept. Ron Colangelo or Charlie Fisher 2828 Sheridan Road Zion, IL 60099 847-746-4057 or 4054	City of Zion, Public Works Dept. Ron Colangelo or Charlie Fisher 2828 Sheridan Road Zion, IL 60099 847-746-4054 or 4057
LaSalle Mendota	Mendota Solid Waste Transfer Station (Inactive) 0990550013	City of Mendota 607 Eighth Ave. Mendota, IL 61342 815-539-7459	Waste Management of Illinois Inc. 720 E. Butterfield Road Lombard, IL 60148 630-572-8800
Lee Dixon	Lee Co. Landfill LSW Transfer Facility (New) 1030205110 (Open, 4-26-02)	Lee County Landfill Inc. Steve Smith 13832 S. Kostner Crestwood, IL 60445 708-824-3060	Lee County Landfill Inc. Dave Geier or Rick Humphrey 1214 S. Bataan Road Dixon, IL 61021 815-288-4607
Logan Lincoln	Area Disposal Transfer Station (Active) 1078160001	Area Disposal Co. Ron Edwards P.O. Box 9071 Peoria, IL 61612-9071 309-676-4893	Area Disposal Co. Ron Edwards P.O. Box 9071 Peoria, IL 61612-9071 309-676-4893
Madison Bethalto	Bethalto Waste Transfer Facility (Active) 1190150006	Village of Bethalto, Public Works 213 N. Prairie Bethalto, IL 62010 618-377-8013	Village of Bethalto, Public Works 213 N. Prairie Bethalto, IL 62010 618-377-8013
Madison Granite City	Granite City Landscape Transfer (Active) 1190405136	Granite City 2000 Edison Granite City, IL 62040 618-452-6214	Granite City Street Department 2301 Adams St. Granite City, IL 62040 618-452-6222
Madison Granite City	Nameoki Township Transfer Station (Active) 1198130023	Nameoki Township Highway Department Otis O'Brian 4250 Highway 162 Granite City, IL 62040 618-931-1290	Nameoki Township Highway Department Otis O'Brian 4250 Highway 162 Granite City, IL 62040 618-931-1290
McHenry McHenry	Waste Mgt North/McHenry Transfer Station (Active) 1110605043	Waste Management of Illinois Inc. Norm Lewis 2233 W. Highway 173 Antioch, IL 60002 847-395-2020	Waste Management - North/McHenry Norm Lewis 1713 S. Route 31 McHenry, IL 60050 847-395-2020
McLean Bloomington	American Disposal Services of Bloomington Transfer Stn. (Active) 1138040002	American Disposal Services of Illinois Inc. Paul Howe 4340 Acer Grove Dr., Suite B Springfield, IL 62707 217-787-6079	American Disposal Services of Illinois Inc. Dan Winters Rural Route #3, Box 145 Bloomington, IL 61704 309-827-8631

-			
County	Facility	_	
Municipality	Identification No.	Owner	Operator
McLean	Bloomington Bulk	City of Bloomington, Public Service	City of Bloomington, Public Service
Bloomington	Transfer Station (Active)	Department	Department
	1130200073	109 E. Olive St., P.O. Box 3157	109 E. Olive St., P.O. Box 3157
		Bloomington, IL 61701 309-434-2220	Bloomington, IL 61701 309-434-2220
		309-434-2220	309-434-2220
Moultrie	Sullivan Transfer Station	Allied Waste Transportation Inc.	Allied Waste Transportation Inc.
Sullivan	(Under Development)	Rich Galloway	Rich Galloway
Gainvair	1390300009	P.O. Box 137	P.O. Box 137
	(Permit to operate	Charleston, IL 61920	Charleston, IL 61920
	pending)	217-345-7404	217-345-7404
	, , , , , , , , , , , , , , , , , , , ,		
Peoria	Peoria City/County	Joint City and County of Peoria Solid	Waste Management of Illinois Inc.
Brimfield	Compost LSW Transfer	Waste Disposal Board	Steve Harenberg
	Station (New)	Steve Van Winkle	11501 W. Cottonwood
	1438165005	419 Fulton	Brimfield, IL 61517
	(Open, 12-2-02)	Peoria, IL 61602	309-688-0760
		309-494-8800	
Doorio	Deerie Beeveling and	Deeric Beausing and Transfer Facility	Deeric Recycling and Transfer Facility
Peoria Peoria	Peoria Recycling and	Peoria Recycling and Transfer Facility Inc.	Peoria Recycling and Transfer Facility Inc.
Peona	Transfer (Under Development)	Ron Edwards	Ron Edwards
	1438075007	P.O. Box 9071	P.O. Box 9071
	(To open late 2003)	Peoria, IL 61612-9071	Peoria, IL 61612-9071
	(10 open late 2003)	309-676-4893	309-676-4893
		309-070-4093	309-070-4093
Peoria	Wigand Recycling &	Wigand Disposal Co.	Wigand Disposal Co.
Chillicothe	Transfer Facility (Active)	Ron Edwards	Ron Edwards
Or minocurio	1430205031	P.O. Box 9071	P.O. Box 9071
		Peoria, IL 61612-9071	Peoria, IL 61612-9071
		309-676-4893	309-676-4893
Piatt	Monticello Transfer	City of Monticello	City of Monticello
Monticello	Station (Active)	210 N. Hamilton, P.O. Box 437	210 N. Hamilton, P.O. Box 437
	1478040003	Monticello, IL 61856	Monticello, IL 61856
		217-762-2583	217-762-2583
Randolph	Randolph County	Larry Henderson	Continental Waste Industries of Illinois
Sparta	Transfer Station (Active)	102 Patricia Lane	Inc.
·	1570600020	Sparta, IL 62286	1540 Landfill Road
		N/A	DeSoto, IL 62924
			618-867-2356
Sangamon	Waste	Waste Management of Illinois Inc.	Waste Management of Illinois Inc.
Springfield	Management/Springfield	Roy Whittinghill	Roy Whittinghill
	Transfer Station (Active)	3000 E. Ash St.	3000 E. Ash St.
	1671200127	Springfield, IL 62703	Springfield, IL 62703
		217-523-5498 Ext. 102	217-523-5498 Ext. 102
Shelby	Shelbyville Disposal	Shelbyville Disposal Service Inc.	Shelbyville Disposal Service Inc.
Shelbyville	Service Transfer Station	Marsha L. Grubb	Marsha L. Grubb
Shelbyville	(Active)	West Route 16, P.O. Box 143	West Route 16, P.O. Box 143
	1738170003	Shelbyville, IL 62565	Shelbyville, IL 62565
	1700170000	217-774-5625	217-774-5625
St. Clair	Midwest Waste Industrial	Midwest Land Development Corp.	Midwest Waste RDF Inc.
Cahokia	Inc. (Under	Casey Powers	Casey Powers
	Development)	3950 Mississippi Ave.	3950 Mississippi Ave.
	1630200019	Cahokia, IL 62206	Cahokia, IL 62206
	(Under dev. In 2002)	618-337-6455	618-337-6455
\A/~	Manmauth M.mi-!	City of Manmarch	City of Manmandh
Warren	Monmouth Municipal	City of Monmouth	City of Monmouth
Monmouth	Transfer Station (Active)	Andrew Jackson	Andrew Jackson
	1878080001	100 E. Broadway	100 E. Broadway
		Monmouth, IL 61462	Monmouth, IL 61462
		309-734-2141	309-734-2141

County Municipality	Facility Identification No.	Owner	Operator
			•
Will	Banner - Western	Waste Management of Illinois Inc.	Waste Management of Illinois Inc.
Rockdale	Transfer & Recycling	Dean Van der Baan	Pat McDowell
	Center (Active) 1970850012	720 E. Butterfield Road	2100 Moen Ave.
	1970850012	Lombard, IL 60521	Rockdale, IL 60436
		630-572-8800	815-773-1166
Will	Citiwaste Transfer	Citiwaste Inc.	Citiwaste Inc.
Joliet	Station (Active)	808 S. Joliet St.	808 S. Joliet St.
	1978093002	Joliet, IL 60434	Joliet, IL 60434
		815-723-3200	815-723-3200
Will	E.C. Rizzi & Assoc.	Joan Tameling	E.C. Rizzi & Assoc. Inc.
Bolingbrook	(Active)	7500 S. Madison St.	31 W. 310 Schoger Drive
Dollingbrook	1974155082	Willowbrook, IL 60521	Naperville, IL 60564
	1974155062	630-323-7171	630-898-3333
		030-323-7171	030-090-3333
Will	Waste MgtJoliet	Waste Management of Illinois Inc.	Waste Management of Illinois Inc.
Joliet	Transfer Station (Active)	Dean Van der Baan	Pat McDowell
	1970450096	720 E. Butterfield Road	2100 Moen Ave.
	(AKA CDT Transfer MRF)	Lombard, IL 60521	Rockdale, IL 60436
		630-572-8800	815-773-1166
Williamson	Ashalex Recycling C & D	McVicker Enterprise Inc.	McVicker Custom Grinding Inc.
Marion	Transfer Station (Under	Jim McVicker	Jim McVicker
Manon	Development)	111 S. McVicker Dr.	111 S. McVicker Dr.
	1990555107	Energy, IL 62933	Energy, IL 62933
	(Dev. permit, 2-19-02)	618-942-3880	618-942-3880
Williamson	Herrin Solid Waste	City of Herrin, Mayor	Southern Illinois Transfer Stations Inc.
Herrin	Transfer Station (Active)	300 N. Park Ave.	716 Skyline Drive
	1990400014	Herrin, IL 62948	Marion, IL 62959
	(Re-opened, 3-22-01)	618-942-6166	618-997-9561
Williamas	Marian Transfer Station	City of Marian	Continental Wests Industries of Illineis
Williamson	Marion Transfer Station	City of Marion	Continental Waste Industries of Illinois
Marion	(Active)	100 Tower Square Plaza	Inc.
	1998560011	Marion, IL 62959	1540 Landfill Road
		618-997-2592	DeSoto, IL 62924
			618-867-2356
Winnebago	Waste	Waste Management of Wisconsin Inc.	Waste Management of Wisconsin Inc.
Roscoe	Management/Rockford	West 124 North, 8925 Boundary Road	Carol Casey Kubley
	Transfer Station (Active)	Menomonee Falls, WI 53051	13125 N. 2nd St.
	2010400008	262-251-4000	Roscoe, IL 61073
			815-389-6180

Appendix G

Solid Waste Transfer Stations Ranked by Wastes Received

2002

				Tons			
Transfer Station Name	Municipality	County	Tons	Per Day 1	Rank	Remarks	Page
Groot Industries/Chicago TS	Chicago	Cook	484,217	1,862	1		R2.48
D & D Loop Transfer-Laflin	Chicago	Cook	396,000	1,500	2	AKA Loop Transfer Lafl	inR2.36
Northwest Mat'l. Recov. & Recyc.	Chicago	Cook	373,136	1,435	3	New operator, 2-15-03	R2.63
Waste MgtNorthwest/Wheeling TS	Wheeling	Cook	349,276	1,369	4		R2.82
Groen Waste Services/Crestwood TS	Crestwood	Cook	343,774	1,307	5		R2.47
ARC Disposal & Recycling	Mt. Prospect	Cook	328,416	1,070	6		R2.27
Wheeling Township Transfer Stn.	Glenview	Cook	299,994	1,154	7		R2.85
Planet Recovery Transfer Station	Chicago	Cook	290,400	1,100	8	New building, 11-13-02	R2.67
West Cook Transfer Station	Forest View	Cook	275,000	1,100	9		R2.84
Loop Transfer-64th Street	Chicago	Cook	264,000	1,000	10		R2.57
Rolling Meadows Trans. Stn.	Rolling Meadows	Cook	245,364	873	11	New operators, 4-1-00	R2.71
CID Mat'l. Recovery & Recycling	Chicago	Cook	237,622	914	12	Blue Bag program	R2.32
Midtown Transfer	Chicago	Cook	237,600	900	13	Formerly BFI -Midtown	R2.59
Medill Mat'l. Recov. & Recyc.	Chicago	Cook	232,130	893	14	New operator 2-15-03	R2.58
34th Street Mat'l. Recov. & Recyc.	Chicago	Cook	221,921	854	15	New operator, 2-15-03	R2.24
Shred-All Recycling Systems TS	Chicago	Cook	211,200	800	16	Assoc. with SRS	R2.72
SRS North Lot	Chicago	Cook	211,200	800	16	Assoc. with Shred-All	R2.74
Riverdale Recycling	Riverdale	Cook	171,600	550	18		R2.70
Waste MgtJoliet TS	Joliet	Will	171,041	546	19	AKA CDT Transfer	R2.78
Waste Management/Springfield TS	Springfield	Sangamon	167,517	500	20		R5.12
Banner-Western Trans. & Recyc.	Rockdale	Will	152,954	460	21		R2.28
Onyx Wst. Svs./Northbrook Transfer	Northbrook	Cook	117,000	450	22		R2.66
Waste Management/Rockford TS	Roscoe	Winnebago	70,887	272	23		R1.19
Citiwaste Transfer Station	Joliet	Will	47,626	N/A	24		R2.33
D & L Disposal Trans. Stn.	Greenville	Bond	44,872	157	25		R6.12
MDI Environmental Systems TS	Lanark	Carroll	41,280	160	26		R1.14
Marion Transfer Station	Marion	Williamson	35,783	115	27		R7.13
Ravenswood Disposal Service TS	Chicago	Cook	34,500	1,200	28		R2.68
City Waste Transfer	Chicago	Cook	32,600	163	29	AKA United Transfer	R2.34
Randolph County Trans. Stn.	Sparta	Randolph	28,734	95	30		R6.16
Mt. Vernon Transfer Station	Mt. Vernon	Jefferson	22,296	75	31		R7.14
Apollo Disposal Service TS	Momence	Kankakee	20,600	80	32		R2.26
American Wood Recycling TS	Hoffman Estates	Cook	19,734	92	33		R2.25
Princeton Solid Waste Trans. Stn.	Princeton	Bureau	16,072	59	34		R1.17
Kewanee Solid Waste Trans. Stn.	Kewanee	Henry	8,300	34	35		R3.13
Wilmette Village Yard	Wilmette	Cook	8,000	200	36		R2.86
Des Plaines LSW Trans. Stn.	Des Plaines	Cook	3,461	N/A	37		R2.37
Monmouth Municipal Trans. Stn.	Monmouth	Warren	1,755	7	38		R3.14
Monticello Transfer Station	Monticello	Piatt	1,400	n/A	39		R4.17
Zion Municipal Trans. Stn.	Zion	Lake	960	N/A	40	Opened, 8-27-01	R2.89
Waste MgtNorth/McHenry TS	McHenry	McHenry	869	N/A	41	Opened, 0-21-01	R2.81
Land Restoration Products TS	Lake Bluff	Lake	195	N/A	42	Inactive, 10-02	R2.55
		Christian	179	14	43	Inactive, 10-02	R2.55 R5.11
Waste Management/Pana TS American Disp. Serv. TS	Pana Bloomington	McLean	179 N/A	14 N/A	43 N/A	111aU11VE, 4-UZ	R4.14
Arrea Disposal Transfer Station	Lincoln	Logan	N/A	N/A	N/A		R5.10
Airea Disposai Harisier Glation		Logan				Canacity in Illinois, 20	1.0.10

				Tons			
Transfer Station Name	Municipality	County	Tons	Per Day ¹	Rank	Remarks	Page
Best Lawns Trans. Stn.	Streamwood	Cook	N/A	N/A	N/A		R2.29
Bethalto Waste Transfer Facility	Bethalto	Madison	N/A	N/A	N/A		R6.11
Bloomington Bulk Transfer Station	Bloomington	McLean	N/A	N/A	N/A		R4.15
C & L LSW Trans. Stn.	Chicago Heights	Cook	N/A	N/A	N/A	Opened, 9-15-00	R2.30
Calumet Transfer Station	Chicago	Cook	N/A	N/A	N/A	AKA Liberty Waste	R2.31
Cloverleaf Farms Transfer	Elgin	Cook	N/A	N/A	N/A	Open 4-24-01	R2.35
DK Transfer Station	Lake Bluff	Lake	N/A	N/A	N/A	Open, 10-1-02	R2.38
DuKane Transfer Facility	West Chicago	DuPage	N/A	N/A	N/A	New O/O, 3-1-00	R2.39
DuPage Yard Waste Trans. Stn.	West Chicago	DuPage	N/A	N/A	N/A	New O/O, 11-01	R2.40
E.C. Rizzi & Assoc.	Bolingbrook	Will	N/A	N/A	N/A		R2.41
EMCO Spec. Waste T.S.	North Chicago	Lake	N/A	N/A	N/A	Cert. Closed, 10-4-02	R2.42
Glencoe Water Tower Site	Glencoe	Cook	N/A	N/A	N/A	Open, 9-26-02	R2.43
Granite City Landscape Transfer	Granite City	Madison	N/A	N/A	N/A		R6.13
Groot Industries/McCook TS	McCook	Cook	N/A	N/A	N/A		R2.49
Harvey Transfer Station	Harvey	Cook	N/A	N/A	N/A	New, 3-26-02	R2.50
Herrin Solid Waste Trans. Stn.	Herrin	Williamson	N/A	N/A	N/A	Re-opened, 3-22-01	R7.12
Highland Park Trans. Stn.	Highland Park	Lake	N/A	N/A	N/A	Open, 12-13-01	R2.51
Homewood Scavenger Service TS	East Hazel Crest	Cook	N/A	N/A	N/A	•	R2.52
Kucera Disposal Company	Cicero	Cook	N/A	N/A	N/A		R2.53
Lee Co. LF LSW TF	Dixon	Lee	N/A	N/A	N/A	Open, 4-26-02	R1.13
Liberty Waste/McCook Trans. Stn.	McCook	Cook	N/A	N/A	N/A	,	R2.56
Montgomery Landscape Wst. Coll.	Montgomery	Kane	N/A	N/A	N/A	Open, 1-21-00	R2.60
Montgomery Trucking	Elizabeth	JoDaviess	N/A	N/A	N/A	•	R1.16
Mr. K's Garden & Mat'l. Center TS	Park Ridge	Cook	N/A	N/A	N/A		R2.61
Nameoki Township Transfer Station	Granite City	Madison	N/A	N/A	N/A		R6.15
Onyx Wst. Svs./Evanston Trans.	Evanston	Cook	N/A	N/A	N/A		R2.64
Onyx Wst. Svs./Melrose Park Trans.	Melrose Park	Cook	N/A	N/A	N/A		R2.65
Paris Transfer Station	Paris	Edgar	N/A	N/A	N/A		R4.18
Peoria City/Co. Comp. LSW TS	Brimfield	Peoria	N/A	N/A	N/A	Open, 12-2-02	R3.15
River Bend Prairie Recyc. & Trans.	Chicago	Cook	N/A	N/A	N/A	AKA Land & Lakes TS	R2.69
Savanna Solid Waste Trans. Stn.	Savanna	Carroll	N/A	N/A	N/A		R1.18
Shelbyville Disposal Service TS	Shelbyville	Shelby	N/A	N/A	N/A		R4.19
Star Disposal Service TS	Park Forest	Cook	N/A	N/A	N/A		R2.75
United Disposal of Bradley TS	Bradley	Kankakee	N/A	N/A	N/A		R2.76
Waste Management-Elburn	Elburn	Kane	N/A	N/A	N/A	AKA Speedway Disp.	R2.77
Waste MgtMetro/Chicago TS	Chicago	Cook	N/A	N/A	N/A		R2.79
Waste MgtMetro/Stickney TS	Stickney	Cook	N/A	N/A	N/A		R2.80
Waste MgtSo. Suburbs/Rec. Am.	Alsip	Cook	N/A	N/A	N/A		R2.83
Waste Transfer & Mat'l. Recovery	Champaign	Champaign	N/A	N/A	N/A		R4.21
Wigand Recycl. & Trans. Facility	Chillicothe	Peoria	N/A	N/A	N/A		R3.17
Winnetka Municipal LSW Trans.	Winnetka	Cook	N/A	N/A	N/A	Permitted to op., 4-30-0	
Totals			6,221,465	21,160			
¹ Based upon 261 operating days per year			, ,	-			
N/A = Did not voluntarily report the amount	accepted in 2002						
= Bid hot folding roport the diffoding	. 2000ptou iii 2002						

G2 ❖ Nonhazardous Solid Waste Management and Landfill Capacity in Illinois: 2002

Landscape Waste Compost Facilities

Appendices H, I & J



Landscape Waste Compost Facility Owners and Operators Alphabetic by Facility

Compost Facility Name	Municipality	Owner	Operator	Status	Page
Ashalex Recycling Compost Site	Marion	McVicker Enterprise Inc.	McVicker Custom Grinding Inc.	UD	R7.15
BFI Modern Landfill	Belleville	BFI Wst. Stms. of N. America Inc.	Pioneer Southern Inc.	EP	R6.17
Brickyard Disposal & Recycling	Danville	Brickyard Disposal & Recycling Inc. 1	City of Danville	Α	R4.22
CDT Landfill Corp.	Joliet	CDT Landfill Corp.	CDT Landfill Corp.	Α	R2.90
Centralia Landscape & Waste Recyclin	gCentralia	City of Centralia, Public Works	City of Centralia, Public Works	Α	R6.18
Chicago Botanic Garden ^a	Glencoe	Cook County Forest Preserve Dist.	Chicago Botanic Garden	Α	R2.91
CID RDF #4 Compost Facility	Chicago	Waste Management of Illinois Inc. 2	Waste Management of Illinois Inc. 2	С	R2.92
Coles County Landfill b	Charleston	Environmental Reclamation Co. 1	Environmental Reclamation Co. 1	Α	R4.23
Cottonwood Hills Compost Fac.	Marissa	Waste Management of Illinois Inc. 2	Waste Management of Illinois Inc. 2	UD	R6.19
Crystal Lake Composting	Crystal Lake	City of Crystal Lake, Engineering Dept.	City of Crystal Lake, Engineering Dept	. А	R2.93
D & L Landfill	Greenville	D & L Landfill Inc.	D & L Landfill Inc.	IA	R6.20
DeKalb County Landfill	DeKalb	Waste Management of Illinois Inc. 2	Waste Management of Illinois Inc. 2	Α	R1.20
Des Plaines Compost Fac.	Des Plaines	City of Des Plaines, Public Works	Jerome Matula	IA	R2.94
Dirksen Parkway Compost Facility	Springfield	Secretary of State, Physical Services	Secretary of State, Physical Services	Α	R5.13
Dixon/GROP Landfill #2	Dixon	City of Dixon	Allied Waste Industries of Illinois 1	IA	R1.21
DK-Lake Bluff	Lake Bluff	Village of Lake Bluff	DK Recycling Systems Inc.	Α	R2.95
Elgin Compost Facility	Elgin	City of Elgin	City of Elgin	С	R2.96
Freeport Municipal Landfill #4	Freeport	City of Freeport	City of Freeport	Α	R1.22
Green Organics Inc.	Bristol	Green Organics Inc.	Green Organics Inc.	Α	R2.97
Harbor View Compost Facility #1	Chicago	Land & Lakes Yard Waste Reclama. 3	Land & Lakes Yard Waste Reclama. 3	IA	R2.98
Hazel Crest Composting	Hazel Crest	Village of Hazel Crest	Village of Hazel Crest	Α	R2.99
James Park Leaf Compost	Evanston	City of Evanston	City of Evanston	Α	R2.100
Joyce Farms Recycling Inc.	Essex	Home Star Bank, Land Trust #883	Joyce Farms Recycling Inc.	Α	R2.101
Knox County Landfill Compost Site	Wataga	Knox County Landfill Dept.	Knox County Landfill Dept.	Α	R3.18
Lake Bluff Municipal #2 Compost Fac.	Lake Bluff	Village of Lake Bluff	DK Recycling Systems Inc.	A	R2.102
Lake Forest Recycling Center	Lake Forest	City of Lake Forest	DK Recycling Systems Inc.	Α	R2.103
Land & Lakes #1 & #2	Chicago	MCM Land Co. ³	Land & Lakes Co.	IA	R2.104
Land & Lakes #5	Deerfield	Prairie Recreational Developments ³	Land & Lakes Co.	Α	R2.105
Land & Lakes/Willow Ranch	Romeoville	LaSalle Bank National Association	Land & Lakes Yard Waste Reclama.	Α	R2.106
Landscape Recycling Center	Urbana	City of Urbana, Public Works Dept.	City of Urbana, Public Works Dept.	Α	R4.24
LDK Compost ^c	Lake Bluff	Robert Lenzini	DK Recycling Systems Inc.	Α	R2.107
LHF Compost Inc.	Peoria	Anna L. Pille	LHF Compost Inc.	N	R3.19
Macon County Composting Facility	Decatur	Larry Garver	Evans Recycling Inc.	Α	R4.25
Macon County Landfill	Decatur	Macon County Landfill Corp. 4	Macon County Landfill Corp. 4	IA	R4.26
Milam RDF	East St. Louis	Waste Management of Illinois Inc. 2	Waste Management of Illinois Inc. 2	Α	R6.21
Monmouth Municipal	Monmouth	City of Monmouth	City of Monmouth	Α	R3.20
Nashville Municipal	Nashville	City of Nashville, Mayor's Office	City of Nashville	Α	R6.22
New Earth	Carterville	New Earth	New Earth	Α	R7.16
Pekin Composting Facility	Pekin	Jerry Mahoney	City of Pekin	Α	R3.21
Peoria City/Co. LF #1 Compost Site	Brimfield	City of Peoria/County of Peoria	Waste Management of Illinois Inc. 2	Α	R3.22
Peru Municipal Landfill #2	Peru	City of Peru	City of Peru	Α	R1.23
Quincy Compost Facility ^d	Quincy	City of Quincy	City of Quincy	Α	R5.14
Rockford Composting/Cherry Valley	Cherry Valley	City of Rockford, Public Works Dept.	Rock River Disposal Services Inc.	Α	R1.24
Rockford Composting/Rockford	Rockford	Woodcycle Inc.	Woodcycle Inc.	Α	R1.25
Roxana Landfill Compost Facility	Roxana	Roxana Landfill Inc. 1	Roxana Landfill Inc. 1	Α	R6.23
Salem Municipal Landfill #2	Salem	City of Salem, Public Works	City of Salem, Public Works	Α	R6.24

Municipality	Owner	Operator	Status	Page
Springfield	City of Springfield	City of Springfield	С	R5.15
South Chain of Rocks RDF-Phase 2 e Granite City Wast		Waste Management of Illinois Inc. ²	С	R6.25
Kankakee	City of Kankakee, Public Works	City of Kankakee, Public Works	Α	R2.108
Ottawa	States Land Improvement Corp. 1	States Land Improvement Corp. ¹	Α	R1.26
Fox Lake	Thelen Sand & Gravel	Thelen Sand & Gravel	Α	R2.109
East Moline	Upper Rock Island County Landfill ¹	Upper Rock Island County Landfill ¹	Α	R3.23
Romeoville	LaSalle Bank National Association	Land & Lakes Yard Waste Reclama. 3	³ A	R2.110
Winnetka	Village of Winnetka, Public Works	Village of Winnetka, Public Works	IA	R2.111
SK	Springfield Granite City Cankakee Ottawa Tox Lake East Moline Comeoville	Springfield City of Springfield Granite City Waste Management of Illinois Inc. 2 Cankakee City of Kankakee, Public Works Ottawa States Land Improvement Corp. 1 Tox Lake Thelen Sand & Gravel East Moline Upper Rock Island County Landfill 1 Romeoville LaSalle Bank National Association	Springfield City of Springfield City of Springfield Waste Management of Illinois Inc. Waste Management of Illinois Inc. City of Kankakee City of Kankakee, Public Works City of Kankakee, Public Works States Land Improvement Corp. States Land Improvement Corp. Thelen Sand & Gravel Upper Rock Island County Landfill Upper Rock Island County Landfill LaSalle Bank National Association Land & Lakes Yard Waste Reclama.	Springfield City of Springfield City of Springfield City of Springfield City of Springfield City Waste Management of Illinois Inc. 2 Waste Management of Illinois Inc. 2 City of Kankakee City of Kankakee, Public Works City of Kankakee, Public Works A States Land Improvement Corp. 1 States Land Improvement Corp. 1 A Thelen Sand & Gravel Thelen Sand & Gravel A Upper Rock Island County Landfill 1 Upper Rock Island County Landfill 1 A Land & Lakes Yard Waste Reclama. 3 A

¹ A subsidiary of Allied Waste Industries Inc.

Footnotes

- a. Site closed in 2003, Certificate of Closure approved 7-7-03.
- b. Now inactive in 2003.
- c. Site closed in Oct. 2002; Certificate of Closure issued 1-31-03.
- d. Now inactive, Certificate of Closure issued 7-30-03.
- e. Certificate of Closure issued 3-6-02 & 4-17-02.

Status: A = Active C = Closed EP = Expired Permit IA = Inactive UD = Site has permit but has not been developed

 $^{^{\}rm 2}$ A subsidiary of Waste Management Inc. Midwest

 $^{^{\}rm 3}$ An affiliate of Land and Lakes Co.

 $^{^{\}rm 4}$ An affiliate of Onyx Waste Services Inc., which is a subsidiary of Vivendi Environmental, France

Landscape Waste Compost Facility Owners and Operators Alphabetic by County

County		_	_
	Identification No.	Owner	Operator
	Quincy Compost	City of Quincy	City of Quincy
Quincy	Facility (Active, Now	Alan C. Van De Boe	Alan C. Van De Boe
	closed)	730 Maine St., Suite 215	200 E. Lock & Dam Road
	0010650038	Quincy, IL 62301	Quincy, IL 62301
	(Cert. of Closure issued	217-228-4555	217-228-4555
	7-30-03)		
Pand	D & L Landfill Compost	D & L Landfill Inc.	D & L Landfill Inc.
	Facility (Inactive)	Lee Roy McCray	Lee Roy McCray
Greenville	0050050007	825 Willard St., Rural Route 3	825 Willard St., Rural Route 3
	(Site inactive in 1996-	Greenville, IL 62246	Greenville, IL 62246
	2002)	618-664-2587	618-664-2587
	,		
	Landscape Recycling	City of Urbana, Public Works Dept.	City of Urbana, Public Works Dept.
Urbana		Michael J. Brunk	Michael J. Brunk
	0198270001	706 S. Glover Ave.	706 S. Glover Ave.
		Urbana, IL 61802	Urbana, IL 61802
		217-384-2393	217-384-2393
Colos	Coles County Landfill	Environmental Reclamation Co. (ERC),	Environmental Reclamation Co. (ERC),
	Compost Facility	Coles Co. LF	Coles Co. LF
Onancsion	(Active, Now inactive)	Richard Galloway	Rich Galloway
	0298050007	P.O. Box 137	P.O. Box 137
	(Permit renewal & Cert.	Charleston, IL 61920	Charleston, IL 61920
	of Closure needed)	217-345-7404	217-345-7404
	,		
	Chicago Botanic	Cook County Forest Preserve Dist.	Chicago Botanic Garden
Glencoe		Cynthia L. Baker	Cynthia L. Baker
	0310990003	536 N. Harlem Ave.	P.O. Box 400
	(Closed in 2003, Cert.	River Forest, IL 60305	Glencoe, IL 60022
	closed 7-7-03)	847-835-8300	847-835-8300
Cook	CID RDF #4 Compost	Waste Management of Illinois Inc.	Waste Management of Illinois Inc.
	Facility (Closed)	Scott Combis	Scott Combis
3	0310390001	P.O. Box 1309	P.O. Box 1309
	(Certified closed 2-28-	Calumet City, IL 60409	Calumet City, IL 60409
	01)	773-646-3099	773-646-3099
Cook	Des Plaines Compost	City of Des Plaines, Public Works	Jerome Matula
	Facility (Inactive)	Jerry A. Lecocq	Jerry A. Leeocq
2001.101.100	0310630003	1111 Joseph Schwab Road	1111 Joseph Schwab Road
	(Inactive in 2001 & 2002)	Des Plaines, IL 60016	Des Plaines, IL 60016
	,	847-391-5473	847-391-5473
	Harbor View Compost	Land & Lakes Yard Waste Reclamation	Land & Lakes Yard Waste Reclamation
Chicago	Facility #1 (Inactive)	Inc.	Inc.
	0316000034	Amanda R. Miller	Amanda R. Miller
		123 N. Northwest Highway, P.O. Box 778	123 N. Northwest Highway, P.O. Box 778
		Park Ridge, IL 60068 708-720-7028	Park Ridge, IL 60068 708-720-7028
	Hazel Crest	Village of Hazel Crest	Village of Hazel Crest
Hazel Crest	Composting	Timothy G. Fassnacht	Timothy G. Fassnacht
	0311170002	3000 W. 170th Place	3000 W. 170th Place
		Hazel Crest, IL 60429	Hazel Crest, IL 60429
		708-335-9600	708-335-9600

	Facility		
	Identification No.	Owner	Operator
Cook	James Park Leaf	City of Evanston	City of Evanston
Evanston	Compost	Glenn A. Crabtree	Glenn A. Crabtree
	0310810013	2020 Asbury Avenue	2020 Ashbury Ave.
	(Site became re-active in	Evanston, IL 60201	Evanston, IL 60201
	2001)	847-866-2940	847-866-2940
	Land & Lakes #1 & #2	MCM Land Co.	Land & Lakes Co.
Chicago	Compost Facility	Amanda R. Miller	Amanda R. Miller
	(Inactive)	123 N. Northwest Highway, P.O. Box 778	123 N. Northwest Highway, P.O. Box 7
	0316000005 (Site in active in 2000	Park Ridge, IL 60068 708-720-7028	Park Ridge, IL 60068 708-720-7028
	(Site inactive in 2000, 2001, 2002)	700-720-7020	700-720-7020
	2001, 2002)		
	Winnetka Municipal	Village of Winnetka Public Works	Village of Winnetka Public Works
Winnetka	Compost Facility	Steven Saunders	Steven Saunders
	(Inactive)	510 Green Bay Road	510 Green Bay Road
	0313330001	Winnetka, IL 60093	Winnetka, IL 60093
	(Closed, 4-1-01; Cert. of	847-501-6051	847-501-6051
	Closure pending)		
DeKalb	DeKalb County Landfill	Waste Management of Illinois Inc.	Waste Management of Illinois Inc.
DeKalb	Compost Facility	Dale Hoekstra	Dale Hoekstra
	0378020001	18370 Somonauk Road	18370 Somonauk Road
		DeKalb, IL 60115-8738	DeKalb, IL 60115-8738
		815-758-6906	815-758-6906
	Elgin Compost Facility	City of Elgin	City of Elgin
Elgin	(Closed)	Tish Powell	Tish Powell
	0894380047	150 Dexter Court	150 Dexter Court
	(Cert. closed 11-7-01)	Elgin, IL 60120	Elgin, IL 60120
		847-931-5980	847-931-5980
	Joyce Farms Recycling	Home Star Bank, Land Trust #883	Joyce Farms Recycling Inc.
Essex		Meghan E. Downey	Patrick J. Joyce
	0910355001	308 Section Line Road	P.O. Box 129
	(Opened 9-12-00)	Manteno, IL 60950	Essex, IL 60935
		815-468-2265	815-426-2133
Kankakee	Starlight Drive-in	City of Kankakee, Public Works	City of Kankakee, Public Works
Kankakee	Compost Facility	Leroy Smith	Leroy Smith
	0918045001	401 W. Oak St.	401 W. Oak St.
		Kankakee, IL 60901	Kankakee, IL 60901
		815-933-0472	815-933-0472
	Green Organics Inc.	Green Organics Inc.	Green Organics Inc.
Bristol	0938010005	Joseph Mazza	Joseph Mazza
		290 S. Main Place	290 S. Main Place
		Carol Stream, IL 60188	Carol Stream, IL 60188
		630-653-3700	630-653-3700
	Knox County Landfill	Knox County Landfill Dept.	Knox County Landfill Dept.
Wataga	Compost Site	Larry Larson	Larry Larson
	0950600001	1361 W. Fremont St.	1361 W. Fremont St.
	(Permit renewal pending)	Galesburg, IL 61401	Galesburg, IL 61401
		309-341-0901	309-341-0901
l ake	DK-Lake Bluff	Village of Lake Bluff	DK Recycling Systems Inc.
	ハロスクスモククイク	Mayor or Public Works	Thomas R. Scheidt
Lake Bluff			
	(New operator as of May 2003)	40 E. Center Ave. Lake Bluff, IL 60044	P.O. Box 412 Lake Bluff, IL 60044

	Facility Identification No.	Owner	Operator
	Lake Bluff Municipal #2		DK Recycling Systems Inc.
		Mayor or Public Works	Thomas R. Scheidt
Lake bluii	Compost Facility		
	0970750002	40 E. Center Ave.	P.O. Box 412
	(New operator as of May	•	Lake Bluff, IL 60044
	2003)	847-866-2940	847-234-5499
Lake	Lake Forest Recycling	City of Lake Forest	DK Recycling Systems Inc.
Lake Forest	& Compost Center	Mayor or Public Works	Thomas R. Scheidt
	0970800005	220 E. Deerpath	P.O. Box 412
		Lake Forest, IL 60045	Lake Bluff, IL 60044
		708-234-3537	847-234-5499
l ake	Land & Lakes #5	Prairie Recreational Developments Inc.	Land & Lakes Co.
	Compost Facility	Amanda R. Miller	Amanda R. Miller
Decinicia	0978120004	123 N. Northwest Highway, P.O. Box 778	123 N. Northwest Highway, P.O. Box 778
	(AKA Land &	Park Ridge, IL 60068	Park Ridge, IL 60068
	Lakes/Wheeling)	708-720-7028	708-720-7028
	•		
	LDK Compost (Active,	Robert Lenzini	DK Recycling Systems Inc.
Lake Bluff	Now Closed)	200 Industrial Drive	Thomas R. Scheidt
	0971250014	Lincolnshire, IL 60069	P.O. Box 412
	(Site closed 10-02; Cert.	847-634-9561	Lake Bluff, IL 60044
	closed 1-31-03)		847-234-5499
l aSalle	Peru Municipal Landfill	City of Peru	City of Peru
	#2 Compost Facility	Stephen L. Kowalczyk	Steven L. Kowalczyk
1 014	0990850002	706 Putnam St.	706 Putnam St.
	000000002	Peru, IL 61354	Peru, IL 61354
		815-448-2962	815-488-2962
	States Land	States Land Improvement Corp.	States Land Improvement Corp.
Ottawa	Improvement LSW	Mark Dykema	Mark Dykema
	Processing	P.O. Box 520	P.O. Box 520
	0990800040	Ottawa, IL 61350	Ottawa, IL 61350
		815-434-1808	815-434-1808
Lee	Dixon/GROP Landfill	City of Dixon	Allied Waste Industries of Illinois
Dixon	#2 Compost Facility	Director of Public Works or Mayor	Steve Smith
	(Inactive)	121 W. Second St.	13832 Kostner Ave.
	1038010002	Dixon, IL 61021	Crestwood, IL 60445
	(Certificate of Closure 4-		708-824-3060
	22-03)		
N#	Magan Caunty	Larry Corver	Evens Beaueling Inc
	Macon County Composting Facility	Larry Garver 4225 N. Bearsdale Road	Evans Recycling Inc. Rex D. Evans
Decatur	1150150066		
		Decatur, IL 62526	1868 Midway Road
	(New operator in 2003)	217-428-1039	Murrayville, IL 62988
			217-882-2081
	Macon County Landfill	Macon County Landfill Corp.	Macon County Landfill Corp.
Decatur	Compost Facility	Jeff London	Jeff London
	(Inactive)	Rural Route 8, P.O. Box 115-Hill Road	Rural Route 8, P.O. Box 115-Hill Road
	1158040008	Decatur, IL 62522	Decatur, IL 62522
	(Certificate of Closure	217-963-2976	217-963-2976
	still needed)		
Madison	Roxana Landfill	Roxana Landfill Inc.	Roxana Landfill Inc.
	Compost Facility	Matt Kingsley	Matt Kingsley
Nonaria	1190250011	4600 Cahokia Creek Road	4600 Cahokia Creek Road
	(Permit newal pending)	Roxana, IL 62084	Roxana, IL 62084
	(. cirint nowal politing)	618-656-6912	618-656-6912

County			
	Identification No.	Owner	Operator
	South Chain of Rocks	Waste Management of Illinois Inc. Joe Durako	Waste Management of Illinois Inc. Joe Durako
Granile City	RDF-Phase 2 Compost Facility (Closed)	601 Madison Road	601 Madison Road
	1198010002	East St. Louis, IL 62201	East St. Louis, IL 62201
	(Cert. closed 3-6-02 & 4-		618-271-6788 Ext. 122
	17-02)		
	Centralia Landscape &	City of Centralia, Public Works	City of Centralia, Public Works
Centralia	Waste Recycling (Active, Now inactive)	Donald E. Copple 222 S. Poplar St.	Donald E. Copple 222 S. Poplar St.
	1218020012	Centralia, IL 62801	Centralia, IL 62801
	(Permit was allowed to	618-533-7640	618-533-7640
	expire)		
		O'. (O.) D.III III I	01. (0.1. 5.11. 11. 11.
	Salem Municipal Landfill #2 Compost	City of Salem, Public Works John Pruden	City of Salem, Public Works John Pruden
Salem	Facility	101 S. Broadway	101 S. Broadway
	1218130007	Salem, IL 62881	Salem, IL 62881
	(Permit renewal pending)		618-548-2222 Ext. 232
	-		
	Crystal Lake	City of Crystal Lake, Engineering Dept.	City of Crystal Lake, Engineering Dept.
Crystal Lake	Composting 1110150034	Clyde F. Wakefield P.O. Box 597	Clyde F. Wakefield P.O. Box 597
	1110150034	Crystal Lake, IL 60039-0597	Crystal Lake, IL 60039-0597
		815-459-2020	815-459-2020
	Thelen Sand & Gravel	Thelen Sand & Gravel	Thelen Sand & Gravel
Fox Lake	1114200001	Steve Thelen	Steve Thelen
		28955 W. Route 173-B	28955 W. Route 173-B
		Antioch, IL 60002 847-395-3313	Antioch, IL 60002 847-395-3313
			0.1. 000 00.10
	LHF Compost Inc.	Anna L. Pille	LHF Compost Inc.
Peoria		11510 W. Grub Rd.	Paul Rosenbohm
	1430655530	Mapleton, IL 61547	8412 W. Middle Rd.
	(Open, 6-4-02)	309-565-4826	Peoria, IL 61547 309-697-0963
			309-097-0903
Peoria	Peoria City/County	City of Peoria/County of Peoria Joint	Waste Management of Illinois Inc.
Brimfield	Landfill #1 Compost	Solid Waste Disposal Facility Board	Steven R. Harenberg
	Site	Stephen VanWinkle	3550 E. Washington St.
	1438165005	419 Fulton St., Room 307	East Peoria, IL 61611
	(New operator in 2001)	Peoria, IL 61602 309-494-8800	309-694-0295
Rock Island	Upper Rock Island	Upper Rock Island County Landfill	Upper Rock Island County Landfill
East Moline	County Landfill	David Geier	David Geier
	Compost Site	P.O. Box 159	P.O. Box 159
	1618100014	East Moline, IL 61244	East Moline, IL 61244
	(New permit issued 12-13-01)	309-496-2396	309-496-2396
	10 01)		
	Dirksen Parkway	Secretary of State, Physical Services	Secretary of State, Physical Services
Springfield	Compost Facility	Dave Rusciolelli	Dave Rusciolelli
	1671200110	Room 189, Howlett Building	2901 S. Dirksen Parkway
		Springfield, IL 62756 217-782-6530	Springfield, IL 62702 217-782-6530
		2	2 02 0000

	Facility Identification No.	Owner	Operator
	Sangamon One	City of Springfield Wynne Coplea Municipal Center West Springfield, IL 62701 217-789-2255	City of Springfield Wynne Coplea Municipal Center West Springfield, IL 62701 217-789-2255
	BFI Modern Landfill Compost Facility (Expired Permit) 1630100022 (Permit renewal pending; under new operator)	BFI Waste Systems of N. America Inc. Rodd Bloese 12976 St. Charles Rock Road Bridgeton, MO 63044 314-739-7517	Pioneer Southern Inc. (Affiliate of the Good Earth Inc.) Guenther Burkhardt 5960 Broadway, P.O. Box 266 Lancaster, NY 14086 716-684-8111
	Cottonwood Hills Compost Facility (Under Development) 1630755017 (Expected to open Autumn 2003 or Spring 2004)	Waste Management of Illinois Inc. Joe Durako 601 Madison Road East St. Louis, IL 62201 618-271-6788 Ext. 122	Waste Management of Illinois Inc. Joe Durako 601 Madison Road East St. Louis, IL 62201 618-271-6788 Ext. 122
St. Clair East St. Louis	Milam RDF Compost Facility 1630450001	Waste Management of Illinois Inc. Joe Durako 601 Madison Road East St. Louis, IL 62201 618-271-6788 Ext. 122	Waste Management of Illinois Inc. Joe Durako 601 Madison Road East St. Louis, IL 62201 618-271-6788 Ext. 122
	Freeport Municipal Landfill #4 Compost Facility 1770200015	City of Freeport Reggie A. Taylor 230 W. Stephenson St. Freeport, IL 61032 815-599-5816	City of Freeport Reggie A. Taylor 230 W. Stephenson St. Freeport, IL 61032 815-599-5816
	Pekin Composting Facility 1790600019	Jerry Mahoney 14379 Illinois Route 29 Pekin, IL 61554 309-347-7166	City of Pekin Jerry Mahoney 400 Margaret St. Pekin, IL 61554 309-347-7166
	Brickyard Disposal & Recycling Compost Facility 1838040029	Brickyard Disposal & Recycling Inc. Kenny Samet P.O. Box 985 Danville, IL 61834-0985 217-443-3128	City of Danville Dennis Cool 17 W. Main St. Danville, IL 61832 217-431-2395
Warren Monmouth	Monmouth Municipal 1878080001 (Permit renewal pending)	City of Monmouth Andrew Jackson 100 E. Broadway Monmouth, IL 61462 309-734-2141	City of Monmouth Andrew Jackson 101 E. Broadway Monmouth, IL 61462 309-734-2141
Washington Nashville	Nashville Municipal Compost Facility 1890300009 (Permit renewed, 8-6-02)	City of Nashville, Mayor's Office Mayor Raymond Kolweier 190 N. East Court St. Nashville, IL 62263 618-327-3058	City of Nashville Lindsey Lietz 190 N. East Court St. Nashville, IL 62263 618-327-8621
	CDT Landfill Corp. Compost Facility 1978170005	CDT Landfill Corp. Jeffrey Geiss 2851 Mound Road Joliet, IL 60436 815-741-0736	CDT Landfill Corp. Jeffrey Geiss 2851 Mound Road Joliet, IL 60436 815-741-0736

	Facility Identification No.	Owner	Operator
Will	Land & Lakes/Willow Ranch Compost Facility 1978030003	LaSalle Bank National Association Dorothy Denning 2355 S. Arlington Heights Road Arlington Heights, IL 60005 847-545-5481	Land & Lakes Yard Waste Reclamation Inc. Amanda R. Miller 123 N. Northwest Highway, P.O. Box 778 Park Ridge, IL 60068 708-720-7028
	Willow Ranch Composting Facility 1970100001	LaSalle Bank National Association Dorothy Denning 2355 S. Arlington Heights Road Arlington Heights, IL 60005 847-545-5481	Land & Lakes Yard Waste Reclamation Inc. Amanda R. Miller 123 N. Northwest Highway, P.O. Box 778 Park Ridge, IL 60068 708-720-7028
Williamson Marion	Ashalex Recycling Compost Site (Under development) 1990555107 (Under development as of 4-4-02)	McVicker Enterprise Inc. Jim McVicker 111 S. McVicker Dr. Energy, IL 62933 618-942-3880	McVicker Custom Grinding Inc. Jim McVicker 111 S. McVicker Dr. Energy, IL 62933 618-942-3880
Williamson Carterville	New Earth 1998520006	New Earth Joseph Groskind 11189 Samuel Road Carterville, IL 62918 618-985-5007	New Earth Joseph Groskind 11189 Samuel Road Carterville, IL 62918 618-985-5007
	Rockford Composting Facility/Cherry Valley 2010301128 (New operator in January 2000)	City of Rockford, Public Works Dept. Tom Tullock 425 E. State St. Rockford, IL 61104 815-967-6737	Rock River Disposal Services Inc. Larry W. Lyons 2652 Eastrock Drive, Suite 2B Rockford, IL 61109 815-381-5641
	Rockford Composting Facility/Rockford 2010300109 (New owner/operator & name, 2003)	Woodcycle Inc. dba Rockford Composting Inc. Robert Markam 111 E. 3rd St., Ste. 515 Davenport, IA 52801 815-378-0967	Woodcycle Inc. dba Rockford Composting Inc. Robert Markman 111 E. 3rd St., Ste. 515 Davenport, IA 52801 815-378-0967

Appendix J

Landscape Waste Compost Facilities Ranked by Wastes Received

2002

Compost Facility Name	Municipality	County	Tons/Year	Rank	Remarks	Page
Joyce Farms Recycling Inc.	Essex	Kankakee	41,381	1	Open, 9-12-00	R2.101
Thelen Sand & Gravel	Fox Lake	McHenry	40,045	2		R2.109
Green Organics Inc.	Bristol	Kendall	38,748	3		R2.97
Land & Lakes #5	Deerfield	Lake	27,662	4	AKA L & L/Wheeling	R2.105
Milam RDF	East St. Louis	St. Clair	22,394	5		R6.21
CDT Landfill Corp.	Joliet	Will	21,323	6		R2.90
Rockford Composting/Cherry Valley	Cherry Valley	Winnebago	19,266	7	New op. in 1/00	R1.24
Land & Lakes/Willow Ranch	Romeoville	Will	15,959	8		R2.106
DeKalb County Landfill	DeKalb	DeKalb	15,681	9		R1.20
Quincy Compost Facility	Quincy	Adams	12,980	10	Cert. of Closure 7-30-03	R5.14
Landscape Recycling Center	Urbana	Champaign	11,754	11		R4.24
Peoria City/Co. LF #1 Compost Site	Brimfield	Peoria	11,308	12	New operator in 2001	R3.22
Willow Ranch Composting Facility	Romeoville	Will	10,639	13		R2.110
Roxana Landfill Compost Facility	Roxana	Madison	10,531	14	Permit renewal pending	R6.23
LDK Compost	Lake Bluff	Lake	9,728	15	Cert. closed 1-31-03	R2.107
Brickyard Disposal & Recycling	Danville	Vermilion	6,008	16		R4.22
Rockford Composting/Rockford	Rockford	Winnebago	5,037	17	New O/O & name, 2003	R1.25
Lake Forest Recycling Center	Lake Forest	Lake	3,540	18		R2.103
Crystal Lake Composting	Crystal Lake	McHenry	3,346	19		R2.93
Knox County Landfill Compost Site	Wataga	Knox	3,298	20	Permit renewal pending	R3.18
Monmouth Municipal	Monmouth	Warren	2,526	21	Permit renewal pending	R3.20
Freeport Municipal Landfill #4	Freeport	Stephenson	2,392	22		R1.22
Starlight Drive-in Compost Facility	Kankakee	Kankakee	2,150	23		R2.108
DK-Lake Bluff	Lake Bluff	Lake	1,978	24	New op. as of May 2003	R2.95
Pekin Composting Facility	Pekin	Tazewell	1,960	25		R3.21
Hazel Crest Composting	Hazel Crest	Cook	1,936	26		R2.99
Upper Rock Island County Landfill	East Moline	Rock Island	1,876	27	New permit, 12-13-01	R3.23
States Land Improve. LSW Processing	Ottawa	LaSalle	1,610	28	•	R1.26
LHF Compost Inc.	Peoria	Peoria	1,453	29	Open, 6-4-02	R3.19
James Park Leaf Compost		Cook	1,390	30	Re-activated in 2001	R2.100
Peru Municipal Landfill #2		LaSalle	1,266	31		R1.23
New Earth		Williamson	1,059	32		R7.16
Salem Municipal Landfill #2		Marion	798	33	Permit renewal pending	R6.24
Lake Bluff Municipal #2 Compost Fac.	Lake Bluff	Lake	599	34	New op. as of May 2003	R2.102
Chicago Botanic Garden		Cook	375	35	Cert. closed 7-7-03	R2.91
Nashville Municipal	Nashville	Washington	244	36	Permit renewed, 8-6-02	R6.22
Centralia Landscape & Waste Recycling	Centralia	Marion	78	37	Permit allowed to expire	R6.18
Dirksen Parkway Compost Facility	Springfield	Sangamon	11	38	•	R5.13
Coles County Landfill	Charleston	Coles	4	39	Renewal/Closure needed	
Macon County Compost Facility ^a	Decatur	Macon	N/A	N/A		R4.25
Total	Decatul	IVIACOTT	354,333	111/7		117.20
Average			9,085			
1110.035			-,			
a. Did not report in 2002, former operator	or went out busin	ess, new operato	or in 2003.			

Solid Waste Planning & Recycling

Appendices K, L & M



Contact List for Solid Waste Planning and Recycling Alphabetic by County

County	Organization	Contact	Phone
Adams	Adams County Health Department	Mr. Leonard Schnellbecker	217-222-8440 Ext. 132
Alexander	Southern Five Regional Planning Commission	Ms. Susan Snow	618-634-2284
Bond	Bond County Health Department	Mr. Tom Melvin	618-664-1442 Ext. 149
Boone	Boone County Government	Mr. Kenneth Terrinoni	815-547-4770
Brown	Two Rivers Regional Council of Public Officials	Ms. Victoria Hayden	217-224-8171 Ext. 309
Bureau	Bureau County Courthouse	Ms. Kristine Donarski	815-875-2077
Calhoun	Calhoun County	Mr. Lester Sontag	618-576-2589
Carroll	JoDaviess/Carroll County Solid Waste Agency	Mr. Paul Hartman	815-273-2251
Cass	Two Rivers Regional Council of Public Officials	Ms. Victoria Hayden	217-224-8171 Ext. 309
Champaign	Champaign County Administrator's Office	Ms. Deb Busey	217-384-3776 or 3720
Christian	Christian Co. Solid Waste Management Dept.	Mr. Joe Stepping	217-287-2334
Clark		Mr. Mike Henry	217-382-4207
Clay	Clay County Health Department	Mr. Bill Jay Bruce	618-662-4406
Clinton	Clinton County Health Department	Mr. Mike McMillan	618-594-2723
Coles	Coles Co. Reg. Planning and Devel. Commission	Mr. Jeff Lahr	217-348-0521
Cook	Cook Co. Dept. of Environmental Control	Mr. Raymond Akers Jr.	312-603-8217
	Chicago Department of Streets and Sanitation	Mr. James Conlon	312-744-0789
	South Suburban Mayors and Managers Assoc.	Ms. Karen Hoffschmidt	708-206-1155
	Solid Waste Agency of Northern Cook County	Mr. C. Brooke Beal	847-296-9205
	West Cook County Solid Waste Agency	Ms. Corinne (Cori) English	708-450-0100 Ext. 255
Crawford	Ambraw Valley Solid Waste Management Agency	Mr. Richard A. (Dick) Ralston	618-544-7045
Cumberland	Cumberland County Health Department	Ms. Janet Stierwalt	217-849-3211
DeKalb	DeKalb County Health Department	Ms. Patricia Dashney	815-748-2451
DeWitt	DeWitt County Courthouse	Mr. Andrew L. Killian	217-935-8391
Douglas	Douglas County Health Department	Ms. Cathy Hayden	217-253-4137
DuPage	DuPage County Dept. of Dvpt. and Envl. Concerns	Mr. Anthony Charlton	630-682-7373
Edgar	Edgar County Health Dept.	Ms. Amanda Minor	217-465-2212
Edwards	Edwards County Courthouse	Ms. Becky Alka	618-445-2818
	Effingham County Health Department	Ms. Donna Overbeck	217-342-9237
Fayette	Fayette County Health Department	Mr. Rodney Schultz	618-283-1044
Ford	Ford County Board Member	Mr. Bob Lindgren	217-386-2442
Franklin	Franklin County Courthouse, Public Square	Mr. Keith Ward	618-439-4038
Fulton	Fulton County Health Department	Ms. Rita Wilkinson	309-647-1134 Ext. 241
Gallatin	Egyptian Health Department	Mr. Danny January	618-272-4691
Greene	Jersey County Courthouse	Mr. Alley Ringhausen	618-535-3835/618-467-2265
Grundy	Grundy County Office of Solid Waste Mgt.	Mr. Dean Reed	815-941-3214
Hamilton	Hamilton County Courthouse	Ms. Lovella Craddock	618-643-2721
Hancock	Hancock County Courthouse	Mr. Kenneth Nudd	217-453-6502
Hardin	Hardin County Courthouse	Mr. Wayne Eichorn	618-287-2251
Henderson	Henderson County Courthouse	Mr. John Carrier	309-867-2780
Henry	Henry County Zoning/Building Office	Mr. William J. Philhower	309-937-3419
Iroquois	Iroquois County Administrative Center	Mr. Brian Martell	815-683-2905
Jackson	Jackson County Health Department	Mr. Bart Hagston	618-684-3143 Ext. 136
Jasper	Jasper County Highway Department	Mr. Richard Patterson	618-783-2915
Jefferson	Jefferson County Health Department	Mr. Gary Ashby	618-244-7134/618-244-2640
Jersey	Jersey County Courthouse	Mr. Alley Ringhausen	618-535-3835/618-467-2265
JoDaviess	JoDaviess/Carroll County Solid Waste Agency	Mr. Paul Hartman	815-273-2251
Johnson	Southern Five Regional Planning Commission	Ms. Susan Snow	618-634-2284
Kane	Kane County Dept. of Environmental Mgt.	Mr. Gary Mielke	630-208-3841
Kankakee	Kankakee County RPC	Mr. Michael J. Van Mill	815-937-2940
Kendall	Kendall County	Mr. Marlin Hartman	815-467-9201
Knox	Knox County Landfill Department	Mr. Larry Larson	309-341-0901
Lake	Solid Waste Agency of Lake County	Mr. Peter Adrian	847-336-9340 Ext. 3
LaSalle	LaSalle County Environmental Services and Development		815-434-8666
Lawrence	Ambraw Valley Solid Waste Management Agency	Mr. Richard A. (Dick) Ralston	618-544-7045
	rans, state management rigoroj	(2.30) (4.00)	

County	Organization	Contact	Phone
Lee	Lee County	Mr. Walter Willis	815-284-1164
Livingston	Livingston County Zoning Department	Mr. Charles T. (Chuck) Schopp	815-844-7741
Logan	Logan County Joint Solid Waste Agency	Ms. Mitzi Rohlfs	217-732-9636
Macon	Macon County Solid Waste Management Dept.	Ms. Kristin Simon	217-425-4512
Macoupin	Macoupin County	Mr. Richard Lounsbury	217-854-3717
Madison	Madison County Planning and Development	Ms. Denise McClearey	618-692-6200 Ext. 4666
Marion	Marion County Courthouse	Mr. Steve Bailey	618-548-3400
Marshall	•	Ms. Cassie Jeffery	815-875-3396
Mason	Two Rivers Regional Council of Public Officials	Ms. Victoria Hayden	217-224-8171 Ext. 309
Massac	Southern Five Regional Planning Commission	Ms. Susan Snow	618-634-2284
McDonough	Western Illinois Regional Council	Mr. Chad Braatz	309-837-3941
McHenry	McHenry Co. Dept. of Planning and Development	Ms. Leonore Buckley	815-334-4560
McLean	Ecology Action Center	Ms. Michelle Covi	309-454-3169
Menard	Menard County Health Department	Mr. Cliff Schmidt	217-632-3196
Mercer	Western Illinois Regional Council	Mr. Chad Braatz	309-837-3941
Monroe	Monroe-Randolph Bi-County Health Department	Mr. John Wagner	618-939-3871 Ext. 13
Montgomery	Montgomery Co. Coordinated Services Office	Ms. Christine Daniels	217-532-9577
Morgan	Morgan County Courthouse	Mr. Virgil Smith	217-744-7202
Moultrie	Moultrie County Health Dept.	Ms. Angie Hogan	217-728-4114
Ogle	Ogle Co. Solid Waste Management Dept.	Mr. Steve Rypkema	815-732-4020
Peoria	County of Peoria	Ms. Karen Raithel	309-672-6932
Perry		Mr. Danny Wildermuth	618-357-5144
Piatt		Mr. Robert H. Scheffer	217-762-7009
Pike	Pike County Cooperative Extension Service	Ms. Marianne M. Adams	217-285-5543
Pope	Pope County Courthouse	Mr. Larry Richards	618-683-8101
Pulaski		Ms. Susan Snow	618-634-2284
Putnam	Three County Recycling Program	Ms. Cassie Jeffery	815-875-3396
Randolph	Monroe-Randolph Bi-County Health Department	Mr. Mike Springston	618-443-4127
Richland	Ambraw Valley Solid Waste Management Agency	Mr. Richard A. (Dick) Ralston	618-544-7045
Rock Island	Rock Island County Solid Waste Mgt. Agency (RICWMA)	Mr. Mike Boesen	309-793-6300/309-788-8925
Saline	Egyptian Health Department	Mr. Danny January	618-272-4691
Sangamon	Sangamon County Department of Public Health	Ms. Natalie Albers	217-535-3100
-	Two Rivers Regional Council of Public Officials	Ms. Victoria Hayden	217-224-8171 Ext. 309
Scott		Ms. Victoria Hayden	217-224-8171 Ext. 309
Shelby	Shelby County SW Committee	Mr. Rich Reynolds	217-774-4534
St. Clair	St. Clair County Health Department	Ms. Karen M. Stokes	618-233-7769
	Three County Recycling Program	Ms. Cassie Jeffery	815-875-3396
Stephenson	Stephenson County	Mr. Chris L. Isbell	815-235-7497
Tazewell	Tazewell County Health Department	Mr. Ray Corey	309-925-5511
Union		Ms. Susan Snow	618-634-2284
Vermilion	Vermilion County Health Department	Ms. Lynn Wolgamot	217-431-2662 Ext. 249
Wabash	Wabash County Health Department	Ms. Marina Sample	618-263-3873
Warren	Western Illinois Regional Council	Mr. Chad Braatz	309-837-3941
	•	Ms. Jamie Guyman	618-327-3644
Washington Wayne	Washington County Health Department Wayne County Health Department	Mr. Clark Griffith	618-842-5166
White	Egyptian Health Department	Mr. Danny January	618-272-4691
Whiteside	Whiteside County Public Works Dept.	Mr. Peter A. Petrowsky	815-772-7651
Will	Will Co. Land Use Dept.	Mr. Dean Olson	815-774-7891
Williamson	•	Ms. Saundra Jent	
Winnebago	Williamson County Courthouse Winnebago County Administration Building	Mr. Steve Chapman	618-997-1301 Ext. 100 815-987-2590 or 987-3068
Woodford		Mr. Robert L. Harbin Jr.	
vvoodiora	Association for the Developmentally Disabled	IVII. NUDEIL L. MAIDIII JI.	309-467-3015

Appendix L

Adoption Dates
And Updates for
Solid Waste
Management Plans
Alphabetic by County

		Original Plan		Five Year Pl	an Update
County	Organization	Adopted	Readopted	Completed	Due Date
Adams	Adams County Health Department	1-13-93	8-10-93	No	8-10-98
Alexander	Southern Five Regional Planning Commission	4-20-94	9-20-94	No	9-20-99
Bond	Bond County Health Department	2-7-95	1-2-96	2-7-01	1-2-01
Boone	Boone County Government	2-23-95		12-10-01	2-23-00
Brown	Two Rivers Regional Council of Public Officials	2-14-95	9-11-95	9-8-00	9-11-00
Bureau	Bureau County Courthouse	6-13-95		6-13-00	6-13-00
Calhoun	Calhoun County	6-6-96		4-5-01	6-6-01
Carroll	JoDaviess/Carroll County Solid Waste Agency	2-16-95		2-16-00	2-16-00
Cass	Two Rivers Regional Council of Public Officials	2-27-95	9-11-95	9-8-00	9-11-00
Champaign	Champaign County Administrator's Office	2-19-91		11-19-96	2-19-96
Christian	Christian Co. Solid Waste Management Dept.	7-12-94	10-11-94	10-12-00	10-11-99
Clark	Clark County Health Department	7-12-96		1-11-02	7-12-01
Clay	Clay County Health Department	7-9-96		Yes	7-9-01
Clinton	Clinton County Health Department	3-20-95	1-15-96	8-1-01	1-15-01
Coles	Coles Co. Reg. Planning and Devel. Commission	7-9-96		No	7-9-01
Cook	Cook Co. Dept. of Environmental Control	5-7-95		10-6-00	5-7-00
	Chicago Department of Streets and Sanitation	3-25-92		12-1-97	3-25-97
	South Suburban Mayors and Managers Assoc.	5-2-91		N/A	N/A
	Solid Waste Agency of Northern Cook County	4-10-91		N/A	N/A
	West Cook County Solid Waste Agency	6-18-92	9-17-92	5-3-00	6-18-97
Crawford	Ambraw Valley Solid Waste Management Agency	1-13-95	10-13-95	10-6-00	10-13-00
Cumberland	Cumberland County Health Department	7-9-96		No	7-9-01
DeKalb	DeKalb County Health Department	3-15-95		4-19-00	3-15-00
DeWitt	DeWitt County Courthouse	1-12-95	9-14-95	5-17-01	9-14-00
Douglas	Douglas County Health Department	1-17-95	9-20-95	1-17-01	9-20-00
DuPage	DuPage County Public Works	2-26-91		11-12-96	2-26-96
Edgar	Edgar County Health Dept.	7-17-96		No	7-17-01
Edwards	Edwards County Courthouse	6-3-96		5-29-01	6-3-01
Effingham	Effingham County Health Department	12-19-94		12-22-99	12-19-99
Fayette	Fayette County Health Department	12-13-94		12-3-99	12-13-99
Ford	Ford County Board Member	1-17-95	9-12-95	No	9-12-00
Franklin	Franklin County Courthouse, Public Square	8-20-95		11-20-01	8-20-00
Fulton	Fulton County Health Department	7-9-96		7-13-01	7-9-01
Gallatin	Egyptian Health Department	7-13-95		11-9-00	7-13-00
Greene	Jersey County Courthouse	6-12-96		12-6-01	6-12-01
Grundy	Grundy County Office of Solid Waste Mgt.	11-10-92	6-15-93	6-9-98	6-15-98
Hamilton	Hamilton County Courthouse	No	No	No	No
Hancock	Hancock County Courthouse	7-17-91		No	7-17-96
Hardin	Hardin County Courthouse	4-20-94	9-6-94	3-17-99	9-6-99
Henderson	Henderson County Courthouse	9-13-94		4-4-00	9-13-99
Henry	Henry County Zoning/Building Office	10-13-92		5-12-98	10-13-97
Iroquois	Iroquois County Administrative Center	12-10-91		4-8-97	12-10-96
Jackson	Jackson County Health Department	8-14-96		8-8-01	8-14-01
Jasper	Jasper County Highway Department	12-14-94		10-5-99	12-14-99
Jefferson	Jefferson County Health Department	8-12-96		12-10-01	8-12-01
Jersey	Jersey County Courthouse	6-11-96		No	6-11-01
JoDaviess	JoDaviess/Carroll County Solid Waste Agency	2-14-95		2-16-00	2-14-00
Johnson	Southern Five Regional Planning Commission	4-20-94	9-9-94	No	9-9-99
Kane	Kane County Dept. of Environmental Mgt.	11-10-92		3-10-98	11-10-97
Kankakee	Kankakee County RPC	10-12-93	8-8-95	8-1-00	8-8-00
Kendall	Kendall County	5-16-95		7-00	5-16-00
Knox	Knox County Landfill Department	6-19-96		11-21-01	6-19-01
Lake	Solid Waste Agency of Lake County	9-12-89	9-1-91	9-13-94	9-1-96

		Original Plan		Five Year Pl	an Update
County	Organization	Adopted	Readopted	Completed	Due Date
LaSalle	LaSalle County Environmental Services and Development	11-7-91		11-7-96	11-7-96
Lawrence	Ambraw Valley Solid Waste Management Agency	1-11-95	10-11-95	10-6-00	10-11-00
Lee	Lee County	8-18-93	9-18-93	10-20-98	9-18-98
Livingston	Livingston County Zoning Department	11-8-94		10-14-99	11-8-99
Logan	Logan County Joint Solid Waste Agency	1-17-95	9-19-95	9-19-00	9-19-00
Macon	Macon County Solid Waste Management Dept.	2-13-91		4-11-96	2-13-96
Macoupin	Macoupin County	6-10-96		5-14-02	6-10-01
Madison	Madison County Planning and Development	6-20-90	4-29-91	4-29-96	4-29-96
Marion	Marion County Courthouse	12-13-94		8-14-01	12-13-99
Marshall	Three County Recycling Program	6-8-95		6-8-00	6-8-00
Mason	Two Rivers Regional Council of Public Officials	2-14-95	10-10-95	9-8-00	10-10-00
Massac	Southern Five Regional Planning Commission	4-20-94	9-6-94	12-10-01	9-6-99
McDonough	Western Illinois Regional Council	2-14-95		4-12-00	2-14-00
McHenry	McHenry Co. Dept. of Planning and Development	8-20-91		11-18-97	8-20-96
McLean	Ecology Action Center	10-15-91	10-20-92	12-16-97	10-20-97
Menard	Menard County Health Department	2-28-95		3-6-00	2-28-00
Mercer	Western Illinois Regional Council	2-15-95		5-9-00	2-15-00
Monroe	Monroe-Randolph Bi-County Health Department	6-20-90	4-29-91	7-16-96	4-29-96
Montgomery	Montgomery Co. Coordinated Services Office	6-11-96		1-9-02	6-11-01
Morgan	Morgan County Courthouse	2-14-95	9-25-95	9-25-00	9-25-00
Moultrie	Moultrie County Health Dept.	7-9-96		No	7-9-01
Ogle	Ogle Co. Solid Waste Management Dept.	11-17-92	6-15-93	6-16-98	6-15-98
Peoria	County of Peoria	5-13-91	6-11-91	5-3-96	6-11-96
Perry	Perry County Government Building	8-27-96		11-27-01	8-27-01
Piatt	Piatt County Courthouse	1-17-95	9-19-95	No	9-19-00
Pike	Pike County Cooperative Extension Service	2-17-95	9-26-95	9-8-00	9-26-00
Pope	Pope County Courthouse	4-20-94	9-6-94	5-25-01	9-6-99
Pulaski	Southern Five Regional Planning Commission	4-20-94	9-6-94	No	9-6-99
Putnam	Three County Recycling Program	6-12-95		6-12-00	6-12-00
Randolph	Monroe-Randolph Bi-County Health Department	2-27-95	1-16-96	10-25-01	1-16-01
Richland	Ambraw Valley Solid Waste Management Agency	1-10-95	10-10-95	10-6-00	10-10-00
Rock Island	Rock Island County Solid Waste Mgt. Agency (RICWMA)	2-19-91		1-23-96	2-19-96
Saline	Egyptian Health Department	7-20-95		10-19-00	7-20-00
Sangamon	Sangamon County Department of Public Health	2-5-91	7-9-91	8-13-96	7-9-96
Schuyler	Two Rivers Regional Council of Public Officials	2-13-95	9-11-95	9-8-00	9-11-00
Scott	Two Rivers Regional Council of Public Officials	2-6-95	9-18-95	9-8-00	9-18-00
Shelby	Shelby County SW Committee	7-10-96		No	7-10-01
St. Clair	St. Clair County Health Department	6-20-90	4-29-91	4-29-96	4-29-96
Stark	Three County Recycling Program	6-13-95		6-13-00	6-13-00
Stephenson	Stephenson County	11-9-94		10-12-99	11-9-99
Tazewell	Tazewell County Health Department	3-27-91	8-28-91	8-28-96	8-28-96
Union	Southern Five Regional Planning Commission	4-20-94	9-7-94	9-20-99	9-7-99
Vermilion	Vermilion County Health Department	11-15-94		10-12-99	11-15-99
Wabash	Wabash County Health Department	6-3-96		6-18-01	6-3-01
Warren	Western Illinois Regional Council	3-6-95		4-12-00	3-6-00
Washington	Washington County Health Department	3-14-95	3-5-96	5-13-01	3-5-01
Wayne	Wayne County Health Department	6-13-96		6-12-01	6-13-01
White	Egyptian Health Department	7-19-95		11-14-00	7-19-00
Whiteside	Whiteside County Public Works Dept.	9-18-91		11-19-96	9-18-96
Will	Will Co. Land Use Dept.	1-17-91		11-16-95	1-17-96
Williamson	Williamson County Courthouse	8-29-96		No	8-29-01
Winnebago	Winnebago County Administration Building	2-28-91		2-22-96	2-28-96
Woodford	Association for the Developmentally Disabled	7-12-94	11-14-95	12-12-00	11-14-00

County Organization No B-108			Five Year P	Five Year Plan Update		an Update
Adams Adams Adams County Realth Department No 8-10-98 No 8-10-98 Regional Planning Commission No 9-20-99 9-20-94 Regional Planning Commission No 9-20-99 9-20-94 Regional Planning County	County	Organization		=		=
Bonn			-		•	
Boone Boone County Government 12-10-01 2-23-00 12-10-08 Brown Two Rivers Regional Council of Public Officials 9-8-00 9-11-00 9-8-05 Carboun Calhoun County 45-01 6-6-01 4-5-06 Carboun Jobaviess-Caroll County Solid Waste Agency 2-16-00 2-16-00 2-16-00 Cass Two Rivers Regional Council of Public Officials 9-8-00 9-11-00 9-8-05 Changaige Champaige County Administrator's Office 11-19-00 1-11-99 1-23-02 11-19-01 Charistian Charter County Health Department 1-11-02 7-12-01 1-11-07 Clark Coles Co. Reg. Planning and Devel. Commission No. 7-9-01 7-9-01 Clark Coles Co. Reg. Planning and Devel. Commission No. 7-9-01 7-9-06 Coko Cook Co. Dept. of Environmental Control 10-6-00 5-7-00 10-6-05 Coles Co. Reg. Planning and Devel. Commission No. 7-9-01 7-9-06 Coko Cook Co. Dept. of Environmental Control 10-6-05 5-7-00 10-6-05 Colar Sal	Alexander	Southern Five Regional Planning Commission	No	9-20-99		9-20-04
Brown Two Rivers Regional Council of Public Officials 9-8-00 9-11-00 9-8-05	Bond	Bond County Health Department	2-7-01	1-2-01		2-7-06
Bureau Bureau Bureau County Courthouse 6-13-00 6-13-05 Calhoun Cantrol Cantrol	Boone	Boone County Government	12-10-01	2-23-00		12-10-06
Calhoun Calhoun County 4-5-01 6-6-01 4-5-08 Carson JoDaviess/Carroll County Solid Waste Agency 2-16-00 2-16-00 2-16-00 Cass Two Rivers Regional County of Public Officials 9-8-00 9-11-00 9-8-05 Champaign Champaign County Administrator's Office 11-19-96 2-19-96 1-23-02 11-19-01 Christian County Champaign County Administrator's Office 11-19-96 2-19-96 1-23-02 11-19-01 Clark Clark County Health Department 1-11-02 7-12-01 1-11-07 Clark Clark County Health Department 4-5-08 7-9-01 1-11-07 Clook Coles Co. Reg. Planning and Devel. Commission No 7-9-01 7-9-06 Cook Colock Co. Reg. Planning and Devel. Commission 12-1-97 3-25-97 12-1-06 Cook Coles Co. Reg. Planning and Devel. Commission 12-1-97 3-25-97 12-1-06 Cook Coles Co. Reg. Planning and Devel. Commission 12-1-97 3-25-97 12-1-06 Cowner Columbrian 4-19-06 <td>Brown</td> <td>Two Rivers Regional Council of Public Officials</td> <td>9-8-00</td> <td>9-11-00</td> <td></td> <td>9-8-05</td>	Brown	Two Rivers Regional Council of Public Officials	9-8-00	9-11-00		9-8-05
Carroll JoDaviess/Carroll County Solid Waste Agency 2-16-00 2-16-00 9-11-00 9-8-05 1-19-96 1-23-02 1-19-96 1-23-02 1-19-96 1-23-02 1-19-96 1-23-02 1-19-96 1-19-96 1-23-02 1-19-96	Bureau	Bureau County Courthouse	6-13-00	6-13-00		6-13-05
Cass Two Rivers Regional Council of Public Officials 9-8-00 9-11-00 9-8-05 Champaign Champaign County Administrator's Office 11-19-96 2-19-96 1-23-02 11-11-07 Clark Christian Co. Solid Waste Management Dept. 10-12-05 10-12-05 11-19-07 Clark Clark County Health Department 11-10-2 7-12-01 1-11-07 Clary Clay County Health Department 8-1-01 11-15-01 8-1-06 Colos Colos Co. Reg. Planning and Devel. Commission No 7-9-01 7-9-06 Color Colos Co. Dept. of Environmental Control 10-6-05 5-7-00 10-6-05 Color Colos Co. Dept. of Environmental Control 10-6-00 5-7-00 10-6-05 Combination All	Calhoun	Calhoun County	4-5-01	6-6-01		4-5-06
Champaign Champaign County Administrator's Office 11-19-96 2-19-98 1-23-02 11-19-01 Chark Christian Co. Solid Waste Management Dept. 10-12-00 10-11-99 10-12-05 Clark Clark County Health Department 1-11-02 7-12-01 1-11-10-11 Clark County Health Department Yes 7-9-01 8-1-06 Coles Coles Co. Reg. Planning and Devel. Commission No 7-9-01 8-1-06 Coles Co. Reg. Planning and Devel. Commission No 7-9-01 7-9-01 7-9-01 Coles Co. Reg. Planning and Devel. Commission No 7-9-01 7-9-01 10-6-05 Chicago Department of Streets and Sanitation 12-1-97 3-25-97 10-6-05 Chicago Department of Streets and Sanitation 12-1-97 3-25-97 10-6-05 Grawford Ambray Stage Agency of Northern Cook County NA NA NA West Cook County Solid Waste Management Agency 10-6-00 10-13-00 10-6-05 Cumberland Comberland County Health Department No 7-9-01 7-9-06 DeVisit <td< td=""><td>Carroll</td><td>JoDaviess/Carroll County Solid Waste Agency</td><td>2-16-00</td><td>2-16-00</td><td></td><td>2-16-05</td></td<>	Carroll	JoDaviess/Carroll County Solid Waste Agency	2-16-00	2-16-00		2-16-05
Christian Christian Co. Solid Waste Management Dept. 10-12-00 10-11-99 10-12-05 Clar County Health Department 1-11-02 7-12-01 1-11-07 Clar County Health Department Yes 7-9-01 Clar County Health Department Yes 7-9-01 7-9-06 Cole Co. Cole Co. Conty Health Department Service Ser	Cass	Two Rivers Regional Council of Public Officials	9-8-00	9-11-00		9-8-05
Clark County Health Department 1-11-02 7-12-01 1-11-07 Clay County Health Department Yes 7-9-01 8-1-06 Clointon Clinton Clinton County Health Department 8-1-01 1-15-01 8-1-06 Cook Cook Co. Reg. Planning and Devel. Commission No 7-9-01 7-9-06 Cook Cook Co. Dept. of Environmental Control 10-6-00 5-7-00 10-6-05 Chicago Department of Streets and Sanilation 12-1-97 3-25-97 12-1-02 South Suburban Mayors and Managers Assoc. N/A N/A N/A Soil Waste Agency of Northern Cook County 5-3-00 6-18-97 5-3-05 Crawford Ambreav Valley Solid Waste Management Agency 10-6-00 10-13-30 10-6-05 Cumberland County Health Department 4-19-00 3-15-00 4-19-05 DeVall DeVillad County Courthouse 5-17-01 9-14-00 5-17-06 Duuglas Douglas County Health Department 1-17-06 2-26-96 4-23-02 1-17-06 Edwards Edwards 1-12-90 No <t< td=""><td>Champaign</td><td>Champaign County Administrator's Office</td><td>11-19-96</td><td>2-19-96</td><td>1-23-02</td><td>11-19-01</td></t<>	Champaign	Champaign County Administrator's Office	11-19-96	2-19-96	1-23-02	11-19-01
Clay Clay County Health Department St	Christian	Christian Co. Solid Waste Management Dept.	10-12-00	10-11-99		10-12-05
Clinton Clinton County Health Department 8-1-01 1-15-01 8-1-06 Coles Coles Co. Reg. Planning and Devel. Commission No 7-9-01 7-9-06 Cook Co. Debt. of Environmental Control 10-6-00 5-7-00 10-6-05 Chicago Department of Streets and Sanitation 12-1-97 3-25-97 12-1-02 South Suburban Mayors and Managers Assoc. N/A N/A N/A Solid Waste Agency of Northern Cook County N/A N/A N/A West Cook County Solid Waste Agency 5-3-00 6-18-97 5-3-05 Crawford Ambraw Yalley Solid Waste Agency 10-6-00 10-13-00 10-6-03 Cumberland Cumberland County Health Department 4-19-00 3-15-00 4-19-05 DeWalb DeVident DeVitt County Courthouse 5-17-01 9-14-00 5-17-06 DeWalb DeVident DeVitt County Health Department 1-17-01 9-20-00 1-17-06 DuPage DuPage County Public Works 11-12-96 2-26-9 4-23-02 11-12-01 Edwards Edwards Edwards County Healt	Clark	Clark County Health Department	1-11-02	7-12-01		1-11-07
Coles Coles Co. Reg. Planning and Devel. Commission No 7-9-01 7-9-06 Cook Cook Co. Dept. of Environmental Control 10-6-05 5-7-00 10-6-05 Chicago Department of Streets and Sanitation 12-1-97 3-25-97 12-1-02 South Suburban Mayors and Managers Assoc. N/A N/A N/A Solid Waste Agency of Northern Cook County N/A N/A N/A West Cook County Solid Waste Management Agency 5-3-00 6-18-97 5-3-05 Crawford Ambraw Yalley Solid Waste Management Agency 10-6-00 10-13-00 10-6-05 Cumberland Derkalb Derkalb County Health Department 4-19-00 3-15-00 4-19-05 DeWitt Derwitt Derwitt County Courthouse 5-17-01 9-14-00 5-17-06 Durlage Durlage County Health Department 1-17-09 1-17-06 1-17-06 Edyar Edyar County Public Works 11-12-01 9-20-00 1-17-06 Edwards Edyar County Public Works 11-12-01 8-20-01 6-3-01 5-29-01 E	Clay	Clay County Health Department	Yes	7-9-01		
Cook Cook Co. Dept. of Environmental Control 10-6-00 5-7-00 10-6-05 Chicago Department of Streets and Sanitation 12-1-97 3-25-97 12-1-02 South Suburban Mayors and Managers Assoc. N/A N/A N/A Solid Waste Agency of Northern Cook County N/A N/A N/A West Cook County Solid Waste Agency 5-3-00 6-18-97 5-3-00 Crawford Ambraw Valley Solid Waste Agency 10-6-00 101-3-00 10-6-05 Cumberland Cumberland County Health Department No 7-9-01 7-9-06 DeWitt DeWalt County Health Department 4-19-00 3-15-00 4-19-05 DeWitt DeWild DeWitt County Courthouse 5-17-01 9-14-00 5-17-06 DuPage DuPage County Public Works 11-12-96 2-26-96 4-23-02 11-12-01 Edgar Edgar County Health Department 12-22-99 12-13-99 12-13-04 Fayette Edwards County Courthouse 5-29-01 6-3-01 5-29-06 Effingham Effingham Effingham County Health Department 12-3	Clinton	Clinton County Health Department	8-1-01	1-15-01		8-1-06
Chicago Department of Streets and Sanitation 12-1-97 3-25-97 12-1-02	Coles	Coles Co. Reg. Planning and Devel. Commission	No	7-9-01		7-9-06
South Suburban Mayors and Managers Assoc. N/A N/A N/A Solid Waste Agency of Northern Cook County N/A N/A N/A West Cook County Solid Waste Agency 5-3-00 6-18-97 5-3-05 Crawford Ambraw Valley Solid Waste Management Agency 10-6-00 10-13-00 10-6-05 Cumberland Cumberland County Health Department 4-19-00 3-15-00 4-19-06 DeKalb DeKalb DeKalb County Health Department 4-19-00 3-15-00 4-19-06 DeWitt DeWitt County Courthouse 5-17-01 9-14-00 5-17-06 DuPage Duoylas County Health Department 1-17-01 9-20-00 1-17-06 Edgar Edgar County Health Department 1-17-06 2-26-96 4-23-02 11-12-01 Edwards Edwards County Health Department 12-22-99 12-19-99 12-25-00 Effingham County Boulth Department 12-22-99 12-19-99 12-22-04 Fayette Fayette County Health Department 12-20-01 8-20-00 9-12-05 Franklin	Cook	Cook Co. Dept. of Environmental Control	10-6-00	5-7-00		10-6-05
Solid Waste Agency of Northern Cook County N/A N/A West Cook County Solid Waste Agency 5-3-00 6-18-97 5-3-05		Chicago Department of Streets and Sanitation	12-1-97	3-25-97		12-1-02
West Cook County Solid Waste Agency 5-3-00 6-18-97 5-3-05 Crawford Ambraw Valley Solid Waste Management Agency 10-6-00 10-13-00 10-6-05 Cumberland County Health Department No 7-9-01 7-9-06 DeKalb DeKalb County Health Department 4-19-00 3-15-00 4-19-05 DeWitt DeWitt County Courthouse 5-17-01 9-14-00 5-17-06 Duglas Douglas County Health Department 1-11-01 9-20-00 1-17-06 DuPage DuPage County Public Works 11-12-96 2-26-96 4-23-02 11-12-01 Edgar Edgar County Health Dept No 7-17-01 7-17-06 Edwards County Courthouse 5-29-01 6-3-01 5-29-06 Effingham County Health Department 12-22-99 12-13-99 12-22-04 Fayette Fayette County Health Department 12-29-99 12-13-99 12-13-04 Ford Ford County Board Member No 9-12-00 91-20-0 Franklin Franklin County Courthouse, Public Square 11-20-01 7-13-00 11-20-06 Glalatin Egy		South Suburban Mayors and Managers Assoc.	N/A	N/A		N/A
Crawford Ambraw Valley Solid Waste Management Agency 10-6-00 10-13-00 10-6-05 Cumberland Cumberland County Health Department No 7-9-01 7-9-06 DeWallb DeWallb County Health Department 4-19-00 3-15-00 4-19-05 DeWitt DeWitt County Courthouse 5-17-01 9-14-00 5-17-06 DuPage Douglas County Health Department 1-17-01 9-20-00 1-17-06 Edwards DuPage County Public Works 11-12-96 2-26-96 4-23-02 11-12-01 Edwards Edwards County Courthouse 5-29-01 6-3-01 5-29-06 Effingham Effingham County Health Department 12-29-99 12-25-04 Fayette Fayette County Health Department 12-3-99 12-13-04 Ford Ford County Board Member No 9-12-00 9-12-05 Franklin Franklin County Courthouse, Public Square 11-20-01 8-20-00 11-20-06 Fulton Fulton County Courthouse 12-6-01 6-12-01 7-3-01 7-3-06 Gallatin		Solid Waste Agency of Northern Cook County	N/A	N/A		N/A
Cumberland DeKalb DeKalb DeValtb County Health Department No 7-9-01 7-9-06 DeKalb DeKalb County Health Department 4-19-00 3-15-00 4-19-05 DeWitt DeWitt County Courthouse 5-17-01 9-14-00 5-17-06 Douglas Douglas County Health Department 1-17-01 9-20-00 1-17-06 DuPage DeValpe DuPage County Public Works 11-12-96 2-26-96 4-23-02 11-12-01 Edwards County Courthouse 5-29-01 6-3-01 7-17-06 Edwards Edwards County Health Department 12-22-99 12-13-99 12-22-04 Fayette Fayette County Health Department 12-29-99 12-13-04 9-12-00 9-12-00 Ford Ford County Board Member No 9-12-00 <td< td=""><td></td><td>West Cook County Solid Waste Agency</td><td>5-3-00</td><td>6-18-97</td><td></td><td>5-3-05</td></td<>		West Cook County Solid Waste Agency	5-3-00	6-18-97		5-3-05
DeKalb DeKalb County Health Department 4-19-00 3-15-00 4-19-05 DeWitt DeWitt County Courthouse 5-17-01 9-14-00 5-17-06 Douglas Douglas County Health Department 1-17-01 9-20-00 1-17-06 DuPage DuPage County Public Works 11-12-96 2-26-96 4-23-02 11-12-01 Edwards Edwards County Health Dept. No 7-17-01 5-29-06 Edwards Edwards County Courthouse 5-29-01 6-3-01 5-29-06 Effingham Effingham County Health Department 12-3-99 12-13-99 12-22-04 Fayette Fayette County Health Department 12-3-99 12-13-99 12-23-04 Ford Ford County Board Member No 9-12-00 9-12-00 9-12-00 Fulton Fulton County Health Department 11-20-01 8-20-00 11-20-06 Gular Farakilin County Courthouse 11-9-00 7-13-00 11-20-06 Greene Jersey County Courthouse 12-6-01 6-12-01 7-2-01 7-2-01 <t< td=""><td>Crawford</td><td>Ambraw Valley Solid Waste Management Agency</td><td>10-6-00</td><td>10-13-00</td><td></td><td>10-6-05</td></t<>	Crawford	Ambraw Valley Solid Waste Management Agency	10-6-00	10-13-00		10-6-05
DeWitt Dewitt County Courthouse 5-17-01 9-14-00 5-17-06 Douglas Douglas County Health Department 1-17-01 9-20-00 1-17-06 DuPage DuPage County Public Works 11-12-96 2-26-96 4-23-02 11-12-01 Edgar Edgar County Health Dept. No 7-17-01 7-17-06 Edwards Edwards County Courthouse 5-29-01 6-3-01 5-29-06 Effingham Effingham County Health Department 12-22-99 12-19-99 12-22-04 Fayette Fayette Fayette County Health Department 12-3-99 12-13-04 12-22-04 Ford Ford County Beath Member No 9-12-00 9-12-05 Franklin Franklin County Courthouse, Public Square 11-20-01 8-20-00 11-20-06 Fulton Fulton County Health Department 11-9-05 7-13-00 7-13-06 Gallatin Egyptian Health Department 11-9-00 7-9-01 7-13-06 Greene Jersey County Courthouse 12-6-01 6-12-01 12-6-06 Grundy Grundy Office of Solid Waste Mgt. 6-9-98 6-15-98 Yes 6-9-03 Hamilton County Courthouse <td< td=""><td>Cumberland</td><td>Cumberland County Health Department</td><td>No</td><td>7-9-01</td><td></td><td>7-9-06</td></td<>	Cumberland	Cumberland County Health Department	No	7-9-01		7-9-06
Douglas Douglas County Health Department 1-17-01 9-20-00 1-17-06 DuPage DuPage County Public Works 11-12-96 2-26-96 4-23-02 11-12-01 Edgar County Health Dept No 7-17-01 7-17-06 Edwards Edwards County Courthouse 5-29-01 6-3-01 5-29-06 Effingham Effingham County Health Department 12-22-99 12-19-99 12-22-04 Fayette Fayette County Health Department 12-3-99 12-13-99 12-22-04 Ford Ford County Board Member No 9-12-00 9-12-05 Franklin Franklin County Courthouse, Public Square 11-20-01 8-20-00 11-20-06 Fulton Fulton County Health Department 7-13-01 7-9-01 7-13-06 Gallatin Egyptian Health Department 11-9-00 7-13-00 11-9-05 Greene Jersey County Courthouse 12-6-01 6-12-01 12-6-06 Grundy Grundy County Office of Solid Waste Mgt. 6-9-98 6-15-98 6-15-98 6-9-03 Ham	DeKalb	DeKalb County Health Department	4-19-00	3-15-00		4-19-05
DuPage Edgar DuPage Edgar County Public Works 11-12-96 2-26-96 4-23-02 11-12-01 Edgar Edgar County Health Dept. No 7-17-01 7-17-06 Edwards Edwards County Courthouse 5-29-01 6-3-01 5-29-02 Effingham Effingham County Health Department 12-22-99 12-19-99 12-22-04 Fayette Fayette County Health Department 12-3-99 12-13-99 12-13-04 Ford Ford County Board Member No 9-12-00 9-12-05 Franklin Franklin County Courthouse, Public Square 11-20-01 8-20-00 11-20-06 Gulatin Egyptian Health Department 11-9-00 7-13-00 11-9-05 Greene Jersey County Courthouse 12-6-01 6-12-01 12-6-06 Grundy Grundy County Office of Solid Waste Mgt. 6-9-98 6-15-98 Yes 6-9-03 Hamilton Hamilton County Courthouse No 7-17-96 No 7-17-01 Hancock Hancock County Courthouse 3-17-99 9-6-99 3-17-04 <td>DeWitt</td> <td>DeWitt County Courthouse</td> <td>5-17-01</td> <td>9-14-00</td> <td></td> <td>5-17-06</td>	DeWitt	DeWitt County Courthouse	5-17-01	9-14-00		5-17-06
Edgar Edgar County Health Dept. No 7-17-01 7-17-06 Edwards Edwards County Courthouse 5-29-01 6-3-01 5-29-06 Effingham Effingham County Health Department 12-22-99 12-19-99 12-22-04 Fayette Fayette County Health Department 12-3-99 12-13-99 12-13-99 Ford Ford County Board Member No 9-12-00 9-12-05 Franklin Franklin County Courthouse, Public Square 11-20-01 8-20-00 11-20-06 Fulton Fulton County Health Department 7-13-01 7-9-01 7-13-06 Gallatin Egyptian Health Department 11-9-00 7-13-00 11-20-06 Greene Jersey County Courthouse 12-6-01 6-12-01 12-6-06 Grundy Grundy County Office of Solid Waste Mgt. 6-9-98 6-15-98 Yes 6-9-03 Hamilton County Courthouse No 7-17-96 No 7-17-04 Hancock Harcin County Courthouse 3-17-99 9-6-99 3-17-04 Henderson Henderson County Courthouse	Douglas	Douglas County Health Department	1-17-01	9-20-00		1-17-06
Edwards Edwards County Courthouse 5-29-01 6-3-01 5-29-06 Effingham Effingham County Health Department 12-22-99 12-19-99 12-22-04 Fayette Fayette County Health Department 12-3-99 12-13-99 12-13-04 Ford Ford County Board Member No 9-12-00 9-12-05 Franklin Franklin County Courthouse, Public Square 11-20-01 8-20-00 11-20-06 Fulton Fulton County Health Department 7-13-01 7-9-01 7-13-06 Gallatin Egyptian Health Department 11-9-00 7-13-00 11-9-05 Greene Jersey County Courthouse 12-6-01 6-12-01 12-6-06 Grundy Grundy Courthouse No No No No Hamilton Hamilton County Courthouse No No No No Hancock Hancock County Courthouse No 7-17-96 No 7-17-01 Hardin Hardin County Courthouse 3-17-99 9-6-99 3-17-04 Henderson H	DuPage	DuPage County Public Works	11-12-96	2-26-96	4-23-02	11-12-01
Effingham Effingham County Health Department 12-22-99 12-19-99 12-20-04 Fayette Fayette County Health Department 12-3-99 12-13-99 12-13-04 Ford Ford County Board Member No 9-12-00 9-12-05 Franklin Franklin County Courthouse, Public Square 11-20-01 8-20-00 11-20-06 Fulton Fulton County Health Department 7-13-01 7-9-01 7-13-06 Gallatin Egyptian Health Department 11-9-00 7-13-00 11-9-05 Greene Jersey County Courthouse 12-6-01 6-12-01 12-6-06 Grundy Grundy County Office of Solid Waste Mgt. 6-9-98 6-15-98 Yes 6-9-03 Hamilton Hamilton County Courthouse No 7-17-96 No No No No No No 7-17-90 No 7-17-10-06 No 7-17-10-06 No 7-17-06 No 7-17-06 No 7-17-07 No 5-12-93 9-6-99 3-17-04 No 7-17-07 No 5-12-03	Edgar	Edgar County Health Dept.	No	7-17-01		7-17-06
Fayette Fayette County Health Department 12-3-99 12-13-99 12-13-94 Ford Ford County Board Member No 9-12-00 9-12-05 Franklin Franklin County Courthouse, Public Square 11-20-01 8-20-00 11-20-06 Fulton Fulton County Health Department 7-13-01 7-9-01 7-13-06 Gallatin Egyptian Health Department 11-9-00 7-13-00 11-9-05 Greene Jersey County Courthouse 12-6-01 6-12-01 12-6-06 Grundy Grundy County Office of Solid Waste Mgt. 6-9-98 6-15-98 Yes 6-9-03 Hamilton Hamilton County Courthouse No No No No No Hancock Hancock County Courthouse 3-17-99 9-6-99 3-17-04 Henderson Henderson County Courthouse 4-4-00 9-13-99 4-4-05 Hendy Henny County Zoning/Building Office 5-12-98 10-13-97 No 5-12-03 Iroquois Iroquois County Administrative Center 4-8-97 12-10-96 <	Edwards	Edwards County Courthouse	5-29-01	6-3-01		5-29-06
Ford Ford County Board Member No 9-12-00 9-12-05 Franklin Franklin County Courthouse, Public Square 11-20-01 8-20-00 11-20-06 Fulton Fulton County Health Department 7-13-01 7-9-01 7-13-06 Gallatin Egyptian Health Department 11-9-00 7-13-00 11-9-05 Greene Jersey County Courthouse 12-6-01 6-12-01 12-6-06 Grundy Grundy Courth Office of Solid Waste Mgt. 6-9-98 6-15-98 Yes 6-9-06 Hamilton County Courthouse No No No No No No Hancock Hancock County Courthouse No 7-17-96 No 7-17-01 Hardin Hardin County Courthouse 3-17-99 9-6-99 3-17-04 Henderson Henderson County Courthouse 4-4-00 9-13-99 4-4-05 Henny County Zoning/Building Office 5-12-98 10-13-97 No 5-12-03 Iroquois Iroquois County Administrative Center 48-97 12-10-96 09-10-02 4-8-02 Jackson Jackson County Health Department 10-5-99 12-14-99 10-5-04	Effingham	Effingham County Health Department	12-22-99	12-19-99		12-22-04
Franklin Franklin County Courthouse, Public Square 11-20-01 8-20-00 11-20-06 Fulton Fulton County Health Department 7-13-01 7-9-01 7-13-06 Gallatin Egyptian Health Department 11-9-00 7-13-00 11-9-05 Greene Jersey County Courthouse 12-6-01 6-12-01 12-6-06 Grundy Grundy County Office of Solid Waste Mgt. 6-9-98 6-15-98 Yes 6-9-06 Hamilton Hamilton County Courthouse No No No No No Handcock Hancock County Courthouse No 7-17-96 No 7-17-01 Hardin Hardin County Courthouse 3-17-99 9-6-99 3-17-04 Henderson County Courthouse 4-4-00 9-13-99 4-4-05 Henny Henry County Zoning/Building Office 5-12-98 10-13-97 No 5-12-03 Iroquois Iroquois County Administrative Center 4-8-97 12-10-96 09-10-02 4-8-02 Jackson County Health Department 10-5-99 12-14-99 10-5-04 Jefferson	Fayette	Fayette County Health Department	12-3-99	12-13-99		12-13-04
Fulton Fulton County Health Department 7-13-01 7-9-01 7-13-06 Gallatin Egyptian Health Department 11-9-00 7-13-00 11-9-05 Greene Jersey County Courthouse 12-6-01 6-12-01 12-6-06 Grundy Grundy County Office of Solid Waste Mgt. 6-9-98 6-15-98 Yes 6-9-03 Hamilton Hamilton County Courthouse No No No No No Hancock Hancock County Courthouse 3-17-99 9-6-99 3-17-04 Henderson Henderson County Courthouse 4-4-00 9-13-99 4-4-05 Henny Henny County Zoning/Building Office 5-12-98 10-13-97 No 5-12-03 Iroquois Iroquois County Administrative Center 4-8-97 12-10-96 09-10-02 4-8-02 Jackson Jackson County Health Department 8-8-01 8-14-01 8-8-06 Jersey Jasper County Highway Department 10-5-99 12-14-99 10-5-04 Jefferson Jefferson County Health Department 12-10-01	Ford	Ford County Board Member	No	9-12-00		9-12-05
Gallatin Egyptian Health Department 11-9-00 7-13-00 11-9-05 Greene Jersey County Courthouse 12-6-01 6-12-01 12-6-06 Grundy Grundy County Office of Solid Waste Mgt. 6-9-98 6-15-98 Yes 6-9-03 Hamilton Hamilton County Courthouse No No No No No Hancock Hancock County Courthouse No 7-17-96 No 7-17-01 Hardin Hardin County Courthouse 3-17-99 9-6-99 3-17-04 Henderson Henderson County Courthouse 4-4-00 9-13-99 4-4-05 Henny Henny County Zoning/Building Office 5-12-98 10-13-97 No 5-12-03 Iroquois Iroquois County Administrative Center 4-8-97 12-10-96 09-10-02 4-8-02 Jackson Jackson County Health Department 8-8-01 8-14-01 8-8-06 Jasper County Highway Department 10-5-99 12-14-99 10-5-04 Jefferson County Health Department 12-10-01 8-12-01 12-10-06<	Franklin	Franklin County Courthouse, Public Square	11-20-01	8-20-00		11-20-06
Greene Jersey County Courthouse 12-6-01 6-12-01 12-6-06 Grundy Grundy County Office of Solid Waste Mgt. 6-9-98 6-15-98 Yes 6-9-03 Hamilton Hamilton County Courthouse No No No No Hancock Hancock County Courthouse No 7-17-96 No 7-17-01 Hardin Hardin County Courthouse 3-17-99 9-6-99 3-17-04 Henderson Henderson County Courthouse 4-4-00 9-13-99 4-4-05 Henry Henry County Zoning/Building Office 5-12-98 10-13-97 No 5-12-03 Iroquois Iroquois County Administrative Center 4-8-97 12-10-96 09-10-02 4-8-02 Jackson Jackson County Health Department 8-8-01 8-14-01 8-8-06 Jasper Jasper County Highway Department 10-5-99 12-14-99 10-5-04 Jefferson Jefferson County Health Department 12-10-01 8-12-01 12-10-06 JoDaviess JoDaviess Carroll County Solid Waste Agency 2-16-00 </td <td>Fulton</td> <td>Fulton County Health Department</td> <td>7-13-01</td> <td>7-9-01</td> <td></td> <td>7-13-06</td>	Fulton	Fulton County Health Department	7-13-01	7-9-01		7-13-06
Grundy Grundy County Office of Solid Waste Mgt. 6-9-98 6-15-98 Yes 6-9-03 Hamilton Hamilton County Courthouse No No No No Hancock Hancock County Courthouse No 7-17-96 No 7-17-01 Hardin Hardin County Courthouse 3-17-99 9-6-99 3-17-04 Henderson Henderson County Courthouse 4-4-00 9-13-99 4-4-05 Henry Henry County Zoning/Building Office 5-12-98 10-13-97 No 5-12-03 Iroquois Iroquois County Administrative Center 4-8-97 12-10-96 09-10-02 4-8-02 Jackson Jackson County Health Department 8-8-01 8-14-01 8-8-06 Jasper Jasper County Highway Department 10-5-99 12-14-99 10-5-04 Jefferson Jefferson County Health Department 12-10-01 8-12-01 12-10-06 Jersey Jersey County Courthouse No 6-11-01 6-11-06 JoDaviess JoDaviess/Carroll County Solid Waste Agency 2-16-00	Gallatin	Egyptian Health Department	11-9-00	7-13-00		11-9-05
Hamilton Hamilton County Courthouse No No No No Hancock Hancock County Courthouse No 7-17-96 No 7-17-01 Hardin Hardin County Courthouse 3-17-99 9-6-99 3-17-04 Henderson Henderson County Courthouse 4-4-00 9-13-99 4-4-05 Henry Henry County Zoning/Building Office 5-12-98 10-13-97 No 5-12-03 Iroquois Iroquois County Administrative Center 4-8-97 12-10-96 09-10-02 4-8-02 Jackson Jackson County Health Department 8-8-01 8-14-01 8-8-06 Jasper Jasper County Highway Department 10-5-99 12-14-99 10-5-04 Jefferson Jefferson County Health Department 12-10-01 8-12-01 12-10-06 Jersey Jersey County Courthouse No 6-11-01 6-11-06 Jobaviess Jobaviess/Carroll County Solid Waste Agency 2-16-00 2-14-00 2-16-05 Johnson Southern Five Regional Planning Commission No 9-9-99 <td>Greene</td> <td>Jersey County Courthouse</td> <td>12-6-01</td> <td>6-12-01</td> <td></td> <td>12-6-06</td>	Greene	Jersey County Courthouse	12-6-01	6-12-01		12-6-06
Hancock Hancock County Courthouse No 7-17-96 No 7-17-01 Hardin Hardin County Courthouse 3-17-99 9-6-99 3-17-04 Henderson Henderson County Courthouse 4-4-00 9-13-99 4-4-05 Henry Henry County Zoning/Building Office 5-12-98 10-13-97 No 5-12-03 Iroquois Iroquois County Administrative Center 4-8-97 12-10-96 09-10-02 4-8-02 Jackson Jackson County Health Department 8-8-01 8-14-01 8-8-06 Jasper Jasper County Highway Department 10-5-99 12-14-99 10-5-04 Jefferson Jefferson County Health Department 12-10-01 8-12-01 12-10-06 Jersey Jersey County Courthouse No 6-11-01 6-11-06 JoDaviess JoDaviess/Carroll County Solid Waste Agency 2-16-00 2-14-00 2-16-05 Johnson Southern Five Regional Planning Commission No 9-9-99 9-9-90 Kane Kane County RPC 8-1-09 8-8-00 8-1-05 <td>Grundy</td> <td>Grundy County Office of Solid Waste Mgt.</td> <td>6-9-98</td> <td>6-15-98</td> <td>Yes</td> <td>6-9-03</td>	Grundy	Grundy County Office of Solid Waste Mgt.	6-9-98	6-15-98	Yes	6-9-03
Hardin Hardin County Courthouse 3-17-99 9-6-99 3-17-04 Henderson Henderson County County Courthouse 4-4-00 9-13-99 4-4-05 Henry Henry County Zoning/Building Office 5-12-98 10-13-97 No 5-12-03 Iroquois Iroquois County Administrative Center 4-8-97 12-10-96 09-10-02 4-8-02 Jackson Jackson County Health Department 8-8-01 8-14-01 8-8-06 Jasper Jasper County Highway Department 10-5-99 12-14-99 10-5-04 Jefferson Jefferson County Health Department 12-10-01 8-12-01 12-10-06 Jersey Jersey County Courthouse No 6-11-01 6-11-06 JoDaviess JoDaviess/Carroll County Solid Waste Agency 2-16-00 2-14-00 2-16-05 Johnson Southern Five Regional Planning Commission No 9-9-99 9-9-04 Kane Kane County Dept. of Environmental Mgt. 3-10-98 11-10-97 No 3-10-03 Kendall Kendall County 7-00 5-16-00 </td <td>Hamilton</td> <td>Hamilton County Courthouse</td> <td>No</td> <td>No</td> <td>No</td> <td>No</td>	Hamilton	Hamilton County Courthouse	No	No	No	No
Henderson Henderson County Courthouse 4-4-00 9-13-99 4-4-05 Henry Henry County Zoning/Building Office 5-12-98 10-13-97 No 5-12-03 Iroquois Iroquois County Administrative Center 4-8-97 12-10-96 09-10-02 4-8-02 Jackson Jackson County Health Department 8-8-01 8-14-01 8-8-06 Jasper Jasper County Highway Department 10-5-99 12-14-99 10-5-04 Jefferson Jefferson County Health Department 12-10-01 8-12-01 12-10-06 Jersey Jersey County Courthouse No 6-11-01 6-11-06 JoDaviess JoDaviess/Carroll County Solid Waste Agency 2-16-00 2-14-00 2-16-05 Johnson Southern Five Regional Planning Commission No 9-9-99 9-9-04 Kane Kane County Dept. of Environmental Mgt. 3-10-98 11-10-97 No 3-10-03 Kendall Kendall County 7-00 5-16-00 7-05 Knox Knox County Landfill Department 11-21-01 6-19-01	Hancock	Hancock County Courthouse	No	7-17-96	No	7-17-01
Henry Henry County Zoning/Building Office 5-12-98 10-13-97 No 5-12-03 Iroquois Iroquois County Administrative Center 4-8-97 12-10-96 09-10-02 4-8-02 Jackson Jackson County Health Department 8-8-01 8-14-01 8-8-06 Jasper Jasper County Highway Department 10-5-99 12-14-99 10-5-04 Jefferson Jefferson County Health Department 12-10-01 8-12-01 12-10-06 Jersey Jersey County Courthouse No 6-11-01 6-11-06 JoDaviess JoDaviess/Carroll County Solid Waste Agency 2-16-00 2-14-00 2-16-05 Johnson Southern Five Regional Planning Commission No 9-9-99 9-9-04 Kane Kane County Dept. of Environmental Mgt. 3-10-98 11-10-97 No 3-10-03 Kankakee Kankakee County RPC 8-1-00 8-8-00 8-1-05 Kendall Kendall County 7-00 5-16-00 7-05 Knox Knox County Landfill Department 11-21-01 6-19-01 <	Hardin	Hardin County Courthouse	3-17-99	9-6-99		3-17-04
Iroquois Iroquois County Administrative Center 4-8-97 12-10-96 09-10-02 4-8-02 Jackson Jackson County Health Department 8-8-01 8-14-01 8-8-06 Jasper Jasper County Highway Department 10-5-99 12-14-99 10-5-04 Jefferson Jefferson County Health Department 12-10-01 8-12-01 12-10-06 Jersey Jersey County Courthouse No 6-11-01 6-11-06 JoDaviess JoDaviess/Carroll County Solid Waste Agency 2-16-00 2-14-00 2-16-05 Johnson Southern Five Regional Planning Commission No 9-9-99 9-9-04 Kane Kane County Dept. of Environmental Mgt. 3-10-98 11-10-97 No 3-10-03 Kankakee Kankakee County RPC 8-1-00 8-8-00 8-1-05 Kendall Kendall County 7-00 5-16-00 7-05 Knox Knox County Landfill Department 11-21-01 6-19-01 11-21-06	Henderson	Henderson County Courthouse	4-4-00	9-13-99		4-4-05
Jackson Jackson County Health Department 8-8-01 8-14-01 8-8-06 Jasper Jasper County Highway Department 10-5-99 12-14-99 10-5-04 Jefferson Jefferson County Health Department 12-10-01 8-12-01 12-10-06 Jersey Jersey County Courthouse No 6-11-01 6-11-06 JoDaviess JoDaviess/Carroll County Solid Waste Agency 2-16-00 2-14-00 2-16-05 Johnson Southern Five Regional Planning Commission No 9-9-99 9-9-04 Kane Kane County Dept. of Environmental Mgt. 3-10-98 11-10-97 No 3-10-03 Kankakee Kankakee County RPC 8-1-00 8-8-00 8-1-05 Kendall Kendall County 7-00 5-16-00 7-05 Knox Knox County Landfill Department 11-21-01 6-19-01 11-21-06	Henry	Henry County Zoning/Building Office	5-12-98	10-13-97	No	5-12-03
Jasper Jasper County Highway Department 10-5-99 12-14-99 10-5-04 Jefferson Jefferson County Health Department 12-10-01 8-12-01 12-10-06 Jersey Jersey County Courthouse No 6-11-01 6-11-06 JoDaviess JoDaviess/Carroll County Solid Waste Agency 2-16-00 2-14-00 2-16-05 Johnson Southern Five Regional Planning Commission No 9-9-99 9-9-04 Kane Kane County Dept. of Environmental Mgt. 3-10-98 11-10-97 No 3-10-03 Kankakee Kankakee County RPC 8-1-00 8-8-00 8-1-05 Kendall Kendall County 7-00 5-16-00 7-05 Knox Knox County Landfill Department 11-21-01 6-19-01 11-21-06	Iroquois	Iroquois County Administrative Center	4-8-97	12-10-96	09-10-02	4-8-02
Jefferson Jefferson County Health Department 12-10-01 8-12-01 12-10-06 Jersey Jersey County Courthouse No 6-11-01 6-11-06 JoDaviess JoDaviess/Carroll County Solid Waste Agency 2-16-00 2-14-00 2-16-05 Johnson Southern Five Regional Planning Commission No 9-9-99 9-9-04 Kane Kane County Dept. of Environmental Mgt. 3-10-98 11-10-97 No 3-10-03 Kankakee Kankakee County RPC 8-1-00 8-8-00 8-1-05 Kendall Kendall County 7-00 5-16-00 7-05 Knox Knox County Landfill Department 11-21-01 6-19-01 11-21-06	Jackson	Jackson County Health Department	8-8-01	8-14-01		8-8-06
Jersey Jersey County Courthouse No 6-11-01 6-11-06 JoDaviess JoDaviess/Carroll County Solid Waste Agency 2-16-00 2-14-00 2-16-05 Johnson Southern Five Regional Planning Commission No 9-9-99 9-9-04 Kane Kane County Dept. of Environmental Mgt. 3-10-98 11-10-97 No 3-10-03 Kankakee Kankakee County RPC 8-1-00 8-8-00 8-1-05 Kendall Kendall County 7-00 5-16-00 7-05 Knox Knox County Landfill Department 11-21-01 6-19-01 11-21-06	Jasper	Jasper County Highway Department	10-5-99	12-14-99		10-5-04
JoDaviess JoDaviess/Carroll County Solid Waste Agency 2-16-00 2-14-00 2-16-05 Johnson Southern Five Regional Planning Commission No 9-9-99 9-9-04 Kane Kane County Dept. of Environmental Mgt. 3-10-98 11-10-97 No 3-10-03 Kankakee Kankakee County RPC 8-1-00 8-8-00 8-1-05 Kendall Kendall County 7-00 5-16-00 7-05 Knox Knox County Landfill Department 11-21-01 6-19-01 11-21-06	Jefferson	Jefferson County Health Department	12-10-01	8-12-01		12-10-06
Johnson Southern Five Regional Planning Commission No 9-9-99 9-9-04 Kane Kane County Dept. of Environmental Mgt. 3-10-98 11-10-97 No 3-10-03 Kankakee Kankakee County RPC 8-1-00 8-8-00 8-1-05 Kendall Kendall County 7-00 5-16-00 7-05 Knox Knox County Landfill Department 11-21-01 6-19-01 11-21-06	Jersey	Jersey County Courthouse	No	6-11-01		6-11-06
Kane Kane County Dept. of Environmental Mgt. 3-10-98 11-10-97 No 3-10-03 Kankakee Kankakee County RPC 8-1-00 8-8-00 8-1-05 Kendall Kendall County 7-00 5-16-00 7-05 Knox Knox County Landfill Department 11-21-01 6-19-01 11-21-06	JoDaviess	JoDaviess/Carroll County Solid Waste Agency	2-16-00	2-14-00		2-16-05
Kankakee Kankakee County RPC 8-1-00 8-8-00 8-1-05 Kendall Kendall County 7-00 5-16-00 7-05 Knox Knox County Landfill Department 11-21-01 6-19-01 11-21-06	Johnson	Southern Five Regional Planning Commission	No	9-9-99		9-9-04
Kendall Kendall County 7-00 5-16-00 7-05 Knox Knox County Landfill Department 11-21-01 6-19-01 11-21-06	Kane	Kane County Dept. of Environmental Mgt.	3-10-98	11-10-97	No	3-10-03
Knox Knox County Landfill Department 11-21-01 6-19-01 11-21-06	Kankakee		8-1-00	8-8-00		8-1-05
	Kendall	Kendall County	7-00	5-16-00		7-05
	Knox	Knox County Landfill Department	11-21-01	6-19-01		11-21-06
- · ·	Lake	Solid Waste Agency of Lake County	9-13-94	9-1-96	9-14-99	9-13-99

		Five Year Plan Update		e Ten Year Plan Upda	
County	Organization	Completed	=	Completed	=
LaSalle	LaSalle County Environmental Services and Development	11-7-96	11-7-96	10-29-01	11-7-01
Lawrence	Ambraw Valley Solid Waste Management Agency	10-6-00	10-11-00		10-6-05
Lee	Lee County	10-20-98	9-18-98		10-20-03
Livingston	Livingston County Zoning Department	10-14-99	11-8-99		10-14-04
Logan	Logan County Joint Solid Waste Agency	9-19-00	9-19-00		9-19-05
Macon	Macon County Solid Waste Management Dept.	4-11-96	2-13-96	No	4-11-01
Macoupin	Macoupin County	5-14-02	6-10-01		5-14-07
Madison	Madison County Planning and Development	4-29-96	4-29-96	5-16-01	4-29-01
Marion	Marion County Courthouse	8-14-01	12-13-99		8-14-06
Marshall	Three County Recycling Program	6-8-00	6-8-00		6-8-05
Mason	Two Rivers Regional Council of Public Officials	9-8-00	10-10-00		9-8-05
Massac	Southern Five Regional Planning Commission	12-10-01	9-6-99		12-10-06
McDonough	Western Illinois Regional Council	4-12-00	2-14-00		4-12-05
McHenry	McHenry Co. Dept. of Planning and Development	11-18-97	8-20-96	09-03-02	11-18-02
McLean	Ecology Action Center	12-16-97	10-20-97	Yes	12-16-02
Menard	Menard County Health Department	3-6-00	2-28-00		3-6-05
Mercer	Western Illinois Regional Council	5-9-00	2-15-00		5-9-05
Monroe	Monroe-Randolph Bi-County Health Department	7-16-96	4-29-96	5-23-01	7-16-01
Montgomery	Montgomery Co. Coordinated Services Office	1-9-02	6-11-01		1-9-07
Morgan	Morgan County Courthouse	9-25-00	9-25-00		9-25-05
Moultrie	Moultrie County Health Dept.	No	7-9-01		7-9-06
Ogle	Ogle Co. Solid Waste Management Dept.	6-16-98	6-15-98	Yes	6-16-03
Peoria	County of Peoria	5-3-96	6-11-96	4-12-01	5-3-01
Perry	Perry County Government Building	11-27-01	8-27-01		11-27-06
Piatt	Piatt County Courthouse	No	9-19-00		9-19-05
Pike	Pike County Cooperative Extension Service	9-8-00	9-26-00		9-8-05
Pope	Pope County Courthouse	5-25-01	9-6-99		5-25-06
Pulaski	Southern Five Regional Planning Commission	No	9-6-99		9-6-04
Putnam	Three County Recycling Program	6-12-00	6-12-00		6-12-05
Randolph	Monroe-Randolph Bi-County Health Department	10-25-01	1-16-01		10-25-06
Richland	Ambraw Valley Solid Waste Management Agency	10-6-00	10-10-00		10-6-05
Rock Island	Rock Island County Solid Waste Mgt. Agency (RICWMA)	1-23-96	2-19-96	3-20-01	1-23-01
Saline	Egyptian Health Department	10-19-00	7-20-00		10-19-05
Sangamon	Sangamon County Department of Public Health	8-13-96	7-9-96	11-13-01	8-13-01
Schuyler	Two Rivers Regional Council of Public Officials	9-8-00	9-11-00		9-8-05
Scott	Two Rivers Regional Council of Public Officials	9-8-00	9-18-00		9-8-05
Shelby	Shelby County SW Committee	No	7-10-01		7-10-06
St. Clair	St. Clair County Health Department	4-29-96	4-29-96	1-28-02	4-29-01
Stark	Three County Recycling Program	6-13-00	6-13-00		6-13-05
Stephenson	Stephenson County	10-12-99	11-9-99		10-12-04
Tazewell	Tazewell County Health Department	8-28-96	8-28-96	6-27-01	8-28-01
Union	Southern Five Regional Planning Commission	9-20-99	9-7-99		9-20-04
Vermilion	Vermilion County Health Department	10-12-99	11-15-99		10-12-04
Wabash	Wabash County Health Department	6-18-01	6-3-01		6-18-06
Warren	Western Illinois Regional Council	4-12-00	3-6-00		4-12-05
Washington	Washington County Health Department	5-13-01	3-5-01		5-13-06
Wayne	Wayne County Health Department	6-12-01	6-13-01		6-12-06
White	Egyptian Health Department	11-14-00	7-19-00		11-14-05
Whiteside	Whiteside County Public Works Dept.	11-19-96	9-18-96	11-1-01	11-19-01
Will	Will Co. Land Use Dept.	11-16-95	1-17-96	11-15-01	11-16-00
Williamson	Williamson County Courthouse	No	8-29-01		8-29-06
Winnebago	Winnebago County Administration Building	2-22-96	2-28-96	2-22-01	2-22-01
Woodford	Association for the Developmentally Disabled	12-12-00	11-14-00		12-12-05

		Ten Year Pla	n Update	Fifteen Year	Plan Update
County	Organization	Completed	Due Date	Completed	Due Date
Adams	Adams County Health Department	No	8-10-03		
Alexander	Southern Five Regional Planning Commission		9-20-04		
Bond	Bond County Health Department		2-7-06		
Brown	Two Rivers Regional Council of Public Officials		9-8-05		
Bureau	Bureau County Courthouse		6-13-05		
Calhoun	Calhoun County		4-5-06		
Carroll	JoDaviess/Carroll County Solid Waste Agency		2-16-05		
Cass	Two Rivers Regional Council of Public Officials		9-8-05		
Champaign	Champaign County Administrator's Office	1-23-02	11-19-01		1-23-07
Christian	Christian Co. Solid Waste Management Dept.		10-12-05		
Clark			1-11-07		
Clay	Clay County Health Department				
Clinton	Clinton County Health Department		8-1-06		
Coles	Coles Co. Reg. Planning and Devel. Commission		7-9-06		
Cook	Cook Co. Dept. of Environmental Control		10-6-05		
o o o	Chicago Department of Streets and Sanitation		12-1-02		
	South Suburban Mayors and Managers Assoc.		N/A		
	Solid Waste Agency of Northern Cook County		N/A		
	West Cook County Solid Waste Agency		5-3-05		
Crawford	Ambraw Valley Solid Waste Management Agency		10-6-05		
Cumberland	Cumberland County Health Department		7-9-06		
DeKalb	DeKalb County Health Department		4-19-05		
DeWitt	DeWitt County Courthouse		5-17-06		
Douglas	Douglas County Health Department		1-17-06		
DuPage	DuPage County Public Works	4-23-02	11-12-01		4-23-07
Edgar	Edgar County Health Dept.	4-23-02	7-17-06		4-25-07
Edwards	Edwards County Courthouse		5-29-06		
Effingham	Effingham County Health Department		12-22-04		
Fayette	Fayette County Health Department		12-22-04		
Ford			9-12-05		
Franklin	Franklin County Courthouse, Public Square		11-20-06		
Fulton	Fulton County Health Department		7-13-06		
Gallatin	Egyptian Health Department		11-9-05		
Greene	Jersey County Courthouse		12-6-06		
Grundy	Grundy County Office of Solid Waste Mgt.	Yes	6-9-03		
Hamilton					
Hancock	Hamilton County Counthouse	No No	No 7-17-01		
Hardin	Hancock County Courthouse	No	3-17-01		
Henderson	Hardin County Courthouse Henderson County Courthouse		3-17-04 4-4-05		
	•	No	5-12-03		
Henry Iroquois	Henry County Zoning/Building Office	09-10-02	4-8-02		9-10-07
Jackson	Iroquois County Administrative Center	09-10-02	8-8-06		9-10-07
	Jackson County Health Department				
Jasper			10-5-04		
Jefferson			12-10-06		
Jersey	Jersey County Courthouse		6-11-06		
JoDaviess	JoDaviess/Carroll County Solid Waste Agency		2-16-05 9-9-04		
Johnson	5	No			
Kane	Kane County Dept. of Environmental Mgt.	No	3-10-03		
Kankakee	Kankakee County RPC		8-1-05		
Kendall	Kendall County		7-05		
Knox	Knox County Landfill Department	0 / / 05	11-21-06		0.44.04
Lake	Solid Waste Agency of Lake County	9-14-99	9-13-99		9-14-04
LaSalle	LaSalle County Environmental Services and Development	10-29-01	11-7-01		10-29-06

		Ten Year Pla	Ten Year Plan Update		Fifteen Year Plan Update		
County	Organization	Completed	Due Date	Completed	Due Date		
Lawrence	Ambraw Valley Solid Waste Management Agency	•	10-6-05	•			
Lee	Lee County		10-20-03				
Livingston	Livingston County Zoning Department		10-14-04				
Logan	Logan County Joint Solid Waste Agency		9-19-05				
Macon	Macon County Solid Waste Management Dept.	No	4-11-01				
Macoupin	Macoupin County		5-14-07				
Madison	Madison County Planning and Development	5-16-01	4-29-01		5-16-06		
Marion	Marion County Courthouse		8-14-06				
Marshall	Three County Recycling Program		6-8-05				
Mason	Two Rivers Regional Council of Public Officials		9-8-05				
Massac	Southern Five Regional Planning Commission		12-10-06				
McDonough	Western Illinois Regional Council		4-12-05				
McHenry	McHenry Co. Dept. of Planning and Development	09-03-02	11-18-02		9-3-07		
McLean	Ecology Action Center	Yes	12-16-02				
Menard	Menard County Health Department		3-6-05				
Mercer	Western Illinois Regional Council		5-9-05				
Monroe	Monroe-Randolph Bi-County Health Department	5-23-01	7-16-01		5-23-06		
Montgomery	Montgomery Co. Coordinated Services Office		1-9-07				
Morgan	Morgan County Courthouse		9-25-05				
Moultrie	Moultrie County Health Dept.		7-9-06				
Ogle	Ogle Co. Solid Waste Management Dept.	Yes	6-16-03				
Peoria	County of Peoria	4-12-01	5-3-01		4-12-06		
Perry	Perry County Government Building		11-27-06				
Piatt	Piatt County Courthouse		9-19-05				
Pike	Pike County Cooperative Extension Service		9-8-05				
Pope	Pope County Courthouse		5-25-06				
Pulaski	Southern Five Regional Planning Commission		9-6-04				
Putnam	Three County Recycling Program		6-12-05				
Randolph	Monroe-Randolph Bi-County Health Department		10-25-06				
Richland	Ambraw Valley Solid Waste Management Agency		10-6-05				
Rock Island	Rock Island County Solid Waste Mgt. Agency (RICWMA)	3-20-01	1-23-01		3-20-06		
Saline	Egyptian Health Department		10-19-05				
Sangamon	Sangamon County Department of Public Health	11-13-01	8-13-01		11-13-06		
Schuyler	Two Rivers Regional Council of Public Officials		9-8-05				
Scott	Two Rivers Regional Council of Public Officials		9-8-05				
Shelby	Shelby County SW Committee		7-10-06				
St. Clair	St. Clair County Health Department	1-28-02	4-29-01		1-28-07		
Stark	Three County Recycling Program		6-13-05				
Stephenson	Stephenson County		10-12-04				
Tazewell	Tazewell County Health Department	6-27-01	8-28-01		6-27-06		
Union	Southern Five Regional Planning Commission		9-20-04				
Vermilion	Vermilion County Health Department		10-12-04				
Wabash	Wabash County Health Department		6-18-06				
Warren	Western Illinois Regional Council		4-12-05				
Washington	Washington County Health Department		5-13-06				
Wayne	Wayne County Health Department		6-12-06				
White	Egyptian Health Department		11-14-05				
Whiteside	Whiteside County Public Works Dept.	11-1-01	11-19-01		11-1-06		
Will	Will Co. Land Use Dept.	11-15-01	11-16-00		11-15-06		
Williamson	Williamson County Courthouse		8-29-06				
Winnebago	Winnebago County Administration Building	2-22-01	2-22-01		2-22-06		
Woodford	Association for the Developmentally Disabled		12-12-05				

Municipal Waste Generation and Recycling Alphabetic by County

		Estimated	Waste	Generated		Was	ste Recycl	ed
County	County Seat	Population	Latest Data	Tons	PCD	Latest Data	Tons	Percent
Adams	Quincy	68,277	2001	74,763	6.0	2001	19,438	26.0
Alexander	Cairo	9,590	2001	10,151	5.8	2001	463	4.6
Bond	Greenville	17,070	2002	6,577	2.1	2002	2,602	39.6
Boone	Belvidere	41,786	2000	32,029	4.2	2000	8,802	27.5
Brown ¹	Mt. Sterling	6,345	1994	2,965	2.6	1994	90	3.0
Bureau	Princeton	35,503	2002	22,030	3.4	2002	2,678	12.2
Calhoun	Hardin	4,960	1996	2,879	3.2	1996	36	1.3
Carroll ¹	Mount Carroll	16,941	1998	10,231	3.3	1998	2,194	21.4
Cass ¹	Virginia	13,223	1993	7,245	3.0	1993	117	1.6
Champaign	Urbana	168,473	1995	194,569	6.3	1995	43,948	22.6
Christian	Taylorville	35,372	2002	23,187	3.6	2002	10,160	43.8
Clark	Marshall	17,572	2002	19,121	6.0	2002	1,544	8.1
Clay	Louisville	14,450	1994	12,778	4.8	1994	2,989	23.4
Clinton	Carlyle	34,777	1998	17,215	2.7	1998	3,000	17.4
Coles	Charleston	51,312	1994	68,300	7.3	1992	5,010	7.3
Cook	Chicago	620,000	1997	678,900	6.0	1998	175,400	25.8
Cook (City of Chicago)	Cnicago	2,802,079	2002	4,845,107	9.5	2002	2,146,322	44.3
Cook (SSMMA)	Chicago	616,886	2002	557,285	5.0	2002	112,857	20.3
Cook (SWANCC)	Chicago	755,177	2002	1,102,558	8.0	2002	393,680	35.7
Cook (WCCSWA)	Chicago	566,948	2002	275,616	2.7	2002	75,262	27.3
Crawford	Robinson	20,452	2002	17,169	4.6	2002	2,900	16.9
Cumberland	Toledo	11,172	1994	12,860	6.3	1992	1,035	8.0
DeKalb	Sycamore	89,743	2002	120,975	7.4	2002	72,327	59.8
DeWitt	Clinton	16,516	2002	11,303	3.7	2002	999	8.8
Douglas	Tuscola	19,922	2002	13,082	3.6	2002	538	4.1
DuPage ⁴	Wheaton	892,547	1996	926,895	5.7	2000	137,000	14.8
Edgar	Paris	19,905	1994	22,339	6.1	1992	1,091	4.9
Edwards	Albion Effingham	6,950 33,700	2002 2002	7,823	6.2 3.0	2002 2002	2,735	35.0 26.7
Effingham Fayette	Vandalia	21,604	1994	18,451 19,657	5.0	1994	4,925 4,158	21.2
Ford	Paxton	14,049	1997	7,948	3.1	1997	4,138	5.9
Franklin 1 & 2	Benton	40,679	2002	30,841	4.2	2002	4,720	15.3
Fulton	Lewiston	38,250	2002	28,189	4.2	2002	4,720	16.0
Gallatin	Shawneetown	6,909	1999	7,427	5.9	1999	3	.0
Greene	Carrollton	14,573	2001	10,904	4.1	2001	211	1.9
Grundy 1	Morris	38,000	2002	44,549	6.4	2002	9,666	21.7
5				44,549			9,000	
Hamilton S	McLeansboro Carthage	8,621	N/A 1988	15,602	.0	N/A 1988	200	.0 1.8
Hancock Hardin	Elizabethtown	21,146 5,189	1998	5,487	4.0 5.8	1994	280 226	4.1
Henderson 1 & 2								
Henderson 1 & 2	Oquawka	8,213	2002	7,494	5.0	2002	2,128	28.4
Henry 1 & 2	Cambridge	51,020	2002	32,589	3.5	2002	2,561	7.9
Iroquois	Watseka	30,787	2002	28,093	5.0	2002	3,669	13.1
Jackson 1 & 2	Murphysboro	59,612	2002	59,051	5.4	2002	14,199	24.0
Jasper	Newton	10,117	2002	3,323	1.8	2002	245	7.4
Jefferson	Mt. Vernon	38,966	1999	36,800	5.2	1999	9,680	26.3
Jersey	Jerseyville	21,832	2001	19,921	5.0	2001	1,188	6.0
JoDaviess 1	Galena	21,678	1998	12,697	3.2	1998	1,425	11.2
Johnson	Vienna	12,878	2001	12,926	5.5	2001	484	3.7
Kane ^{1 & 2}	Geneva	380,801	2002	612,915	8.8	2002	262,737	42.9
Kankakee	Kankakee	104,122	2001	129,215	6.8	2001	64,995	50.3
Kendall 1	Yorkville	55,500	2002	63,657	6.3	2002	23,380	36.7
Knox 1 & 2	Galesburg	56,400	2002	49,870	4.8	2002	12,300	24.7
Lake ¹	Waukegan	674,850	2002	874,437	7.1	2002	376,452	43.1
LaSalle	Ottawa	110,000	202	133,341	6.6	2002	36,051	27.0
Lawrence	Lawrenceville	15,452	2002	12,972	4.6	2002	1,000	7.7
Lee	Dixon	36,062	2001	32,906	5.0	1996	8,029	24.4

		Estimated	Waste Generated		Was	te Recycl	ed	
County	County Seat	Population	Latest Data	Tons	PCD	Latest Data	Tons	Percent
Livingston	Pontiac	39,678	2002	46,344	6.4	2002	8,800	19.0
Logan 1 & 2	Lincoln	31,183	2002	20,500	3.6	2002	5,000	24.4
Macon	Decatur	114,706	2002	119,323	5.7	2002	36,869	30.9
Macoupin	Carlinville	49,019	2002	18,786	2.1	2002	3,243	17.3
Madison ¹	Edwardsville	258,941	2002	357,741	7.6	2002	109,294	30.6
Marion	Salem	40,500	2002	39,912	7.0 5.4	2002	6,840	17.1
Marshall ¹	Lacon	13,180	2001	9,621	4.0	2001	1,916	19.9
Mason	Havana	16,885	1994	9,193	3.0	1994	242	2.6
Massac	Metropolis	15,161	2001	15,218	5.5	2001	642	4.2
McDonough '	Macomb	32,913	2002	8,429	1.4	2002	2,934	34.8
McHenry 1	Woodstock	281,165	2002	320,981	6.3	2002	108,373	33.8
McLean	Bloomington	151,878	2002	231,474	8.4	2002	67,796	29.3
Menard	Petersburg	12,345	1992	6,485	2.9	1992	103	1.6
Mercer ¹	Aledo	16,957	2002	2,743	.9	2002	663	24.2
Monroe	Waterloo	27,652	2001	17,662	3.5	2001	2,013	11.4
Montgomery	Hillsboro	30,652	2001	17,436	3.1	2001	4,039	23.2
Morgan	Jacksonville	36,056	1998	28,295	4.3	1998	6,547	23.1
Moultrie	Sullivan	14,433	1994	16,526	6.3	1992	1,351	8.2
Ogle	Oregon	52,129	2002	39,957	4.2	2002	13,260	33.2
Peoria ²	Peoria	183,443	2002	325,445	9.7	2002	100,716	30.9
Perry	Pinckneyville	21,368	1995	16,430	4.2	1995	1,847	11.2
Piatt	Monticello	16,369	2002	8,595	2.9	2002	397	4.6
Pike 1								
	Pittsfield	17,287	1994	9,709	3.1	1994	293	3.0
Pope	Golconda Mound City	4,681	1994	6,826	8.0	1994	191	2.8
Pulaski - 1	Mound City	7,348	2001	7,644	5.7	2001	328	4.3
Putnam ¹	Hennepin	6,086	2001	4,332	3.9	2001	437	10.1
Randolph	Chester	33,893	2001	26,598	4.3	2001	2,624	9.9
Richland	Olney	16,149	2002	13,557	4.6	2002	1,903	14.0
Rock Island	Rock Island	149,374	2002	220,812	8.1	2002	58,890	26.7
Saline	Harrisburg	26,551	1999	24,422	5.0	1999	2,441	10.0
Sangamon	Springfield	188,951	2002	404,081	11.7	2002	111,311	27.5
Schuyler ¹	Rushville	7,625	1994	4,217	3.0	1994	112	2.7
Scott 1	Winchester	5,591	1994	3,192	3.1	1993	85	2.7
Shelby	Shelbyville	22,893	2000	25,903	6.2	1992	2,159	8.3
St. Clair	Belleville	256,082	2002	140,205	3.0	2002	56,847	40.5
Stark ¹	Toulon	6,332	2001	3,467	3.0	2001	394	11.4
Stephenson	Freeport	48,052	1998	37,616	4.3	1998	1,244	3.3
Tazewell	Pekin	128,521	2002	148,936	6.3	2002	39,557	26.6
Union	Jonesboro	18,293	2001	18,362	5.5	2001	766	4.2
Vermilion	Danville	83,319	2002	98,837	6.5	2002	13,044	13.2
Wabash	Mt. Carroll	12,731	1995	14,518	6.2	1995	2,955	20.4
Warren ¹	Monmouth	18,735	2002	7,145	2.1	2002	1,995	27.9
Washington	Nashville	15,149	1990	6,912	2.5	1990	60	.9
Wayne	Fairfield	17,151	2000	11,581	3.7	2000	1,479	12.8
White	Carmi	16,522	1999	15,770	5.2	1999	150	1.0
Whiteside	Morrison	60,186	2000	54,000	4.9	2000	15,694	29.1
Will ^{1 & 2}	Joliet	536,416	2002	619,828	6.3	2002	246,509	39.8
Williamson	Jollet Marion		2002 1995			2002 1995		
		61,163		47,595 320,700	4.3		4,465	9.4
Winnebago Woodford	Rockford Eureka	283,170	2002 2001	329,709	6.4	2002 2002	66,270	20.1
	Euleka	34,500		38,407	6.1		1,387	3.6 33.6 ³
Total		12,444,322	1	5,428,491	6.8	5	5,191,388	33.0

Has residential recycling ordinance (29).
 Has commercial recycling ordinance (10).
 Statewide weighted average.

⁴ Reported only residential recycling. ⁵ Did not adopt a plan, data unavailable.

REPORT DOCUMENTATION PAGE	1. REPORT NO. IEPA/BOL/03-014	2.	3. Recipient's Accession No.
4. Title and Subtitle Nonhazardous Solid Waste	5. Report Date October 2003		
			6.
7. Author(s)			8. Performing Organization Rept. No.
Ellen Robinson, Waste Redu	ction and Compliance Sectio	n	
0 0	Performing Organization Name and Address		
Illinois Environmental Protect Bureau of Land	ction Agency		11. Contract (C) or Grant (G) No.
	North Grand Ave. East, P.O. Box 19276		(C) (G)
			(0)
12. Sponsoring Organization name and Add Illinois Environmental Protect	13. Type of Report & Period Covered Annual: 2002		
Bureau of Land 1021 North Grand Ave. East, Springfield, Illinois 62794-92	14.		

15. Supplementary Notes

16. Abstract (Limit 200 words)

This 16th annual report on municipal solid waste disposal and remaining landfill capacity is arranged by Illinois EPA administrative regions. Featured are specification pages describing the chief characteristics of 57 municipal solid waste landfills; their status (active, inactive, closed, under development); locations and hours of operation; tipping fees; quantities of wastes received in 2000, 2001 and 2002; remaining capacities on Jan. 1, 2002, and Jan. 1, 2003; solid waste management fees paid in 2002; names, addresses and phone numbers of landfill owners and operators. Quantities reported by landfills are given in gate cubic yards; as a convenience to the reader, those volumes are divided by 3.3 to provide rough equivalents in tons. The report also includes scaled-down specifications for 99 municipal solid waste transfer stations and 54 compost facilities.

During 2002, 51 landfills reported receiving 54.6 million gate cubic yards of waste. This volume was two million gate cubic yards more than the total received during 2001, a 3.8 percent increase. As of Jan. 1, 2003, 51 landfills reported remaining capacities totaling 700.9 million gate cubic yards, or 16.8 million gate cubic yards less than on Jan. 1, 2002, a decline of 2.3 percent. Dividing wastes disposed during 2002 by capacity remaining on Jan. 1, 2003, suggests a landfill life expectancy in Illinois of 13 years, at current (2002) disposal rates, barring capacity adjustments, until capacity is depleted.

- 17. Document Analysis a. Descriptors
 municipal solid waste
 solid waste landfills
 solid waste transfer stations
 landscape waste compost facilities
 municipal waste planning and recycling
 - b. Identifiers/Open-Ended Terms

Illinois

c. COSATI Field/Group

18. Availability Statement Available from Illinois EPA or from NTIS	19. Security Class (This Report) Unclassified	21. No. of Pages 350	
Available from filmois EFA of from NTIS	20. Security Class (This Page) Unclassified	22. Price Free	