United States Department of the Interior

National Park Service

National Register of Historic Places Registration Form

This form is for use in nominating or requesting determinations for individual properties and districts. See instructions in National Register Bulletin, *How to Complete the National Register of Historic Places Registration Form.* If any item does not apply to the property being documented, enter "N/A" for "not applicable." For functions, architectural classification, materials, and areas of significance, enter only categories and subcategories from the instructions. Place additional certification comments, entries, and narrative items on continuation sheets if needed (NPS Form 10-900a).

1. Name of Pro	perty								
historic name	Walling	ford-Me	eridian	Streetca	ar Historic	District			
other names/site	e number	Wallingf	ord Hist	oric Distric	t – North				
2. Location									
street & number), 5th Avenue I erlake Avenue		□ n	ot for publication
city or town S	eattle								icinity
state Washing	gton	code	WA	county	King	code	033	zip code	98103/98105
3. State/Federa	l Agency C	ertificati	on						
As the designate	ated author	ity under	the Nati	onal Histor	ic Preservati	on Act, as ame	ended,		
I hereby certify registering pro set forth in 36	perties in t	ne Nation							andards for sional requirements
In my opinion, considered sig		. —				Register Criter	ia. I recom	nmend that t	this property be
national state	ewide loca	I							
Applicable Nat	tional Regis	ster Criter	ia						
ABCD									
Signature of certif	ying official/Ti	tle	Date						
WASHINGTOI State or Federal a			overnmer	nt State or Fed	 deral agency/bu	reau or Tribal Gov	ernment		
In my opinion, the	property mee	ets does not	meet the	National Reg	ister criteria.				
Signature of comr	menting officia	I	Date						
Title State or Fede				nment					
4. National Pa			ation						
, ,			mined elic	gible for the N	lational Register				
				-	m the National F				
_other (explai	in:)				_				
Signature of the h	Keeper Date	of Action							<u> </u>

WALLINGFORD-MERIDIAN STREETCAR HISTORIC DISTRICT Name of Property

KING COUNTY, WA

Ownership of Property (Check as many boxes as apply.)	Category of Property (Check only one box.)		ources within Prope ously listed resources in t		
		Contributing	Noncontributing		
x private	building(s)	648	335	– buildings	
public - Local	x district	0	0	district	
public - State	site	0	0	site	
public - Federal	structure	0	0	structure	
	object	0	0	object	
		648	335	_ Total	
Name of related multiple pro (Enter "N/A" if property is not part of a Historic Residential Subu States, 1830-	multiple property listing) urbs in the United	listed in the Na	ributing resources ional Register e of the Good Shept		
6. Function or Use					
Historic Functions		Current Function	-		
(Enter categories from instructions.)		(Enter categories fro	m instructions.)		
DOMESTIC/single dwelling, m	ultiple dwelling	DOMESTIC/single dwelling, multiple dwelling			
•		Matariala			
7. Description Architectural Classification (Enter categories from instructions.)		Materials (Enter categories fro	m instructions.)		
Architectural Classification	REVIVALS/	Materials (Enter categories fro	m instructions.)		
Architectural Classification (Enter categories from instructions.) LATE 19 TH AND 20 TH CENTUI Colonial Revival, Tudor Reviva	al, Classical Revival	(Enter categories fro	m instructions.) DNCRETE; BRICK; \$	STONE	
Architectural Classification (Enter categories from instructions.) LATE 19 TH AND 20 TH CENTUR	al, Classical Revival RY AMERICAN	(Enter categories fro			
Architectural Classification (Enter categories from instructions.) LATE 19 TH AND 20 TH CENTUI Colonial Revival, Tudor Revival LATE 19 TH AND 20 TH CENTUI	al, Classical Revival RY AMERICAN iirie School	(Enter categories fro foundation: <u>C0</u> walls: <u>WOOD/</u>	ONCRETE; BRICK; \$	gle	
(Enter categories from instructions.) LATE 19 TH AND 20 TH CENTUI Colonial Revival, Tudor Revival LATE 19 TH AND 20 TH CENTUI MOVEMENTS/Craftsman, Pra	al, Classical Revival RY AMERICAN iirie School	(Enter categories from foundation:Control	ONCRETE; BRICK; S	gle	
Architectural Classification (Enter categories from instructions.) LATE 19 TH AND 20 TH CENTUI Colonial Revival, Tudor Revival LATE 19 TH AND 20 TH CENTUI MOVEMENTS/Craftsman, Pra	al, Classical Revival RY AMERICAN iirie School	(Enter categories from foundation:Control	ONCRETE; BRICK; Some of the second of the se	gle	

WALLINGFORD-MERIDIAN STREETCAR HISTORIC DISTRICT

Name of Property

KING COUNTY, WA

OMB No. 1024-0018

County and State

Narrative Description

(Describe the historic and current physical appearance of the property. Explain contributing and noncontributing resources if necessary. Begin with **a summary paragraph** that briefly describes the general characteristics of the property, such as its location, setting, size, and significant features.)

Summary Paragraph

The historic district encompasses the single and multiple family residential area and religious buildings historically serviced by a series of streetcar lines and enclosed by commercial development and arterial roads. The historic district is along the north edge of the Wallingford neighborhood's commercial corridor along N and NE 45th Streets. Interstate 5 (completed through Seattle in 1965, with the frontage road 5th Avenue NE used as the boundary) marks the east edge and Stone Way N (with Interlake Avenue N one block east and behind the commercial development used as the boundary) marks the west edge. The east-west arterials N and NE 50th Streets define the north edge, separating this historic district from plats and circulation to the north oriented towards Green Lake.

Underlying plats, recorded between 1888 and 1922, provide the organizational framework for roads, blocks, and lots and convey development influences shaping the spatial character of the historic district. Plat names reflect an early development association to both Lake Union to the south and the University of Washington campus to the east.

The Home of the Good Shepherd (built 1906, listed 1976, Smithsonian No. KI00148, 4649 Sunnyside Avenue N, 11.5 acres) is the only previously listed National Register of Historic Places property within the historic district.

Volunteers from Historic Wallingford undertook in 2020 and 2021 the field work, background research, and database development to identify building styles, alterations, status of secondary buildings, building classification, and digitally photographed most of the buildings. Volunteers transcribed census enumeration district sheets from 1910, 1920, 1930, and 1940 to better understand the socio-economic condition of the historic district through past building occupants. Volunteers conducted additional individual building research using Polk City Directories, property tax and side sewer cards.

Table 1. Resources

STATUS	NUMBER OF PRIMARY BUILDINGS	NUMBER OF SECONDARY BUILDINGS	TOTALS	
Contributing	489	159	648	
Contributing, NRHP Listed	1	0	1	
Non-contributing	207	128	335	
Totals	697	287	984	

Construction of 88-percent of the 697 extant primary (not including garages) buildings within the historic district occurred within the period of significance for the historic district, 1901-1941. Subsequent infill and replacement construction amounts to 12-percent of extant primary buildings.

WALLINGFORD-MERIDIAN STREETCAR HISTORIC DISTRICT

Name of Property

KING COUNTY, WA
County and State



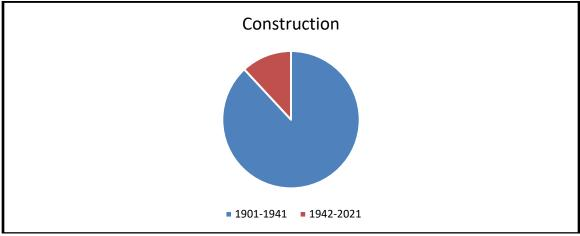


Table 3. Construction by Decade

PERIOD	NUMBER OF PRIMARY BUILDINGS
1900-1909	124
1910-1919	296
1920-1929	189
1930-1939	6
1940-1949	7
1950-1959	8
1960-1969	9
1970-1979	6
1980-1989	5
1990-1999	7
2000-2009	23
2010-2021	17
Total	697

The historic district consists predominately of one-and-a-half-story (1.5) single family buildings. There are high numbers of one- and two-story buildings, with only a few two-and-a-half- and three-story single-family buildings. Multiple family apartments are mostly three stories, with some one to two and a half stories. Religious buildings are two to three stories. The one mixed-use commercial building is two stories.

Most buildings within the historic district function as single family residences. There have been some conversions of single-family dwellings to multiple family both within and outside of the period of significance. Purpose built multiple family buildings comprise a slightly larger number of buildings than the single to multi conversions. Religious and commercial buildings comprise only a small portion of building use within the historic district.

Table 4. Current Functions

CLASSIFICATION	NUMBER OF BUILDINGS
Commercial	2
Domestic - Multi Family	56

WALLINGFORD-MERIDIAN STREETCAR HISTORIC DISTRICT

Name of Property

KING COUNTY, WA
County and State

Domestic – Single Family	595
Domestic – Single Family converted to Multi Family	38
Religious Facility	5
Other (former religious facility operated by non-profit)	1

There are 13 architectural styles represented within the historic district, of which 10 apply to buildings built within the period of significance. The styles used during the period of significance span the Late Victorian (Queen Anne), Late 19th and 20th Century Revivals (Colonial, Classical, and Tudor Revivals) and the Late 19th and Early 20th Century American Movement (Prairie School, Craftsman) periods.

The most common style occurring within the period of significance is Craftsman, followed by Classical Revival, Colonial and Dutch Colonial Revival, and Tudor Revival. The following table conveys the styles of buildings built within the period of significance.

Table 5. Architectural Styles within the Period of Significance

STYLE	NUMBER OF BUILDINGS
Arts and Crafts	1
Classical Revival	97
Collegiate Gothic	1
Colonial Revival	66
Craftsman	320
Dutch Colonial Revival	27
Free Classic	4
Mission Revival	1
Neo-classical	2
Prairie	4
Queen Anne	1
Shingle Style	1
Tudor Revival	25

Narrative Description

Setting

Wallingford is included within the ancestral land of the Coast Salish peoples, in particular the dxwdaw?abš, the Duwamish Tribe. The historic district is located within the City of Seattle, north of downtown and Lake Union, west of the University of Washington, and south of Green Lake. The historic district resides within the north-central portion of the Wallingford neighborhood. N and NE 50th Street bound the historic district's north edge, with 5th Avenue NE the east edge along Interstate 5. The south edge is the back (north) side of commercial development along N and NE 45th Street. Interlake Avenue N (a former streetcar line route) marks the west edge of the historic district, behind (one block east of) the commercial development along Stone Way N. Adjacent neighborhoods consists of the University District to the east, Fremont and Phinney Ridge to the west, and Green Lake to the north.

The historic district encompasses the single and multiple family residential area and associated religious buildings that were historically served by a series of streetcar lines and enclosed by commercial development and arterial roads. The neighborhood setting consists of residential streets with concrete curbs, planting strips and concrete sidewalks. Some parcels at sloped areas are located above street level with a retaining wall or sloped grade transitioning to the sidewalk. Curb cuts and driveways provide access to garages located both at the front and at the back of parcels.

WALLINGFORD-MERIDIAN STREETCAR HISTORIC DISTRICT

Name of Property

KING COUNTY, WA

OMB No. 1024-0018

County and State

The historic district slopes gradually downward from a central high point. The high point, at 310 feet in elevation, is the grade around the Home of Good Shepherd building. Except for a short, steep section between Burke Avenue N and Wallingford Avenue N, the grade in the west half of the historic district slopes gradually downward to the west reaching an elevation of 210 feet at the outer edge of the historic district. Grade in the east half slopes gradually to the southeast reaching an elevation of 225 feet at the southeast corner of the historic district. There is a steeper section that extends diagonally from the south boundary along Eastern Avenue N, east along NE 47th Street, and north along 4th Avenue NE.

Plats

The following plats establish the distinct, underlying organizational framework for roads, blocks, and lots within the historic district. These plats, located at the then north edge of the city, benefited from proximity to the streetcar line along Interlake Avenue N at the west edge of the historic district, along with the Meridian Line a half block south of the district along N and NE 45th Street, as well as proximity to places of employment. Their distinguishing characteristics reflect the multiple development influences shaping the spatial character of the historic district, and the transitional role of the 1891 Baltimore Addition between the west and east platting patterns. All utilize a grid layout. Collectively they convey shifts in density through lot sizes and a change in circulation patterns to connect with neighborhood arterials to support the use of automobiles through changes in block orientation (north-south versus east-west) and the use of rounded block ends at arterial connections.

Table 6. Plats

Table 6. Plats NAME	YEAR RECORDED	DISTINGUISHING CHARACTERISTICS
Porterfield's Addition	1888	Continues the east-west orientation of blocks characteristic of plats south of Woodland Park and west into the Ballard neighborhood.
		Continues the 60-foot road widths, 80-foot width of N 46 th Street, and street names (different from existing) established by the 1887 Woodland Addition to Salmon Bay City to the west of this addition and shaped the street widths characteristic of the west half of the historic district. In contrast to the 80-foot width of N 46 th Street, the main commercial corridor, N and NE 45 Streets, was platted at a width of only 70-feet.
		Establishes the 200- by 300-foot block sizes without alleys and lot orientation fronting the east-west streets that is characteristic of the west half of the historic district.
		Utilizes larger 50- by 100-foot lots within the historic district.
		Single family dwellings typically occupy a single lot.
Lake Union 2 nd Addition	1889	Continues road and block widths, lot orientation, street names, and absence of alleys established in the Porterfield's Addition rather than following the alignment of the 1883 Lake Union Addition to the south.
		Establishes smaller 25-foot lot widths for a higher lot density that is a defining characteristic of the west and central portions of the historic district.
		Utilized longer 300-foot outer block lengths, with shorter inner 250-foot blocks.
		Single and multiple family dwellings typically span two or more lots.
Baltimore Addition	1891	Continues the north-south block orientation that extends inland from Lake Union and is characteristic of the central and south portions of the Wallingford and Fremont neighborhoods, and the University District.
		Shifts the alignment of N 46 th Street north and reduced the right of way width to 66 feet.
		Continues the denser 25-foot lot widths and absence of alleys of the

WALLINGFORD-MERIDIAN STREETCAR HISTORIC DISTRICT

Name of Property

KING COUNTY, WA

		Lake Union 2 nd Addition.
		Introduces the change in block orientation that set the pattern for platting of the historic district's east portion. This change utilizes longer (387 feet) and slightly narrower (228 feet) blocks oriented lengthwise north/south with fewer cross streets versus the sizes and east/west orientations of blocks in the Porterfield's and Lake Union 2 nd Additions.
		Single and multiple family dwellings typically span two or more lots.
University Hill Tracts	1905	Introduces the use of curved block corners within the historic district to accommodate automobile traffic flow transitioning from NE 46 th to NE 47 th Street (reflecting the street's east-west circulation role despite the reduction in width and alignment change introduced by the Baltimore Addition) and from Thackeray Place NE to NE 50 th Street (reflecting the arterial role of NE 50 th Street versus the commercial corridor role of NE 45 th Street).
		Introduces the narrower (204-foot) and longer (600-foot) blocks characteristic of the east portion of the historic district.
		Establishes north-south pedestrian and vehicular circulation patterns connecting to the bounding arterials with only a single east-west roadway bisecting the blocks, compared to the four east-west roadways in the same space in the two plats west of Meridian Avenue N.
		Establishes a lower lot density (typically 40 feet wide versus the 25-foot width in the western plats) that was continued in subsequent plats generally east of Eastern Avenue N and contrasted with lot sizes in the central and west portions of the historic district.
		Creates a narrow 30-foot-wide 1st Avenue NE right of way between this plat and the Baltimore Addition to maximize block size.
		Orients lots in the south lots towards NE 45 th Street in the blocks between 1 st Avenue NE and Thackeray Place NE.
		Continues the absence of alleys.
		Single family dwellings typically span only one lot.
University Hill Tract 2 nd Division	1906	Continues the block, lot, and street sizes as University Hill Tracts, absence of alleys, and included rounded corners at streets connecting to NE 50th Street.
Daniels University	1907	Continued the block, lot, and street sizes as the University Hill Tracts.
Grove		Introduced the use of alleys, separating residential lots from the larger commercial lots along NE 45 th Street and bisecting the length of the easternmost block.
Smith's University	1908	Continues the block, lot, and street sizes as the University Hill Tracts.
Addition		Shifts the alignment of Eastern Avenue N slightly west to fit a wider block on the east side that was platted as full width lots but subdivided by 1909 into double lots without an alley. This layout also allowed 1 st Avenue NE to widen to a 40-foot right of way.
		Utilizes alleys (12 and 15 foot wide) as buffers along the south (from the Baltimore Addition) and west (from the future Hope Addition).
		Single family dwellings typically span only one lot.
Hope Addition	1922	Platted by The Good Shepherd of Seattle, with Sister M. Emiliana and Sister M. Helen, President and Secretary of the corporation.
		Continues the block, lot, and street sizes as the University Hill Tracts.

			OIVI	ח ס	10.	102	4-0	110

WALLINGFORD-MERIDIAN STREETCA	KING COUNTY, WA	
Name of Property		County and State
		platted originally to front Sunnyside Avenue ca. 1921 based on existing buildings.
	Utilizes an alley as a buffer	r along the south from the Baltimore Addition.
	Single family dwellings typi	ically span only one lot.

Streets and Sidewalks

Streets within the plats remain at the widths established in the plats and are paved with concrete and have concrete curbs. Parallel parking extends along both sides of most streets. Driveway curb cuts provide access to basement and detached garages (located both to the front and to the side of buildings).

Planting strip widths vary by plat and generally increased in width with the more recent plats. Planting strips consist of a plantable area within the public right of way between the street curb and sidewalk, which based on historic aerials and existing planting strips, tends to consist of lawn, street trees, and small ornamental plantings (shrubs, annuals, and perennials) reflecting property owner preferences. The two west plats, Porterfield's and Lake Union 2nd Addition have 7-foot-wide strips along most streets except for 4-foot-wide strips along the N 50th Street arterial. The Baltimore Addition has 8-foot-wide strips. The two easternmost plats, University Hill Tract 2nd Division and Daniel's University Grove, along 4th and 5th Avenues NE and NE 47th Street (including within the University Hill Tracts), retain 9-foot-wide planting strips. The north/south avenues within the University Hill Tracts, as well as Latona Avenue NE within the easternmost two plats have 10- to 11-foot-wide strips. The Smith's University and Hope Additions both have 12-foot-wide planting strips. This width extends south along Sunnyside Avenue NE into the Baltimore Addition.

Alleys

Alleys occur only within the east portion of the historic district and with limited usage. All are paved with concrete and provide access to some garages. The 1907 Daniel's University Grove introduced the use of alleys (14 feet wide), separating residential from the larger commercial lots along NE 45th Street and bisecting the length of the easternmost block. The 1908 Smith's University Addition utilizes alleys (12 and 15 foot wide) as buffers along the south (from the Baltimore Addition) and west (from the future Hope Addition). The 1922 Hope Addition utilizes an alley as a buffer from the Baltimore Addition to the south

Trees

Street trees within the planting strips are a characteristic visual feature within the historic district contributing to the spatial character of the residential setting. Substantial tree canopies are evident in 1929 historic aerials supporting the early role of street trees as a visual feature within the historic district. There is not a specific genus characteristic of the historic district, nor was a comprehensive planting effort by developers or residents identified.

<u>Styles</u>

The application and often interpretation by contractor/builders of architectural styles convey prevailing national and city-wide trends at the time of construction, in addition to adaptations to the socio-economic conditions of building owners and the targeted middle-income homebuyer. Buildings built within the period of significance for the historic district reflect the characteristics of the Late Victorian (Queen Anne), Late 19th and 20th Century Revivals (Colonial, Classical, and Tudor Revivals), and the Late 19th and Early 20th Century American Movement (Prairie School, Craftsman) styles.

The high volume of buildings designed in the Craftsman style shapes the visual characteristics of the historic district. Classical Revival, Colonial Revival (inclusive Dutch Colonial Revival), and Tudor Revival hold a secondary role in shaping the architectural character of the historic district.

Buildings identified as not having a style were not designed per a specific style but may exhibit influences from one or more styles or support a specific function rather than a specific style. Houses identified as having no style may also have been so significantly altered that cladding, window, and/or plan changes have obscured or removed original stylistic elements.

Classical Revival

The Classical Revival style with 97 extant buildings built in this style is the second most common style used within the

WALLINGFORD-MERIDIAN STREETCAR HISTORIC DISTRICT

Name of Property

KING COUNTY, WA

OMB No. 1024-0018

County and State

historic district. The style peaked in use within the historic district between 1906 and 1912.

Classical Revival is a transitional architectural style popular during the early decades of the 20th century, incorporating Classical details on bungalows, foursquares, and workingman's foursquares. These classical details include cornice or eave returns, classical columns or pillars, and modillions. Classical Revival houses may lack the symmetry that is typically seen on Colonial Revival buildings. Good examples include: 4532 2nd Avenue NE (built 1908), 1906 N 49th Street (built ca. 1916), and 4558 Latona Avenue NE (built ca. 1921).

Collegiate Gothic

The <u>Collegiate Gothic</u> style is the institutional/educational counterpart to the domestic architectural style of Tudor Revival and was used on only one building within the historic district, St. Benedict School (built ca. 1924) at 1707 N 49th Street. Collegiate Gothic got its start in the U.S. in the mid-1800s as Gothic Revival and was utilized on both religious and institutional buildings. It soon became a popular architectural style for university campuses, notably at Boston College, Yale, Duke, and Princeton. Charles D. Maginnis' design of Gasson Hall (1908) at Boston College was widely published in 1909. His design was well-received and helped launch Collegiate Gothic as a dominant architecture style for educational buildings for the next several decades.²

Colonial Revival

The <u>Colonial Revival</u> style was moderately used within the historic district with 66 extant buildings built in the style. Use of the style within the historic district started by 1910, but was not consistent in popularity, with 1 to 3 buildings built in a year followed by no use of the style for a couple of years, then another 1 to 3 buildings built in the style. Use of the style peaked between 1919 and 1925 with the highest number built in 1924.

Colonial Revival has been a popular architectural style in the United States, particularly on residential buildings. Colonial Revival houses imitate, but do not directly copy, the Federal- and Georgian-style buildings constructed during the United States' early years. Colonial Revival houses typically feature symmetrical main facades, double-hung windows, side gabled or hipped roofs, cornices with dentils or modillions, and prominent front entrances that may feature sidelights, fanlights, pediments, and columned porches or porticos.³ Colonial Revival houses may be two to two and a half stories or may be single-story bungalows. Good examples of Colonial Revival bungalows include: 1821 N 50th Street (built ca. 1926) and 4533 Latona Avenue NE (built ca. 1921). Good examples of larger Colonial Revival houses include: 4547 47th Avenue NE (built ca. 1915) and 4516 Latona Avenue NE (built ca. 1916).

Craftsman

The <u>Craftsman</u> style is the most common style used within the historic district with 320 extant buildings built using the style. The first large scale use of the style occurred in 1905. Following a brief drop over the next two years, the style then peaked in use between 1909 and 1916. Following another brief lull, the style returned to popularity between 1918 and 1922. Use of the style, based on extant buildings, tapered off to just one building built per year in the late 1920s and by 1929 was no longer in use.

The Craftsman style is the first major architectural style movement that originated on the West Coast. California architects Charles and Henry Greene are credited with popularizing the style in the beginning of the 20th century, and it dominated residential architecture from 1905 until the 1930s throughout the country. The Craftsman style embraced the idea that design should suggest the labor of a master craftsman, so design elements associated with it are often derived from structural elements of the building. This style relies heavily on showing exposed framing and bracing, heaviness of design elements such as box posts, low-pitched roofs, and asymmetrical facades. Wood is the primary exterior cladding material, with river cobble, stone, or brick utilized on porch supports and chimneys.⁴ The popularity of the Craftsman and its associated bungalow form spread—both locally and nationally—with the publication of plan books like Wallingford resident Jud Yoho's *Craftsman Bungalows* (1916).

The Craftsman style was utilized on both small bungalows and larger houses and there are a number of different types present within the neighborhood. A 1-story hipped roof bungalow example is 2120 N 46th Street (built ca. 1911). A front gabled bungalow example with a partial-width porch is 4616 Woodlawn Ave N (built ca. 1911). A front gabled bungalow example with a full-width porch is 4747 Latona Avenue NE (built ca. 1912). A side gabled bungalow example with a partial-width porch is 4517 Latona Avenue NE (built ca. 1908). A side gabled bungalow example with a full-width recessed porch is 4741 Latona Avenue NE (built ca. 1908). Larger Craftsman examples include 4535 4th Avenue NE (built ca.

¹ Alan Gowans, *The Comfortable House: North American Suburban Architecture, 1890-1930* (Cambridge, MA: The MIT Press, 1986), 177-179.

Collegiate Gothic: 1910-1950," Washington State Department of Archaeology and Historic Preservation, https://dahp.wa.gov/historic-preservation/historic-buildings/architectural-style-guide/collegiate-gothic (accessed January 18, 2019).

³ Virginia & Lee McAlester, A Field Guide to American Houses (New York: Alfred A. Knopf, 2006), 321-326.

⁴ Caroline T. Swope, Classic Houses of Seattle: High Style to Vernacular, 1870-1950 (Portland, OR: Timber Press, Inc., 2005), 102.

WALLINGFORD-MERIDIAN STREETCAR HISTORIC DISTRICT

Name of Property

KING COUNTY, WA

OMB No. 1024-0018

County and State

1907) and 4611 Eastern Avenue N (built ca. 1910). Examples of more Arts and Crafts-leaning design in the neighborhood are 4616 Meridian Avenue N (built ca. 1911) and 4604 Eastern Ave N (built ca. 1906).

Dutch Colonial Revival

The <u>Dutch Colonial Revival</u> style, a subtype of Colonial Revival was used on 27 extant buildings within the historic district. Based on extant buildings, use of the style within the historic district started by 1905 and continued as 1 to 2 buildings built in the style every couple of years. Use of the style peaked between 1920 and 1923.

The Dutch Colonial Revival style draws on late eighteenth and early nineteenth century Dutch Colonial architecture from former Dutch colonies on the East Coast.⁵ In practice within the historic district, the style generally applies to a Colonial Revival style buildings with a gambrel roof. Wood is the primary exterior cladding material, with multi-lite double hung windows. Dormers are typically gabled or shed roofed. Good examples include: 4524 Latona Avenue NE (built ca. 1912), 4545 Latona Avenue NE (built ca. 1922), and 1722 N 46th Street (built ca. 1921).

Free Classic

The <u>Free Classic</u> style, a subtype of the Queen Anne style, was used on 4 extant buildings within the historic district. The oldest extant building exhibiting the style was built ca. 1906.

The Queen Anne Free Classic style incorporates classical details into the Queen Anne style. Queen Anne houses are typically characterized by steeply pitched roofs of irregular shapes, often with a prominent front-facing gable, patterned shingles, and asymmetrical facades. Free Classic houses typically feature classical columns on their front porches, rather than spindle work or turned balusters. Other classical details incorporated on Free Classic houses are Palladian windows, cornice-line dentils, swags, and garlands. Like Classical Revival, this style is transitional, bridging the gap between the more ornate Queen Anne houses with the Colonial Revivals that increased in popularity in residential construction in the 1910s and 1920s. Free Classic buildings are: 1607 N 48th Street (built ca. 1906), 4517 2nd Avenue NE (built ca. 1909), and 4725 2nd Avenue NE (built ca. 1909).

Neo-Classical

The <u>Neo-Classical</u> style was used on was used on only 2 extant buildings within the historic district. These consist of the 4649 Sunnyside Avenue N (built ca. 1906), and the 4722 Latona Avenue NE (built ca. 1909) buildings.

According to architectural historian, Virginia McAlester, the Neo-Classical style remained in use nationally from 1895 through the early 1950s, with two key periods, 1900 to 1920 and 1925 to the 1950s, with the former utilizing more elaborate and correct columns. The classical theme of the 1893 World's Columbia Exposition supported a renewed interest in Early Classical Revival and Greek Revival styles and utilizing buildings designed for the exposition as inspiration the use and reinterpretation of classical design elements. The style is characterized by a full-height front porch with classical columns. They may also feature a broken pediment over the front door and a roof-line balustrade. Neo-Classical houses are much grander, in both scale and ornamentation, than Colonial Revival houses. The front facade is typically symmetrical in composition with a central entrance and surrounding windows with a hip or gabled roof. Windows are double hung, typically multiple-lite over a single lite lower sash. Examples within the historic district relate to the style's first period of popularity, from ca. 1900 to ca. 1920 utilizing correctly designed classical columns and elaborate cornice treatments at the roofline.

Prairie

The <u>Prairie Style</u> saw limited use on buildings within the historic district, with only four extant buildings built in the style. These consist of the 4549 Thackeray Place NE (built ca. 1906), 4554 Latona Avenue NE (built ca. 1917), 4700 Wallingford Avenue N (built ca. 1917), and 4754 Latona Avenue NE (built ca. 1921). One of the four, 4754 Latona Avenue NE is an American Foursquare subtype of the style with its symmetrical facade, while the other three have asymmetrical front porches.¹⁰

The Prairie Style of architecture is indigenous to the United States, developed by a group of Chicago architects and used first used in Chicago's early 20th century suburbs. The style spread across the nation through pattern books and magazines and commonly used in early 20th century suburbs primarily between 1905 and 1915.¹¹ Prairie Style houses

⁵ Gajus Scheltema and Heleen Westerhuijs (eds.), *Exploring Historic Dutch New York* (New York: Museum of the City of New York/Dover Publications, 2011).

⁶ Virginia McAlester, A Field Guide to American Houses (New York: Alfred A. Knopf, 2013), 435, 438.

Swope, Classic Houses of Seattle, 343-344.

⁸ Ibid, 66.

⁹ McAlester, A Field Guide to American Houses, 438.

¹⁰ Ibid, 551

¹¹ Ibid, 552.

WALLINGFORD-MERIDIAN STREETCAR HISTORIC DISTRICT

Name of Property

KING COUNTY, WA

OMB No. 1024-0018

County and State

typically feature low-pitched roofs (often hipped) with wide overhanging boxed eaves. They're usually two stories and may have one-story wings, porches, or porte cocheres. Decorative elements typically emphasize horizontal lines and massive, square porch supports are common.¹²

Tudor Revival

The <u>Tudor Revival</u> style was used on 25 extant buildings within the historic district. Use of the style peaked between 1925 and 1929, with some additional buildings completed in 1930, 1932, and 1936.

The Tudor Revival style loosely interprets the decorative elements of the Jacobean and Elizabethan buildings of the of late Medieval period in England and typically feature a dominant cross-gable on the front facade, steeply pitched roofs, decorative half-timbering, tall narrow windows (often grouped), and massive chimneys. Gable details, patterned brickwork, and round or Tudor arches are also hallmarks of this style. A subtype of Tudor Revival is Tudor Composite, which blends elements of Tudor Revival with Colonial Revival. Single-family examples include: 1917 N 48th Street (built ca. 1923), and 4625 Eastern Avenue N (built ca. 1916). Apartment building examples include 1701 N 48th Street (built 1929) and 4515 Burke Avenue N (built 1928).

Residential Development

Single and multiple family residential buildings comprise a defining characteristic of the historic district reflecting architectural styles and kit houses popular in the Pacific Northwest during the first decades of the twentieth century. The building forms, styles, and associated garages convey the pattern of development and density associated with a period of intense growth in the city of Seattle.

Single Family

Characteristic of the different platting periods, house placement relative to underlying lots differs between the older 1880s and 1890s plats and those recorded in the 1900s. Houses in the older plats in the west and central portion of the historic district span multiple lots while houses in the east portion typically reside within a single lot. House setbacks throughout the historic district ranges from less than 10-feet to just over 20-feet from the front property line. Setback amounts frequently vary slightly within blocks.

Single family house conversions to multiple family dwellings both within and outside the period of significance provided an important mechanism for increasing density within the historic district. Census records from 1910 through 1940 indicate conversions within the period of significance started between 1910 and 1920, increasing households to two or more for multiple houses within the historic district. Examples include 4533 Eastern Avenue N (built ca. 1906) and functioning as multifamily by the 1940 census; and 4534 Thackeray Place NE (built ca. 1909), multifamily by the 1920 census.

Houses throughout the historic district orient towards the street with a narrow front yard and modest to large back yards depending on house size. Houses are typically centered within their respective parcel(s) or placed with a 5-foot set back between adjacent buildings characteristic of a denser urban setting.

Due to the near absence of alleys, garages occur both in front of and behind houses and per NPS guidance are being included in the contributing and noncontributing resource count. Front garages occur at lots with minimal to no back yards, are typically single vehicle and concrete in construction with flat roofs. Curb cuts and a short driveway crossing the sidewalk provide access. Garages behind houses are typically accessed via long driveways from the street, except in the rare instances of alley access, and of wood frame construction with mostly flat, gable or hipped roofs.

Building design and materials predominately reflect the characteristics of the late 19th and 20th Century Revival (Classical Revival), or the early use of Late 19th and Early 20th Century American Movement (Craftsman) styles. The frequency of use of the Classical Revival and Craftsman architectural styles characterize this period. The rising popularity of the Craftsman style, as evident in buildings within the neighborhood during this period, and often coupled with the bungalow form, rose significantly in use during the 1910s.

Building forms are single family and include more affordable and efficiently built forms such as the American Foursquare, or bungalow. The single-family forms relate to the prevailing styles employed in the neighborhood during the period of significance, national and city-wide housing trends, and the role of middle-income home buyers in purchasing houses within the historic district.

The American Foursquare or <u>Foursquare</u> became popular in residential construction in the early 20th century. Foursquare houses are large, boxy, two-story houses. They have hipped roofs and may have broad eaves. They typically have a

¹² Ibid, 551.

¹³ McAlester, 355-358.

WALLINGFORD-MERIDIAN STREETCAR HISTORIC DISTRICT

Name of Property

KING COUNTY, WA

OMB No. 1024-0018

County and State

symmetrical primary facade, but the entrance may be centered or off to one side. Porches—partial-width, full-width, or wraparound—are also key elements of the form. Foursquare houses may have ornamentation that reflects an architectural style. Good examples include: 4700 Wallingford Avenue N (built ca. 1917) and 4540 Latona Avenue NE (built ca. 1912).

The <u>bungalow</u> was a popular housing form in the United States beginning in the early 1900s. These houses were small, compact, and affordable, opening home ownership to a wider segment of the population. The form continued in popularity through the 1920s and even into the early 1930s. Bungalows can range in style from Craftsman and Colonial Revival to Mission Revival, with even Tudor Revival examples. They are typically one to one-and-a-half stories and have gable or hipped roofs. Gable roof forms include the side gable, front gable, cross gable, or double or triple front facing gable roofs. Bungalow examples include: 4655 Eastern Avenue N (built ca. 1915), and 4523 1st Avenue NE (built ca. 1915).

Building sizes are modest, with nearly half being one and a half stories with a compact to modest plan size. The next most frequent heights are one and two stories. There are only a few buildings that are two and a half stories in height and one that is three stories. Most houses have a 24- to 28-foot-wide front facade, which on a 40-foot wide allowed for at least a 5 to 6-foot set back at the sides from the property line. Plan depths ranged from 30 to over 45 feet resulting generally in a 900- to 1200-square-foot first floor plan.

Building materials are primarily wood, with wood frame construction, wood windows, siding (clapboard, shingles, tongue and groove board), trim (where existed originally, including water tables, window casings/sills, corner boards, barge boards, and cornice elements), and porch and stoop elements (railings, posts, flooring). Brick and stucco are less common and mostly seen on chimneys. Alterations have introduced aluminum, asbestos, vinyl, and cement fiber board siding, as well as vinyl windows.

Multiple Family

Multiple family buildings within the historic district are generally located behind (north) of the commercial core along N and NE 45th Street with recent multiple family buildings also extending along Interlake Avenue N. Building forms include low-rise apartment blocks, courtyard apartment, fourplex, and a mixed-use commercial building. Refer to Single Family above for single-family dwellings converted to multiple family use.

The larger apartment blocks, courtyard apartment, and mixed-use buildings span multiple lots with duplexes and fourplexes typically residing within a single lot. Building setbacks throughout the historic district range from less than 10 feet to just over 20 feet from the front property line. Setback amounts frequently vary slightly within blocks.

The five <u>low-rise apartment blocks</u> within the historic district are apartment buildings two to three stories tall with a single, primary entrance for tenants and guests. They are built out to or near the lot lines and span multiple lots and are oriented towards the street. Each unit typically has its own kitchen and bathroom, with units accessed from interior corridors. The main entry and lobby are often highlighted with a high level of ornamentation that is in line with the overall architectural style of the building. Most of these buildings have their own dedicated automobile garage located behind or beneath the building. They occur near the main commercial arterial along N and NE 45th Street. These buildings reflect a moderate to high level of investment and were a popular multiple family building form prior to World War II.¹⁴ Examples include 4515 Burke Avenue N (Landon Arms Apartments, built 1928), 1603 N 46th Street (Woodlawn Crest Apartments, built ca. 1926), and 1911 N 46th Street (Jack-Lan Apartments, built 1929).

Building design and materials reflect the characteristics of the early use of Late 19th and Early 20th Century American Movement (Tudor Revival) styles. The exclusive use of the Tudor Revival architectural style characterizes the low-rise apartment block form and age of construction within the historic district. The popularity of the Tudor Revival style, as evident in buildings, rose significantly in use during the late 1920s.

Building materials are wood frame with brick veneer with some stucco cladding, wood windows, and wood stoop elements (entrances, surrounds). Alterations have introduced some vinyl and aluminum windows.

The <u>courtyard type apartment</u> within the historic district, unlike the low-rise apartment blocks, does not have interior corridors. The apartment consists of two one and a half story buildings arranged around a courtyard with eight living units per building, each with their own kitchen and bathroom. Entrances are individual with shared double return stairwells. Each unit has front door access and a back door to the central courtyard and parking. The individuality of each entrance is emphasized by a hood. Garages are separate and located behind the buildings. The buildings have an L-shape plan, span multiple lots and are set back 10 feet from the property line similar to surrounding single family dwellings. ¹⁵ A central

¹⁴ Mimi Sheridan AICP, "Seattle Apartment Buildings, 1900-1957, MPS," Multiple Property Listing, No. 64501031, Section F, Page 13, https://wisaard.dahp.wa.gov/api/resultgroup/187724/doc?token=undefined.

¹⁵ Sheridan, "Seattle Apartment Buildings, 1900-1957," Section F: 17-18.

WALLINGFORD-MERIDIAN STREETCAR HISTORIC DISTRICT

Name of Property

KING COUNTY, WA

OMB No. 1024-0018

County and State

driveway between the two buildings provides access to the courtyard and two 7-car parking garages. Examples include the Bungalow Courts Apartments at 1701 (built 1930) and 1715 (built 1929) N 48th Street.

Building materials are wood frame with brick veneer with some stucco cladding, leaded lite wood windows, and wood stoop elements (entrances, surrounds).

The <u>duplex</u> (flat) building within the historic district is two stories with separate entrances for each of the two-story single-family living units. The single example is 4546 4th Avenue NE (built ca. 1923). The building exhibits the same physical features and spatial placement (setback, lot placement) as single-family dwellings within the historic district.

Religious Development

The religious facilities built within the period of significance include the St. Benedict School (1707 N 49th Street, built ca. 1924) and the Elim Swedish Baptist Church (4600 Sunnyside Avenue N, built 1913). The Elim Swedish Baptist Church organized out of the city's First Baptist Church in 1910, and the members met at temporary quarters until the new church was completed. Although nonresidential, the religious facilities reflected the growing density with the historic district capable of supporting the school and church. Both facilities were expanded post World War II through the construction of the Benedict House (1700 N 49th Street, built ca. 1954) and church (1805 N 49th Street, built ca. 1959), and an added building supporting the Elim Swedish Baptist Church at 2410 N 46th Street (built 1962).

Explanation of Contributing and Noncontributing Resources

Overall, the historic district has a moderately high level of historic integrity.

- Historic contributing buildings are those built within the period of significance that retain integrity and convey the historical associations for which the historic district is historically significant.
- Historic noncontributing are those buildings that are 50-years or older but have experienced substantial alterations to their exterior visual character or were built outside of the period of significance.
- Non-historic, noncontributing are those buildings that are less than 50-years of age and built outside of the period of significance.

In assessing buildings key elements conveying integrity of design, materials, and workmanship were assessed from the public right of way since the visual character evident when walking or driving along the streets is the measure of the integrity of feeling within the historic district. The primary character-defining features evaluated on each building were windows, cladding (including trim and detailing), and plan (encompassing the full building envelope) based on what was visible from the public right of way.

Secondary detached buildings that are substantial in size and scale, predominately garages, were evaluated as part of each property since they are functionally related. Attached garages were evaluated as part of the house and not treated as a separate detached structure. Garages were identified as contributing if they retained their plan, garage door opening (the door could have been replaced), and some original cladding materials. Flat roof garages with added railings for rooftop decks were considered contributing as the essential form and function remained legible.

WALLINGFORD-MERIDIAN STREETCAR HISTORIC DISTRICT

Name of Property

KING COUNTY, WA

OMB No. 1024-0018

County and State

Classification

The following table identifies all primary buildings within the historic district and the status of associated secondary buildings.

Table 8. Contributing and Noncontributing Resources

			I	I	1	
No.	Full Address	Year Built (ca.)	Status	Style	Secondary Building	Classification
1	4505 1ST AVE NE	1925	Contributing	Craftsman	None	Domestic - Single Family
2	4511 1ST AVE NE	1912	Contributing	Craftsman	None	Domestic - Single Family
3	4512 1ST AVE NE	1916	Non Contributing	Craftsman	None	Domestic - Single Family
4	4515 1ST AVE NE	1912	Non Contributing	No Style	None	Domestic - Single Family
5	4516 1ST AVE NE	1912	Contributing	Classical Revival	Contributing	Domestic - Single Family
6	4519 1ST AVE NE	1908	Contributing	Craftsman	None	Domestic - Single Family
7	4521 1ST AVE NE	1911	Contributing	Craftsman	None	Domestic - Single Family
8	4526 1ST AVE NE	1914	Non Contributing	No Style	Non Contributing	Domestic - Multi Family
9	4527 1ST AVE NE	1924	Contributing	Colonial Revival	None	Domestic - Single Family
10	4528 1ST AVE NE	1914	Contributing	Craftsman	Contributing	Domestic - Single to Multi
11	4529 1ST AVE NE	1910	Non Contributing	No Style	None	Domestic - Single Family
12	4532 1ST AVE NE	1915	Contributing	Craftsman	None	Domestic - Single Family
13	4603 1ST AVE NE	1906	Contributing	Craftsman	None	Domestic - Single to Multi
14	4607 1ST AVE NE	1910	Contributing	Craftsman	None	Domestic - Single Family
15	4608 1ST AVE NE	1911	Contributing	No Style	None	Domestic - Single Family
16	4611 1ST AVE NE	1916	Non Contributing	No Style	Non Contributing	Domestic - Single Family
17	4614 1ST AVE NE	1912	Non Contributing	Craftsman	Non Contributing	Domestic - Single Family
18	4618 1ST AVE NE	1914	Non Contributing	No Style	None	Domestic - Single Family
19	4622 1ST AVE NE	1921	Contributing	Craftsman	Contributing	Domestic - Single Family
20	4623 1ST AVE NE	1914	Contributing	Craftsman	None	Domestic - Single Family
21	4626 1ST AVE NE	1928	Contributing	Tudor Revival	None	Domestic - Single Family
22	4627 1ST AVE NE	1909	Contributing	Craftsman	None	Domestic - Single Family

WALLINGFORD-MERIDIAN STREETCAR HISTORIC DISTRICT

Name of Property

KING COUNTY, WA

No.	Full Address	Year Built (ca.)	Status	Style	Secondary Building	Classification
23	4630 1ST AVE NE	1928	Contributing	Tudor Revival	None	Domestic - Single Family
24	4631 1ST AVE NE	1910	Contributing	Craftsman	None	Domestic - Single Family
25	4632 1ST AVE NE	1909	Contributing	Craftsman	None	Domestic - Single Family
26	4635 1ST AVE NE	1910	Contributing	Craftsman	None	Domestic - Single Family
27	4638 1ST AVE NE	1922	Non Contributing	No Style	Non Contributing	Domestic - Single Family
28	4639 1ST AVE NE	1908	Non Contributing	No Style	None	Domestic - Single Family
29	4642 1ST AVE NE	1918	Non Contributing	Craftsman	None	Domestic - Single Family
30	4645 1ST AVE NE	1911	Contributing	Craftsman	None	Domestic - Single Family
31	4646 1ST AVE NE	1916	Contributing	Craftsman	Contributing	Domestic - Single Family
32	4647 1ST AVE NE	1912	Contributing	Craftsman	None Non	Domestic - Single Family
33	4650 1ST AVE NE	1915	Contributing	No Style Craftsman	Contributing None	Domestic - Single Family
34	4651 1ST AVE NE 4652 1ST AVE NE	1909 1916	Contributing Contributing	Craftsman	Contributing	Domestic - Single Family Domestic - Single
36	4656 1ST AVE NE	1930	Contributing	Colonial	Non	Family Domestic - Single
37	4657 1ST AVE NE	1909	Contributing	Revival Craftsman	Contributing Contributing	Family Domestic - Single
38	4659 1ST AVE NE	1909	Contributing	Craftsman	Non	Family Domestic - Single
39	4663 1ST AVE NE	1913	Contributing	Craftsman	Contributing None	Family Domestic - Single
40	4664 1ST AVE NE	1930	Contributing	Classical	None	Family Domestic - Single
41	4669 1ST AVE NE	1909	Contributing	Revival Craftsman	None	to Multi Domestic - Single
42	4673 1ST AVE NE	1909	Contributing	Craftsman	None	Family Domestic - Single
43	4675 1ST AVE NE	1909	Contributing	Craftsman	None	Family Domestic - Single
44	4510 2ND AVE NE	1909	Contributing	Dutch	None	to Multi Domestic - Single
				Colonial Revival		Family
45	4513 2ND AVE NE	1909	Contributing	Craftsman	Non Contributing	Domestic - Single Family
46	4516 2ND AVE NE	1911	Contributing	Craftsman	None	Domestic - Single Family
47	4517 2ND AVE NE	1909	Contributing	Free Classic	None	Domestic - Single Family
48	4520 2ND AVE NE	1921	Non Contributing	Craftsman	Non Contributing	Domestic - Single Family

WALLINGFORD-MERIDIAN STREETCAR HISTORIC DISTRICT

Name of Property

KING COUNTY, WA

No.	Full Address	Year Built (ca.)	Status	Style	Secondary Building	Classification
49	4521 2ND AVE NE	1923	Contributing	Craftsman	None	Domestic - Single Family
50	4524 2ND AVE NE	1920	Contributing	Craftsman	None	Domestic - Single Family
51	4525 2ND AVE NE	1921	Non Contributing	No Style	Non Contributing	Domestic - Single Family
52	4527 2ND AVE NE	1922	Contributing	Dutch Colonial Revival	Contributing	Domestic - Single Family
53	4528 2ND AVE NE	1920	Contributing	Craftsman	None	Domestic - Single Family
54	4532 2ND AVE NE	1908	Contributing	Classical Revival	None	Domestic - Single Family
55	4533 2ND AVE NE	1920	Contributing	Craftsman	Contributing	Domestic - Single Family
56	4536 2ND AVE NE	1906	Contributing	Classical Revival	None	Domestic - Single Family
57	4537 2ND AVE NE	1918	Contributing	Craftsman	Non Contributing	Domestic - Single to Multi
58	4540 2ND AVE NE	1916	Contributing	Colonial Revival	Non Contributing	Domestic - Single Family
59	4544 2ND AVE NE	1911	Contributing	Craftsman	Non Contributing	Domestic - Single Family
60	4602 2ND AVE NE	1988	Non Contributing	No Style	None	Domestic - Single Family
61	4603 2ND AVE NE	1924	Contributing	Dutch Colonial Revival	None	Domestic - Single Family
62	4607 2ND AVE NE	1919	Non Contributing	Craftsman	None	Domestic - Single Family
63	4611 2ND AVE NE	1910	Non Contributing	Colonial Revival	None	Domestic - Single Family
64	4615 2ND AVE NE	1907	Contributing	Classical Revival	None	Domestic - Single Family
65	4619 2ND AVE NE	1975	Non Contributing	No Style	None	Domestic - Single Family
66	4703 2ND AVE NE	2021	Non Contributing	No Style	None	Domestic - Single Family
67	4707 2ND AVE NE	1907	Contributing	Craftsman	None	Domestic - Single Family
68	4710 2ND AVE NE	1911	Non Contributing	Craftsman	None	Domestic - Single Family
69	4711 2ND AVE NE	1908	Contributing	Classical Revival	Contributing	Domestic - Single Family
70	4714 2ND AVE NE	1908	Contributing	Craftsman	Contributing	Domestic - Single Family
71	4715 2ND AVE NE	1916	Contributing	Craftsman	Contributing	Domestic - Single Family
72	4718 2ND AVE NE	1911	Non Contributing	Craftsman	None	Domestic - Single Family
73	4719 2ND AVE NE	1909	Non Contributing	Classical Revival	Non Contributing	Domestic - Single Family

WALLINGFORD-MERIDIAN STREETCAR HISTORIC DISTRICT

Name of Property

KING COUNTY, WA

No.	Full Address	Year Built (ca.)	Status	Style	Secondary Building	Classification
74	4722 2ND AVE NE	1911	Contributing	Craftsman	None	Domestic - Single Family
75	4723 2ND AVE NE	1908	Contributing	Craftsman	Non Contributing	Domestic - Single Family
76	4725 2ND AVE NE	1909	Contributing	Free Classic	None	Domestic - Single Family
77	4726 2ND AVE NE	1907	Contributing	Classical Revival	None	Domestic - Single Family
78	4729 2ND AVE NE	1921	Contributing	Craftsman	Contributing	Domestic - Single Family
79	4730 2ND AVE NE	1919	Contributing	Craftsman	Non Contributing	Domestic - Single Family
80	4733 2ND AVE NE	1921	Non Contributing	Craftsman	None	Domestic - Single Family
81	4734 2ND AVE NE	1919	Contributing	Colonial Revival	Contributing	Domestic - Single Family
82	4737 2ND AVE NE	1911	Non Contributing	Craftsman	None	Domestic - Single Family
83	4738 2ND AVE NE	1907	Contributing	Craftsman	Contributing	Domestic - Single Family
84	4741 2ND AVE NE	1911	Contributing	Craftsman	Non Contributing	Domestic - Single Family
85	4742 2ND AVE NE	1907	Contributing	Classical Revival	None	Domestic - Single Family
86	4746 2ND AVE NE	1919	Contributing	Craftsman	Non Contributing	Domestic - Single Family
87	4747 2ND AVE NE	1917	Contributing	Dutch Colonial Revival	Contributing	Domestic - Single Family
88	4750 2ND AVE NE	1919	Contributing	Colonial Revival	Contributing	Domestic - Single Family
89	4751 2ND AVE NE	1920	Contributing	Craftsman	Non Contributing	Domestic - Single Family
90	4753 2ND AVE NE			Colonial Revival	Contributing	Domestic - Single Family
91	4754 2ND AVE NE	1910	Contributing	Craftsman	Contributing	Domestic - Single Family
92	4758 2ND AVE NE	1910	Contributing	Craftsman	None	Domestic - Single Family
93	4759 2ND AVE NE	1912	Contributing	Craftsman	None	Domestic - Single Family
94	1400 N 46TH ST	1961	Non Contributing	No Style	None	Domestic - Multi Family
95	1401 N 46TH ST	1920	Contributing	Craftsman	None	Domestic - Single Family
96	1405 N 46TH ST	1922	Contributing	Craftsman	Contributing	Domestic - Single Family
97	1406 N 46TH ST	1924	Contributing	Colonial Revival	None	Domestic - Single Family
98	1409 N 46TH ST	1923	Contributing	Classical Revival	Contributing	Domestic - Single Family
99	1410 N 46TH ST	1924	Non Contributing	Craftsman	None	Domestic - Single Family

WALLINGFORD-MERIDIAN STREETCAR HISTORIC DISTRICT

Name of Property

KING COUNTY, WA

No.	Full Address	Year Built (ca.)	Status	Style	Secondary Building	Classification
100	1411 N 46TH ST	1922	Contributing	Craftsman	Contributing	Domestic - Single Family
101	1412 N 46TH ST	1924	Contributing	Colonial Revival	None	Domestic - Single Family
102	1416 N 46TH ST	2017	Non Contributing	No Style	None	Domestic - Multi Family
103	1419 N 46TH ST	1920	Contributing	Craftsman	Contributing	Domestic - Single Family
104	1422 N 46TH ST	1919	Contributing	Craftsman	None	Domestic - Single Family
105	1425 N 46TH ST	1918	Contributing	Craftsman	Non Contributing	Domestic - Single Family
106	1428 N 46TH ST	1921	Contributing	Colonial Revival	None	Domestic - Single Family
107	1603 N 46TH ST	1926	Contributing	Tudor Revival	Contributing	Domestic - Multi Family
108	1606 N 46TH ST	2013	Non Contributing	No Style	None	Domestic - Multi Family
109	1609 N 46TH ST	1925	Contributing	Tudor Revival	Contributing	Domestic - Multi Family
110	1610 N 46TH ST	2013	Non Contributing	No Style	None	Domestic - Multi Family
111	1614 N 46TH ST	2008	Non Contributing	No Style	None	Domestic - Multi Family
112	1615 N 46TH ST	1914	Contributing	Craftsman	None	Domestic - Single Family
113	1616 N 46TH ST	2008	Non Contributing	No Style	None	Domestic - Multi Family
114	1618 N 46TH ST	2008	Non Contributing	No Style	None	Domestic - Multi Family
115	1619 N 46TH ST	1914	Contributing	Craftsman	None	Domestic - Single to Multi
116	1620 N 46TH ST	2008	Non Contributing	No Style	None	Domestic - Multi Family
117	1624 N 46TH ST	1922	Contributing	Dutch Colonial Revival	None	Domestic - Single Family
118	1702 N 46TH ST	1908	Contributing	Classical Revival	None	Domestic - Single Family
119	1706 N 46TH ST	1966	Non Contributing	Modern	None	Domestic - Multi Family
120	1710 N 46TH ST	1919	Contributing	Craftsman	Non Contributing	Domestic - Single Family
121	1716 N 46TH ST	1921	Contributing	Colonial Revival	None	Domestic - Single Family
122	1722 N 46TH ST	1921	Contributing	Dutch Colonial Revival	Contributing	Domestic - Single Family
123	1800 N 46TH ST	1918	Contributing	Classical Revival	None	Domestic - Single Family
124	1804 N 46TH ST	1918	Non Contributing	Craftsman	None	Domestic - Single Family

WALLINGFORD-MERIDIAN STREETCAR HISTORIC DISTRICT

Name of Property

KING COUNTY, WA

No.	Full Address	Year Built (ca.)	Status	Style	Secondary Building	Classification
125	1808 N 46TH ST	1952	Non Contributing	Modern	Non Contributing	Domestic - Single Family
126	1812 N 46TH ST	1918	Contributing	Craftsman	Contributing	Domestic - Single Family
127	1814 N 46TH ST	1910	Non Contributing	Classical Revival	None	Domestic - Single Family
128	1818 N 46TH ST	1910	Non Contributing	No Style	None	Domestic - Single to Multi
129	1902 N 46TH ST	1914	Contributing	Craftsman	None	Domestic - Single Family
130	1903 N 46TH ST	1929	Contributing	Tudor Revival	None	Domestic - Multi Family
131	1904 N 46TH ST	1914	Contributing	Craftsman	Non Contributing	Domestic - Single Family
132	1908 N 46TH ST	1914	Contributing	Craftsman	None	Domestic - Single Family
133	1911 N 46TH ST	1929	Contributing	Tudor Revival	Contributing	Domestic - Multi Family
134	1912 N 46TH ST	1914	Contributing	Craftsman	None	Domestic - Single Family
135	1916 N 46TH ST	2008	Non Contributing	No Style	None	Domestic - Multi Family
136	1917 N 46TH ST	1913	Contributing	Craftsman	None	Domestic - Single to Multi
137	1918 N 46TH ST	2008	Non Contributing	No Style	None	Domestic - Multi Family
138	1920 N 46TH ST	2007	Non Contributing	No Style	None	Domestic - Multi Family
139	2112 N 46TH ST	2013	Non Contributing	No Style	None	Domestic - Single Family
140	2115 N 46TH ST	1924	Contributing	Classical Revival	None	Domestic - Single Family
141	2116 N 46TH ST	1911	Non Contributing	Craftsman	None	Domestic - Single Family
142	2120 N 46TH ST	1911	Contributing	Craftsman	None	Domestic - Single Family
143	2208 N 46TH ST	1928	Non Contributing	No Style	None	Domestic - Single Family
144	2212 N 46TH ST	1915	Contributing	Craftsman	None	Domestic - Single Family
145	2215 N 46TH ST	1985	Non Contributing	No Style	None	Domestic - Single Family
146	2216 N 46TH ST	1910	Non Contributing	Craftsman	None	Domestic - Single Family
147	2219 N 46TH ST	1914	Contributing	Craftsman	None	Domestic - Single Family
148	2220 N 46TH ST	1911	Contributing	Craftsman	None	Domestic - Single Family
149	2302 N 46TH ST	1911	Contributing	Classical Revival	None	Domestic - Single Family
150	2306 N 46TH ST	1905	Contributing	Classical Revival	None	Domestic - Single Family

WALLINGFORD-MERIDIAN STREETCAR HISTORIC DISTRICT Name of Property

KING COUNTY, WA

No.	Full Address	Year Built (ca.)	Status	Style	Secondary Building	Classification
151	2310 N 46TH ST	1906	Non Contributing	Classical Revival	None	Domestic - Single Family
152	2312 N 46TH ST	1963	Non Contributing	Modern	None	Domestic - Multi Family
153	2410 N 46TH ST	1962	Non Contributing	Modern	None	Religious Facility
154	1415A N 46TH ST	2020	Non Contributing	No Style	None	Domestic - Multi Family
155	1415B N 46TH ST	2020	Non Contributing	No Style	None	Domestic - Multi Family
156	102 NE 46TH ST	1912	Non Contributing	No Style	Non Contributing	Domestic - Single Family
157	103 NE 46TH ST	1909	Contributing	Craftsman	Contributing	Domestic - Single Family
158	106 NE 46TH ST	1917	Contributing	Classical Revival	Non Contributing	Domestic - Single Family
159	1404 N 47TH ST	2007	Non Contributing	No Style	None	Domestic - Multi Family
160	1408 N 47TH ST	1906	Non Contributing	Classical Revival	Non Contributing	Domestic - Single Family
161	1412 N 47TH ST	1916	Contributing	Classical Revival	None	Domestic - Single Family
162	1413 N 47TH ST	1916	Contributing	Craftsman	Contributing	Domestic - Single Family
163	1416 N 47TH ST	1916	Contributing	Classical Revival	Non Contributing	Domestic - Single Family
164	1417 N 47TH ST	1906	Contributing	Craftsman	Non Contributing	Domestic - Single Family
165	1422 N 47TH ST	1919	Contributing	Colonial Revival	None	Domestic - Single to Multi
166	1423 N 47TH ST	1906	Non Contributing	No Style	None	Domestic - Single Family
167	1426 N 47TH ST	1905	Contributing	Dutch Colonial Revival	Contributing	Domestic - Single Family
168	1427 N 47TH ST	1916	Contributing	Craftsman	None	Domestic - Single Family
169	1602 N 47TH ST	1916	Non Contributing	Craftsman	None	Domestic - Single Family
170	1606 N 47TH ST	1912	Non Contributing	Craftsman	Non Contributing	Domestic - Single Family
171	1610 N 47TH ST	1912	Contributing	Craftsman	None	Domestic - Single Family
172	1611 N 47TH ST	1951	Non Contributing	Minimal Traditional	None	Domestic - Single Family
173	1614 N 47TH ST	1916	Non Contributing	Craftsman	None	Domestic - Single Family
174	1615 N 47TH ST	1924	Contributing	Colonial Revival	Contributing	Domestic - Single Family
175	1618 N 47TH ST	1916	Contributing	Craftsman	None	Domestic - Single Family
176	1619 N 47TH ST	1924	Contributing	Colonial Revival	Contributing	Domestic - Single Family

WALLINGFORD-MERIDIAN STREETCAR HISTORIC DISTRICT

Name of Property

KING COUNTY, WA

No.	Full Address	Year Built (ca.)	Status	Style	Secondary Building	Classification
177	1621 N 47TH ST	1966	Non Contributing	Modern	None	Domestic - Multi Family
178	1622 N 47TH ST	1916	Contributing	Classical Revival	None	Domestic - Single Family
179	1626 N 47TH ST	1918	Contributing	Classical Revival	None	Domestic - Single Family
180	1702 N 47TH ST	1927	Contributing	Tudor Revival	None	Domestic - Single Family
181	1703 N 47TH ST	1916	Contributing	Craftsman	None	Domestic - Single Family
182	1707 N 47TH ST	1914	Non Contributing	Craftsman	None	Domestic - Single Family
183	1709 N 47TH ST	1913	Contributing	Craftsman	Contributing	Domestic - Single Family
184	1715 N 47TH ST	1914	Contributing	Craftsman	Contributing	Domestic - Single Family
185	1719 N 47TH ST	1914	Contributing	Craftsman	None	Domestic - Single Family
186	1807 N 47TH ST	1916	Contributing	Craftsman	Contributing	Domestic - Single Family
187	1810 N 47TH ST	1920	Contributing	Craftsman	None	Domestic - Single Family
188	1811 N 47TH ST	1914	Contributing	Craftsman	Contributing	Domestic - Single Family
189	1814 N 47TH ST	1924	Contributing	Craftsman	Non Contributing	Domestic - Single Family
190	1815 N 47TH ST	1918	Non Contributing	Craftsman	Non Contributing	Domestic - Single Family
191	1817 N 47TH ST	1914	Contributing	Craftsman	Non Contributing	Domestic - Single Family
192	1818 N 47TH ST	1923	Contributing	Colonial Revival	Non Contributing	Domestic - Single Family
193	1821 N 47TH ST	1950	Non Contributing	Minimal Traditional	None	Domestic - Single Family
194	1822 N 47TH ST	1923	Contributing	Dutch Colonial Revival	None	Domestic - Single Family
195	1900 N 47TH ST	1924	Non Contributing	No Style	None	Domestic - Single Family
196	1901 N 47TH ST	1922	Non Contributing	Craftsman	Non Contributing	Domestic - Single Family
197	1905 N 47TH ST	1922	Contributing	Craftsman	Contributing	Domestic - Single Family
198	1906 N 47TH ST	1920	Contributing	No Style	None	Domestic - Single Family
199	1908 N 47TH ST	1918	Contributing	Craftsman	None	Domestic - Single Family
200	1909 N 47TH ST	1922	Contributing	Craftsman	Non Contributing	Domestic - Single Family
201	1912 N 47TH ST	1901	Non Contributing	No Style	Non Contributing	Domestic - Single Family
202	1914 N 47TH ST	2000	Non Contributing	No Style	Non Contributing	Domestic - Single Family

WALLINGFORD-MERIDIAN STREETCAR HISTORIC DISTRICT

Name of Property

KING COUNTY, WA

No.	Full Address	Year Built (ca.)	Status	Style	Secondary Building	Classification
203	1915 N 47TH ST	1922	Non Contributing	Craftsman	Non Contributing	Domestic - Single Family
204	1919 N 47TH ST	1922	Contributing	Craftsman	Contributing	Domestic - Single Family
205	1920 N 47TH ST	1908	Contributing	Craftsman	None	Domestic - Single Family
206	1405A N 47TH ST	2018	Non Contributing	No Style	None	Domestic - Multi Family
207	1405B N 47TH ST	2018	Non Contributing	No Style	None	Domestic - Multi Family
208	202 NE 47TH ST	1915	Contributing	Craftsman	Contributing	Domestic - Single to Multi
209	203 NE 47TH ST	1927	Contributing	Tudor Revival	Contributing	Domestic - Single Family
210	208 NE 47TH ST	1923	Contributing	Dutch Colonial Revival	None	Domestic - Single Family
211	209 NE 47TH ST	1911	Contributing	Craftsman	Contributing	Domestic - Single Family
212	215 NE 47TH ST	1919	Non Contributing	Dutch Colonial Revival	None	Domestic - Single Family
213	317 NE 47TH ST	1921	Contributing	Craftsman	None	Domestic - Single Family
214	1406 N 48TH ST	1928	Contributing	Tudor Revival	Contributing	Domestic - Single to Multi
215	1409 N 48TH ST	1916	Non Contributing	No Style	None	Domestic - Single Family
216	1411 N 48TH ST	1908	Non Contributing	No Style	None	Domestic - Single Family
217	1412 N 48TH ST	1924	Contributing	Craftsman	None	Domestic - Single Family
218	1417 N 48TH ST	1908	Contributing	Classical Revival	Contributing	Domestic - Single Family
219	1418 N 48TH ST	1906	Contributing	Classical Revival	Non Contributing	Domestic - Single Family
220	1420 N 48TH ST	1906	Non Contributing	Classical Revival	Non Contributing	Domestic - Single Family
221	1421 N 48TH ST	1908	Contributing	Craftsman	Non Contributing	Domestic - Single Family
222	1425 N 48TH ST	1908	Non Contributing	No Style	Non Contributing	Domestic - Single Family
223	1426 N 48TH ST	1928	Contributing	Tudor Revival	Non Contributing	Domestic - Single Family
224	1429 N 48TH ST	1908	Contributing	Craftsman	Contributing	Domestic - Single to Multi
225	1603 N 48TH ST	1900	Contributing	Classical Revival	Contributing	Domestic - Single Family
226	1607 N 48TH ST	1906	Contributing	Free Classic	Contributing	Domestic - Single Family
227	1608 N 48TH ST	1910	Contributing	Craftsman	None	Domestic - Single Family

WALLINGFORD-MERIDIAN STREETCAR HISTORIC DISTRICT

Name of Property

KING COUNTY, WA

No.	Full Address	Year Built (ca.)	Status	Style	Secondary Building	Classification
228	1611 N 48TH ST	2014	Non Contributing	No Style	None	Domestic - Single Family
229	1614 N 48TH ST	1911	Contributing	Craftsman	None	Domestic - Single Family
230	1616 N 48TH ST	1914	Non Contributing	No Style	None	Domestic - Single to Multi
231	1617 N 48TH ST	2020	Non Contributing	No Style	None	Domestic - Multi Family
232	1618 N 48TH ST	1916	Non Contributing	Classical Revival	None	Domestic - Single Family
233	1622 N 48TH ST	1916	Non Contributing	Craftsman	None	Domestic - Single Family
234	1628 N 48TH ST	1949	Non Contributing	Minimal Traditional	Non Contributing	Domestic - Single Family
235	1701 N 48TH ST	1930	Contributing	Tudor Revival	Contributing	Domestic - Multi Family
236	1715 N 48TH ST	1929	Contributing	Tudor Revival	Contributing	Domestic - Multi Family
237	1800 N 48TH ST	1920	Non Contributing	Colonial Revival	Non Contributing	Domestic - Single Family
238	1806 N 48TH ST	1923	Contributing	Craftsman	Contributing	Domestic - Single Family
239	1811 N 48TH ST	1923	Contributing	Craftsman	Non Contributing	Domestic - Single Family
240	1812 N 48TH ST	1914	Contributing	Craftsman	Contributing	Domestic - Single Family
241	1815 N 48TH ST	1923	Contributing	Craftsman	Non Contributing	Domestic - Single Family
242	1816 N 48TH ST	1914	Contributing	Craftsman	Contributing	Domestic - Single Family
243	1819 N 48TH ST	1923	Contributing	Craftsman	Non Contributing	Domestic - Single Family
244	1820 N 48TH ST	1914	Contributing	Craftsman	None	Domestic - Single Family
245	1823 N 48TH ST	1923	Contributing	Craftsman	Non Contributing	Domestic - Single Family
246	1824 N 48TH ST	1915	Contributing	Craftsman	Contributing	Domestic - Single Family
247	1908 N 48TH ST	1923	Contributing	Craftsman	Contributing	Domestic - Single Family
248	1909 N 48TH ST	1918	Contributing	Craftsman	None	Domestic - Single Family
249	1913 N 48TH ST	1913	Contributing	Craftsman	Contributing	Domestic - Single Family
250	1914 N 48TH ST	1918	Non Contributing	Colonial Revival	None	Domestic - Single Family
251	1916 N 48TH ST	1911	Contributing	Craftsman	Contributing	Domestic - Single Family
252	1917 N 48TH ST	1932	Contributing	Tudor Revival	None	Domestic - Single Family
253	1920 N 48TH ST	1944	Non Contributing	Minimal Traditional	None	Domestic - Single Family

WALLINGFORD-MERIDIAN STREETCAR HISTORIC DISTRICT

Name of Property

KING COUNTY, WA

No.	Full Address	Year Built (ca.)	Status	Style	Secondary Building	Classification
254	1921 N 48TH ST	1932	Contributing	Tudor Revival	None	Domestic - Single Family
255	1924 N 48TH ST	1948	Non Contributing	Modern	None	Domestic - Single Family
256	1412 N 49TH ST	1921	Contributing	Tudor Revival	Contributing	Domestic - Single Family
257	1413 N 49TH ST	1913	Contributing	Craftsman	Non Contributing	Domestic - Single to Multi
258	1416 N 49TH ST	1921	Contributing	Craftsman	Contributing	Domestic - Single Family
259	1417 N 49TH ST	1905	Non Contributing	No Style	Non Contributing	Domestic - Single Family
260	1422 N 49TH ST	1923	Contributing	Tudor Revival	None	Domestic - Single Family
261	1423 N 49TH ST	1922	Non Contributing	Colonial Revival	Non Contributing	Domestic - Single Family
262	1427 N 49TH ST	1912	Contributing	Classical Revival	Non Contributing	Domestic - Single Family
263	1600 N 49TH ST	1910	Contributing	Craftsman	None	Domestic - Single Family
264	1606 N 49TH ST	1916	Contributing	Craftsman	None	Domestic - Single Family
265	1608 N 49TH ST	2003	Non Contributing	No Style	None	Domestic - Single Family
266	1609 N 49TH ST	1910	Contributing	Craftsman	Contributing	Domestic - Single Family
267	1611 N 49TH ST	1966	Non Contributing	Modern	None	Domestic - Single Family
268	1612 N 49TH ST	1906	Contributing	Craftsman	Non Contributing	Domestic - Single Family
269	1615 N 49TH ST	1920	Non Contributing	Colonial Revival	None	Domestic - Single Family
270	1616 N 49TH ST	1916	Contributing	Craftsman	None	Domestic - Single Family
271	1619 N 49TH ST	1906	Contributing	Classical Revival	Non Contributing	Domestic - Single Family
272	1621 N 49TH ST	1916	Contributing	Craftsman	Contributing	Domestic - Single Family
273	1622 N 49TH ST	2017	Non Contributing	No Style	None	Domestic - Single Family
274	1625 N 49TH ST	1912	Contributing	Craftsman	Contributing	Domestic - Single Family
275	1627 N 49TH ST	1924	Contributing	Colonial Revival	Contributing	Domestic - Single Family
276	1700 N 49TH ST	1954	Non Contributing	Modern	None	Religious Facility
277	1707 N 49TH ST	1924	Contributing	Collegiate Gothic	Non Contributing	Religious Facility
278	1804 N 49TH ST	1924	Contributing	Craftsman	None	Domestic - Single Family
279	1805 N 49TH ST	1959	Non Contributing	Modern	None	Religious Facility

WALLINGFORD-MERIDIAN STREETCAR HISTORIC DISTRICT

Name of Property

KING COUNTY, WA

No.	Full Address	Year Built (ca.)	Status	Style	Secondary Building	Classification
280	1808 N 49TH ST	1920	Contributing	Craftsman	Contributing	Domestic - Single Family
281	1811 N 49TH ST	1916	Contributing	Classical Revival	Contributing	Domestic - Single Family
282	1812 N 49TH ST	1922	Contributing	Craftsman	Contributing	Domestic - Single Family
283	1816 N 49TH ST	1924	Contributing	Craftsman	None	Domestic - Single Family
284	1817 N 49TH ST	1914	Contributing	Craftsman	None	Domestic - Single Family
285	1902 N 49TH ST	1910	Non Contributing	Classical Revival	None	Domestic - Single Family
286	1906 N 49TH ST	1916	Contributing	Classical Revival	None	Domestic - Single Family
287	1910 N 49TH ST	1910	Non Contributing	Craftsman	Non Contributing	Domestic - Single Family
288	1911 N 49TH ST	1910	Contributing	Classical Revival	Contributing	Domestic - Single Family
289	1912 N 49TH ST	1910	Contributing	Craftsman	Contributing	Domestic - Single Family
290	1915 N 49TH ST	1911	Non Contributing	No Style	Non Contributing	Domestic - Single Family
291	1916 N 49TH ST	1916	Contributing	Classical Revival	Non Contributing	Domestic - Single Family
292	1919 N 49TH ST	1916	Non Contributing	Classical Revival	None	Domestic - Single Family
293	1920 N 49TH ST	1906	Non Contributing	No Style	None	Domestic - Single Family
294	1925 N 49TH ST	1916	Non Contributing	Classical Revival	None	Domestic - Single Family
295	4509 4TH AVE NE	2008	Non Contributing	No Style	None	Domestic - Multi Family
296	4515 4TH AVE NE	2009	Non Contributing	No Style	None	Domestic - Multi Family
297	4519 4TH AVE NE	2009	Non Contributing	No Style	None	Domestic - Multi Family
298	4523 4TH AVE NE	2008	Non Contributing	No Style	None	Domestic - Multi Family
299	4528 4TH AVE NE	1916	Contributing	Craftsman	Contributing	Domestic - Single Family
300	4529 4TH AVE NE	1912	Contributing	Shingle Style	None	Domestic - Single Family
301	4532 4TH AVE NE	1916	Non Contributing	Craftsman	None	Domestic - Single Family
302	4535 4TH AVE NE	1907	Contributing	Craftsman	None	Domestic - Single Family
303	4536 4TH AVE NE	2005	Non Contributing	No Style	Non Contributing	Domestic - Single Family
304	4537 4TH AVE NE	1921	Contributing	Dutch Colonial Revival	Contributing	Domestic - Single Family

WALLINGFORD-MERIDIAN STREETCAR HISTORIC DISTRICT

Name of Property

KING COUNTY, WA

No.	Full Address	Year Built (ca.)	Status	Style	Secondary Building	Classification
305	4541 4TH AVE NE	1921	Contributing	Dutch Colonial Revival	Contributing	Domestic - Single Family
306	4542 4TH AVE NE	1921	Contributing	Craftsman	None	Domestic - Single Family
307	4546 4TH AVE NE	1923	Contributing	No Style	Non Contributing	Domestic - Multi Family
308	4547 4TH AVE NE	1915	Contributing	Colonial Revival	None	Domestic - Single Family
309	4548 4TH AVE NE	1922	Contributing	Craftsman	Contributing	Domestic - Single Family
310	4551 4TH AVE NE	1919	Contributing	Classical Revival	Contributing	Domestic - Single Family
311	4553 4TH AVE NE	1922	Contributing	Classical Revival	None	Domestic - Single Family
312	4554 4TH AVE NE	1922	Contributing	Colonial Revival	Contributing	Domestic - Single Family
313	4558 4TH AVE NE	1923	Contributing	Craftsman	None	Domestic - Single Family
314	4700 4TH AVE NE	1910	Contributing	Craftsman	Contributing	Domestic - Single Family
315	4703 4TH AVE NE	1913	Contributing	Craftsman	Contributing	Domestic - Single Family
316	4706 4TH AVE NE	1911	Contributing	Craftsman	None	Domestic - Single Family
317	4707 4TH AVE NE	1923	Contributing	Craftsman	Contributing	Domestic - Single Family
318	4710 4TH AVE NE	1925	Contributing	Colonial Revival	Contributing	Domestic - Single Family
319	4711 4TH AVE NE	1919	Contributing	Mission Revival	None	Domestic - Single Family
320	4714 4TH AVE NE	1923	Contributing	Colonial Revival	None	Domestic - Single Family
	4715 4TH AVE NE		Contributing	Tudor Revival	_	Domestic - Single Family
322	4717 4TH AVE NE	1926	Contributing	Colonial Revival	Contributing	Domestic - Single Family
323	4718 4TH AVE NE	1914	Contributing	Craftsman	None	Domestic - Single Family
324	4720 4TH AVE NE	1911	Contributing	Craftsman	None	Domestic - Single Family
325	4721 4TH AVE NE	1927	Contributing	Craftsman	Contributing	Domestic - Single Family
326	4724 4TH AVE NE	1911	Non Contributing	Craftsman	None	Domestic - Single Family
327	4725 4TH AVE NE	1930	Contributing	Colonial Revival	None	Domestic - Single Family
328	4728 4TH AVE NE	1914	Non Contributing	No Style	None	Domestic - Single Family
329	4731 4TH AVE NE	1908	Contributing	Classical Revival	None	Domestic - Single Family
330	4732 4TH AVE NE	1928	Contributing	Tudor Revival	None	Domestic - Single Family

WALLINGFORD-MERIDIAN STREETCAR HISTORIC DISTRICT

Name of Property

KING COUNTY, WA

No.	Full Address	Year Built (ca.)	Status	Style	Secondary Building	Classification
331	4735 4TH AVE NE	1914	Contributing	Craftsman	None	Domestic - Single Family
332	4737 4TH AVE NE	1912	Contributing	Classical Revival	None	Domestic - Single Family
333	4738 4TH AVE NE	1912	Contributing	Craftsman	None	Domestic - Single Family
334	4740 4TH AVE NE	1911	Contributing	Craftsman	Contributing	Domestic - Single Family
335	4743 4TH AVE NE	1918	Contributing	Classical Revival	None	Domestic - Single Family
336	4744 4TH AVE NE	1910	Contributing	Craftsman	Contributing	Domestic - Single Family
337	4747 4TH AVE NE	1911	Contributing	Craftsman	Contributing	Domestic - Single Family
338	4748 4TH AVE NE	1910	Contributing	Craftsman	Contributing	Domestic - Single Family
339	4749 4TH AVE NE	1911	Contributing	Craftsman	Contributing	Domestic - Single Family
340	4754 4TH AVE NE	1911	Contributing	Craftsman	Contributing	Domestic - Single Family
341	4756 4TH AVE NE	1913	Contributing	Craftsman	Contributing	Domestic - Single Family
342	4757 4TH AVE NE	1994	Non Contributing	No Style	Non Contributing	Domestic - Single Family
343	1609 N 50TH ST	1910	Contributing	Classical Revival	Contributing	Domestic - Single Family
344	1615 N 50TH ST	1979	Non Contributing	No Style	None	Domestic - Single Family
345	1619 N 50TH ST	2021	Non Contributing	No Style	None	Domestic - Multi Family
346	1623 N 50TH ST	1909	Non Contributing	Craftsman	None	Domestic - Single Family
347	1627 N 50TH ST	1906	Contributing	No Style	None	Domestic - Single Family
348	1703 N 50TH ST	1922	Contributing	Craftsman	None	Domestic - Single Family
349	1707 N 50TH ST	1915	Contributing	Craftsman	Non Contributing	Domestic - Single Family
350	1711 N 50TH ST	1914	Contributing	Craftsman	Non Contributing	Domestic - Single Family
351	1715 N 50TH ST	1912	Contributing	Craftsman	Contributing	Domestic - Single Family
352	1809 N 50TH ST	1926	Contributing	Craftsman	Non Contributing	Domestic - Single Family
353	1815 N 50TH ST	1912	Non Contributing	No Style	Non Contributing	Domestic - Single Family
354	1817 N 50TH ST	1924	Contributing	Colonial Revival	None	Domestic - Single Family
355	1821 N 50TH ST	1926	Contributing	Colonial Revival	None	Domestic - Single to Multi
356	1909 N 50TH ST	1916	Non Contributing	Classical Revival	Non Contributing	Domestic - Single Family

WALLINGFORD-MERIDIAN STREETCAR HISTORIC DISTRICT

Name of Property

KING COUNTY, WA

No.	Full Address	Year Built (ca.)	Status	Style	Secondary Building	Classification
357	1913 N 50TH ST	1920	Contributing	Colonial Revival	None	Domestic - Single Family
358	1919 N 50TH ST	1910	Non Contributing	Classical Revival	Non Contributing	Domestic - Single to Multi
359	2309 N 50TH ST	1922	Non Contributing	Craftsman	None	Domestic - Single Family
360	2315 N 50TH ST	1923	Contributing	Dutch Colonial Revival	None	Domestic - Single Family
361	2319 N 50TH ST	1908	Contributing	Craftsman	Contributing	Domestic - Single Family
362	2511 N 50TH ST	1909	Non Contributing	Classical Revival	None	Domestic - Multi Family
363	101 NE 50TH ST	1987	Non Contributing	Neighborhood Store	None	Commercial
364	111 NE 50TH ST	1911	Contributing	Craftsman	Contributing	Domestic - Single Family
365	253 NE 50TH ST	1922	Contributing	Dutch Colonial Revival	None	Domestic - Single Family
366	265 NE 50TH ST	1925	Contributing	Colonial Revival	None	Domestic - Single Family
367	305 NE 50TH ST	1922	Contributing	Dutch Colonial Revival	None	Domestic - Single Family
368	311 NE 50TH ST	1912	Contributing	Craftsman	Contributing	Domestic - Single Family
369	4523 5TH AVE NE	1915	Contributing	Colonial Revival	None	Domestic - Single Family
370	4525 5TH AVE NE	1921	Contributing	Craftsman	Non Contributing	Domestic - Single Family
371	4531 5TH AVE NE	1923	Contributing	Dutch Colonial Revival	Contributing	Domestic - Single Family
372	4535 5TH AVE NE	1923	Contributing	Colonial Revival	Non Contributing	Domestic - Single Family
373	4539 5TH AVE NE	1908	Contributing	Classical Revival	Contributing	Domestic - Single Family
374	4541 5TH AVE NE	1919	Contributing	Craftsman	Contributing	Domestic - Single Family
375	4545 5TH AVE NE	1919	Contributing	Craftsman	None	Domestic - Single Family
376	4551 5TH AVE NE	1912	Contributing	Classical Revival	None	Domestic - Single to Multi
377	4555 5TH AVE NE	1919	Non Contributing	Craftsman	None	Domestic - Single to Multi
378	4559 5TH AVE NE	1919	Contributing	Craftsman	None	Domestic - Single Family
379	4701 5TH AVE NE	1921	Non Contributing	Dutch Colonial Revival	None	Domestic - Single to Multi
380	4707 5TH AVE NE	1920	Contributing	Classical Revival	None	Domestic - Single Family

WALLINGFORD-MERIDIAN STREETCAR HISTORIC DISTRICT Name of Property

KING COUNTY, WA

No.	Full Address	Year Built (ca.)	Status	Style	Secondary Building	Classification
381	4711 5TH AVE NE	1998	Non Contributing	No Style	None	Domestic - Single Family
382	4715 5TH AVE NE	1914	Contributing	Craftsman	None	Domestic - Single Family
383	4719 5TH AVE NE	1922	Non Contributing	No Style	None	Domestic - Single Family
384	4721 5TH AVE NE	1913	Non Contributing	No Style	None	Domestic - Single to Multi
385	4725 5TH AVE NE	1913	Non Contributing	Craftsman	Non Contributing	Domestic - Single to Multi
386	4731 5TH AVE NE	1914	Non Contributing	Craftsman	Non Contributing	Domestic - Single Family
387	4733 5TH AVE NE	1928	Contributing	Craftsman	None	Domestic - Single Family
388	4739 5TH AVE NE	1912	Non Contributing	Craftsman	None	Domestic - Single Family
389	4743 5TH AVE NE	1912	Contributing	Craftsman	None	Domestic - Single Family
390	4747 5TH AVE NE	1913	Contributing	Craftsman	None	Domestic - Single Family
391	4751 5TH AVE NE	1993	Non Contributing	No Style	None	Domestic - Single Family
392	4753 5TH AVE NE	1993	Non Contributing	No Style	None	Domestic - Single Family
393	4757 5TH AVE NE	1993	Non Contributing	No Style	None	Domestic - Single Family
394	4506 BAGLEY AVE N	1910	Contributing	Craftsman	None	Domestic - Single Family
395	4508 BAGLEY AVE N	1901	Contributing	Classical Revival	None	Domestic - Single Family
396	4509 BAGLEY AVE N	1906	Non Contributing	Classical Revival	Contributing	Domestic - Single Family
397	4512 BAGLEY AVE N	2020	Non Contributing	No Style	None	Domestic - Multi Family
398	4514 BAGLEY AVE N	2020	Non Contributing	No Style	None	Domestic - Multi Family
399	4515 BAGLEY AVE N	2021	Non Contributing	No Style	None	Domestic - Multi Family
400	4516 BAGLEY AVE N	1921	Contributing	Colonial Revival	Non Contributing	Domestic - Single Family
401	4520 BAGLEY AVE N	1911	Contributing	Craftsman	Non Contributing	Domestic - Single Family
402	4521 BAGLEY AVE N	1916	Contributing	Classical Revival	Non Contributing	Domestic - Single Family
403	4524 BAGLEY AVE N	1911	Contributing	Craftsman	None	Domestic - Single Family
404	4525 BAGLEY AVE N	1914	Contributing	Classical Revival	Non Contributing	Domestic - Single Family
405	4528 BAGLEY AVE N	1909	Contributing	Classical Revival	Contributing	Domestic - Single Family
406	4529 BAGLEY AVE N	1911	Contributing	Craftsman	Non Contributing	Domestic - Single to Multi

WALLINGFORD-MERIDIAN STREETCAR HISTORIC DISTRICT

Name of Property

KING COUNTY, WA

No.	Full Address	Year Built (ca.)	Status	Style	Secondary Building	Classification
407	4533 BAGLEY AVE N	1906	Contributing	Craftsman	None	Domestic - Single to Multi
408	4534 BAGLEY AVE N	1914	Contributing	Craftsman	None	Domestic - Single Family
409	4600 BAGLEY AVE N	1990	Non Contributing	No Style	None	Domestic - Single Family
410	4608 BAGLEY AVE N	1911	Contributing	Craftsman	None	Domestic - Single Family
411	4610 BAGLEY AVE N	1911	Contributing	Craftsman	None	Domestic - Single Family
412	4611 BAGLEY AVE N	1908	Contributing	Classical Revival	None	Domestic - Single Family
413	4614 BAGLEY AVE N	1906	Non Contributing	No Style	Non Contributing	Domestic - Single Family
414	4615 BAGLEY AVE N	1909	Contributing	Craftsman	None	Domestic - Single Family
415	4515 BURKE AVE N	1928	Contributing	Tudor Revival	None	Domestic - Multi Family
416	4611 BURKE AVE N	1927	Contributing	Colonial Revival	None	Domestic - Single Family
417	4707 BURKE AVE N	1924	Contributing	Colonial Revival	Non Contributing	Domestic - Single Family
418	4708 BURKE AVE N	1910	Contributing	Classical Revival	None	Domestic - Single Family
419	4710 BURKE AVE N	1910	Non Contributing	Craftsman	None	Domestic - Single Family
420	4714 BURKE AVE N	1915	Non Contributing	No Style	None	Domestic - Single Family
421	4718 BURKE AVE N	1911	Contributing	No Style	None	Domestic - Single Family
422	4802 BURKE AVE N	1924	Non Contributing	Colonial Revival	Non Contributing	Domestic - Single Family
423	4808 BURKE AVE N	1924	Non Contributing		Non Contributing	Domestic - Single Family
424	4812 BURKE AVE N	1924	Non Contributing	No Style	Non Contributing	Domestic - Single Family
425	4819 BURKE AVE N	1906	Contributing	Craftsman	Contributing	Domestic - Single Family
426	4820 BURKE AVE N	1925	Contributing	Colonial Revival	Contributing	Domestic - Single Family
427	4903 BURKE AVE N	1925	Contributing	Craftsman	None	Domestic - Single Family
428	4907 BURKE AVE N	1925	Contributing	Craftsman	Non Contributing	Domestic - Single Family
429	4910 BURKE AVE N	1916	Contributing	Craftsman	None	Domestic - Single Family
430	4911 BURKE AVE N	1922	Contributing	Colonial Revival	None	Domestic - Single Family
431	4914 BURKE AVE N	1913	Non Contributing	Craftsman	None	Domestic - Single Family
432	4918 BURKE AVE N	1916	Contributing	Craftsman	None	Domestic - Single Family

WALLINGFORD-MERIDIAN STREETCAR HISTORIC DISTRICT

Name of Property

KING COUNTY, WA

No.	Full Address	Year Built (ca.)	Status	Style	Secondary Building	Classification
433	4508 CORLISS AVE N	1950	Non Contributing	No Style	None	Domestic - Multi Family
434	4511 CORLISS AVE N	1915	Contributing	Craftsman	None	Domestic - Single Family
435	4514 CORLISS AVE N	1909	Non Contributing	No Style	Non Contributing	Domestic - Single Family
436	4515 CORLISS AVE N	1915	Non Contributing	No Style	Non Contributing	Domestic - Single Family
437	4517 CORLISS AVE N	1914	Non Contributing	No Style	Non Contributing	Domestic - Single Family
438	4518 CORLISS AVE N	1911	Contributing	Craftsman	Non Contributing	Domestic - Single Family
439	4521 CORLISS AVE N	1906	Contributing	Craftsman	Non Contributing	Domestic - Single Family
440	4523 CORLISS AVE N	1914	Contributing	Craftsman	None	Domestic - Single Family
441	4524 CORLISS AVE N	1902	Contributing	Classical Revival	Contributing	Domestic - Single Family
442	4527 CORLISS AVE N	1906	Contributing	Craftsman	Contributing	Domestic - Single Family
443	4528 CORLISS AVE N	1974	Non Contributing	No Style	None	Domestic - Multi Family
444	4532 CORLISS AVE N	1910	Contributing	Classical Revival	Contributing	Domestic - Single Family
445	4608 CORLISS AVE N	1906	Contributing	Classical Revival	None	Domestic - Single Family
446	4609 CORLISS AVE N	1925	Contributing	Craftsman	None	Domestic - Single Family
447	4612 CORLISS AVE N	1911	Contributing	Craftsman	None	Domestic - Single Family
448	4615 CORLISS AVE N	1910	Contributing	Craftsman	Contributing	Domestic - Single Family
449	4618 CORLISS AVE N	1906	Non Contributing	No Style	None	Domestic - Single Family
450	4511 DENSMORE AVE N	1914	Contributing	Craftsman	Contributing	Domestic - Single to Multi
451	4515 DENSMORE AVE N	1914	Contributing	Craftsman	Contributing	Domestic - Single Family
452	4519 DENSMORE AVE N	1916	Contributing	Craftsman	None	Domestic - Single Family
453	4609 DENSMORE AVE N	1922	Contributing	Craftsman	None	Domestic - Single Family
454	4707 DENSMORE AVE N	1917	Contributing	No Style	None	Domestic - Single Family
455	4711 DENSMORE AVE N	1910	Contributing	Classical Revival	None	Domestic - Single Family
456	4715 DENSMORE AVE N	1910	Contributing	Craftsman	None	Domestic - Single Family
457	4717 DENSMORE AVE N	1910	Non Contributing	Craftsman	None	Domestic - Single to Multi
458	4901 DENSMORE AVE N	1976	Non Contributing	No Style	None	Domestic - Multi Family

WALLINGFORD-MERIDIAN STREETCAR HISTORIC DISTRICT Name of Property

KING COUNTY, WA

No.	Full Address	Year Built (ca.)	Status	Style	Secondary Building	Classification
459	4907 DENSMORE AVE N	1960	Non Contributing	No Style	None	Domestic - Single Family
460	4505 EASTERN AVE N	1906	Contributing	Craftsman	None	Domestic - Single to Multi
461	4508 EASTERN AVE N	1925	Non Contributing	Colonial Revival	None	Domestic - Single Family
462	4509 EASTERN AVE N	1974	Non Contributing	No Style	None	Domestic - Multi Family
463	4510 EASTERN AVE N	1915	Non Contributing	Craftsman	None	Domestic - Single Family
464	4514 EASTERN AVE N	1909	Contributing	Craftsman	None	Domestic - Single Family
465	4515 EASTERN AVE N	1910	Contributing	Classical Revival	None	Domestic - Single Family
466	4520 EASTERN AVE N 4521 EASTERN AVE N	1909	Contributing Contributing	No Style Classical	None	Domestic - Single Family
467	4521 EASTERN AVE N	1910	Contributing	Revival Classical	Contributing Non	Domestic - Single Family Domestic - Single
469	4525 EASTERN AVE N	1909	Contributing	Revival Classical	Contributing None	Family Domestic - Single
470	4526 EASTERN AVE N	1908	Non	Revival Classical	None	Family Domestic - Single
471	4528 EASTERN AVE N	1908	Contributing Contributing	Revival Craftsman	None	Family Domestic - Single
472	4529 EASTERN AVE N	1918	Contributing	Classical	None	Family Domestic - Single
473	4533 EASTERN AVE N	1906	Contributing	Revival Classical	Non	Family Domestic - Single
474	4536 EASTERN AVE N	1923	Contributing	Revival Craftsman	Contributing Non	to Multi Domestic - Single
475	4604 EASTERN AVE N	1906	Contributing	Arts and	Contributing None	to Multi Domestic - Single
476	4608 EASTERN AVE N	1906	Contributing	Crafts Dutch	None	Family Domestic - Single
				Colonial Revival		Family
477	4611 EASTERN AVE N	1910	Contributing	Craftsman	None	Domestic - Single Family
478	4612 EASTERN AVE N	1906	Contributing	Craftsman	None	Domestic - Single Family
479	4616 EASTERN AVE N	1906	Contributing	Craftsman	None	Domestic - Single Family
480	4624 EASTERN AVE N	1906	Contributing	Craftsman	None	Domestic - Single Family
481	4625 EASTERN AVE N	1916	Contributing	Tudor Revival	Contributing	Domestic - Single Family
482	4626 EASTERN AVE N	1913	Non Contributing	No Style	Non Contributing	Domestic - Single Family
483	4630 EASTERN AVE N	1909	Contributing	Craftsman	None	Domestic - Single Family
484	4635 EASTERN AVE N	1912	Contributing	Craftsman	None	Domestic - Single Family

WALLINGFORD-MERIDIAN STREETCAR HISTORIC DISTRICT

Name of Property

KING COUNTY, WA

No.	Full Address	Year Built (ca.)	Status	Style	Secondary Building	Classification
485	4636 EASTERN AVE N	1912	Contributing	Craftsman	None	Domestic - Single Family
486	4638 EASTERN AVE N	1912	Non Contributing	No Style	None	Domestic - Single Family
487	4639 EASTERN AVE N	1915	Contributing	Craftsman	None	Domestic - Single Family
488	4642 EASTERN AVE N	1912	Contributing	Classical Revival	None	Domestic - Single Family
489	4643 EASTERN AVE N	1910	Contributing	Classical Revival	None	Domestic - Single Family
490	4646 EASTERN AVE N	1912	Contributing	Classical Revival	Contributing	Domestic - Single to Multi
491	4647 EASTERN AVE N	1913	Contributing	Craftsman	None	Domestic - Single Family
492	4648 EASTERN AVE N	1906	Contributing	Craftsman	Contributing	Domestic - Single Family
493	4649 EASTERN AVE N	1916	Contributing	Craftsman	None	Domestic - Single Family
494	4655 EASTERN AVE N	1915	Contributing	Craftsman	Contributing	Domestic - Single Family
495	4656 EASTERN AVE N	1924	Contributing	Craftsman	None	Domestic - Single Family
496	4658 EASTERN AVE N	1924	Non Contributing	Craftsman	None	Domestic - Single Family
497	4659 EASTERN AVE N	2003	Non Contributing	No Style	Non Contributing	Domestic - Single Family
498	4663 EASTERN AVE N	1916	Contributing	Craftsman	Contributing	Domestic - Single Family
499	4664 EASTERN AVE N	1920	Contributing	Craftsman	Non Contributing	Domestic - Single Family
500	4667 EASTERN AVE N	1914	Contributing	Craftsman	None	Domestic - Single Family
501	4668 EASTERN AVE N	1920	Contributing	No Style	Non Contributing	Domestic - Single Family
502	4669 EASTERN AVE N	1912	Contributing	Classical Revival	Contributing	Domestic - Single Family
503	4672 EASTERN AVE N	1920	Contributing	Craftsman	None	Domestic - Single Family
504	4673 EASTERN AVE N	1921	Non Contributing	No Style	None	Domestic - Single Family
505	4674 EASTERN AVE N	1909	Contributing	Craftsman	None	Domestic - Single Family
506	4676 EASTERN AVE N	1909	Contributing	Craftsman	Contributing	Domestic - Single Family
507	4610 INTERLAKE AVE N	2005	Non Contributing	No Style	None	Domestic - Multi Family
508	4614 INTERLAKE AVE N	2005	Non Contributing	No Style	None	Domestic - Multi Family
509	4706 INTERLAKE AVE N	1924	Contributing	Colonial Revival	None	Domestic - Single Family
510	4712 INTERLAKE AVE N	2000	Non Contributing	No Style	None	Domestic - Multi Family

WALLINGFORD-MERIDIAN STREETCAR HISTORIC DISTRICT

Name of Property

KING COUNTY, WA

No.	Full Address	Year Built (ca.)	Status	Style	Secondary Building	Classification
511	4716 INTERLAKE AVE N	2000	Non Contributing	No Style	None	Domestic - Multi Family
512	4802 INTERLAKE AVE N	1906	Contributing	Craftsman	None	Domestic - Single Family
513	4808 INTERLAKE AVE N	1952	Non Contributing	Modern	None	Domestic - Multi Family
514	4509 LATONA AVE NE	1920	Contributing	Colonial Revival	None	Domestic - Multi Family
515	4514 LATONA AVE NE	1916	Contributing	Colonial Revival	None	Domestic - Single Family
516	4515 LATONA AVE NE	1922	Contributing	Classical Revival	None	Domestic - Single Family
517	4516 LATONA AVE NE	1916	Contributing	Colonial Revival	Contributing	Domestic - Single Family
518	4517 LATONA AVE NE	1925	Contributing	Craftsman	None	Domestic - Single Family
519	4520 LATONA AVE NE	1916	Contributing	Colonial Revival	Contributing	Domestic - Single Family
520	4521 LATONA AVE NE	1922	Contributing	Colonial Revival	Contributing	Domestic - Single Family
521	4524 LATONA AVE NE	1912	Contributing	Dutch Colonial Revival	Contributing	Domestic - Single Family
522	4525 LATONA AVE NE	1922	Contributing	Colonial Revival	None	Domestic - Single Family
523	4530 LATONA AVE NE	1915	Non Contributing	No Style	Non Contributing	Domestic - Single Family
524	4531 LATONA AVE NE	1909	Contributing	Classical Revival	Contributing	Domestic - Single Family
525	4532 LATONA AVE NE	1916	Contributing	Craftsman	Non Contributing	Domestic - Single Family
526	4533 LATONA AVE NE	1921	Contributing	Colonial Revival	None	Domestic - Single Family
527			Contributing	Craftsman	Contributing	Domestic - Single to Multi
528	4537 LATONA AVE NE	1921	Contributing	Colonial Revival	None	Domestic - Single Family
529	4540 LATONA AVE NE	1912	Contributing	Classical Revival	Contributing	Domestic - Single Family
530	4541 LATONA AVE NE	1921	Contributing	Colonial Revival	None	Domestic - Single Family
531	4544 LATONA AVE NE	1923	Contributing	Dutch Colonial Revival	Contributing	Domestic - Single Family
532	4545 LATONA AVE NE	1922	Contributing	Dutch Colonial Revival	Contributing	Domestic - Single Family
533	4549 LATONA AVE NE	1920	Contributing	Colonial Revival	None	Domestic - Single Family
534	4550 LATONA AVE NE	1912	Contributing	Craftsman	None	Domestic - Single Family
535	4553 LATONA AVE NE	1921	Contributing	Craftsman	None	Domestic - Single Family

WALLINGFORD-MERIDIAN STREETCAR HISTORIC DISTRICT

Name of Property

KING COUNTY, WA

No.	Full Address	Year Built (ca.)	Status	Style	Secondary Building	Classification
536	4554 LATONA AVE NE	1917	Contributing	Prairie	None	Domestic - Single to Multi
537	4557 LATONA AVE NE	1921	Contributing	Craftsman	None	Domestic - Single Family
538	4558 LATONA AVE NE	1921	Contributing	Colonial Revival	None	Domestic - Single Family
539	4700 LATONA AVE NE	1919	Contributing	Craftsman	Contributing	Domestic - Single Family
540	4701 LATONA AVE NE	1909	Contributing	Classical Revival	Contributing	Domestic - Single Family
541	4706 LATONA AVE NE	1911	Contributing	Colonial Revival	Contributing	Domestic - Single Family
542	4707 LATONA AVE NE	1912	Contributing	Classical Revival	Contributing	Domestic - Single Family
543	4710 LATONA AVE NE	1911	Contributing	Craftsman	None	Domestic - Single Family
544	4711 LATONA AVE NE	1909	Contributing	Craftsman	None	Domestic - Single Family
545	4714 LATONA AVE NE	1917	Contributing	Craftsman	None	Domestic - Single Family
546	4715 LATONA AVE NE	1910	Contributing	Craftsman	None	Domestic - Single Family
547	4718 LATONA AVE NE	1911	Contributing	Classical Revival	None	Domestic - Single Family
548	4719 LATONA AVE NE	2000	Non Contributing	No Style	None	Domestic - Single Family
549	4721 LATONA AVE NE	1901	Non Contributing	Craftsman	None	Domestic - Single Family
550	4722 LATONA AVE NE	1909	Contributing	Neo-Classical	Contributing	Domestic - Single Family
551	4725 LATONA AVE NE	1924	Non Contributing	No Style	None	Domestic - Single Family
552	4730 LATONA AVE NE	1908	Contributing	Craftsman	None	Domestic - Single Family
553	4731 LATONA AVE NE	1924	Contributing	Colonial Revival	Non Contributing	Domestic - Single Family
554	4734 LATONA AVE NE	1909	Contributing	Craftsman	None	Domestic - Single Family
555	4735 LATONA AVE NE	2001	Non Contributing	No Style	None	Domestic - Single Family
556	4736 LATONA AVE NE	1913	Contributing	Craftsman	None	Domestic - Single Family
557	4739 LATONA AVE NE	1909	Contributing	No Style	None	Domestic - Single Family
558	4740 LATONA AVE NE	1911	Contributing	No Style	None	Domestic - Single Family
559	4741 LATONA AVE NE	1908	Contributing	Craftsman	None	Domestic - Single Family
560	4744 LATONA AVE NE	1911	Non Contributing	No Style	None	Domestic - Single Family
561	4747 LATONA AVE NE	1912	Contributing	Craftsman	None	Domestic - Single Family

WALLINGFORD-MERIDIAN STREETCAR HISTORIC DISTRICT

Name of Property

KING COUNTY, WA

No.	Full Address	Year Built (ca.)	Status	Style	Secondary Building	Classification
562	4748 LATONA AVE NE	1946	Non Contributing	Minimal Traditional	None	Domestic - Single Family
563	4749 LATONA AVE NE	1924	Non Contributing	No Style	Non Contributing	Domestic - Single Family
564	4753 LATONA AVE NE	1926	Contributing	Tudor Revival	Contributing	Domestic - Single Family
565	4754 LATONA AVE NE	1921	Contributing	Prairie	None	Domestic - Single Family
566	4516 MERIDIAN AVE N	2013	Non Contributing	No Style	None	Domestic - Multi Family
567	4522 MERIDIAN AVE N	1970	Non Contributing	Modern	None	Domestic - Multi Family
568	4604 MERIDIAN AVE N	1906	Contributing	Classical Revival	None	Domestic - Single Family
569	4607 MERIDIAN AVE N	1919	Contributing	Craftsman	Contributing	Domestic - Single Family
570	4608 MERIDIAN AVE N	1911	Contributing	Dutch Colonial Revival	Non Contributing	Domestic - Single to Multi
571	4611 MERIDIAN AVE N	1919	Non Contributing	Dutch Colonial Revival	Non Contributing	Domestic - Single to Multi
572	4612 MERIDIAN AVE N	1909	Non Contributing	Craftsman	Non Contributing	Domestic - Single Family
573	4616 MERIDIAN AVE N	1911	Contributing	Craftsman	None	Domestic - Single Family
574	4617 MERIDIAN AVE N	1919	Contributing	Colonial Revival	Contributing	Domestic - Single Family
575	4703 MERIDIAN AVE N	1947	Non Contributing	Minimal Traditional	None	Domestic - Single Family
576	4709 MERIDIAN AVE N	1910	Contributing	Classical Revival	None	Domestic - Single Family
577	4711 MERIDIAN AVE N	1920	Contributing	Craftsman	None	Domestic - Single Family
578	4717 MERIDIAN AVE N	1920	Contributing	Colonial Revival	None	Domestic - Single Family
579	4809 MERIDIAN AVE N	1920	Contributing	Colonial Revival	None	Domestic - Single Family
580	4811 MERIDIAN AVE N	1906	Non Contributing	Classical Revival	None	Domestic - Single Family
581	4817 MERIDIAN AVE N	1906	Non Contributing	Craftsman	None	Domestic - Single Family
582	4907 MERIDIAN AVE N	1906	Non Contributing	No Style	None	Domestic - Single Family
583	4530A MERIDIAN AVE N	1985	Non Contributing	No Style	None	Domestic - Multi Family
584	4530B MERIDIAN AVE N	1985	Non Contributing	No Style	None	Domestic - Multi Family
585	4507 SUNNYSIDE AVE N	1991	Non Contributing	No Style	None	Domestic - Multi Family
586	4512 SUNNYSIDE AVE N	1962	Non Contributing	Modern	None	Domestic - Multi Family

WALLINGFORD-MERIDIAN STREETCAR HISTORIC DISTRICT

Name of Property

KING COUNTY, WA

No.	Full Address	Year Built (ca.)	Status	Style	Secondary Building	Classification
587	4516 SUNNYSIDE AVE N	1959	Non Contributing	Modern	None	Domestic - Multi Family
588	4520 SUNNYSIDE AVE N	1964	Non Contributing	Modern	None	Domestic - Multi Family
589	4523 SUNNYSIDE AVE N	1914	Contributing	Classical Revival	Contributing	Domestic - Single Family
590	4524 SUNNYSIDE AVE N	1914	Contributing	Craftsman	Non Contributing	Domestic - Single Family
591	4527 SUNNYSIDE AVE N	1907	Non Contributing	No Style	Non Contributing	Domestic - Single Family
592	4528 SUNNYSIDE AVE N	1914	Contributing	Craftsman	Contributing	Domestic - Single Family
593	4532 SUNNYSIDE AVE N	1909	Contributing	Queen Anne	Non Contributing	Domestic - Single Family
594	4533 SUNNYSIDE AVE N	1908	Contributing	Craftsman	Non Contributing	Domestic - Single Family
595	4600 SUNNYSIDE AVE N	1962	Non Contributing	Neo-Tudor	None	Religious Facility
596	4603 SUNNYSIDE AVE N	1918	Contributing	Craftsman	None	Domestic - Single Family
597	4607 SUNNYSIDE AVE N	1910	Contributing	Colonial Revival	None	Domestic - Single Family
598	4608 SUNNYSIDE AVE N	1911	Contributing	Classical Revival	None	Domestic - Single Family
599	4610 SUNNYSIDE AVE N	1910	Contributing	Classical Revival	None	Domestic - Single Family
600	4611 SUNNYSIDE AVE N	1911	Non Contributing	Craftsman	None	Domestic - Single Family
601	4614 SUNNYSIDE AVE N	1913	Contributing	Craftsman	Contributing	Domestic - Single Family
602	4617 SUNNYSIDE AVE N	1911	Contributing	Classical Revival	Contributing	Domestic - Single Family
603	4620 SUNNYSIDE AVE N	1922	Contributing	Dutch Colonial Revival	None	Domestic - Single Family
604	4624 SUNNYSIDE AVE N	1922	Contributing	Craftsman	None	Domestic - Single Family
605	4628 SUNNYSIDE AVE N	1922	Contributing	Craftsman	None	Domestic - Single Family
606	4632 SUNNYSIDE AVE N	1922	Contributing	Colonial Revival	Contributing	Domestic - Single Family
607	4636 SUNNYSIDE AVE N	1922	Non Contributing	No Style	None	Domestic - Single Family
608	4640 SUNNYSIDE AVE N	1922	Contributing	Craftsman	None	Domestic - Single Family
609	4644 SUNNYSIDE AVE N	1922	Non Contributing	No Style	None	Domestic - Single Family
610	4648 SUNNYSIDE AVE N	1922	Contributing	Craftsman	Non Contributing	Domestic - Single Family
611	4649 SUNNYSIDE AVE N	1906	NRHP Listed	Neo-Classical	NRHP Listed	Other
612	4652 SUNNYSIDE AVE N	1922	Contributing	Craftsman	None	Domestic - Single Family

WALLINGFORD-MERIDIAN STREETCAR HISTORIC DISTRICT

Name of Property

KING COUNTY, WA

No.	Full Address	Year Built (ca.)	Status	Style	Secondary Building	Classification
613	4656 SUNNYSIDE AVE N	1922	Contributing	Colonial Revival	None	Domestic - Single Family
614	4660 SUNNYSIDE AVE N	1922	Contributing	Colonial Revival	None	Domestic - Single Family
615	4664 SUNNYSIDE AVE N	1923	Contributing	Craftsman	None	Domestic - Single Family
616	4668 SUNNYSIDE AVE N	1923	Contributing	Craftsman	Contributing	Domestic - Single Family
617	4672 SUNNYSIDE AVE N	1921	Contributing	Dutch Colonial Revival	Contributing	Domestic - Single Family
618	4510 THACKERAY PL NE	1909	Non Contributing	No Style	None	Commercial
619	4511 THACKERAY PL NE	2009	Non Contributing	No Style	Non Contributing	Domestic - Single Family
620	4514 THACKERAY PL NE	1909	Non Contributing	Craftsman	None	Domestic - Single Family
621	4516 THACKERAY PL NE	1949	Non Contributing	Minimal Traditional	None	Domestic - Single Family
622	4517 THACKERAY PL NE	1923	Contributing	Craftsman	Contributing	Domestic - Single Family
623	4520 THACKERAY PL NE	1948	Non Contributing	Minimal Traditional	Non Contributing	Domestic - Single Family
624	4521 THACKERAY PL NE	1922	Contributing	Craftsman	None	Domestic - Single Family
625	4525 THACKERAY PL NE	1913	Contributing	Colonial Revival	Contributing	Domestic - Single Family
626	4526 THACKERAY PL NE	1911	Non Contributing	No Style	Non Contributing	Domestic - Single Family
627	4529 THACKERAY PL NE	1911	Contributing	Classical Revival	None	Domestic - Single Family
628	4530 THACKERAY PL NE	1920	Contributing	Craftsman	None	Domestic - Single Family
629	4533 THACKERAY PL NE		Contributing	Revival	None	Domestic - Single Family
630	4534 THACKERAY PL NE	1909	Contributing	Classical Revival	None	Domestic - Single to Multi
631	4535 THACKERAY PL NE	1906	Contributing	Classical Revival	Contributing	Domestic - Single Family
632	4536 THACKERAY PL NE	1923	Contributing	Craftsman	None	Domestic - Single Family
633	4538 THACKERAY PL NE	1908	Contributing	Craftsman	Contributing	Domestic - Single Family
634	4541 THACKERAY PL NE	1924	Contributing	Craftsman	None	Domestic - Single Family
635	4545 THACKERAY PL NE	1906	Contributing	Craftsman	Contributing	Domestic - Single Family
636	4546 THACKERAY PL NE	1906	Non Contributing	Classical Revival	Non Contributing	Domestic - Single Family
637	4549 THACKERAY PL NE	1906	Contributing	Prairie	Non Contributing	Domestic - Single Family
638	4550 THACKERAY PL NE	1922	Contributing	Colonial Revival	None	Domestic - Single Family

WALLINGFORD-MERIDIAN STREETCAR HISTORIC DISTRICT

Name of Property

KING COUNTY, WA

No.	Full Address	Year Built (ca.)	Status	Style	Secondary Building	Classification
639	4553 THACKERAY PL NE	1919	Contributing	Craftsman	Contributing	Domestic - Single Family
640	4554 THACKERAY PL NE	1909	Contributing	Craftsman	Contributing	Domestic - Single to Multi
641	4558 THACKERAY PL NE	1909	Contributing	Craftsman	Contributing	Domestic - Single Family
642	4702 THACKERAY PL NE	1908	Contributing	Classical Revival	Contributing	Domestic - Single Family
643	4703 THACKERAY PL NE	1911	Contributing	Craftsman	Contributing	Domestic - Single Family
644	4704 THACKERAY PL NE	1911	Contributing	Classical Revival	None	Domestic - Single Family
645	4707 THACKERAY PL NE	1909	Contributing	Craftsman	None	Domestic - Single Family
646	4710 THACKERAY PL NE	1911	Contributing	Craftsman	Non Contributing	Domestic - Single Family
647	4711 THACKERAY PL NE	1912	Contributing	Craftsman	Contributing	Domestic - Single Family
648	4714 THACKERAY PL NE	1920	Non Contributing	Craftsman	None	Domestic - Single Family
649	4715 THACKERAY PL NE	1912	Contributing	Classical Revival	None	Domestic - Single Family
650	4718 THACKERAY PL NE	1920	Non Contributing	Craftsman	None	Domestic - Single Family
651	4719 THACKERAY PL NE	1909	Contributing	Craftsman	None	Domestic - Single Family
652	4723 THACKERAY PL NE	1912	Contributing	Classical Revival	None	Domestic - Single Family
653	4724 THACKERAY PL NE	1922	Contributing	Craftsman	Non Contributing	Domestic - Single Family
654	4726 THACKERAY PL NE	1920	Non Contributing	No Style	Non Contributing	Domestic - Single Family
655	4727 THACKERAY PL NE	1920	Contributing	Craftsman	None	Domestic - Single Family
656	4730 THACKERAY PL NE	1911	Contributing	Classical Revival	Non Contributing	Domestic - Single Family
657	4731 THACKERAY PL NE	1924	Non Contributing	Craftsman	Non Contributing	Domestic - Single Family
658	4734 THACKERAY PL NE	1909	Contributing	Craftsman	Non Contributing	Domestic - Single Family
659	4735 THACKERAY PL NE	1908	Contributing	No Style	Contributing	Domestic - Single Family
660	4739 THACKERAY PL NE	1914	Contributing	Craftsman	None	Domestic - Single Family
661	4741 THACKERAY PL NE	1911	Non Contributing	Craftsman	None	Domestic - Single Family
662	4742 THACKERAY PL NE	1917	Contributing	Dutch Colonial Revival	Non Contributing	Domestic - Single Family
663	4746 THACKERAY PL NE	1924	Contributing	No Style	Contributing	Domestic - Single Family
664	4747 THACKERAY PL NE	1921	Contributing	Colonial Revival	Contributing	Domestic - Single Family

WALLINGFORD-MERIDIAN STREETCAR HISTORIC DISTRICT

Name of Property

KING COUNTY, WA

No.	Full Address	Year Built (ca.)	Status	Style	Secondary Building	Classification
665	4749 THACKERAY PL NE	1908	Contributing	Craftsman	Non Contributing	Domestic - Single to Multi
666	4750 THACKERAY PL NE	1921	Non Contributing	Craftsman	Non Contributing	Domestic - Single Family
667	4752 THACKERAY PL NE	1916	Non Contributing	No Style	None	Domestic - Single Family
668	4755 THACKERAY PL NE	1909	Contributing	Classical Revival	Contributing	Domestic - Single Family
669	4757 THACKERAY PL NE	1909	Non Contributing	No Style	Non Contributing	Domestic - Single to Multi
670	4609 WALLINGFORD AVE N	1921	Contributing	Classical Revival	None	Domestic - Single Family
671	4610 WALLINGFORD AVE N	1916	Contributing	Craftsman	Contributing	Domestic - Single Family
672	4615 WALLINGFORD AVE N	1918	Contributing	Craftsman	Contributing	Domestic - Single Family
673	4618 WALLINGFORD AVE N	1921	Contributing	Tudor Revival	None	Domestic - Single Family
674	4700 WALLINGFORD AVE N	1917	Contributing	Prairie	None	Domestic - Single Family
675	4706 WALLINGFORD AVE N	1918	Non Contributing	No Style	Non Contributing	Domestic - Single Family
676	4710 WALLINGFORD AVE N	1920	Non Contributing	No Style	Non Contributing	Domestic - Single Family
677	4714 WALLINGFORD AVE N	1920	Contributing	Craftsman	Contributing	Domestic - Single Family
678	4718 WALLINGFORD AVE N	1923	Contributing	Colonial Revival	Contributing	Domestic - Single Family
679	4912 WALLINGFORD AVE N	1911	Contributing	Craftsman	Contributing	Domestic - Single Family
680	4915 WALLINGFORD AVE N	1916	Contributing	Craftsman	Contributing	Domestic - Single Family
681	4916 WALLINGFORD AVE N	1916	Non Contributing	Craftsman	Non Contributing	Domestic - Single Family
682	4917 WALLINGFORD AVE N	1916	Contributing	Craftsman	None	Domestic - Single Family
683	4515 WOODLAWN AVE N	1914	Contributing	Dutch Colonial Revival	Contributing	Domestic - Single Family
684	4602 WOODLAWN AVE N	1910	Contributing	Craftsman	None	Domestic - Single Family
685	4606 WOODLAWN AVE N	1910	Contributing	Craftsman	None	Domestic - Single Family
686	4607 WOODLAWN AVE N	1928	Contributing	Tudor Revival	None	Domestic - Single Family
687	4612 WOODLAWN AVE N	1918	Non Contributing	Craftsman	None	Domestic - Single Family
688	4613 WOODLAWN AVE N	1916	Contributing	Classical Revival	None	Domestic - Single Family
689	4616 WOODLAWN AVE N	1911	Contributing	Craftsman	Contributing	Domestic - Single Family
690	4802 WOODLAWN AVE N	1916	Contributing	Classical Revival	None	Domestic - Single Family

Name of Property

KING COUNTY, WA

OMB No. 1024-0018

County and State

No.	Full Address	Year Built (ca.)	Status	Style	Secondary Building	Classification
691	4806 WOODLAWN AVE N	1916	Contributing	Craftsman	None	Domestic - Single Family
692	4808 WOODLAWN AVE N	1916	Contributing	Craftsman	None	Domestic - Single Family
693	4903 WOODLAWN AVE N	1925	Contributing	Tudor Revival	None	Domestic - Single Family
694	4906 WOODLAWN AVE N	1910	Non Contributing	Minimal Traditional	Non Contributing	Domestic - Single Family
695	4907 WOODLAWN AVE N	1926	Contributing	Tudor Revival	None	Domestic - Single Family
696	4912 WOODLAWN AVE N	1906	Contributing	Classical Revival	None	Domestic - Single Family
697	4916 WOODLAWN AVE N	1906	Contributing	Craftsman	None	Domestic - Single to Multi

Property Descriptions 1ST AVENUE NE

4505 1ST AVE NE

Historic name: Unknown Secondary building: None

Year Built: ca. 1925 Style: Craftsman Status: Contributing Architect/Builder: Unknown/Unknown

Parcel: 510001610 Plat: BALTIMORE THE ADD,

block 10 lots 12-13-14

Description

Built ca. 1925 according to the King County Assessor, this 1 story Craftsman bungalow features a concrete foundation supporting the platform structure. Wood clapboards clad the building. The building features a front gable roof with broad eaves, brackets, and exposed rafter tails. Many of the original wood 1:1 windows are protected by storm windows. The bungalow features a basement level garage. Alterations include slight footprint changes, with intact cladding and windows.

Cultural Data

The first known occupant of the house was Endre Moe, according to the 1930 Census. They rented the house and worked as a painter/decorator. Then Henry Schmid occupied the house, according to the 1940. They rented the house and worked as a sheet metal laborer for an airplane company.

4511 1ST AVE NE

Historic name: Unknown Secondary building: None

Year Built: ca. 1912 Style: Craftsman Status: Contributing Architect/Builder: Unknown/Unknown

Parcel: 510001575 Plat: BALTIMORE THE ADD,

block 10 lots 10-11-12

Description

Built ca. 1912 according to the King County Assessor, this 1.5 story Craftsman style house features a concrete foundation supporting the platform structure. Shingles clads the building. The building features a cross gable roof with broad eaves, brackets, and exposed rafter tails. A full-width recessed porch with a curved header and low porch rail highlight the front elevation. The building retains its wood windows, notably a bank of multi-lite over one sashes in the gable end with curved upper corners. The original footprint, cladding, and windows remain intact.

Name of Property County and State

Cultural Data

The first known occupant of the house was William Woodbridge, who lived there with his wife, Emma Pearl, by 1922 according to the city directories. They previously rented at 4505 1st Avenue NE. By 1930, according to the Census, he owned the house and worked as an advertising manager for a trade journal. He and his family of 3 continued to live in the house in 1940, according to the Census, but Woodbridge worked as a traveling salesman at a shingle business.

4512 1ST AVE NE

Historic name: Keene, Ernest

Year Built: ca. 1912

Status: Non Contributing

OMB No. 1024-0018

KING COUNTY, WA

H., House

Secondary building: None

Style: Craftsman

Architect/Builder: Unknown/Unknown

Parcel: 8818400100

Plat: UNIVERSITY HILL TRS,

block 1 lots 19

Description

Built ca. 1912 according to occupancy at the address in the city directories, this 1.5 story Craftsman bungalow features a concrete foundation supporting the platform structure. Asphalt sheet siding clads the building. The building features a front gable roof with broad eaves and brackets. The original windows have been replaced with vinyl windows. Alterations include moderate footprint, extensive cladding, and moderate window changes.

Cultural Data

The first known occupant of the house was Ernest H. Keene and his wife, Lila, in 1912 in the city directory. The 1920 Census listed the Keenes in the house and the they owned the building. Keene had previously worked as a clerk, but was an assistant adjutant general for the U.S. Army by 1920. The 1930 and 1940 census records then listed Harry Yenne at the address and as the owner. He worked as a machinist for a lumber mill.

4515 1ST AVE NE

Historic name: Unknown Secondary building: None Year Built: ca. 1912 Style: Craftsman

Status: Non Contributing Architect/Builder: Unknown/Unknown

Parcel: 510001555

Plat: BALTIMORE THE ADD,

block 10 lots 9-10

Description

Built ca. 1912 according to the King County Assessor, this 1.5 story, Craftsman-style dwelling features a concrete foundation supporting the platform structure. Fiber cement board shingles and lap siding clad the building. The building features a side gable roof with a gabled dormer on the front elevation. The windows are wood, a mix of 1:1 and diamond pane over one sashes. The front porch has been infilled and a large shed roof dormer has been added above the porch and cutting into the main dormer. Alterations include extensive changes the main elevation, along with extensive cladding and slight window changes.

Cultural Data

The first known occupant of the house was Charles V. Martin according to the 1920 Census. He rented the building and was self-employed in real estate. The 1930 Census listed Vingenyo Ramaghi at the address; he was an Italian immigrant who immigrated in 1906. He worked as a sewer worker for a contractor.

4516 1ST AVE NE

Historic name: Unknown Secondary building:

Contributing

Parcel: 8818400090

Year Built: ca. 1912

Style: Classical Revival

Status: Contributing Architect/Builder: Unknown/Unknown

Plat: UNIVERSITY HILL TRS,

block 1 lots 17-18

Description

Built ca. 1912 according to the King County Assessor, this 1 story Classical Revival bungalow features a concrete

WALLINGFORD-MERIDIAN STREETCAR HISTORIC DISTRICT

Name of Property

KING COUNTY, WA

OMB No. 1024-0018

County and State

foundation supporting the platform structure. Asbestos shingles clads the building. The building features a hip roof. A recessed corner front porch has a square post on a square pier. A projecting corner window marks the other front corner. Windows are wood, 1:1 sash. Alterations include extensive cladding changes. The original footprint and windows remain intact.

Cultural Data

The first known occupant of the house, according to the 1920 Census, was William D. Young, who rented the building. He worked as a teacher for a public school. The 1930 Census then listed Gus Kurtz at the address with his family; he owned the house. He worked as a mechanic for a laundry then on automobiles. He lived there until at least 1940, according to census records.

4519 1ST AVE NE

Historic name: Unknown Year Built: ca. 1908 Status: Contributing Secondary building: None Style: Craftsman Architect/Builder: Unknown/Unknown

Parcel: 510001530 Plat: BALTIMORE THE ADD,

block 10 lots 7-9

Description

Built ca. 1908 according to the King County Assessor, this 1.5 story Craftsman style single family residence features a concrete foundation supporting the platform structure. Horizontal board clads the building. The building features a cross gable roof with broad eaves and brackets. The windows are wood and are a mix of multi-lite over one sash and multiple-lite fixed sash. A full-width recessed porch with paired pillars on short piers dominates the front elevation. A small basement level garage is present below the porch. The original cladding and windows are intact.

Cultural Data

The first known occupant of the house was John T. McCready and family, according to the 1920 Census. They rented the building and McCready was a retired. The 1930 Census listed Bengt Peterson at the address with his family. He owned the house and was a Swedish immigrant who immigrated in 1893. Peterson worked as a stationary engineer for a public school. The 1940 Census then listed Sam Peterson and family at the address. They owned the house. Peterson was born in Sweden and worked as an engineer for the City of Seattle.

4521 1ST AVE NE

Historic name: Unknown Year Built: ca. 1911 Status: Contributing Secondary building: None Style: Craftsman Architect/Builder: Unknown/Unknown

Parcel: 510001505 Plat: BALTIMORE THE ADD,

block 10 lots 6-7

Description

Built ca. 1911 according to the King County Assessor, this 1.5 story Craftsman style single family residence features a concrete foundation supporting the platform structure. Lap siding and raked shingles clads the building. The building features a side gable roof with a centered gable dormer. The house features a full-width recessed front porch with square supporting pillars. Some of original windows have been replaced with vinyl. Alterations include slight cladding and moderate window changes.

Cultural Data

The first known occupant of the house was Carol Beery according to the 1920 Census. She rented the building and worked as a music teacher. The 1920 Census then listed Louis F. Murdock at the address, who owned the building. He worked as a salesman for a Kodaks. The 1930 Census listed William Sloan and family at the house; he owned the house. The 1940 Census listed Dana Sloan at the house. They owned the house and worked as a repair for a furniture company.

4526 1ST AVE NE

Historic name: Stroud, Inez L., Year Built: ca. 1914 Status: Non Contributing

House

Name of Property County and State

Secondary building: Non

Contributing

Style: No Style

Architect/Builder: Unknown/Unknown OMB No. 1024-0018

KING COUNTY, WA

Parcel: 8818400080 Plat: UNIVERSITY HILL TRS.

block 1 lots 16-17

Description

Built ca. 1914 according to the King County Assessor, this 2-story, multi-family residence features a concrete foundation supporting the platform structure. Vinyl clads the building and obscures many original architectural details. The building features a side gable roof with boxed eaves, eave returns, and a large shed roof dormer. Windows are primarily wood, 1:1 sash. The front porch is recessed and partially enclosed with aluminum sliders. Alterations extensive cladding and moderate window changes.

Cultural Data

The first known occupant of the house was Inez L. Stroud in 1916 according to the city directory. The 1920 Census listed Inez at the house and as the owner. Inez worked as a book keeper but in 1920 was unemployed. The 1930 Census listed George Small at the house. He rented the house and worked as a salesman for a food products. The 1940 Census listed Eda Theurer at the address. Eda owned the house and worked in a millinery shop.\

4527 1ST AVE NE

Historic name: Starr, Richard,

Year Built: 1922

Status: Contributing

House

Secondary building: None

Style: Dutch Colonial Revival

Architect/Builder: Unknown/Unknown

Parcel: 510001490

Plat: BALTIMORE THE ADD.

block 10 lots 4-5

Description

Built 1922 according to the King County property card, this 2-story Dutch Colonial Revival style single family house features a concrete foundation supporting the platform structure. Wood lap siding clads the building. The building features a side clipped gable with a large low-pitch gable roof dormer and eave returns. A centered gable roof porch with an arched ceiling, eave returns, slender posts marks the entrance. Windows are multi-lite over one wood sash or 1:1 wood sash. The house appears to have been a Colonial Revival bungalow originally with an addition added, but the scale aligns with neighboring buildings and the original building is visible. A basement level garage has been remodeled for living space and the garage door removed.

Cultural Data

The first known occupant of the house was Richard Starr in 1926, according to the city directory. The 1930 Census listed Richard Starr at the address and as the owner. Richard worked as an assistant general agent for a steam railroad. Richard continued to live in the house until at least 1940.

4528 1ST AVE NE

Historic name: Dobler, Daniel

and Lillian. House

Secondary building:

Contributing

Style: Craftsman

Year Built: ca. 1914

Status: Contributing

Architect/Builder: Unknown/Unknown

Parcel: 8818400075 Plat: UNIVERSITY HILL TRS,

block 1 lot 15

Description

Built ca. 1914 according to the King County Assessor, this 1.5 story Craftsman style bungalow features a concrete foundation supporting the platform structure. Asbestos clads the building. The building features a side gable roof with brackets, rafter tails, and decorative bargeboards. A large clinker brick chimney is present on the main elevation. Windows are multi-lite over one and 1:1 wood sash. A partial-width porch has been enclosed. The building has been converted from single-family use to multi-family use. Alterations include extensive cladding and slight window changes. A small garage is set at the back of the lot.

Name of Property County and State

Cultural Data

The 1920 Census listed Daniel and Lillian Dobler at the house. They owned the house and Daniel worked as a marine engineer. The 1930 Census then listed Edwin Bussey at the house. Edwin owned the house and worked as a watchman for a department store. Edwin continued to live in the house until at least 1940.

4529 1ST AVE NE

Historic name: Unknown Year Built: ca. 1910 **Status: Non Contributing**

Secondary building: None Style: No Style Architect/Builder: Unknown/Unknown

Parcel: 510001460 Plat: BALTIMORE THE ADD.

block 10 lots 2-3

Description

Built ca. 1910 according to the King County Assessor, this 1.5 story, single family dwelling features a concrete foundation supporting the platform structure. Wood shingles and fiber cement horizontal boards clad the house. The building features a side gable roof with a gabled dormer addition. Windows are vinvl horizontal sliders and 1:1 sash. A basement level garage is present on the main elevation. The dormer addition and cladding and window alterations obscure the building's original appearance.

Cultural Data

The first known occupant of the house was William B. Dyer according to the 1920 Census. owned the building and worked as a manager. The next known occupant, according to the 1940 Census, was Robert Richardson. Robert rented the house and worked as a clerk for the Works Progress Administration.

Status: Contributing

4532 1ST AVE NE

Year Built: ca. 1915 Historic name: Lewis, Andrew

and Louise, House

Secondary building: None Style: Craftsman Architect/Builder:

Unknown/Pearl E. Wentworth

Parcel: 8818400070 Plat: UNIVERSITY HILL TRS,

block 1 lot 14

Description

Built ca. 1915 according to the King County Assessor, this 1 story Craftsman bungalow features a concrete foundation supporting the platform structure. Coursed wood shingles clads the building. The building features a cross gable roof with broad eaves, bargeboards, and large knee braces. Windows are wood multi-lite over one sash. A large clinker brick chimney dominates the main elevation.

The house's exterior is highly intact remain intact.

Cultural Data

The first known occupants of the house were Andrew and Louise Lewis in 1916 according to the city directories. The 1920 Census listed Andrew as the owner of the house and that he worked as a retail merchant for a lunchroom. The 1930 Census then listed Elizabeth Hemphill at the house. She owned the house and worked as a teacher for a public school. The 1940 Census listed Abbie Hemphill at the house, who owned the house.

4603 1ST AVE NE

Status: Contributing Historic name: Unknown Year Built: ca. 1906 Secondary building: None Architect/Builder: Style: Craftsman Unknown/Unknown

Parcel: 0510000065 Plat: BALTIMORE THE ADD.

block 1 lots 6-7-8

Description

Built ca. 1906 according to the King County Assessor, this 1.5 story Craftsman style house features a concrete foundation supporting the platform structure. Wood horizontal boards clad the building. The building features a cross gable roof with

OMB No. 1024-0018

WALLINGFORD-MERIDIAN STREETCAR HISTORIC DISTRICT

Name of Property

KING COUNTY, WA

OMB No. 1024-0018

County and State

broad eaves, bargeboards, and decorative brackets. A large clinker brick chimney dominates one wall. A full-width porch features paired posts on short piers. Windows are aluminum sash. Alterations include slight cladding and extensive window changes. The building has been converted from single-family use to multi-family use. A permit from 2009 shows repair and replacement to existing front porch. The clinker brick previously extended below the porch and formed the porch supports and was replaced at that time.

Cultural Data

The 1920 Census listed Clarence Denning at the house. Clarence owned the building and worked as a manager for a rubber company. The 1940 Census listed Robert McLeod at the house. Robert owned the house and worked as an inventory clerk at a steamship company.

4607 1ST AVE NE

Historic name: Crow, Warder,

House

Secondary building: None

Style: Craftsman

Year Built: ca. 1910

Architect/Builder: Unknown/Unknown

Status: Contributing

Parcel: 510000040 Plat: BALTIMORE THE ADD,

block 1 lots 5-6

Description

Built ca. 1910 according to the King County Assessor, this 1 story Craftsman bungalow features a concrete foundation supporting the platform structure. Coursed wood shingles clad the building. The building features a front gable roof with broad eaves. A partial-width porch is enclosed. A basement level garage is present on the main elevation. Windows are wood and a mix of 1:1, multi-lite over one, and multi-lite sash.

Cultural Data

The 1910 Census listed Warder Crow at the house and Warder owned the building. He worked as a contractor for a building company. The 1920 Census listed Egil Stribold at the house. They owned the building. Egil was born in Norway and immigrated in 1881. Egil worked as an engineer for a railroad. The 1930 Census listed John Forhan at the house. John owned the house and worked as an office manager for a meat packing company. The 1940 Census listed James Bell at the house. James rented the house and was born in Scotland. James worked as a traveling salesman for a wholesale hardware company.

4608 1ST AVE NE

Historic name: Unknown Secondary building: None

Year Built: ca. 1911 Style: No Style Status: Contributing Architect/Builder: Unknown/Unknown

Parcel: 8818400815 Plat: UNIVERSITY HILL TRS,

block 6 lot 38

Description

Built ca. 1911 according to the King County Assessor, this 1 story, single family dwelling features a concrete foundation supporting the platform structure. Combed cedar shakes clad the building. The building features a front gable roof with flush eaves and an enclosed front porch. Windows are vinyl fixed and 1:1 sash. The building's form remains intact, but its original Craftsman style with clapboards, broad eave overhangs, shingles in the gable ends, and brackets have all been removed. However, the house's alterations appear to date from the period of significance as it has elements of the Minimal Traditional style popular during the 1930s.

Cultural Data

The first known occupant of the house according to the 1920 Census was Charles Sherman. He rented the building and worked as a manager for a milling company. The 1930 Census listed Martin Gross at the house. Martin owned the house and worked as a locksmith for a lock repair shop. The 1940 Census listed Dennis Nadeau at the house. Dennis rented the house and worked as a shingle weaver for a lumber mill.

Name of Property County and State

4611 1ST AVE NE

Historic name: Van Houten,

William, House

Secondary building: Non

Contributing

Parcel: 510000025

Year Built: ca. 1916

Status: Non Contributing

OMB No. 1024-0018

KING COUNTY, WA

Architect/Builder: Unknown/Unknown

Plat: BALTIMORE THE ADD,

block 1 lots 3-4-5

Style: No Style

Description

Built ca. 1916 according to the King County Assessor, this 1 story bungalow features a concrete foundation supporting the platform structure. Asbestos clads the building. The building features a hip roof with boxed eaves. The windows are vinyl 1:1 and fixed sash. A shed roof porch has been enclosed. Alterations include extensive cladding and moderate window changes and the house's original style has been obscured.

Cultural Data

The first known occupant of the house was William Van Houten in 1919 according to the city directory. The 1920 Census listed William at the house and that he owned the building. William worked as an express with their own business. The 1930 Census listed Alfred Blythe at the house and as the owner. Alfred was born in England and immigrated in 1927. He worked as a brick layer. The 1940 Census listed Walter Morgan at the house. Walter owned the house and worked as mechanical labor for the State of Washington.

4614 1ST AVE NE

Historic name: Unknown

Secondary building:

Contributing Parcel: 8818400810 Year Built: ca. 1912 Style: Craftsman

Plat: UNIVERSITY HILL TRS,

block 6 lot 37

Status: Non Contributing

Architect/Builder: Unknown/Unknown

Description

Built ca. 1912 according to the King County Assessor, this 1 story bungalow features a concrete foundation supporting the platform structure. Asbestos clads the building. The building features a front gable roof with exposed rafter tails and brackets. A partial-width front porch has been enclosed. Windows are primarily wood 1:1 and fixed sash. However, many are replacements as a historic photo shows distinctive diamond pane windows. The new cladding obscures the original clapboard and shingle siding, the original window trim, and the original Craftsman design.

Cultural Data

The first known occupant of the house according to the 1920 Census was Frank Housinger. He owned the building and worked as a clerk for an automobile company. The 1930 Census listed G. G. Gross at the house. He owned the house and worked as a salesman for a men's clothing. The 1940 Census listed Gale Gross at the house (likely G. G. Gross from 1930 or a relative). Gale owned the house and worked as a janitor at a public school.

4618 1ST AVE NE

Historic name: Slye, Harry A.,

Year Built: ca. 1914

Status: Non Contributing

House

Secondary building: None

Style: No Style

Architect/Builder: Unknown/Unknown

Parcel: 8818400805 Plat: UNIVERSITY HILL TRS,

block 6 lot 36

Description

Built ca. 1914 according to the King County Assessor, this 1.5 story bungalow features a concrete foundation supporting the platform structure. Vinyl clads the building. The building features a side gable roof with a shed room dormer. A fullwidth front porch is recessed and supported by classical columns on a porch wall. The classical columns appear to be an alteration. The windows are vinyl sash. Alterations include extensive cladding, moderate window, and moderate porch changes.

Name of Property County and State

Cultural Data

The first known occupant of the house was Harry A. Slye in 1917 according to the city directory. The 1920, 1930, and 1940 Census records listed Harry at the house and as its owner. Harry worked as a laborer for a boiler worker, then as a sheet metal worker for an iron works, and later a boiler maker at a steel metal company. He continued to live in the house until 1940.

4622 1ST AVE NE

Historic name: Unknown Secondary building:

Contributing

Parcel: 8818400800

Year Built: ca. 1921 Style: Craftsman

Status: Contributing Architect/Builder: Unknown/Unknown

OMB No. 1024-0018

KING COUNTY, WA

Plat: UNIVERSITY HILL TRS,

block 6 lot 35

Description

Built ca. 1921 according to the King County Assessor, this 1.5 story bungalow features a concrete foundation supporting the platform structure. Wood clapboards clad the building. The building features a side gable roof with bargeboards, brackets, and a shed roof dormer. A partial-width gabled porch features pillars on a low porch wall. A brick chimney is on a side elevation. Windows are wood multi-lite and 1:1 sash. A small garage is present at the back of the lot.

Cultural Data

The first known occupant of the house, according to the 1930 Census, was William Yardy who owned the house. William was born in England and immigrated in 1911. He worked as a mechanic for autos. He continued to live in the house until 1940.

4623 1ST AVE NE

Year Built: ca. 1914 Historic name: Unknown Secondary building: None

Style: Craftsman

Status: Contributing Architect/Builder: Unknown/Unknown

Plat: SMITHS UNIVERSITY Parcel: 7834800155

ADD, block 1 lots 15-16

Description

Built ca. 1914 according to the King County Assessor, this 1 story Craftsman style single family dwelling features a concrete foundation supporting the platform structure. Wood lap siding and combed shingles clads the building. The building features a paired front gable roof—the house faces the alley, not the street. Brackets and open eaves highlight the roof. Windows are vinyl sash. A basement level garage is present on the side of house. The front porch is partial width, at a corner, and recessed.

Cultural Data

The first known occupant of the house, according to the 1920 Census, was Calvin Smith. They rented the building and worked as a manager for a wood manufacturer. The 1930 Census listed Ida Stelter at the house. She owned the house and worked as a practical nurse for a private family. The 1940 Census listed Russel Leach at the house. Russel rented the house andworked as a traveling salesman for a match company.

4626 1ST AVE NE

Historic name: Harris,

Fletcher and Bessie. House

Secondary building: None Style: Tudor Revival **Status: Contributing** Architect/Builder:

Unknown/Unknown

Parcel: 8818400795 Plat: UNIVERSITY HILL TRS.

block 6 lot 34

Year Built: ca. 1928

Description

Built ca. 1928 according to the King County Assessor, this 1.5 story Tudor Revival single family dwelling features a concrete foundation supporting the platform structure. Vinyl clads the building. The building features a cross gable roof

Name of Property

KING COUNTY, WA

OMB No. 1024-0018

County and State

with minimal eaves. Windows are wood with diamond pane leaded glass on the main elevation; windows are a mix of casement and 1:1 sash. The front porch is recessed under a curved roof slope with arched cutouts. A basement level garage is present on the main elevation.

Cultural Data

The first known occupants of the house were Fletcher and Bessie Harris according to the 1930 Census. They owned the house and Fletcher worked as a salesman at a wholesale grocery. The lived in the house until at least 1940.

4627 1ST AVE NE

Historic name: Unknown Year Built: ca. 1909 Status: Contributing Secondary building: None Style: Craftsman Architect/Builder: Unknown/Unknown

Parcel: 7834800145 Plat: SMITHS UNIVERSITY

ADD, block 1 lot 14

Description

Built ca. 1909 according to the King County Assessor, this 1 story Craftsman bungalow features a concrete foundation supporting the platform structure. Coursed wood shingles clad the building. The building features a hip roof with broad eaves, bargeboards, brackets, and exposed rafter tails. The front porch is full width and recessed, but highlighted by an additional centered gabled roof. Wide concrete steps with brick check walls lead to the porch. Windows are wood, multilite over one sash. A basement level garage is present on the main elevation.

Cultural Data

The first known occupant of the house, according to the 1910 Census, was Albert Skanky. He owned the building and worked as an advertising manager for a dry goods store. The 1920, 19303, and 1940 Census records listed Jacob Cordray at the address. They owned the building and worked as a longshoreman at the waterfront.

4630 1ST AVE NE

Historic name: Warren, Frank

H., House

Secondary building: None

Year Built: ca. 1928 Style: Tudor Revival Status: Contributing

Architect/Builder: Unknown/Unknown

Parcel: 8818400790 PI

Plat: UNIVERSITY HILL TRS,

block 6 lot 33

Description

Built ca. 1928 according to the King County Assessor, this 1.5 story Tudor Revival/Tudor Composite style single family building features a concrete foundation supporting the platform structure. Combed cedar shingles and stucco clad the building. The building features a cross gable roof with minimal eaves and eave returns. Windows are vinyl, a mix of casement and 1:1 sash. A small, centered, front porch is highlighted by a steeply pitched roof and flat arch cutouts. Concrete steps and a curved cheek wall lead up to the front door. The house has a brick chimney.

Cultural Data

The 1930 and 1940 Census records listed Frank H. Warren Jr. at the house. He owned the house and worked as a salesman for a dye works.

4631 1ST AVE NE

Historic name: Haines, Roy T.,

Year Built: ca. 1910

Status: Contributing

House

Secondary building: None Style: Craftsman

Architect/Builder: Unknown/Unknown

Parcel: 7834800135

Plat: SMITHS UNIVERSITY

ADD, block 1 lot 13

Description

Built ca. 1910 according to the King County Assessor, this 1 story bungalow features a concrete foundation supporting the

WALLINGFORD-MERIDIAN STREETCAR HISTORIC DISTRICT

Name of Property

KING COUNTY, WA

OMB No. 1024-0018

County and State

platform structure. Wood clapboards clad the building. The building features a hip roof with broad eaves and exposed rafter tails. A partial-width gabled front porch features bargeboards, brackets, and is supported by slim posts on a low porch wall. Windows are wood, multi-lite over one sash. A corner oriel window projects slightly on the main elevation.

Cultural Data

The first known occupant of the house was Roy T. Haines, according to the 1918 city directory. The 1920 Census lists Roy as the owner of the building. Roy worked as a real estate with their own office. The 1940 Census listed Abbie Rogers at the house.

4632 1ST AVE NE

Historic name: Unknown Secondary building: None

Year Built: ca. 1909 Style: Craftsman Status: Contributing Architect/Builder: Unknown/Unknown

Parcel: 8818400785

Plat: UNIVERSITY HILL TRS,

block 6 lot 32

Description

Built ca. 1909 according to the King County Assessor, this 1 story Craftsman bungalow is clad in wood clapboards and shingles. The building features a front gable roof with broad eaves, brackets, and bargeboards. Windows are wood and aluminum. A partial-width porch features a gabled roof with eave returns and a curved porch ceiling. Slim posts on a low porch wall support the porch. The front window is an oriel window supported by brackets.

Cultural Data

The first known occupant of the house, according to the 1920 Census, was William C. Clark. They rented the building and worked as a clerk for a furniture store. The 1930 Census then listed Henry Lesher at the house. They owned the house until at least 1940. Henry worked as an engineer electrical for an electric company and later a gas manufacturer.

4635 1ST AVE NE

Historic name: Unknown Secondary building: None

Year Built: ca. 1910 Style: Craftsman Status: Contributing Architect/Builder: Unknown/Unknown

Parcel: 7834800125

Plat: SMITHS UNIVERSITY ADD, block 1 lot 12

Description

Built ca. 1910 according to the King County Assessor, this 1 story bungalow features a concrete foundation supporting the platform structure. Combed shingles clad the building with brick veneer below the windows and at the porch walls. The building features a clipped side gable roof with bargeboards, brackets, and exposed rafter tails. Windows are wood, multilite over one sash or multi-lite casements. A corner front porch has a clipped gable roof with grouped posts on brick piers.

Cultural Data

The first known occupant of the house, according to the 1920 Census, was Roy Moses. He owned the building and worked as an engineer for a steel works. The 1930 Census then listed Harold Moritz at the house as a renter. He worked as a teacher at a university. The 1940 Census listed John Gelbor at the address. He owned the house and was born in Russia.

4638 1ST AVE NE

Historic name: Unknown Secondary building: Non

Contributing

Parcel: 8818400780

Year Built: ca. 1922 Style: No Style

Status: Non Contributing Architect/Builder: Unknown/Unknown

Plat: UNIVERSITY HILL TRS,

block 6 lot 31

Description

Built ca. 1922 according to the King County Assessor, this 2-story, single family dwelling features a concrete foundation supporting the platform structure. Horizontal boards clad the building. The building features a front gable roof. Windows

Name of Property

KING COUNTY, WA

OMB No. 1024-0018

County and State

are replacement vinyl with faux muntins. The partial-width front porch has been enclosed and has flat roof with a railing. The building has a brick chimney.

Cultural Data

The first known occupant of the house, according to the 1930 Census, was Edwin Hall. He rented the house. He was born in Wales and immigrated in 1871. Edwin worked as a gardener. The 1940 Census then listed John Michalson at the house. They owned the house. John was born in Norway and worked as a carpenter in building construction.

4639 1ST AVE NE

Historic name: Peabody,

Secondary building: None

Year Built: ca. 1908

Status: Non Contributing

Albert G., House

Style: No Style

Architect/Builder: Unknown/Unknown

Parcel: 7834800120

Plat: SMITHS UNIVERSITY

ADD, block 1 lot 11

Description

Built ca. 1908 according to the King County Assessor, this 1 story Craftsman bungalow features a concrete foundation supporting the platform structure. Aluminum siding clads the building. The building features a hip roof with broad eaves, bargeboards, and rafter tails. Windows are aluminum horizontal sliders and fixed sash. The new windows and cladding obscure much of the building's original craftsman detailing.

Cultural Data

The first known occupant of the house, according to the 1910 Census, was Albert G. Peabody. They owned the building and worked as a clerk for an electric supply company. The 1920 Census listed Ralph Nicholson at the house and as its owner. Ralph worked as a manager for a baking powder company. The 1930 and 1940 Census records listed Harrison Groat at the house and as its owner. Harrison worked as an exporter for a exporting company.

4642 1ST AVE NE

Historic name: Horne,

Year Built: ca. 1918

Status: Non Contributing

Charles, House Secondary building: None

Style: Craftsman

Architect/Builder: Unknown/Unknown

Parcel: 8818400775

Plat: UNIVERSITY HILL TRS,

block 6 lot 30

Description

Built ca. 1918 according to the King County Assessor, this 2-story Craftsman style single family building features a concrete foundation supporting the platform structure. Cement fiber board clads the building. The building features a front gable roof with small brackets. Windows are aluminum 2:1 sash. A partial-width front porch has a gable roof supported by square pillars. It appears the house was likely a bungalow originally but had a seamless second story added with craftsman detailing, along with a large second story rear addition.

Cultural Data

The 1920 Census listed Charles Horne at the house and as its owner. Charles was born in Canada and immigrated in 1915. He worked as a laborer for a box factory. The 1930 and 1940 Census listed Henry Barton at the house and as its owner. Henry was born in Ireland and immigrated in 1860. Henry was retired in 1930, but working as a bartender at a tayern in 1940.

4645 1ST AVE NE

Historic name: Unknown Secondary building: None

Year Built: ca. 1911 Style: Craftsman Status: Contributing Architect/Builder: Unknown/Unknown

Parcel: 7834800110

Plat: SMITHS UNIVERSITY ADD, block 1 lot 10

51

Name of Property County and State

Description

Built ca. 1911 according to the King County Assessor, this 1.5 story Craftsman bungalow features a concrete foundation supporting the platform structure. Cement fiber board clapboards and shingles clad the building. The building features a cross gable roof with broad eaves, large brackets, and bargeboards. Windows are wood, primarily multi-lite over one sash, with some 1:1 sash. A full-width, recessed front porch dominate the front elevation with square pillars on a sort porch wall. Although much of the cladding has been replaced the narrow reveal is compatible with the house's craftsman style.

Cultural Data

The first known occupant of the house, according to the 1920 Census, was John Shauerman. John owned the building and worked as an optician for a riggs company. The 1930 Census listed Henry W. Hyde at the house and as its owner. John worked as a book binder for a library. The 1940 Census listed W. G. Alexander at the house and as its owner. They worked as a dentist with their own practice.

4646 1ST AVE NE

Historic name: McDonald,

Lyman, House

Secondary building:

Contributing

Parcel: 8818400770

Year Built: ca. 1916

Style: Craftsman

Plat: UNIVERSITY HILL TRS.

block 6 lot 29

Description

Built ca. 1916 according to the King County Assessor, this 1 story Craftsman bungalow is clad in wood lap siding. The building features a front gable roof with bargeboards, brackets, and exposed rafter tails. Windows are wood, multi-lite over one sash. A centered, partial width front porch marks the entrance and has square pillars on a low porch wall. A stucco clad chimney is located on a side elevation. A small garage is located at the back of the parcel.

Cultural Data

The first known occupant of the house, according to the 1920 Census, was Lyman McDonald. They rented the building. Lyman worked as a retail merchant for a meat market. Lyman continued to rent the building according to the 1930 Census and then was listed as the owner in 1940 Census.

4647 1ST AVE NE

Parcel: 7834800100

Historic name: Unknown
Secondary building: None
Year Built: ca. 1912
Style: Craftsman

Plat: SMITHS LINIVERSIT

Status: Contributing Architect/Builder: Unknown/Unknown

Status: Contributing

Architect/Builder:

Unknown/Unknown

Plat: SMITHS UNIVERSITY

ADD, block 1 lot 9

Description

Built ca. 1912 according to the King County Assessor, this 1.5 story Craftsman style house a concrete foundation supporting the platform structure. Wood clapboards and shingles clad the building. The building features a side gable roof with a shed roof dormer. Broad eaves, bargeboards, brackets, and exposed rafter tails highlight the roof. Windows are a mix of wood fixed and wood multi-lite sash. A full-width porch is recessed underneath the main roofline and has square pillars on a low porch wall. A basement level garage is present on the main elevation.

Cultural Data

The first known occupant of the house, according to the 1920 Census, was Henry L. Peters. They owned the building. Henry worked as a printer for a printing job company. The 1930 Census listed Archibald Watson at the house and as a renter. He worked as a chief clerk at the US Postal Service. The 1940 Census listed Neil Nellis at the house and as a renter. They worked as a superintendent WPA for the government.

4650 1ST AVE NE

Historic name: Unknown Year Built: ca. 1915 Status: Contributing

OMB No. 1024-0018

Name of Property County and State

Secondary building: Non

Contributing

Style: Craftsman

Architect/Builder: Unknown/Unknown OMB No. 1024-0018

KING COUNTY, WA

Parcel: 8818400765

Plat: UNIVERSITY HILL TRS.

block 6 lot 28

Description

Built ca. 1915 according to the King County Assessor, this 1.5 story, Craftsman single family building features a concrete foundation supporting the platform structure. Vinyl clads the building. The building features a front gable roof with broad eaves and bargeboards. Shed roof dormers project from the roof slopes. Windows are wood, primarily fixed or 1:1 sash. A partial-width gabled front porch marks the entrance. Although the vinyl siding obscures some of the original craftsman details, the house still reads as a Craftsman style house.

Cultural Data

The first known occupant of the house, according to the 1920 Census, was Simon P. Kuhen. They owned the building and worked as a janitor for the schools. The 1930 Census listed Harry Barry at the house and as its owner. Harry worked as a custodian for a high school. The 1940 Census listed Anne Barry at the house and as its owner. Anne worked as a housekeeper.

4651 1ST AVE NE

Historic name: Unknown Secondary building: None Year Built: ca. 1909 Style: Craftsman

Status: Contributing Architect/Builder: Unknown/Unknown

Unknown/Unknown

Parcel: 7834800085

Plat: SMITHS UNIVERSITY

ADD, block 1 lot 8

Description

Built ca. 1909 according to the King County Assessor, this 1 story Craftsman bungalow features a concrete foundation supporting the platform structure. Wood clapboards clad the building. The building features a gable on hip roof with broad eaves, exposed rafter tails, and bargeboards. A recessed front porch is supported by a square pillar on a short porch wall. Windows are wood, multi-lite sash. A basement level garage is present on the front elevation.

Cultural Data

The first known occupant of the building, according to the 1910 Census, was Lawrence Jacobsen. They rented the building and worked as a passenger agent for a railroad. The 1920 Census listed William A. Foster at the house and as its owner. William worked as a railroad camp for a bridge work. The 1930 Census listed Raymond Paguette at the house and as a renter. Raymond worked as a mechanic for a telephone. The 1940 Census listed Della Coulter at the house and as its owner. Della worked as a boarding mother at a children's home.

4652 1ST AVE NE

Historic name: Bergren, Harold and Mabel, House

Secondary building: Contributing

Parcel: 8818400760

Year Built: ca. 1916

Status: Contributing Architect/Builder: Style: Craftsman

Plat: UNIVERSITY HILL TRS,

block 6 lot 27

Cultural Data

The first known occupants of the house were Harold E. and Mabel Bergren in 1916, according to the city directory. The 1920 Census the Bergrens at the house and as its owners. Harold worked as a manager for a fire insurance company. The 1930 and 1940 Census records listed Carl Gustafson at the house and as its owner. Carl was born in Sweden and immigrated in 1904. He worked as a policeman for the city.

Description

Built ca. 1916 according to the King County Assessor, this 1.5 story Craftsman style single family building features a concrete foundation supporting the platform structure. Aluminum clads the building. The building features a side gable roof with decorative bargeboards, brackets, and a centered gabled dormer. Windows are a mix of vinyl and wood sash. A partial-width, recessed front porch has a gable roof supported by tapered pillars on brick piers. A garage is present at the

WALLINGFORD-MERIDIAN STREETCAR HISTORIC DISTRICT

Name of Property County and State

rear of the lot.

4656 1ST AVE NE

Historic name: Unknown Secondary building: Non

Contributing

Parcel: 8818400751

Year Built: ca. 1930 **Style: Colonial Revival**

Plat: UNIVERSITY HILL TRS,

block 6 lots 25-26

Description

Built ca. 1930 according to the King County Assessor, this 1 story Colonial Revival bungalow features a concrete foundation supporting the platform structure. Coursed wood shingles the building. The building features a clipped gable roof with boxed eaves, eave returns, and rake boards. Windows are vinyl 1:1 sash. A clipped gable porch hood with pediment carried on curved brackets marks the front entrance.

Cultural Data

No data was found on this house in reconnaissance level research.

4657 1ST AVE NE

Historic name: Ross, Rex L.,

House

Secondary building:

Contributing

Parcel: 7834800080

Year Built: ca. 1909

Style: Craftsman

Plat: SMITHS UNIVERSITY

ADD, block 1 lot 7

Description

Built ca. 1909 according to the King County Assessor, this 1 story Craftsman bungalow features a concrete foundation supporting the platform structure. Asbestos shingles clad the building. The building features a pyramidal hip roof with broad eaves and exposed rafter tails. A gabled roof, partial width front porch features square posts on a low porch wall. Windows are wood, multi-lite over one sash.

Cultural Data

The first known occupant of the house, according to the 1910 Census, was Rex L. Ross. Rex owned the building and worked as a teacher for a business college. The 1920 Census listed Carl H. Bunch at the house and as its owner. Carl worked as a salesman for a rubber company. The 1930 Census listed King Hudson at the house and as a renter. King worked as a painter for an automobile shop. The 1940 Census listed Alex Alexander at the house and as its owner. Alex was born in Scotland and worked as a superintendent of garage at a service garage.

4659 1ST AVE NE

Historic name: Unknown Secondary building: Non

Contributing

Parcel: 7834800065

Year Built: ca. 1915 Style: Craftsman

Status: Contributing Architect/Builder: Unknown/Unknown

Plat: SMITHS UNIVERSITY ADD, block 1 lot 6

Description

Built ca. 1915 according to the King County Assessor, this 1 story Craftsman bungalow features a concrete foundation supporting the platform structure. Wood clapboards and coursed wood shingles clad the building. The building features a hip roof with open eaves and exposed rafter tails. A partial-width, gabled porch is supported by pillars on a low, shingleclad porch wall. Stepped check walls flank the stairs up tot eh porch. A clinker brick chimney is present. Windows are wood multi-lite sash.

Cultural Data

The first known occupant of the house, according to the 1920 Census, was Frank E. and Esther Watts. They owned the building and Frank worked as a painter for Standard Oil. The 1940 Census listed Charles Hardy at the house and as its

OMB No. 1024-0018

KING COUNTY, WA

Status: Contributing

Unknown/Unknown

Status: Contributing

Architect/Builder:

Unknown/Unknown

Architect/Builder:

WALLINGFORD-MERIDIAN STREETCAR HISTORIC DISTRICT

Name of Property County and State

owner. Charles worked as a lineman for City Light and Power.

4663 1ST AVE NE

Historic name: Thompson,

Year Built: ca. 1914

Status: Contributing

OMB No. 1024-0018

KING COUNTY, WA

Pleasant and Marcella, House Secondary building: None

Style: Craftsman

Architect/Builder: Unknown/Unknown

Parcel: 7834800060 Plat: SMITHS UNIVERSITY

ADD, block 1 lot 5

Description

Built ca. 1914 according to the King County Assessor, this 1.5 story Craftsman bungalow features a concrete foundation supporting the platform structure. Coursed wood shingles clad the building. The building features a side gable roof with open eaves, brackets, and exposed rafter tails. Windows are wood, multi-lite and 1:1 sash. A Craftsman style door is accessed via a small porch stoop. A basement level garage is present on the main elevation.

Cultural Data

The first known occupant of the house, according to the 1920 Census, was Pleasant H. and Marcella Thompson. They owned the building. Pleasant worked as a patrolman for City Police. The 1930 Census listed Richard Evans at the house and as a renter. Richard worked as an electrician for a repair shop. The Thompsons were back living in the house by 1940, according to the census, and they continued to own it. Thompson worked as a traveling salesman for a cracker company in 1940.

4664 1ST AVE NE

Historic name: Unknown Secondary building: None

Year Built: ca. 1930 Style: Classical Revival Status: Contributing Architect/Builder: Unknown/Unknown

Parcel: 8818400746

Plat: UNIVERSITY HILL TRS,

block 6 lots 24-25

Description

Built ca. 1930 according to the King County Assessor, this 1.5 story Classical Revival single family form house features a concrete foundation supporting the platform structure. Wood lap siding clads the building. The building features a cross gable roof with boxed eaves and eave returns. Windows are a mix of fixed and 1:1 wood sash. A partial width gabled porch with eave returns carried on pillars marks the entrance. The building is now used as a multiple family residence.

Cultural Data

No data was found on this house in reconnaissance level research.

4669 1ST AVE NE

Historic name: McCloy, Jay

Year Built: ca. 1909

Status: Contributing

W., House

Secondary building: None

Style: Craftsman

Architect/Builder: Unknown/Unknown

Parcel: 7834800050

Plat: SMITHS UNIVERSITY

ADD, block 1 lot 4

Description

Built ca. 1909 according to the King County Assessor, this 1.5 story Craftsman style single family building is clad in coursed wood shingles. The building features a front gable roof with broad eaves, bargeboards, exposed rafter tails, and large brackets. Windows are vinyl 1:1 sash. A gable roof partial-width porch is supported by square pillars on a low porch wall. A brick chimney is present.

Cultural Data

The first known occupant of the house, according to the 1910 Census, was Jay W. McCloy. They owned the building and Jay worked as an inspector for city utilities. Jay continued to live in the house until at least 1920 and worked as an

Name of Property County and State

adjuster in shipping.

4673 1ST AVE NE

Historic name: Garritt, Year Built: ca. 1909 Status: Contributing

William, House

Secondary building: None Style: Craftsman Architect/Builder: Unknown/Unknown

Parcel: 7834800040 Plat: SMITHS UNIVERSITY

ADD, block 1 lot 3

Description

Built ca. 1909 according to the King County Assessor, this 1 story Craftsman bungalow features a concrete foundation supporting the platform structure. Wood clapboards clad the building. The building features a hip roof with open eaves and exposed rafter tails. Windows are wood 1:1 sash and protected by storm windows. A gabled porch is supported by square pillars on a low porch wall with stepped check walls flanking the front steps. Brackets and bargeboards highlight the porch.

Cultural Data

The first known occupant and owner of the house, according to the 1910 Census, was William A. Garritt. William worked as a lineman for an electric supply company. The 1920 Census listed Macy M. Skinner at the house and as a renter. Macy worked as a teacher for a university. The 1930 Census listed Millard Thies at the house and as its owner. Millard worked as a barber for a barber shop. The 1940 Census listed Rayner Sundbuck at the house and as its owner. Rayner worked as a cook's helper at a hotel.

4675 1ST AVE NE

Historic name: Berger, John Year Built: ca. 1909 Status: Contributing

J.. House

Secondary building: None Style: Craftsman Architect/Builder: Unknown/Unknown

Parcel: 7834800015 Plat: SMITHS UNIVERSITY

ADD, block 1 lot 2

Description

Built ca. 1909 according to the King County Assessor, this 1 story Craftsman style bungalow features a concrete foundation supporting the platform structure. Wood clapboards and coursed wood shingles clad the building. The building features a front gable roof with broad eaves, bargeboards, and brackets. Windows are aluminum. It appears the house may have had a full-width front porch. There's a basement level garage. Despite these changes the house still reads as a Craftsman bungalow.

Cultural Data

The first known occupant and owner of the building, according to the 1910 Census, was John J. Berger. John worked as a printer for a printing office. The 1920 Census listed Ivan Killgore at the house and as its owner. Ivan worked as an optometrist at an optical company. The 1930 and 1940 Census records listed Edward Thies at the house and as its owner. Edward worked as a shipping clerk for a cigar store.

2ND AVENUE NE

4510 2ND AVE NE

Historic name: Dalton, William Year Built: ca. 1906 Status: Contributing

R and Helen, House

Secondary building: None Style: Dutch Colonial Revival Architect/Builder: Unknown/Unknown

Parcel: 8818400275 Plat: UNIVERSITY HILL TRS

2ND DIV, block 2 lot 29

OMB No. 1024-0018

Name of Property County and State

Description

Built ca. 1906 according to the King County Assessor, this 1.5 story Dutch Colonial Revival style single family building features a concrete foundation supporting the platform structure. Cement fiber board clads the building. The building features a front gambrel roof with boxed eaves and a pent roof between the first and second floors. Windows are wood, mostly 1:1 sash or multi-lite over one sash. Shed roof dormers projects from the roof slopes. A centered flat roof porch shelters the front door.

Cultural Data

The first known occupant of the house, according to the 1910 Census, was William R. and Helen Dalton. They owned the building and William. worked as a skin physician for a skin. The Daltons continued to occupy the house until at least 1940, although Helen was listed as the head of household in 1940.

4513 2ND AVE NE

Historic name: Harris, Harry, Year Built: ca. 1909 **Status: Contributing**

House

Style: Craftsman Secondary building: Non Architect/Builder: Unknown/Unknown

Contributing

Parcel: 8818400030 Plat: UNIVERSITY HILL TRS,

block 1 lot 6

Description

Built ca. 1909 according to the King County Assessor, this 1 story Craftsman bungalow features a concrete foundation supporting the platform structure. Cement fiber board clads the building. The building features a pyramidal hip roof with open eaves and rafter tails. Windows are vinyl. A recessed full-width porch is supported by cladding wrapped porch posts on a low porch wall.

Cultural Data

The first known occupant and owner of the house, according to the 1910 Census, was Harry Harris. Harry worked as a chauffeur for a private family. The 1920 Census listed Joseph A. Kennedy at the house and as a renter. The 1930 and 1940 Census records list Harry Harris back in the house, working as an automobile machinist.

4516 2ND AVE NE

Historic name: Unknown Year Built: ca. 1911 Status: Contributing Architect/Builder: Secondary building: None Style: Craftsman Unknown/Unknown

Parcel: 8818400270 Plat: UNIVERSITY HILL TRS.

block 2 lot 28

Description

Built ca. 1911 according to the King County Assessor, this 1.5 story Craftsman bungalow features a concrete foundation supporting the platform structure. Wood clapboards clad the building. The building features a front gable roof with open eaves, bargeboards, brackets, and rafter tails.. Windows are wood, mostly 1:1 sash. A partial width gabled front porch features square pillars on a low porch wall.

Cultural Data

The first known occupant of the house, according to the 1920 Census, was Nathan Fasten. They rented the building. Nathan was born in Austria and immigrated in 1890. Nathan worked as a professor for a university. The 1930 Census listed Walter Fairfax at the house and as a renter. Walter provided clerical work for an oil industry.

4517 2ND AVE NE

Historic name: Brown, Year Built: ca. 1909 Status: Contributing

George, House

Architect/Builder: Secondary building: None Style: Free Classic

OMB No. 1024-0018

Name of Property Count

County and State

KING COUNTY, WA

OMB No. 1024-0018

Unknown/Unknown

Parcel: 8818400035 Plat: UNIVERSITY HILL TRS,

block 1 lot 7

Description

Built ca. 1909 according to the King County Assessor, this 1.5 story Free Classic style single family building features a concrete foundation supporting the platform structure. Cement fiber board clads the building. The building features a cross gable roof with a pediment, boxed eaves, and diamond windows in the gable end. Wood windows, mostly diamond pane over one sash. There is a partial width recessed porch supported by a classical column. The porch originally was full width, but changed in the mid-1950s.

Cultural Data

The first known occupant of the house, according to the 1910 Census, was George Brown. George owned the building and worked as a secretary for an electric supply company. The 1920 Census listed Roscoe Holder at the house and as its owner. Roscoe worked as a clerk in shipyards. The 1920 Census listed William Haines at the house and as a renter. William worked as a laborer for a brick mason. The 1930 Census listed Roscoe Holder as living in the house again and continued to own it. He worked as a church custodian.

4520 2ND AVE NE

Historic name: Unknown Secondary building: Non

Contributing

Parcel: 8818400265

Year Built: ca. 1921 Style: Craftsman

Plat: UNIVERSITY HILL TRS.

block 2 lot 27

Status: Non Contributing Architect/Builder:

Unknown/Unknown

Description

Built ca. 1921 according to the King County Assessor, this 1.5 story Craftsman style single family building features a concrete foundation supporting the platform structure. Horizontal board clads the building. The building features a front gable roof with open eaves, rafter tails, bargeboards, and brackets. The windows are replacement vinyl and the new cladding is less detailed than the original shingles.

Cultural Data

The first known occupant of the house, according to the 1930 Census, was Charles E. Thomas. They rented the house and worked as a manager for a restaurant. The 1940 Census listed Thomas Norman Gee as at the house and a renter. Thomas worked as a marine engineer at a shipping.

4521 2ND AVE NE

Historic name: Unknown Secondary building: None

Year Built: ca. 1923 Style: Craftsman Status: Contributing Architect/Builder: Unknown/Unknown

Parcel: 8818400040 Plat: UNIVERSITY HILL TRS,

block 1 lot 8

Description

Built ca. 1923 according to the King County Assessor, this 1.5 story Craftsman style single family building features a concrete foundation supporting the platform structure. Wood shingles clad the building. The building features a side gable roof with a centered gable dormer, bargeboards, open eaves, and brackets. A partial width gabled front porch is supported by short tapered posts on tall brick piers. Windows are wood, multi-lite over one sash.

Cultural Data

The first known occupant and owner of the house, according to the 1930 Census, was James K. England. James worked as a mechanic for a steam railroad. James continued to live in the house until at least 1940.

4524 2ND AVE NE

Historic name: Zweifel, William, House

Year Built: 1920 Status: Contributing

58

Name of Property County and State

Secondary building: None Style: Craftsman Architect/Builder:

Unknown/Albert Hammarberg
Parcel: 8818400260 Plat: UNIVERSITY HILL TRS.

block 2 lot 26

Description

Built 1920 according to the King County historic property cards, this 1 story Craftsman bungalow features a concrete foundation supporting the platform structure. Wood shingles clad the building. The building features a cross gable roof with open eaves, brackets and bargeboards. Windows are wood sash. A partial-width gabled front porch features short tapered posts on tall brick piers. A basement level garage is present on the main elevation.

Cultural Data

The first known owner of the house was William Zweifel by 1924 according to property card records. The 1930 and 1940 Census records listed William Zweifel at the house. William worked as a rail superintendent in the dining car for a steam railroad.

4525 2ND AVE NE

Historic name: Unknown Year Built: 1921 Status: Non Contributing

Secondary building: Non Style: No Style Architect/Builder: Unknown/Unknown

Parcel: 8818400045 Plat: UNIVERSITY HILL TRS,

block 1 lot 9

Description

Built 1921 according to the King County Assessor, this 1.5 story, single family building features a concrete foundation supporting the platform structure. Cement fiber board clads the building. The building features a cross gable roof. The windows are vinyl. Although the building is compatible with nearby buildings, it was completely renovated in 2002 with all new materials and the house is much larger than the original Craftsman bungalow.

Cultural Data

The first known owner of the house was Johana McCabe by 1921 according to property card record. The 1930 Census listed Johana McCabe at the house. The 1940 Census listed Lucile McCade at the house and as its owner. Lucile worked as a high school teacher at a public school.

4527 2ND AVE NE

Historic name: Unknown
Secondary building:
Contributing
Style: Dutch Colonial Revival
Contributing
Style: Dutch Colonial Revival
Unknown/Unknown

Parcel: 8818400050 Plat: UNIVERSITY HILL TRS,

block 1 lot 10

Description

Built ca. 1922 according to the King County Assessor, this 1.5 story Dutch Colonial Revival style single family building features a brick foundation supporting the platform structure. Coursed wood shingles clad the building. The building features a front gambrel roof and pediment and shed roof dormers with eave returns. Windows are wood, 1:1 sash and multi-lite over one sash. A full-width front porch is supported by paired slim posts. House has a symmetrical main facade.

Cultural Data

The first known occupant of the building, according to the 1930 Census, was Gertrude Turner. She rented the house. The 1940 Census listed Frederick Braden at the house and as its renter. Frederick was born in England and worked as a salesman at a printer supply.

4528 2ND AVE NE

Historic name: Loomis, Year Built: 1920 Status: Contributing

Gertrude, House

Secondary building: None Style: Craftsman Architect/Builder:

OMB No. 1024-0018

WALLINGFORD-MERIDIAN STREETCAR HISTORIC DISTRICT

County and State

KING COUNTY, WA

OMB No. 1024-0018

Name of Property

Unknown/Albert Hammarberg

Parcel: 8818400255 Plat: UNIVERSITY HILL TRS,

block 2 lot 25

Description

Built ca. 1921 according to the King County Assessor, this 1 story bungalow features a concrete foundation supporting the platform structure. Wood clapboards clad the building. The building features a cross gable roof with open eaves and large brackets. Windows are wood. A full-width recessed porch is supported by short tapered posts on tall brick piers. A basement level garage is present on the main elevation.

Cultural Data

The first known owner of the house was Gertrude M. Loomis in 1925, according to the historic property card. The 1930 and 1940 Census records listed Hellena/Helen Loomis at the house and as its owner. Hellena was born in Germany and immigrated in 1872. Hellena worked as a ironer for a laundry.

4532 2ND AVE NE

Historic name: Doughterty,

Sadie, House

Year Built: 1908

Status: Contributing

Secondary building: None Style: Classical Revival

Architect/Builder: Unknown/Unknown

Parcel: 8818400250 Plat: UNIVERSITY HILL TRS,

block 2 lot 24

Description

Built in 1908 according to the King County Assessor, this 1 story Classical Revival bungalow features an unknown foundation supporting the platform structure. Wood clapboards clad building. The building features a pyramidal hip roof with broad eaves and a centered, partial-width hipped porch supported by square posts. The house features wood, 1:1 wood windows.

Cultural Data

The first known owner of the house was Mississippi-born H. M. Dalton according to the 1910 Census. Dalton worked as a lawyer with their own practice. Sadie E. Doughterty then owned the building by 1920 until at least 1930 according to the census records; she worked as a nurse for a general practice then a hospital. Michael Alwin, a baker, and his family of 33 rented the house by 1940..

4533 2ND AVE NE

Historic name: Murphy, Lee,

Year Built: ca. 1920

Status: Contributing

House

Secondary building:

Style: Craftsman Architect/Builder:

Contributing

Unknown/Unknown

Parcel: 8818400055

Plat: UNIVERSITY HILL TRS,

block 1 lot 11

Description

Built ca. 1920 according to the King County Assessor, this 1 story bungalow features a concrete foundation supporting the platform structure. Wood clapboards clad the building. The building features a side gable roof with wide eaves and brackets. A partial width gabled front porch has brick piers with wood tapered wood posts. Windows are wood sash, primarily multiple light over one. A small detached garage is located at the rear of the lot.

Cultural Data

The 1930 and 1940 Census records listed Lee/Levi E. Murphy as the owner of the house. He worked as a clerk for a steam railroad and later a purchasing agent at a coal mining company.

Name of Property County and State

4536 2ND AVE NE

Historic name: Finnegan, Year Built: ca. 1906 Status: Contributing

Frank, House

Secondary building: None Style: Classical Revival Architect/Builder: Unknown/Unknown

Parcel: 8818400245 Plat: UNIVERSITY HILL TRS,

block 2 lot 23

Description

Built ca. 1906 according to the King County Assessor, this 1 story Classical Revival bungalow features a concrete foundation supporting the platform structure. Wood clapboards clad the building with corner boards capped by a classical header. A Craftsman-style gabled dormer with exposed rafter tails projects from the front slope of the roof. The front door is wood 15 lites; wood stairs lead up to the door. A basement level garage is present on the main elevation. Windows are wood, multi-lite over one sash.

Cultural Data

The first known owner of the house was Frank Finnegan according 1910 Census. Frank worked as a bartender for a saloon. The 1920 Census then listed Joseph Lassell as the owner; Joseph worked as a laborer. The 1930 Census listed Gordon R. Wilson as the owner and employed as a painter for a department store. The 1940 Census listed Estella Cox as renting the house.

4537 2ND AVE NE

Historic name: Olson, Year Built: ca. 1918 Status: Contributing

Johanna, House

Secondary building: Non Style: Craftsman Architect/Builder: Unknown/Unknown

Parcel: 8818400060 Plat: UNIVERSITY HILL TRS.

block 1 lot 12

Description

Built ca. 1918 according to the King County Assessor, this 1.5 story Craftsman style building has been converted from single family to multi-family use and features a concrete foundation supporting the platform structure. Cement fiber board clads the building. The building features a front gable roof with broad eaves and brackets. Windows are wood. A partial-width porch has a hip roof and features brick steps. There is a detached garage.

Cultural Data

The first known owner of the house, according to the 1920 Census, Johanna Olson. Johanna was born in Sweden and immigrated to the U.S. in 1869. The 1930 Census listed James Lyons as a renter at the house. James was born in Canada and immigrated to the U.S. in 1890. James was retired in 1930. The 1940 Census listed Lilie Blackmore as a renter at the house.

4540 2ND AVE NE

Historic name: Grant, William, Year Built: ca. 1916 Status: Contributing

House

Secondary building: Non Style: Colonial Revival Architect/Builder: Unknown/Unknown

Parcel: 8818400240 Plat: UNIVERSITY HILL TRS,

block 2 lot 22

Description

Built ca. 1916 according to the King County Assessor, this 1.5 story Colonial Revival style house features a concrete foundation supporting the platform structure. Cement fiber board clads the building. The building features a front gable roof with moderates eaves and eave returns. The front entrance is prominent and features a pedimented roof with modillions supported by paired classical posts. Windows are wood, primarily multi-lite over one, sash. A trio of windows is present on the front elevation with a decorative fan light with wood rather than glass is present over the center window, forming a Palladian window.

OMB No. 1024-0018

WALLINGFORD-MERIDIAN STREETCAR HISTORIC DISTRICT

Name of Property County and State

Cultural Data

The first known owner of the house, according to the 1920 Census, was William Grant who worked as a draftsman for an architect and later an architect with his own practice. His family lived in and owned the building until at least 1940.

4544 2ND AVE NE

Historic name: Unknown Secondary building: Non

Contributing

Parcel: 8818400235

Year Built: ca. 1911 Style: Craftsman Status: Contributing Architect/Builder: Unknown/Unknown OMB No. 1024-0018

KING COUNTY, WA

Plat: UNIVERSITY HILL TRS,

block 2 lot 21

Description

Built ca. 1911 according to the King County Assessor, this 1.5 story Craftsman style house features a concrete foundation supporting the platform structure. Vinyl clads the building. The building features a side gable roof with a gabled roof dormer, open eaves, and brackets. The windows are vinyl. A full-width recessed porch has brick piers and tapered posts.

Cultural Data

The first known owner of the house, according to the 1920 Census, was George Elmer who worked as a president for a sash and door company. The 1940 Census then listed Archie Rude as a renter in the house. Archie worked as a pharmaceutical salesman.

4602 2ND AVE NE

Historic name: Unknown Secondary building: None

Year Built: ca. 1988 Style: No Style Status: Non Contributing Architect/Builder: Unknown/Unknown

Parcel: 8818400230

Plat: UNIVERSITY HILL TRS,

block 2 lot 20

Description

Built ca. 1988 according to the King County Assessor, this 2-story house features a concrete foundation supporting the platform structure. Cement fiber board clads the building. The building features a mix of roof types and has vinyl windows.

Cultural Data

This building was constructed outside of the period of significance for the historic district.

4603 2ND AVE NE

Historic name: Unknown Secondary building: None

Year Built: ca. 1924 Style: Dutch Colonial Revival

Status: Contributing al Architect/Builder:

Unknown/William C. Smith &

Son

Parcel: 8818400600 Plat: UNIVERSITY HILL TRS,

block 6 lot 1

Description

Built ca. 1924 according to the King County Assessor, this 1.5 story Dutch Colonial Revival style house features a concrete foundation supporting the platform structure. Wood lap siding clads the building. The building features gambrel roof with eave returns and a shed roof dormer on each roof slope. The front door is centered on the main elevation and sheltered by a projecting portico with curved ceiling and eave returns. The windows are vinyl.

Cultural Data

The first known owner of the building, according to the 1930 Census, was Charles Miller who worked as a steamfitter for a heating company. He continued to live in and own the house until at least 1940.

Name of Property County and State

4607 2ND AVE NE

Historic name: Allen, Year Built: ca. 1919 Status: Non Contributing

Elizabeth, House

Secondary building: None Style: Craftsman Architect/Builder: Unknown/Unknown

Parcel: 8818400605 Plat: UNIVERSITY HILL TRS,

block 6 lots 1-2

Description

Built ca. 1919 according to the King County Assessor, this 2-story Craftsman style house features a concrete foundation supporting the platform structure. Shingles clad the building with brick cladding added to the lower portion of the main elevation and the porch wall. The building features a side gable roof with a large shed roof dormer addition that dominates the main elevation. The entrance is centered with a small gabled porch hood; the house originally was a bungalow with a partial-width front porch. The windows are mix of wood and vinyl sash.

Cultural Data

The 1920 Census listed Lady Willie Forbus at the address as a renter. They worked as a lawyer for a general practice. The 1930 Census identified the earliest known owner of the house, Elizabeth Allen, who continued to live in and own the house until at least 1940.

4611 2ND AVE NE

Historic name: Unknown Year Built: ca. 1910 Status: Non Contributing

Secondary building: None Style: Colonial Revival Architect/Builder: Unknown/Unknown

Parcel: 8818400615 Plat: UNIVERSITY HILL TRS,

block 6 lot 3

Description

Built ca. 1910 according to the King County Assessor, this 1 story Colonial Revival style bungalow features a concrete foundation supporting the platform structure. Cement fiber board clads the building. The building features a side gable roof. The front door is centered and slightly inset on the main elevation. The windows are all vinyl.

4615 2ND AVE NE

Historic name: Unknown Year Built: ca. 1907 Status: Contributing Secondary building: None Style: Classical Revival Architect/Builder: Unknown/Unknown

Parcel: 8818400620 Plat: UNIVERSITY HILL TRS,

block 6 lot 4

Description

Built ca. 1907 according to the King County Assessor, this 1 story Classical Revival style bungalow features a concrete foundation supporting the platform structure. Asbestos clads the building. The building features a pyramidal hip roof. The windows are wood.

Cultural Data

The 1910 Census listed both Abram Johnson and Alfred Olson as heads of household at the address and owners. Abram was born in Sweden, immigrated to the U.S. in 1893, and worked as a laborer for a lumber mill. Alfred worked as a bookkeeper for a bank. The 1920 Census listed Walter Ginnard as a renter at the house. Walter was born in Canada, immigrated to the U.S. in 1896, and worked as a salesman for an oil company. The 1930 Census listed John Allen as a renter at the house. John worked as a painter for an airplane company. The 1940 Census listed Norman Kearney as a renter at the house and employed as an engineer at a sporting goods company.

4619 2ND AVE NE

Historic name: Unknown Year Built: ca. 1975 Status: Non Contributing Secondary building: None Style: No Style Architect/Builder: Unknown/Unknown

OMB No. 1024-0018

KING COUNTY, WA Name of Property County and State

Parcel: 8818400625 Plat: UNIVERSITY HILL TRS,

block 6 lot 5

Description

Built ca. 1975 according to the King County Assessor, this 2-story house features a concrete foundation supporting the platform structure. Horizontal boards clad the building. The building features a front gable roof and the windows are vinyl.

Cultural Data

This building was constructed outside of the period of significance for the historic district.

4703 2ND AVE NE

Historic name: Unknown Year Built: ca. 2021 **Status: Non Contributing**

Architect/Builder: Secondary building: None Style: No Style Unknown/Unknown

Parcel: 8818400630 Plat: UNIVERSITY HILL TRS,

block 6 lot 6

Description

Built ca. 2021 according to the King County Assessor, this 2-story house features a concrete foundation supporting the platform structure. Cement fiber board clads the building. The building features a flat roof with eaves. The windows are vinyl.

Cultural Data

This building was constructed outside of the period of significance for the historic district.

4707 2ND AVE NE

Historic name: Kane, D.J., Year Built: ca. 1907 Status: Contributing

House

Secondary building: None Style: Craftsman Architect/Builder: Unknown/Unknown

Parcel: 8818400635 Plat: UNIVERSITY HILL TRS,

block 6 lot 7

Description

Built ca. 1907 according to the King County Assessor, this 1.5 story Craftsman style house features a concrete foundation supporting the platform structure. Vinyl clads the building. The building features a front gable roof with broad eaves and brackets. A shed roof dormer projects from one roof slope. A partial-width enclosed front porch shelters the front entrance. The windows are mostly 1:1 wood sash, with replacement casements in the gable end. Original openings and casings remain.

Cultural Data

The first known owner of the house, according to the 1910 Census, was D.J. Kane, who worked as a proprietor for a logging camp. The 1920 Census listed Neil E. Wolcott as the owner; Neil worked as a truck driver for a dairy company. Neil continued to live at and own the house until at least 1930. The 1940 Census then listed Ingvard Norberg as the owner of the house. Ingvard was born in Norway and worked as a painter in building construction.

4710 2ND AVE NE

Historic name: Childs, Harris, Year Built: ca. 1911 Status: Non Contributing

House

Secondary building: None Architect/Builder: Style: Craftsman Unknown/Unknown

Parcel: 8818400575 Plat: UNIVERSITY HILL TRS.

block 5 lot 28

Description

Built ca. 1911 according to the King County Assessor, this 2.5-story Craftsman style house features a concrete foundation

OMB No. 1024-0018

Name of Property

KING COUNTY, WA

OMB No. 1024-0018

County and State

Status: Contributing Architect/Builder:

Unknown/Unknown

Status: Contributing

Architect/Builder:

Unknown/Unknown

supporting the platform structure. Cement fiber board clads the building. The building features a front gable roof with a large front gable roof second story addition above the original bungalow roofline. Eaves are broad and are highlighted by brackets and bargeboards. Windows are aluminum. A partial-width porch wraps around one corner of the main elevation with large brick piers.

Cultural Data

According to the 1920, 1930, and 1940 Census records, Harris Childs lived in and owned the building. Childs worked as a fireman for the Seattle Fire Department.

4711 2ND AVE NE

Historic name: Unknown Secondary building:

Contributing

Parcel: 8818400640

Year Built: ca. 1908 Style: Classical Revival

Plat: UNIVERSITY HILL TRS,

block 6 lot 8

Description

Built ca. 1908 according to the King County Assessor, this 1 story Classical Revival style bungalow features a concrete foundation supporting the platform structure. Wood clapboards clad the building. The building features a hip roof with broad eaves and decorative rafter tails. A small hipped dormer projects from the front roof slope. The windows are wood. A full-width recessed porch features a low porch wall clad in clapboards with heavy posts and decorative frieze.

Cultural Data

The 1910 Census listed Fred McCoy as a renter in the house. Fred worked as a broker for a real estate. The 1920 Census listed Fred H. Dutee as the owner of the house who worked as a dealer for a grain company. Thomas Hall, according to the census, rented the house in 1930 and worked as a salesman for wholesale tobacco. Bessie Harley owned the house by 1940, according to the census, and worked as a saleslady for a department store.

4714 2ND AVE NE

Historic name: Rockwell,

John L., House

Secondary building:

Contributing

Parcel: 8818400570

Year Built: ca. 1908

Style: Craftsman

Plat: UNIVERSITY HILL TRS,

block 5 lot 27

Description

Built ca. 1908 according to the King County Assessor, this 1.5 story Craftsman style house features a concrete foundation supporting the platform structure. Wood clapboards clad the building. The building features a front gable roof with broad eaves, brackets, and bargeboards. The windows are wood, primarily 1:1 sash. A partial-width gabled front porch features a low porch wall and tapered pillars. Windows are wood. A detached garage is present at the back of the lot.

Cultural Data

The 1910 Census listed John L. Rockwell as the owner of the house and employed as a lawyer for a general practice. Clarence Frizzell rented the house by 1920, according to the census, and worked as a foreman of a produce company. William Wolldridge owned the house by 1930, according to the census, and worked as a conductor for a street car city. Thomas Kieswetter rented the house by 1940, according to the census. Thomas was born in Canada and worked as a cook at a restaurant.

4715 2ND AVE NE

Historic name: Buchanan,

Angus, House

Secondary building:

Contributing Parcel: 8818400645 Year Built: ca. 1916

Status: Contributing

Architect/Builder:

Style: Craftsman

Unknown/Unknown

Plat: UNIVERSITY HILL TRS,

65

WALLINGFORD-MERIDIAN STREETCAR HISTORIC DISTRICT

County and State Name of Property

block 6 lot 9

Description

Built ca. 1916 according to the King County Assessor, this 1.5 story Craftsman style house features a concrete foundation supporting the platform structure. Wood lap siding clads the building. The building features a side gable roof with broad eaves, brackets, and bargeboards, A gabled dormer projects from the front roof slope. Windows are wood, multi-lite over one sash. A partial width, gabled front porch shelters the front entrance and features wood posts on brick piers. A detached garage is present at the back of the lot.

Cultural Data

The 1920 Census listed Angus Buchanan owned the house by 1920, according to the census. Angus was born in Canada and immigrated to the U.S. in 1898 or 1902. Angus worked as a manager for a cornice work and later a salesman for a sand and gravel company. The Buchanans continued to live in and own the house until at least 1940.

4718 2ND AVE NE

Historic name: Yoho, Jud and

Year Built: ca. 1911

Status: Contributing

OMB No. 1024-0018

KING COUNTY, WA

Elsie. House

Secondary building: None Style: Craftsman Architect/Builder: Jud

Yoho/Unknown

Parcel: 8818400565

Plat: UNIVERSITY HILL TRS,

block 5 lot 26

Description

Built ca. 1911 according to the King County Assessor, this 1 story Craftsman style bungalow features a concrete foundation supporting the platform structure. Cement fiber board clads the building. The building features a cross gable roof with broad eaves, large brackets, and bargeboards. A partial-width, recessed porch shelters the front entrance and is supported by a large tapered river rock pier at the corner. A brick and river rock clad chimney is present on the house. The windows are vinyl in the original openings with the original casings.

Cultural Data

The house was designed by Jud Yoho and featured on the cover of the July 1913 issue of Bungalow Magazine. Jud and his wife, Elsie, lived in the house until at least 1918. John Lewis was the owner and occupant of the house by 1920, according to the census. John worked as a shipping clerk for a millinery. Cora Lewis was listed as the owner and occupant in the 1930 Census and worked as a musician with the orchestra. The 1940 Census listed George Gaston as the owner and employed as a clerk for the U.S. Postal Service.

4719 2ND AVE NE

Historic name: Knudsen, Axel, Year Built: ca. 1909

Status: Non Contributing

Secondary building: Non

House

Architect/Builder: **Style: Classical Revival** Unknown/Unknown

Contributing

Plat: UNIVERSITY HILL TRS,

Parcel: 8818400650

block 6 lot 10

Description

Built ca. 1909 according to the King County Assessor, this 2-story Classical Revival style house features a concrete foundation supporting the platform structure. Cement fiber board clads the building. The building features a hip roof with broad eaves and rafter tails. The house has aluminum windows. The house was originally a 1-story bungalow, but an extensive renovation post-2008 added a second story to make the house look like a 2-story American Foursquare house.

Cultural Data

The 1920 and 1930 census records listed Axel Knudsen as the owner of the house. Axel was born in Norway and immigrated to the U.S. in 1893 or 1903. Axel worked as a pattern maker for an iron works foundry. The 1940 Census listed James Maher as a renter at the house and employed as a warehouse man for a furniture company.

Name of Property County and State

4722 2ND AVE NE

Historic name: Pentzer, Year Built: ca. 1911 Status: Contributing

Whittier, House

Secondary building: None Style: Craftsman Architect/Builder: Unknown/Unknown

Parcel: 8818400560 Plat: UNIVERSITY HILL TRS,

block 5 lot 25

Description

Built ca. 1911 according to the King County Assessor, this 1 story Craftsman style bungalow features a concrete foundation supporting the platform structure. Wood lap siding clads the building. The building features a front gable roof with broad eaves, exposed rafter tails, large brackets, and bargeboards. A full-width, recessed front porch shelters the front entrance and is highlighted by Craftsman details and timbers, clinker brick porch piers, and paired porch posts. Windows appear to be wood.

Cultural Data

The 1920 Census listed Whittier Pentzer as the owner of the house and employed as a chief operator for a telegraph company. Claude Marshall was a renter at the house in 1930, according to the census, and worked as a supervisor for an electric power company. The 1940 Census listed Carl Erikson as the owner of the house. Carl was born in Sweden and worked as a carpenter in building construction.

4723 2ND AVE NE

Historic name: Pearson, Year Built: ca. 1908 Status: Contributing

Robert, House

Secondary building: Non Style: Craftsman Architect/Builder: Unknown/Unknown

Parcel: 8818400655 Plat: UNIVERSITY HILL TRS,

oo to 4000000 Fiat. UNIVERSITE TILL TRO

block 6 lot 11

Description

Built ca. 1908 according to the King County Assessor, this 1 story Craftsman style bungalow features a concrete foundation supporting the platform structure. Wood lap siding clads the building. The building features a front gable roof with moderate eaves, bargeboards, and brackets. A partial-width gabled porch shelters the front entrance. The windows are wood sash. A detached garage is present at the rear of the lot.

Cultural Data

The 1920 Census listed Robert Pearson as the owner of the house and employed as a sales manager for a grocery store. Robert was born in Sweden and immigrated to the U.S. in 1906. The 1930 Census listed LC Robinson as the owner of the house and employed as a telegrapher for a railroad. The 1940 Census listed Trafford Dahl as a renter at the house.

4725 2ND AVE NE

Historic name: Unknown Year Built: ca. 1909 Status: Contributing Secondary building: None Style: Free Classic Architect/Builder: Unknown/Unknown

Parcel: 8818400660 Plat: UNIVERSITY HILL TRS,

block 6 lot 12

Description

Built ca. 1909 according to the King County Assessor, this 1.5 story Free Classic style house features a concrete foundation supporting the platform structure. Raked shingles clad the building. The building features a cross gable roof with moderate eaves and narrow bargeboards. The front facing gable wing has angled corners with the gable roof overhanging the angled walls. A front porch extends the full width of the ell with a hipped roof and. Steeply pitched gable pediment. Windows are vinyl.

Cultural Data

The 1910 Census listed William Starr as the renter of the house and employed as a farmer. The 1920 Census listed

OMB No. 1024-0018

WALLINGFORD-MERIDIAN STREETCAR HISTORIC DISTRICT

Name of Property

KING COUNTY, WA

OMB No. 1024-0018

County and State

William Davis as the owner of the house and employed as a carpenter. The 1930 Census listed John Tracy as the owner of the house. John was born in Scotland and immigrated to the U.S. in 1900. John worked as a foundryman for an iron works. The 1940 Census listed Fred Young as the owner of the house and employed as a printer at a paper company.

4726 2ND AVE NE

Parcel: 8818400555

Historic name: Cross, Frank,

Year Built: ca. 1907

Status: Contributing

House

Secondary building: None

Style: Classical Revival

Architect/Builder: Unknown/Unknown

Plat: UNIVERSITY HILL TRS,

block 5 lot 24

Description

Built ca. 1907 according to the King County Assessor, this 2-story Classical Revival style house is clad in shingles. The building features a side gable roof with broad eaves and bargeboards. A partial-width front porch with a low-pitched hip roof shelters the front entrance. Square posts support the porch and rest on a low porch wall. Windows are wood and a mix of multi-lite over one and 1:1 sash (multi-lite over one are the original windows on the main elevation at least).

Cultural Data

The 1910 Census listed Frank Cross as the owner of the house and employed as an optician for his own shop. The 1920 Census listed John Tracy as the owner of the house. John was born in Scotland and immigrated to the U.S. in 1900. John worked as a president for an iron foundry. Alvia (possibly Alvin) Duncan owned the house by 1930, according to the census, and was retired. John Tracy was listed as the owner and occupant of the house again in 1940 and continued to work for the foundry.

4729 2ND AVE NE

Historic name: Unknown Secondary building:

Contributing

Year Built: ca. 1921 Style: Craftsman Status: Contributing Architect/Builder: Unknown/Unknown

Parcel: 8818400665 Plat: UNIVERSITY HILL TRS,

block 6 lot 13

Description

Built ca. 1921 according to the King County Assessor, this 1.5 story Craftsman style bungalow is clad in wood clapboards. The building features a cross gable roof with broad eaves, brackets, rafter tails, and bargeboards. A partial-width gabled front porch features short tapered posts on tall brick piers. Windows are wood sash.

Cultural Data

The 1930 Census listed Lucius Morgenstern as the owner of the house who worked as a clerk for a steam railroad. The 1940 Census listed Alvin Duncan as the owner of the house.

4730 2ND AVE NE

Historic name: Unknown Secondary building: Non

Contributing

Parcel: 8818400550

Year Built: ca. 1919 Style: Craftsman Status: Contributing Architect/Builder: Unknown/Unknown

Plat: UNIVERSITY HILL TRS,

block 5 lot 23

Description

Built ca. 1919 according to the King County Assessor, this 1 story Craftsman bungalow is clad in wood clapboards. The building features a side gable roof with moderate eaves, brackets, and bargeboards. A partial width, gabled porch shelters the front entrance and features two clusters of posts set on a flared porch wall. The house has a clinker brick chimney. Windows are wood sash.

Name of Property County and State

Cultural Data

The 1930 Census listed Rene Garin as the renter of the house. Rene was born in Switzerland and immigrated to the U.S. in 1901. Rene worked as an engineer civil for the City of Seattle. The 1940 Census listed Emil L'Heureux as the renter of the house and employed as a baker at a bakery.

4733 2ND AVE NE

Historic name: Unknown Year Built: ca. 1921 Status: Non Contributing

Secondary building: None Style: Craftsman Architect/Builder: Unknown/Unknown

Parcel: 8818400670 Plat: UNIVERSITY HILL TRS,

block 6 lot 14

Description

Built ca. 1921 according to the King County Assessor, this 1.5 story Craftsman style house features a concrete foundation supporting the platform structure. Wood clapboards clad the building. The building features a side gable roof with broad eaves, rafter tails, brackets, and bargeboards. A large side gable second-story addition obscures the original bungalow form of the house. A partial-width gabled front porch has short posts on tall brick piers. The house has vinyl windows.

Cultural Data

The 1930 Census listed Russell Twiss as the owner of the house and employed as a clerk for an oil company. The 1940 Census listed Paul Eaton as the owner of the house and employed as a high school teacher at a public school.

Status: Contributing Architect/Builder:

Unknown/Unknown

4734 2ND AVE NE

Historic name: Unknown Year Built: ca. 1919
Secondary building: Style: Colonial Revival

Contributing

Parcel: 8818400545 Plat: UNIVERSITY HILL TRS,

block 5 lots 22

Description

Built ca. 1919 according to the King County Assessor, this 1 story Colonial Revival style bungalow features a concrete foundation supporting the platform structure. Coursed wood shingles clad the building. The building features a side gable roof. The windows are vinyl but in their original openings with original casings. A gabled porch hood with curved ceiling and corbels shelters the front entrance. Concrete steps with brick cheek walls lead to the front door. A detached garage is present at the back of the lot.

Cultural Data

The 1930 Census listed Fredric Elwell as the owner of the house and employed as a stocks and bonds salesman.

4737 2ND AVE NE

Historic name: Unknown Year Built: ca. 1911 Status: Non Contributing

Secondary building: None Style: Craftsman Architect/Builder: Unknown/Unknown

Parcel: 8818400675 Plat: UNIVERSITY HILL TRS,

block 6 lot 15

Description

Built ca. 1911 according to the King County Assessor, this 1.5 story Craftsman style house is clad in cement fiber board. The building features a front gable roof with broad eaves and bargeboards. A partial-width telescoping gabled porch shelters the front entrance. The house has replacement windows, likely vinyl or aluminum clad. The house's original detailing, including flared bargeboards and smaller front porch, have been removed and it does not resemble its original appearance anymore.

OMB No. 1024-0018

WALLINGFORD-MERIDIAN STREETCAR HISTORIC DISTRICT

Name of Property County and State

Cultural Data

The 1920 Census listed George Moon as the owner of the house and employed as a clerk for an automobile company. The 1930 Census listed P.O. Ruen as the renter of the house; P.O. was retired. The 1940 Census listed Stanley Howie as the renter of the house; Stanley was born in Canada.

4738 2ND AVE NE

Historic name: Unknown Secondary building:

Contributing
Parcel: 8818400535

Year Built: ca. 1907 Style: Craftsman

Plat: UNIVERSITY HILL TRS, block 5 lot 21

Description

Built ca. 1907 according to the King County Assessor, this 1.5 story Craftsman style house is clad in wood clapboards with half timbering details in the table end. The building features a front roof with moderate eaves, brackets, and bargeboards. A partial-width, gabled porch with brackets, and heavy posts highlight the front entrance. A square corner oriel window highlights the southwest corner of the main elevator. Windows are wood.

Cultural Data

The 1920 Census listed Etta Wheeler as the owner of the house. The 1930 Census listed William McGibbon as the renter of the house. William was born in Ireland and immigrated to the U.S. in 1886. William worked as a clerk for a boat company. The 1940 Census listed Thelma Shannon as the renter of the house.

4741 2ND AVE NE

Historic name: Chapman,

Ronald, House

Secondary building: Non

Contributing

Parcel: 8818400680

Year Built: ca. 1911

Style: Craftsman

Plat: UNIVERSITY HILL TRS,

block 6 lots 16-17

Description

Built ca. 1911 according to the King County Assessor, this 1.5 story Craftsman style house is clad in vinyl. The house features a side gable roof with a shed roof dormer. A full-width recessed front porch is supported by paired posts on a low vinyl-clad piers. Windows are vinyl replacements but appear to be in their original openings.

Cultural Data

The 1920 Census listed Ronald Chapman as the owner of the house and employed as a director for a city school gardens and later a nurseryman. The Chapmans owned the house until the 1950s.

4742 2ND AVE NE

Historic name: Anderson,

Year Built: ca. 1907

Status: Contributing

Charles, House Secondary building: None

Style: Classical Revival

Architect/Builder: Unknown/Unknown

Parcel: 8818400535

Plat: UNIVERSITY HILL TRS,

block 5 lot 20

Description

Built ca. 1907 according to the King County Assessor, this 1 story Classical Revival style bungalow features a concrete foundation supporting the platform structure. Asbestos clads the building. The building features a hip roof with a hipped dormer. Exposed rafter tails highlight the roofline. A partial-width hipped porch is supported by two trios of posts on a low porch wall. The windows are wood, a mix of fixed and 1:1 sash. A diamond pane leaded glass window is present next to the wood and glass front door.

OMB No. 1024-0018

KING COUNTY, WA

Status: Contributing

Unknown/Unknown

Status: Contributing

Architect/Builder:

Unknown/Unknown

Architect/Builder:

Name of Property County and State

Cultural Data

The 1910 and 1920 census records list Charles Anderson as the owner of the house. Charles was born in Sweden (it is unclear when he immigrated). He worked as a contractor for cement work and later a carpenter for a street railway. The 1930 Census then listed Albin Nordell as owner of the house. Albin was born in Sweden and immigrated in 1902. Albin worked as a truck driver for a construction company. The 1940 Census then listed Jack Stimson as the owner of the house; the property record card lists Jack as the owner by 1934.

4746 2ND AVE NE

Historic name: Unknown Year Built: ca. 1919
Secondary building: Non Style: Craftsman

Contributing

Parcel: 8818400530

Year Built: ca. 1919 Status: Contributing
Style: Craftsman Architect/Builder:

Unknown/Vincent Ramaglia

OMB No. 1024-0018

KING COUNTY, WA

Plat: UNIVERSITY HILL TRS,

block 5 lot 19

Description

Built ca. 1919 according to the King County Assessor, this 1 story Craftsman bungalow features a concrete foundation supporting the platform structure. Wood lap siding clads the building. The building features a side gable roof with broad eaves, bargeboards, and large brackets. A partial-width, gabled porch features heavy posts on tapered brick piers. A wood balustrade encloses the porch between the brick piers. Windows are wood, primarily multi-lite over one, sash.

Cultural Data

The 1930 Census listed William Brown as the renter of the house. William worked as a salesman at a wholesale grocery. The 1940 Census listed Albin Nordell as the owner of the house. Albin worked as a salesman for a dairy.

4747 2ND AVE NE

Historic name: Coplantz, Dr.

Russ and Harriet, House

Secondary building:

Contributing

Parcel: 8818400690

Year Built: ca. 1917

Style: Dutch Colonial Revival

Architect/Builder: Unknown/Unknown

Status: Contributing

Plat: UNIVERSITY HILL TRS,

block 6 lots 17

Description

Built ca. 1917 according to the King County Assessor, this 1.5 story Dutch Colonial Revival style house features a concrete foundation supporting the platform structure. Coursed wood shingles clads the building. The building features a gambrel roof with gabled and shed dormers on the roof slopes. The eaves are moderate with rake boards and simple bargeboards. A wood belly band serves as the header for the first story windows. A flat roof, partial-width porch is supported by paired columns. Windows are multi-lite over one sash, likely replacements but in the original openings with original trim. A bullseye window is present in the gable end on the main elevation. There is a brick chimney.

Cultural Data

The 1920 Census listed Dr. Russ and Harriet Coplantz as the owners of the house. Russ worked as a physician (an osteopath) and Harriet was a music teacher.

4750 2ND AVE NE

Historic name: Unknown Secondary building:

Contributing

Parcel: 8818400520

Year Built: 1920 Style: Craftsman Status: Contributing Architect/Builder: Unknown/Unknown

Plat: UNIVERSITY HILL TRS,

block 5 lot 18

Description

Built 1920 according to the historic property inventory form, this 1 story Craftsman bungalow is clad in asbestos. The building features a side clipped gable roof with eave returns, close eaves, and closed soffits. Windows are wood, multi-lite over one, sash. A partial-width gabled porch with eave returns is supported by paired posts. A brick chimney is present.

WALLINGFORD-MERIDIAN STREETCAR HISTORIC DISTRICT

Name of Property County and State

Cultural Data

The 1940 Census listed Frank Horsfall as the owner of the house. Frank worked as a music teacher.

4751 2ND AVE NE

Historic name: Heinberger, Year Built: ca. 1920 Status: Contributing

Earl, House

Secondary building: Non Style: Craftsman Architect/Builder: Unknown/Unknown

Parcel: 8818400700 Plat: UNIVERSITY HILL TRS.

block 6 lot 18

Description

Built ca. 1920 according to the King County Assessor, this 1 story Craftsman style bungalow is clad in wood clapboards. The building features a front gable with broad eaves, bargeboards, and brackets. A full-width recessed front porch is supported by short tapered posts on tall, tapered, wood-clad piers. Windows are wood, 1:1 sash.

Cultural Data

The first known owner of the house was Earl Heinberger by 1923, according to the property record card. Earl worked as a mechanical engineer for a marine engine factory. The 1940 Census then listed Lena Heinberger as the owner of the house.

4753 2ND AVE NE

Historic name: Rychard, Year Built: ca. 1919 Status: Contributing

Harold, House Secondary building: Style: Colonial Revival Architect/Builder:

Contributing Unknown/Unknown

Parcel: 8818400705 Plat: UNIVERSITY HILL TRS, block 6 lot 19

Description

Built ca. 1919 according to the King County Assessor, this 1 story Colonial Revival style bungalow features a concrete foundation supporting the platform structure. Coursed shingles clad the building. The building features a clipped side gable with moderate closed eaves and slim rake boards. A small gabled dormer with a fanlight window projects from the front slope of the roof. A gabled porch hood with eave returns is carried on brackets and features a curved ceiling. Concrete steps with stepped check walls lead to the front door. Windows are wood sash, multi-lite over one. A detached garage is located at the rear of the lot.

Cultural Data

The 1920 Census listed Harold S. Rychard as the owner of the house. Harold worked as a salesman for a grocery store. The 1930 Census then listed John Fraser as owner of the house. John was born in Canada and immigrated in 1902. John worked as a telegrapher for the Associated Press. The 1940 Census then listed Glen McKenzie as the renter of the house. Glen worked as an accountant in the construction industry.

4754 2ND AVE NE

Historic name: Bern, Maurice, Year Built: ca. 1910 Status: Contributing

House

Secondary building: Style: Craftsman Architect/Builder: Contributing Unknown/Unknown

Parcel: 8818400515 Plat: UNIVERSITY HILL TRS,

block 5 lot 17

Description

Built ca. 1910 according to the King County Assessor, this 1 story Craftsman style bungalow is clad in coursed shingles. The building features a cross gable roof with broad eaves, bargeboards, and brackets. Windows are wood (or wood clad) sash, multi-lite over one. A full-width recessed front porch features wood posts on a low porch wall. A detached garage is

OMB No. 1024-0018

WALLINGFORD-MERIDIAN STREETCAR HISTORIC DISTRICT

Name of Property County and State

located at the rear of the lot.

Cultural Data

The 1920 Census listed Maurice Bern as owner of the house. Maurice worked as a retail merchant of a pool room. The 1940 Census listed Raymond Bancroft as the renter of the house. Raymond worked as a bookkeeper for a fruits and produce company.

4758 2ND AVE NE

Historic name: Wright, Year Built: ca. 1910 Status: Contributing

Laverne, House

Secondary building: None Style: Craftsman Architect/Builder: J. Bolin/Unknown

Parcel: 8818400510 Plat: UNIVERSITY HILL TRS,

block 5 lot 16

Description

Built ca. 1910 according to the King County Assessor, this 1.5 story Craftsman style house features a concrete foundation supporting the platform structure. Horizontal boards clad the building. The building features a cross gable roof with broad eaves, bargeboards, brackets. The windows are vinyl. A partial-width gabled front porch wraps the northwest corner of the house, which is on a corner lot.

Cultural Data

The 1920 and 1940 census records listed Laverne Wright as the owner of the house. Laverne worked as an inspector for a railroad.

4759 2ND AVE NE

Historic name: James, Year Built: ca. 1912 Status: Contributing

Charles, House

Secondary building: None Style: Craftsman Architect/Builder: Unknown/Unknown

Parcel: 8818400715 Plat: UNIVERSITY HILL TRS,

block 6 lots 20

Description

Built ca. 1912 according to the King County Assessor, this 1 story Craftsman style bungalow features a concrete foundation supporting the platform structure. Horizontal wood boards clad the building. The building features a side gable roof with two gabled porches on the front elevation with broad eaves, brackets, and decorative bargeboards. Windows are vinyl but in their original openings. There is a basement level garage.

Cultural Data

The 1920 Census listed Charles James as the owner of the house. Charles worked as an agent of real estate. The 1940 Census then listed Francis Wecker as the owner of the house. Francis did general work for a laundry.

4TH AVENUE NE

4509 4TH AVE NE

Historic name: Unknown Year Built: ca. 2008 Status: Non Contributing

Secondary building: None Style: No Style Architect/Builder: Unknown/Unknown

Parcel: 1890000164 Plat: DANIELS UNIVERSITY

GROVE, block 2 lots 5-6-7

Description

Built ca. 2008 according to the King County Assessor, this 3-story, multifamily building (townhouse) features a concrete foundation supporting the platform structure. Brick and vertical wood clads the building. The building features a cross gable roof. Windows are vinyl single hung sash and horizontal sliders.

OMB No. 1024-0018

Name of Property County and State

Cultural Data

This building was constructed outside of the period of significance for the historic district.

4515 4TH AVE NE

Historic name: Unknown Year Built: ca. 2009 **Status: Non Contributing**

Secondary building: None Style: No Style Architect/Builder: Unknown/Unknown

Parcel: 1890000166 **Plat: DANIELS UNIVERSITY**

GROVE, block 2 lots 5-6-7

Description

Built ca. 2009 according to the King County Assessor, this 3-story, multifamily building (townhouse) features a concrete foundation supporting the platform structure. Brick and vertical wood clads the building. The building features a cross gable roof. Windows are vinyl single hung sash and horizontal sliders.

Cultural Data

This building was constructed outside of the period of significance for the historic district.

4519 4TH AVE NE

Year Built: ca. 2009 **Historic name: Unknown Status: Non Contributing**

Architect/Builder: Secondary building: None Style: No Style Unknown/Unknown

Parcel: 1890000168 **Plat: DANIELS UNIVERSITY**

GROVE. block 2 lots 7-8

Description

Built ca. 2009 according to the King County Assessor, this 3-story, multifamily building (townhouse) features a concrete foundation supporting the platform structure. Brick and vertical wood clads the building. The building features a cross gable roof. Windows are vinyl single hung sash and horizontal sliders.

Cultural Data

This building was constructed outside of the period of significance for the historic district.

4523 4TH AVE NE

Historic name: Unknown Year Built: ca. 2008 **Status: Non Contributing**

Secondary building: None Style: No Style Architect/Builder: Unknown/Unknown

Parcel: 1890000168 Plat: DANIELS UNIVERSITY **GROVE, block 2 lots 7-8**

Description

Built ca. 2008 according to the King County Assessor, this 3-story, multifamily building (townhouse) features a concrete foundation supporting the platform structure. Brick and vertical wood clads the building. The building features a cross gable roof. Windows are vinyl single hung sash and horizontal sliders.

Cultural Data

This building was constructed outside of the period of significance for the historic district.

4528 4TH AVE NE

Historic name: Lindsay, Guy, **Status: Contributing** Year Built: ca. 1916

House

Secondary building: Style: Craftsman Architect/Builder: Contributing Unknown/Unknown

Parcel: 1890000115 Plat: DANIELS UNIVERSITY

74

OMB No. 1024-0018

Name of Property County and State

GROVE, block 1 lot 23

Description

Built ca. 1916 according to the King County Assessor, this 1.5 story Craftsman style house features a concrete foundation supporting the platform structure. Coursed shingles clad the building. The building features a side gable with a prominent gabled dormer, broad eaves, bargeboards, and brackets. A partial-width gabled porch has large tapered posts on shingle-clad piers. Windows are a mix of original multi-lite over one wood sash and vinyl 1:1 single hung sash. All the window openings appear original. A detached garage is present at the rear of the lot.

Cultural Data

The 1920 Census listed Guy Lindsay as owner of the house. Guy worked as a retail merchant for a grocery store. According to the 1930 Census, James Dodge rented the house. James worked as a salesman for a steel shop.

4529 4TH AVE NE

Parcel: 1890000180

Historic name: Reese, Henry,

Year Built: ca. 1912

Status: Contributing

OMB No. 1024-0018

KING COUNTY, WA

House

Secondary building: None

Style: Shingle Style

Architect/Builder: Unknown/Unknown

Plat: DANIELS UNIVERSITY

GROVE, block 2 lots 9

Description

Built ca. 1912 according to the King County Assessor, this 2-story Shingle Style house is clad in brick and horizontal boards. The brick is along the first story with the horizontal cladding in the upper story; the original upper story cladding was coursed shingles. The upper story flared out to a belly band separating the two floors. The building features a cross gable roof with boxed eaves and eave returns. Windows appear to be a mix of wood and vinyl single hung sash. The entry is located on the side elevation and is sheltered by a flat roof porch highlighted by rafter tails.

Cultural Data

The 1920, 1930, and 1940 census records listed Henry L Reese as the owner of the house. Henry worked as a physician for a general practice.

4532 4TH AVE NE

Historic name: Unknown Secondary building: None

Year Built: ca. 1916 Style: Craftsman **Status: Non Contributing**

Architect/Builder: Unknown/Unknown

Parcel: 1890000105 Plat: DANIELS UNIVERSITY

GROVE, block 1 lot 22

Description

Built ca. 1916 according to the King County Assessor, this 1 story Craftsman style bungalow is clad in coursed shingles. The building features a cross gable roof with broad eaves, bargeboards, and brackets. Windows are wood with added shutters; an original gable end window is missing. The front porch is partial-width and recessed. The original front porch was full-width and had Craftsman details.

Cultural Data

The 1920 and 1930 census records listed Joseph Carew as owner of the house. Joseph worked as a retail merchant for an auto accessories company and then a salesman for a specialties. The 1940 Census listed George Carlson as the renter of the house. George worked as a service manager for a department store.

4535 4TH AVE NE

Historic name: Unknown Secondary building: None

Year Built: ca. 1907 Style: Craftsman Status: Contributing Architect/Builder: Unknown/Unknown

Parcel: 1890000185 Plat: DANIELS UNIVERSITY

GROVE, block 2 lot 10

Name of Property County and State

Description

Built ca. 1907 according to the King County Assessor, this 2-story Craftsman house features a concrete foundation supporting the platform structure. Wood clapboards, coursed shingles, and stucco clad the house. Half timbering is present in the gable end with the stucco above a band of shingles. The clapboards are present below the shingles. The building features a front gable roof with broad eaves, decorative rafter tails and purlins, and brackets. A partial-width gabled front porch shelters the front entrance and features square posts on low piers. Windows are wood sash, primarily multi-lite over one.

Cultural Data

The first known occupant of the house was renter Clara Bell, according to the 1910 Census. The 1920, 1930, and 1940 census records listed George M. Jacobs as the owner and occupant of the house. George worked as an agent's inspector and later president for a life insurance company

4536 4TH AVE NE

Historic name: Unknown Secondary building: Non

Contributing

Parcel: 1890000102

Plat: DANIELS UNIVERSITY GROVE, block 1 lot 21

Year Built: ca. 2005 **Status: Non Contributing** Architect/Builder: Style: No Style

Unknown/Unknown

Status: Contributing

Architect/Builder:

Unknown/Unknown

Description

Built ca. 2005 according to the King County Assessor, this 2-story house features a concrete foundation supporting the platform structure. Horizontal board clads the building. The building features a front gable roof. The windows are vinyl.

Cultural Data

This building was constructed outside of the period of significance for the historic district.

4537 4TH AVE NE

Historic name: Rasmussen,

Harry, House

Secondary building:

Contributing

Parcel: 1890000190

Year Built: ca. 1921

Style: Dutch Colonial Revival

Plat: DANIELS UNIVERSITY

GROVE, block 2 lot 11

Description

Built ca. 1921 according to the King County Assessor, this 2-story Dutch Colonial Revival style house features a concrete foundation supporting the platform structure. Wood clapboards and coursed shingles clad the house. The building features a gambrel roof with pent roof beneath the second story windows on the main elevation. Shed dormers with eave returns and closed eaves further highlight the roofline. A partial-width gabled porch has classical columns on a brick porch wall. Windows are wood sash, multi-lite over one.

Cultural Data

Harry Rasmussen owned the house by 1925 according to the property record card. The 1930 Census listed Harry's employment as a fieldman for an insurance office. Harry continued to live in the house in 1940, according to the census, and worked as a machinist for the railroad.

4541 4TH AVE NE

Historic name: Furse, Roy,

House

Secondary building:

Contributing

Parcel: 1890000195

Year Built: ca. 1921

Style: Dutch Colonial Revival

Plat: DANIELS UNIVERSITY GROVE, block 2 lots 12

Status: Contributing

Architect/Builder: Unknown/Unknown OMB No. 1024-0018

Name of Property County and State

Description

Built ca. 1921 according to the King County Assessor, this 2-story Dutch Colonial Revival style house features a concrete foundation supporting the platform structure. Vinyl clads the building. The building features a gambrel roof with pent roof beneath the second story window son the main elevation. Shed dormers with eave returns and closed eaves further highlight the roofline. A full-width porch with a low pitched roof is supported by classical columns. Windows are wood sash, multi-lite over one. A detached garage is present at the rear of the lot.

Cultural Data

The first known owner and occupant of the house was Roy E. Furse in 1924, according to the property card. The 1930 Census listed Roy's employment as a transportation superintendent for the City of Seattle railway. The 1940 Census then listed Gordon Barrett as the owner of the house. Gordon worked as a manager for a lodging.

4542 4TH AVE NE

Historic name: Spirk, Joseph, Year Built: ca. 1921 Status: Contributing

House

Secondary building: None Style: Craftsman Architect/Builder: Unknown/Unknown

Parcel: 1890000100 Plat: DANIELS UNIVERSITY GROVE, block 1 lots 20

Description

Built ca. 1921 according to the King County Assessor, this 1.5 story Craftsman style house features a concrete foundation supporting the platform structure. Wood clapboards clad the building. The building features a cross gable roof with broad eaves, slim bargeboards, and brackets. The front gable shelters the front porch which features square posts on tapered brick piers. Windows are wood sash, multi-lite over one.

Cultural Data

The 1930 Census listed Joseph Spirk as the owner of the house. Joseph was born in Czechoslovakia and immigrated in 1861. He was retired in 1930. The 1940 Census then listed C. Norman Jorstad as the owner of the house. Norman worked as a mail clerk for the US Postal Service.

4546 4TH AVE NE

Historic name: Unknown Year Built: ca. 1923 Status: Contributing Secondary building: Non Style: No Style Architect/Builder: Unknown/Unknown

Parcel: 1890000095 Plat: DANIELS UNIVERSITY

GROVE, block 1 lots 19

Description

Built ca. 1923 according to the King County Assessor, this 2-story multifamily building features a concrete foundation supporting the platform structure. Wood lap siding and clapboards clad the building. The building features a cross gable roof with minimal eaves. Windows are replacement vinyl but in the original openings. The entrances are sheltered but shed roof porch hoods.

Cultural Data

This home was built as a duplex and remains so. The addresses are 4544 and 4546 4th Ave NE. The first known owner of the house was Ernest A. Lloyd in the early 1920s. The 1940 Census listed Martha Lovell as a renter in the house. Martha was born in Canada.

4547 4TH AVE NE

Historic name: Diechmann, Year Built: ca. 1915 Status: Contributing

Emil, House

Secondary building: None Style: Colonial Revival Architect/Builder: Unknown/Unknown

Parcel: 1890000200 Plat: DANIELS UNIVERSITY

OMB No. 1024-0018

Name of Property

KING COUNTY, WA

OMB No. 1024-0018

County and State

GROVE, block 2 lots 13

Description

Built ca. 1915 according to the King County Assessor, this 2-story Colonial Revival style house features a concrete foundation supporting the platform structure. Coursed wood shingles clad the building. The building features a side gable roof—the building is oriented with its main elevation facing the side yard rather than the street. The roof is highlighted by eave returns. A full-width porch extends along the street-facing elevation with a balcony above. The main entrance is on the side elevation and features a gabled partial-width porch on classical columns. Windows and doors are wood, multi-lite.

Cultural Data

The 1920 and 1930 census records listed Emil Diechmann as the owner of the house and employed as a traveling salesman, first for arch supports and later pianos. The 1940 Census listed Terrance Coogan as the owner of the house. Terrance worked as a tailor at a theatrical company.

4548 4TH AVE NE

Historic name: Unknown Secondary building:

Contributing

Parcel: 1890000090

Year Built: ca. 1922 Style: Craftsman

Plat: DANIELS UNIVERSITY GROVE, block 1 lots 18 Status: Contributing Architect/Builder: Unknown/Unknown

Status: Contributing

Unknown/Unknown

Architect/Builder:

Description

Built ca. 1922 according to the King County Assessor, this 1 story Craftsman bungalow features a concrete foundation supporting the platform structure. Coursed wood shingles and clapboards clad the building. The building features a front gable roof with bargeboards, brackets, and rafter tails. The full-width recessed front porch features heavy square posts on brick piers. Stepped brick cheek walls frame the front steps up to the porch. Windows are wood single hung sash.

Cultural Data

The 1930 Census listed Morely Williams as the owner of the house. Morely worked as a chief clerk for a steam railroad. The 1940 Census listed W. H. and Alice Mendenhoff owned and occupied the house by 1936. The 1940 Census listed W. H. as employed as a caterer.

4551 4TH AVE NE

Historic name: Unknown Secondary building:

Contributing

Parcel: 1890000205

Year Built: ca. 1919 Style: Classical Revival

Plat: DANIELS UNIVERSITY

Plat: DANIELS UNIVERSITY GROVE, block 2 lot 14

Description

Built ca. 1919 according to the King County Assessor, this 1.5 story Classical Revival style house features a concrete foundation supporting the platform structure. Wood lap siding clads the building. The building features a cross gable roof with a prominent wall dormer on the front and eave returns. The eaves are boxed. A full-width porch has a balcony above for the second story. Windows are a mix of wood and vinyl single hung sash.

Cultural Data

The 1920 Census listed Alfred M. Britt as the owner of the house. Alfred worked as a janitor for a City Hall. Walter Forester owned the house by 1923 according to the property card. The 1930 Census listed Walter as still owning and living at the house and employed as a manager for a department store and the 1940 Census listed him as a buyer for a department store.

4553 4TH AVE NE

Parcel: 1890000210

Historic name: Unknown Secondary building: None

Year Built: ca. 1922 Style: Classical Revival Status: Contributing Architect/Builder: Unknown/Unknown

Plat: DANIELS UNIVERSITY

WALLINGFORD-MERIDIAN STREETCAR HISTORIC DISTRICT

Name of Property County and St

KING COUNTY, WA County and State

OMB No. 1024-0018

GROVE, block 2 lots 15

Description

Built ca. 1922 according to the King County Assessor, this 1.5 story Classical Revival style house features a concrete foundation supporting the platform structure. Wood lap siding clads the building. The building features a side gable roof with a gabled dormer. The roof features eave returns and moderate eves. A partial-width gabled porch with eave returns has short posts on tall brick piers. A basement level garage is present beneath the porch. Windows are a mix of vinyl and wood in their original openings.

Cultural Data

The Homers owned the house by 1922 according to the property card. The 1930 Census listed John Homer as the owner of the house and employed as a lawyer for a general practice. The Homers continued to live at the house until at least 1940 according to census records.

4554 4TH AVE NE

Historic name: Peters, Leslie, Year Built: ca. 1922 Status: Contributing

House

Secondary building: Style: Colonial Revival Architect/Builder: Unknown/Unknown

Contributing
Parcel: 1890000085 Plat: DANIELS UNIVERSITY

Parcel: 1890000085 Plat: DANIELS UNIVERSITY
GROVE, block 1 lots 17

Description

Built ca. 1922 according to the King County Assessor, this 1.5 story Colonial Revival bungalow features a concrete foundation supporting the platform structure. Wood clapboards clad the building. The building features a side gable roof with two eyebrow dormers and eave returns. A segmental arched porch with eave return sand square posts marks the front entrance; a pergola extends out from the porch along the main elevation. Windows are wood

Cultural Data

The 1930 Census listed Leslie Peters as the owner of the house. Leslie worked as a salesman at a wholesale hardware. V. W. Bever owned the house by 1935 according to the property record card with the 1940 Census listing Edith Bever as the owner.

4558 4TH AVE NE

Historic name: Granston, Year Built: ca. 1923 Status: Contributing

Frank, House

Secondary building: None Style: Craftsman Architect/Builder: Unknown

/Unknown

Parcel: 1890000080 Plat: DANIELS UNIVERSITY

GROVE, block 1 lots 16

Description

Built ca. 1923 according to the King County Assessor, this 1.5 story Craftsman style house features a concrete foundation supporting the platform structure. Coursed wood shingles clad the building along the first story with stucco and half timbering in the gable ends and dormer. The building features a side gable roof with a prominent gabled wall dormer. Decorative bargeboards, rafter tails, and brackets highlight the roofline. The front porch is recessed beneath the front dormer and features clusters of short wood pillars on tapered brick piers. Windows are 1:1 wood single hung sash.

Cultural Data

The first known owner of the house was Frank Granston in 1924, according to the property card. Frank continued to live in the house until at least 1940. According to the census records, Frank worked as a plumbing contractor and later a building construction contractor.

Name of Property County and State

4700 4TH AVE NE

Historic name: Unknown Year Built: ca. 1910 Status: Contributing Secondary building: Style: Craftsman Architect/Builder: Unknown/Unknown

Parcel: 8818900250 Plat: UNIVERSITY HILL TRS

2ND DIV, block 3 lots 1

Description

Built ca. 1910 according to the King County Assessor, this 1 story Craftsman style bungalow features a concrete foundation supporting the platform structure. Vinyl clads the building. The building features a front gable roof with vinyl soffits on the eaves and bargeboards. The windows are wood, but the original trim is obscured by the replacement siding. A clinker brick chimney dominates the front elevation. The partial-width front porch is recessed and supported by a single post on a low porch wall.

Cultural Data

The 1920 Census listed John E. Flint as renter of the house. John worked as an officer in the police force.

4703 4TH AVE NE

Historic name: Montgomery, Year Built: ca. 1913 Status: Contributing

William, House

Secondary building: Style: Craftsman Architect/Builder: Unknown/Unknown

Parcel: 8818900245 Plat: UNIVERSITY HILL TRS

2ND DIV, block 2 lots 30

Description

Built ca. 1913 according to the King County Assessor, this 1.5 story Craftsman style house features a concrete foundation supporting the platform structure. Coursed wood shingles clad the building. The building features a side gable roof with a front gable dormer on the main roof slope. Bargeboards and brackets highlight the roof. A full-width recessed porch has square posts on a low porch wall. The building is on a corner lot.

Cultural Data

The 1920 Census listed William Montgomery as the owner of the house. William was born in Scotland and immigrated in ca. 1885. William worked as a lawyer for a general practice. William and his family continued to live in and own the house until at least 1940.

4706 4TH AVE NE

Historic name: Unknown Year Built: ca. 1911 Status: Contributing Secondary building: None Style: Craftsman Architect/Builder: Unknown/Unknown

Parcel: 8818900255 Plat: UNIVERSITY HILL TRS 2ND DIV, block 3 lots 2

Description

Built ca. 1911 according to the King County Assessor, this 1 story Craftsman bungalow features a concrete foundation supporting the platform structure. Coursed wood shingles clads the building. The building features a side gable roof with exposed rafter tails. A full-width recessed front porch is supported by large scale brackets on a low, shingle-clad porch wall. Windows are wood with a distinctive X muntin pattern. The front door is wood with multiple lights.

Cultural Data

The 1920 Census listed Phillip A. Shaw as the owner of the house. He worked as a traveling salesman for a wholesale grocery. The 1930 and 1940 census records listed Rodric Stewart as owner of the house. Rodric head worked as a city civil engineer and later a draftsman at a packing company.

OMB No. 1024-0018

Name of Property County and State

4707 4TH AVE NE

Historic name: Strehlow, Year Built: ca. 1923 Status: Contributing

John, House

Secondary building: Style: Craftsman Architect/Builder: Contributing Unknown/Unknown

Parcel: 8818900235 Plat: UNIVERSITY HILL TRS

2ND DIV, block 2 lots 28-29

Description

Built ca. 1923 according to the King County Assessor, this 1.5 story Craftsman house features a concrete foundation supporting the platform structure. Wood lap siding clads the building. The building features a clipped side gable roof with moderate eaves, bargeboards, and decorative brackets. A clipped front gable dormer is centered on the main roof slope. A clipped front gable porch hood is carried on large brackets and centered on the main elevation. The front door is wood with sidelights. The windows are wood with a craftsman-style upper sash. A street-level garage is present at the front of the lot.

Cultural Data

The 1930 and 1940 census records listed John Strehlow as the owner of the house. John worked as a northwest manager for US Flexible Metallic and later a manager for an oil equipment company.

4710 4TH AVE NE

Historic name: Legg, Emmett, Year Built: ca. 1925 Status: Contributing

House

Secondary building: **Style: Colonial Revival** Architect/Builder: Contributing Unknown/Unknown

Parcel: 8818900260 **Plat: UNIVERSITY HILL TRS**

2ND DIV, block 3 lots 3

Description

Built ca. 1925 according to the King County Assessor, this 1 story Colonial Revival bungalow features a concrete foundation supporting the platform structure. Asbestos shingles clad the building. The building features a hip roof with boxed eaves. A gabled porch hood with a curved ceiling and eave returns is carried on wood modillions. The windows are wood, multi-lite over one, sash. A detached garage is present at the rear of the lot.

Cultural Data

The 1930 Census listed Emmett Legg as owner of the house. Emmett worked as a city civil engineer. The 1940 Census then listed John Mair as owner of the house. John was born in Scotland and worked as a clerk for the transit system.

4711 4TH AVE NE

Historic name: Unknown Year Built: ca. 1919 **Status: Contributing** Secondary building: None **Style: Mission Revival** Architect/Builder: Unknown/Unknown

Plat: UNIVERSITY HILL TRS Parcel: 8818900225

2ND DIV. block 2 lots 27-28

Description

Built ca. 1919 according to the King County Assessor, this 1 story Mission Revival bungalow features a concrete foundation supporting the platform structure. Stucco clads the building. The building features a flat roof with a shaped parapet. A wood rounded arch door is sheltered by a rounded arch porch hood carried on wood brackets. A wood pergola on brackets extends above the windows on the main elevation. Windows appear to be wood sheltered by storm windows. A basement level garage is present on the main elevation.

Cultural Data

The 1930 Census listed Thomas Greenlees as the owner of the house. Thomas was born in Scotland and immigrated in 1907. Thomas worked as a building contractor. The 1940 Census then listed John Wiegman as renter of the house. John worked as a chiropractor at a clinic.

OMB No. 1024-0018

Name of Property County and State

4714 4TH AVE NE

Historic name: Fields, Walter, Year Built: ca. 1923 Status: Contributing

House

Secondary building: None Style: Colonial Revival Architect/Builder: Unknown/Unknown

Parcel: 8818900265 Plat: UNIVERSITY HILL TRS

2ND DIV, block 3 lots 4

Description

Built ca. 1923 according to the King County Assessor, this 1.5 story Colonial Revival bungalow features a concrete foundation supporting the platform structure. Wood lap siding clads the building. The building features a side gable roof with boxed eaves. A segmental arch porch with eave returns and simple pillars is centered on the main elevation. Windows appear to be wood with decorative upper sashes. A basement level garage has been converted to living space.

Cultural Data

The 1930 Census listed Walter Fields as the owner of the house. Walter worked as a foreman for a post office. The 1940 Census listed G. Eugene Peerenboom as the owner of the house. They worked as a printer for a newspaper.

4715 4TH AVE NE

Historic name: Tifft, Floyd, Year Built: ca. 1928 Status: Contributing

House

Secondary building: Style: Tudor Revival Architect/Builder: Unknown/Unknown

Parcel: 8818900220 Plat: UNIVERSITY HILL TRS

2ND DIV, block 2 lots 27

Description

Built ca. 1928 according to the King County Assessor, this 1.5 story Tudor Revival style house features a concrete foundation supporting the platform structure. Brick clads the building. The building features a front gable roof with minimal boxed eaves. The front entrance is off-center and marked by a rounded arch recess with decorative brick work. The original wood door and trim are intact. Windows are wood with leaded glass and marked by brick soldier course headers and brick rowlock sills. A detached garage is present at street level at the front of the lot.

Cultural Data

The 1930 Census listed Floyd Tifft as the owner of the house. Floyd worked as a doctor for a dental office. The 1940 Census then listed Tilla Phillips as the owner of the house.

4717 4TH AVE NE

Historic name: Unknown Year Built: ca. 1926 Status: Contributing Secondary building: Style: Colonial Revival Architect/Builder: Unknown/Unknown

Parcel: 8818900215 Plat: UNIVERSITY HILL TRS 2ND DIV, block 2 lots 26

Description

Built ca. 1926 according to the King County Assessor, this 1 story bungalow features a concrete foundation supporting the platform structure. Stucco clads the building. The building features a side gable roof with boxed eaves. The house is simple with a few decorative elements. A small gabled porch hood with a curved ceiling and eave returns. The front door is slightly recessed in a frame capped by a segmental arch and framed with decorative bricks. The windows are wood

Cultural Data

The 1930 Census listed William Truman as the renter of the house. William worked as a manager for a clothing store. The 1940 Census then listed Harold Severinson as owner of the house.

OMB No. 1024-0018

Name of Property County and State

4718 4TH AVE NE

Historic name: Murphy, Year Built: ca. 1914 Status: Contributing

Carnell, House

Secondary building: None Style: Craftsman Architect/Builder: Unknown/Unknown

Parcel: 8818900270 Plat: UNIVERSITY HILL TRS

2ND DIV, block 3 lots 5

Description

Built ca. 1914 according to the King County Assessor, this 1 story Craftsman bungalow features a concrete foundation supporting the platform structure. Coursed wood shingles clad the building. The building features a side gable roof with broad eaves, brackets, and bargeboards. A small gabled dormer projects from the front slope of the roof. A full-width recessed porch is supported by paired and clustered posts with angled headers on large tapered piers. A basement level garage is present on the main elevation of the house. Windows are wood multi-lite sash.

Cultural Data

The 1920 Census listed Carnell Murphy as the owner of the house. Carnell worked as an agent of real estate. The 1930 Census then listed Ezra Thompson as the renter of the house. Ezra worked as a salesman for wholesale paint. The 1940 Census listed Alfred Manning as renter of the house. Alfred worked at a flour mill.

4720 4TH AVE NE

Historic name: Telquist, Year Built: ca. 1911 Status: Contributing

Oscar, House

Secondary building: None Style: Craftsman Architect/Builder: Unknown/Unknown

Parcel: 8818900275 Plat: UNIVERSITY HILL TRS

2ND DIV, block 3 lots 6

Description

Built ca. 1911 according to the King County Assessor, this 1 story Craftsman bungalow features a concrete foundation supporting the platform structure. Coursed wood shingles clad the building. The building features a side gable roof with a small front gable projection. A partial-width front porch is sheltered beneath the main roofline. Broad eaves and brackets highlight the roof. Windows are wood sash.

Cultural Data

The 1920, 1930, and 1940 census records listed Oscar Telquist as the owner of the house. Oscar worked as a mail carrier, then a clerk, and then a superintendent for the U.S. Postal Service. for the USPS.

4721 4TH AVE NE

Historic name: Gaugnes Year Built: ca. 1927 Status: Contributing

House

Secondary building: Style: Craftsman Architect/Builder: Contributing Unknown/Unknown

Parcel: 8818900210 Plat: UNIVERSITY HILL TRS 2ND DIV, block 2 lots 25

Description

Built ca. 1927 according to the King County Assessor, this 1.5 story Craftsman-style house features a concrete foundation supporting the platform structure. Wood lap siding clads the building. The building features a side gable roof with moderate eaves, slim bargeboards, and a centered front gable dormer. A partial-width gable roof front porch has craftsman pillars on brick piers. Windows appear to be wood and vinyl. A street level garage is present at the front of the lot

Cultural Data

The 1930 Census listed Ole Gaugnes as owner of the house. Ole was born in Norway and immigrated in 1926. Ole

OMB No. 1024-0018

WALLINGFORD-MERIDIAN STREETCAR HISTORIC DISTRICT

Name of Property County and State

worked as a foreman for a construction. Clare Gangnes was the head of the household and owner of the house according to the 1940 Census; Clare was also born in Norway.

4724 4TH AVE NE

Historic name: Parker, John, Year Built: ca. 1911 Status: Non Contributing

House

Secondary building: None Style: Craftsman Architect/Builder:

Unknown/Unknown

Parcel: 8818900280 Plat: UNIVERSITY HILL TRS 2ND DIV. block 3 lots 7

Description

Built ca. 1911 according to the King County Assessor, this 1.5 story Craftsman style house is clad in fiber cement board. The building features a front gable roof with shed roof dormers, bargeboards, and brackets. A partial-width gabled porch has large tapered posts and brackets. roof. Windows are wood clad aluminum. Although the house has craftsman elements it appears that all the materials are contemporary.

Cultural Data

The 1920, 1930, and 1940 census records listed John Parker as the owner of the house. John worked as a contractor in painting, later owning his own business.

4725 4TH AVE NE

Historic name: Unknown Year Built: ca. 1930 Status: Contributing Secondary building: None Style: Colonial Revival Architect/Builder: Unknown/Unknown

Parcel: 8818900205 Plat: UNIVERSITY HILL TRS

2ND DIV, block 2 lots 24

Description

Built ca. 1930 according to the King County Assessor, this 1.5 story Colonial Revival bungalow features a concrete foundation supporting the platform structure. Asbestos clads the building. The building features a clipped side gable roof with boxed eaves and eave returns. A clipped gable pediment porch hood on brackets shelters the front entrance. The windows are wood, a mix of 1:1 sash and leaded multi-lite over one sash.

Cultural Data

Census record research did not reveal anything about this property.

4728 4TH AVE NE

Historic name: Seiphert, Year Built: ca. 1914 Status: Non Contributing

Walter, House

Secondary building: None Style: No Style Architect/Builder: Unknown/Unknown

Parcel: 8818900285 Plat: UNIVERSITY HILL TRS

2ND DIV, block 3 lots 8

Description

Built ca. 1914 according to the King County Assessor, this 2-story house features a concrete foundation supporting the platform structure. Horizontal board clads the building. The building features a front gable roof. The windows are aluminum horizontal sliders. A partial-width recessed front porch shelters the front entrance. The house has been heavily remodeled.

Cultural Data

The 1920 Census listed Walter Seiphert as the owner of the house. Walter was born in Germany and immigrated in 1890. Walter worked as an electrician for a telephone company. The 1930 Census listed Harold Colfelt as the renter of the house. Harold worked as a lamp repairman for a Seattle City Light. The 1940 Census listed Robert Heale as owner of the house and employed in auto parts.

OMB No. 1024-0018

Name of Property County and State

4731 4TH AVE NE

Historic name: Unknown Year Built: ca. 1908 Status: Contributing Secondary building: None Style: Classical Revival Architect/Builder: Unknown/Unknown

Parcel: 8818900200 Plat: UNIVERSITY HILL TRS

2ND DIV, block 2 lots 23

Description

Built ca. 1908 according to the King County Assessor, this 2-story Classical Revival foursquare house is clad in wood clapboards and coursed wood shingles. The shingles flare out between the first and second story The building features a hip roof with broad eaves and rafter tails. A hipped dormer projects from the front roof slope. An enclosed partial-width hipped porch shelters the front entrance. Windows are 1:1 wood sash.

Cultural Data

The 1910 Census listed Thomas Flynn as the owner of the house. Thomas worked as a carpenter. The 1920 Census then listed Martha Stein as owner of the house. Martha was born in Canada and immigrated in 1892. Martha worked as a keeper for a boarding house. The 1930 and 1940 census records listed Del Roy Kelchner as the owner of the house. Delroy worked as an assistant auditor treasurer for an insurance office.

4732 4TH AVE NE

Historic name: Crammer, Year Built: ca. 1928 Status: Contributing

George, House

Secondary building: None Style: Tudor Revival Architect/Builder: Unknown/Unknown

Parcel: 8818900290 Plat: UNIVERSITY HILL TRS

2ND DIV, block 3 lots 9

Description

Built ca. 1928 according to the King County Assessor, this 1.5 story Tudor Revival style house features a concrete foundation supporting the platform structure. Brick clads the main elevation of the building with combed cedar shingles in the gable ends and wrapping the other elevations. The building features a cross gable roof with moderates eaves and scrollwork bargeboards. A curved roof porch with a brick post shelters the front entrance. The windows are wood with rowlock brick headers and sills on the first story. A lancet arch window is present in the gable end. A basement level garage highlighted by a brick soldier course header is present on the main elevation.

Cultural Data

The 1930 and 1940 census records listed George Cranmer (or Granmer) as the owner of the house. George worked as an engineer for an electric company and later a telephone company.

4735 4TH AVE NE

Historic name: Flanley House Year Built: ca. 1914 Status: Contributing Secondary building: None Style: Craftsman Architect/Builder: Unknown/Unknown

Parcel: 8818900195 Plat: UNIVERSITY HILL TRS

2ND DIV, block 2 lots 22

Description

Built ca. 1914 according to the King County Assessor, this 1.5 story Craftsman style house is clad in coursed shingles with half timbering in the porch gable end. Shingles clad the building. The building features a cross gable roof with paired gabled dormers on the main elevation and brackets and bargeboards. A partial-width gabled front porch with brackets and brick piers shelters the front entrance. Windows are wood sash and casements.

Cultural Data

The 1920 and 1930 census records listed Frederick (Hugh) Flanley as the owner of the house. Frederick was born in Canada and worked as a printer for a newspaper. The 1940 Census listed William Norwood as the owner of the house. William worked as a high school teacher at a public school.

OMB No. 1024-0018

Name of Property County and State

4737 4TH AVE NE

Historic name: Harris House Year Built: ca. 1912 Status: Contributing Secondary building: None Style: Classical Revival Architect/Builder: Unknown/Unknown

Parcel: 8818900190 Plat: UNIVERSITY HILL TRS

2ND DIV, block 2 lots 21

Description

Built ca. 1912 according to the King County Assessor, this 2-story Classical Revival style house features a unknown foundation supporting the platform structure. Coursed wood shingles clad the building with brick on the first story. The shingles flare out above the first story windows and brick. The building features a cross gable roof with broad eaves, exposed rafter tails, and eave returns. Windows are wood and a mix of types and configurations.

Cultural Data

The 1920 Census listed Cornelius C. Harris as the owner of the house. Cornelius worked as a salesman for a lumber company. The 1930 Census listed Elizabeth Harris as the owner of the house.

4738 4TH AVE NE

Historic name: Unknown Year Built: ca. 1912 Status: Contributing Secondary building: None Style: Craftsman Architect/Builder: Unknown/Unknown

Parcel: 8818900295 Plat: UNIVERSITY HILL TRS 2ND DIV, block 3 lots 10

Description

Built ca. 1912 according to the King County Assessor, this 1 story Craftsman bungalow is clad in coursed wood shingles. The building features a hip roof with exposed rafter tails and purlins. A partial-width recessed porch is supported by a large tapered brick pier. The windows are vinyl sash but in their original openings with original trim.

Cultural Data

The 1920 Census listed Harry Bender as the owner of the house and employed as a clerk for a drug store. The 1930 Census listed David Brilhart as the renter of the house. David worked as an agent for an insurance office.

4740 4TH AVE NE

Historic name: Cates, William, Year Built: ca. 1911 Status: Contributing

House

Secondary building: Style: Craftsman Architect/Builder: Contributing Unknown/Unknown

Parcel: 8818900300 Plat: UNIVERSITY HILL TRS 2ND DIV, block 3 lots 11

Description

Built ca. 1911 according to the King County Assessor, this 1 story Craftsman bungalow features a concrete foundation supporting the platform structure. Wood clapboards clad the building. The building features a side gable roof with broad eaves, brackets, and exposed rafter tails. A partial-width gabled front porch is supported by craftsman wood posts on a low porch wall. Windows are wood, multi-lite over one, sash. A detached garage is present at the back of the lot.

Cultural Data

The 1920 Census listed William Cales as the owner of the house. William worked as a clerk for hotel. The 1930 Census listed William Norwood as the owner of the house and employed as an electrical engineer for an electric company.

4743 4TH AVE NE

Historic name: Bunten, Year Built: ca. 1918 Status: Contributing

Robert, House

Secondary building: None Style: Classical Revival Architect/Builder:

OMB No. 1024-0018

Name of Property County and State

Unknown/Unknown

OMB No. 1024-0018

KING COUNTY, WA

Plat: UNIVERSITY HILL TRS Parcel: 8818900185

2ND DIV, block 2 lots 20

Description

Built ca. 1918 according to the King County Assessor, this 1 story Classical Revival bungalow is clad in coursed wood shingles. The building features a hipped roof with boxed eaves. A centered, partial-width, hipped porch is supported by posts with a simple capital. Windows are vinyl but in their original openings with original trim.

Cultural Data

The 1920 Census listed Robert M. Bunten as the owner of the house. Robert worked as an engineer for a marina. The 1930 Census listed Ralph Waldron as the owner of the house and employed as a sales manager for an investments firm. The 1940 Census listed Norman Reynolds as the owner of the house. Norman worked in credit for a mortgage and loan.

4744 4TH AVE NE

Historic name: Wilberling,

Year Built: ca. 1910

Status: Contributing

Charles, House Secondary building:

Parcel: 8818900305

Style: Craftsman

Architect/Builder: Unknown/Unknown

Contributing

Plat: UNIVERSITY HILL TRS

2ND DIV, block 3 lots 12

Description

Built ca. 1910 according to the King County Assessor, this 1.5 story Craftsman style house is clad in wood shingles. The building features a side gable roof with broad eaves, brackets, and bargeboards. A shed roof dormer projects from the main slope of the roof. Windows are wood.

Cultural Data

The 1920 Census listed Charles Wilberling as the owner of the house. Charles worked as a salesman for a clothing store. The 1930 Census listed A. Meston Asselstiur as owner of the house and employed as a manager for an electrical store. The 1940 Census listed Grace Hazelton as the owner of the house. Grace worked as a school nurse at a public school.

4747 4TH AVE NE

Historic name: Unknown Secondary building:

Contributing Parcel: 8818900180 Year Built: ca. 1911 Style: Craftsman

Status: Contributing Architect/Builder: Unknown/Unknown

Plat: UNIVERSITY HILL TRS 2ND DIV, block 2 lots 19

Description

Built ca. 1911 according to the King County Assessor, this 1.5 story Craftsman style house features a concrete foundation supporting the platform structure. Shingles clads the building. The building features a cross gable roof. A partial-width porch has a porch balustrade. The windows are wood.

Cultural Data

The 1920 Census listed Frederick Hargrove as the renter of the house. Frederick worked as a general agent for a express company. The 1930 Census listed Townsend Hoagland as the renter of the house. Townsend worked as a salesman for a sporting goods. The 1940 Census listed Agnes Steberg as the renter of the house. Agnes worked as a teacher at a public school.

4748 4TH AVE NE

Historic name: Unknown Secondary building:

Contributing

Parcel: 8818900310

Year Built: 1910 Style: Craftsman Status: Contributing Architect/Builder: Unknown/Unknown

Plat: UNIVERSITY HILL TRS 2ND DIV, block 3 lots 13 & 18

Name of Property County and State

Description

Built in 1910 according to the King County property card, this 1 story Craftsman style bungalow features a concrete foundation supporting the platform structure. Shingles clads the building. The building features a front gable roof with broad eaves, backets, and bargeboards. A full-width recessed porch is supported by large tapered piers. Windows are wood sash. A detached garage is present at the rear of the lot.

Cultural Data

The 1920 Census listed Hannah Skagerlind as the owner of the house. Hannah was born in Sweden and immigrated in 1889. She worked as a seamstress. The 1930 Census listed Erwin J Nelson as the renter of the house. Erwin worked as a barber for a barber shop. The 1940 Census listed Leon Hitchcock as the owner of the house. Leon worked as a messenger express at a railway.

4749 4TH AVE NE

Historic name: Murphy,

Matthew, House

Secondary building:

Contributing

Parcel: 8818900175

Year Built: ca. 1911

Style: Craftsman

Plat: UNIVERSITY HILL TRS 2ND DIV, block 2 lots 18

Description

Built ca. 1911 according to the King County Assessor, this 1.5 story Craftsman style house is clad in horizontal boards. The building features a front gable roof with broad eave and brackets. Gabled dormers project from the main roof slopes. Windows are wood multi-lite sash. A street level garage is present at the front of the lot.

Cultural Data

The 1920, 1930, and 1940 census records listed Mathew M. Murphy as the owner of the house. Matthew worked as a teacher for a business college.

4754 4TH AVE NE

Historic name: Moore,

Joseph, House

Secondary building:

Contributing

Year Built: ca. 1911

Style: Craftsman

Parcel: 8818900315

Plat: UNIVERSITY HILL TRS 2ND DIV, block 3 lots 14 & 17

Description

Built ca. 1911 according to the King County Assessor, this 1 story Craftsman bungalow features a concrete foundation supporting the platform structure. Coursed wood shingles clad the building. The building features a front gable roof with broad eaves, bargeboards, and brackets. A full-width recessed porch is supported by square posts on tapered shingleclad piers. Windows are wood multi-lite sash. Windows are wood. A detached garage is present at the back of the lot.

Cultural Data

The 1920 census records listed Joseph Moore as the renter of the house, but owner by 1930. Joseph worked as an accountant for a dry goods store and later an auditor for a department store. The 1940 Census listed John Bolan as the owner of the house. John worked as a treasurer for federal credit.

4756 4TH AVE NE

Historic name: Unknown Secondary building:

Contributing

Parcel: 8818900320

Year Built: ca. 1913

Style: Craftsman

Plat: UNIVERSITY HILL TRS 2ND DIV, block 3 lots 15-16

Status: Contributing Architect/Builder: Unknown/Unknown

Status: Contributing

Architect/Builder:

Unknown/Unknown

Status: Contributing

Architect/Builder:

Unknown/Unknown

OMB No. 1024-0018

Name of Property County and State

Description

Built ca. 1913 according to the King County Assessor, this 1 story Craftsman bungalow features a concrete foundation supporting the platform structure. Coursed wood shingles and lapped wood siding clad the building. The building features a front gable roof with broad eaves, bargeboards, and exposed rafter tails. A full-width recessed porch is supported by tapered, paneled posts on brick piers. Windows are wood multi-lite sash. Windows are wood. A detached garage is present at the back of the lot.

Cultural Data

The 1920 Census listed Ernest Wills as the owner of the house; Ernest worked as a teacher for a high school. The 1930 Census listed Robert D. Wenzloff as the renter of the house. Robert worked as a millwright for a mill. The 1940 Census listed Clara Harris as owner of the house.

4757 4TH AVE NE

Historic name: Unknown Secondary building: Non

Contributing

Parcel: 8818900155

Year Built: ca. 1994 Style: No Style

Plat: UNIVERSITY HILL TRS 2ND DIV, block 2 lots 16-17

Status: Non Contributing Architect/Builder: OMB No. 1024-0018

KING COUNTY, WA

Unknown/Unknown

Description

Built ca. 1994 according to the King County Assessor, this 1 story, split entry house features a concrete foundation supporting the platform structure. T1-11 wood siding clads the building. The building features a side roof with front gable projection. Windows are vinyl. A two-car basement level garage is present on the main elevation.

Cultural Data

This building was constructed outside of the period of significance for the historic district.

5TH AVENUE NE

4523 5TH AVE NE

Historic name: Broderick,

Thomas, House

Secondary building: None

Year Built: ca. 1915

Status: Contributing

Architect/Builder: Unknown/Unknown

Parcel: 1890000030 Plat: DANIELS UNIVERSITY

GROVE, block 1 lots 6

Style: Colonial Revival

Description

Built ca. 1915 according to the King County Assessor, this 2-story Colonial Revival style house features a concrete foundation supporting the platform structure. Coursed wood shingles clad the building. The building features a side gable roof—the building is oriented with its main elevation facing the side yard rather than the street. The roof is highlighted by eave returns. A full-width porch extends along the street-facing elevation with a balcony above. The main entrance is on the side elevation and features a gabled partial-width porch on classical columns. Windows and doors are wood, multi-lite.

Cultural Data

The first known occupant and owner of the house, according to the 1920 Census, was Thomas Broderick. Thomas was born in Ireland and immigrated in 1896. He worked as a conductor for a railroad. Thomas continued to live in and own the house in 1940.

4525 5TH AVE NE

Historic name: Wiltsie, Lee and Florence, House

Secondary building: Non

Contributing

Parcel: 189000035

Year Built: ca. 1921 Status: Contributing

Style: Craftsman Architect/Builder: Unknown/Unknown

Plat: DANIELS UNIVERSITY GROVE, block 1 lots 7

Name of Property County and State

Description

Built ca. 1921 according to the King County Assessor, this 1.5 story Craftsman style house is clad in asbestos shingles. The building features a side gable roof with broad eaves and brackets. A gabled dormer projects from the center of the main roof slope. Windows are wood single hung sash, some feature decorative upper lites. A partial-width gabled porch features large posts on brick piers. A wood ramp leads up to the front porch, but the original stepped brick cheek walls are intact.

Cultural Data

The first known occupants of the house were Lee and Florence Wiltsie. By 1926, only Florence was listed at the address. The 1930 Census listed Florence Wiltsie as the owner of the house and the proprietor of a book bindery.

4531 5TH AVE NE

Historic name: Johnston, Year Built: ca. 1923 Status: Contributing

Frank, House

Secondary building: Style: Dutch Colonial Revival Architect/Builder: Contributing Unknown/Unknown

Parcel: 1890000040 Plat: DANIELS UNIVERSITY

GROVE, block 1 lots 8

Description

Built ca. 1923 according to the King County Assessor, this 2-story Dutch Colonial Revival style house features a concrete foundation supporting the platform structure. Vinyl siding clads the house. The building features a gambrel roof with pent roof beneath the second story windows on the main elevation. Shed dormers with eave returns and closed eaves further highlight the roofline. A partial-width gabled porch has classical columns, curved porch ceiling, and eave returns. Windows are 1:1 wood sash with storm windows.

Cultural Data

The 1930 and 1940 census records listed Frank Johnston as the owner and occupant of the house. Frank worked as a buyer for a department store and later a salesman at a typewriter company.

4535 5TH AVE NE

Historic name: Unknown Year Built: ca. 1923 **Status: Contributing** Architect/Builder: Secondary building: Non **Style: Colonial Revival** Contributing Unknown/Unknown

Parcel: 1890000045 Plat: DANIELS UNIVERSITY **GROVE, block 1 lots 9**

Description

Built ca. 1923 according to the King County Assessor, this 2-story Colonial Revival foursquare house is clad in wood lap siding with decorative wood panels on the second story main elevation. The building features a hip roof with boxed eaves. The entrance is centered on the main elevation with a flat roof porch. Windows are horizonal vinyl sliders.

The 1930 Census listed Perry Francis as the renter of the house. Perry worked as a representative for a wholesale steel & pipe company.

4539 5TH AVE NE

Year Built: ca. 1908 Historic name: Jacobs, E. H., Status: Contributing

House

Secondary building: Style: Classical Revival Architect/Builder: Unknown/Unknown

Contributing

Parcel: 189000050 **Plat: DANIELS UNIVERSITY**

GROVE, block 1 lots 10

OMB No. 1024-0018

Name of Property County and State

Description

Built ca. 1908 according to the King County Assessor, this 2.5 story Classical Revival style foursquare house is clad in wood clapboards on the first story and coursed wood shingles on the second. The building features a hip roof with broad eaves and rafter tails. The house has corner bay windows on the front corners of the second story on the main elevation. A full-width hipped porch has square pillars on a low porch wall. Windows are 1:1 wood sash.

Cultural Data

The first known owner and occupant of the house, according to the 1910 Census, was E.H. Jacobs. The Jacobs family continued to live in and own the house until at least 1930.

4541 5TH AVE NE

Historic name: Denney,

Louise, House

Secondary building:

Contributing

Parcel: 1890000055

Style: Craftsman

Year Built: ca. 1919

Plat: DANIELS UNIVERSITY GROVE, block 1 lots 11

Description

Built ca. 1919 according to the King County Assessor, this 1.5 story Craftsman style house features a concrete foundation supporting the platform structure. Coursed wood shingles clad the building. The building features a side gable roof with moderate eaves. A shed roof dormer projects from the roof slope on the main elevation. A full-width recessed front porch has wood posts on a low porch wall. Windows are wood, 8:1 over one, sash.

Cultural Data

The first known owner and occupant of the house, according to the 1920 Census, was Louise Denney. The 1930 and 1940 census records listed Frank Starkey as the owner of the house. Frank was born in Canada and immigrated in 1896. Frank worked as an engineer for a structural steel company.

4545 5TH AVE NE

Historic name: Unknown Secondary building: None Year Built: ca. 1919 Style: Craftsman

Status: Contributing Architect/Builder: Unknown/Unknown

Status: Contributing

Architect/Builder:

Unknown/Unknown

Parcel: 189000060 Plat: DANIELS UNIVERSITY **GROVE, block 1 lots 12**

Description

Built ca. 1919 according to the King County Assessor, this 1.5 story Craftsman style house is clad in wood clapboards. The building features a side gable roof with broad eaves, brackets, and bargeboards. A gabled dormer projects from the center of the main roof slope. Windows are 1:1 wood single hung sash. A partial-width gabled porch features tapered posts on brick piers.

Cultural Data

The 1930 and 1940 census records listed Charles More as the owner and occupant of the house. The household head worked as a professor for the University of Washington.

4551 5TH AVE NE

Historic name: McGillivrey,

Daniel, House

Secondary building: None

Year Built: ca. 1912

Status: Contributing

Style: Classical Revival

Architect/Builder: Unknown/Unknown

Parcel: 189000065 **Plat: DANIELS UNIVERSITY**

GROVE, block 1 lots 13

OMB No. 1024-0018

Name of Property

County and State

KING COUNTY, WA

OMB No. 1024-0018

Description

Built ca. 1912 according to the King County Assessor, this 2.5 story Classical Revival foursquare house was originally constructed as a single family residence but converted to a multifamily dwelling. The house is clad in wood clapboards. The building features a hip roof with broad eaves and rafter tails. A hipped dormer projects from the main elevation roof slope. A full-width hipped roof front porch has classical posts on a low porch wall. Windows are 1:1 vinyl sash in their original openings with original trim.

Cultural Data

The first known owner and occupant of the house, according to the 1920 Census, was Daniel McGillivrey. Daniel was born in Canada and immigrated in 1880. Daniel worked as a superintendent for a logging camp. The 1930 Census then listed Frank Seeley as the owner of the house and employed as a salesman for a coal company. The 1940 Census listed Paul Talbot as the renter of the house and a mechanic for an oil service.

4555 5TH AVE NE

Historic name: Bales, Year Built: ca. 1919 **Status: Non Contributing**

Clement, House

Secondary building: None **Style: Craftsman** Architect/Builder: Unknown/Unknown

Parcel: 1890000070 **Plat: DANIELS UNIVERSITY**

GROVE. block 1 lots 14

Description

Built ca. 1919 according to the King County Assessor, this 2-story Craftsman house was constructed as a single family house but was converted to a multifamily dwelling. Vinyl clads the building. The building features a complex roof. A large second story addition on the front elevation obscures the original bungalow appearance of the house. The windows are replacement vinyl. Windows are vinyl.

Cultural Data

The first known owner and occupant of the house, according to the 1920 Census, was Charles Mitchell. Charles worked as an assistant manager for a hardware company. The 1930 and 1940 census records then listed Clement Bales as the owner of the house. Clement was retired.

4559 5TH AVE NE

Status: Contributing Historic name: Unknown Year Built: ca. 1919 Architect/Builder: Secondary building: Salmon, Style: Craftsman Unknown/Unknown

John, House

Parcel: 1890000075 **Plat: DANIELS UNIVERSITY GROVE, block 1 lots 15**

Description

Built ca. 1919 according to the King County Assessor, this 1.5 story Craftsman style house is clad in coursed wood shingles. The building features a side gable roof with broad eaves, brackets, and bargeboards. A gabled dormer projects from the center of the main roof slope. Windows are wood, a mix of 1:1 single hung sash and fixed or casement windows. A partial-width centered gabled porch features wood posts on tapered brick piers. A brick chimney is present. A basement level garage is attached at the rear of the house, but faces NE 47th Street since the house is located on a corner lot.

Cultural Data

The first known owner and occupant of the house, according to the 1920 and 1930 census records, was John E. Salmon. John worked as a manager for a packing company. The 1940 Census then listed Lucian Sutton as the renter of the house. Lucian worked as a researcher.

4701 5TH AVE NE

Historic name: Unknown Year Built: ca. 1921 **Status: Non Contributing** Secondary building: None **Style: Dutch Colonial Revival** Architect/Builder: Unknown/Unknown

KING COUNTY, WA Name of Property County and State

Parcel: 8818900395 Plat: UNIVERSITY HILL TRS 2ND DIV, block 3 lots 30

Description

Built ca. 1921 according to the King County Assessor, this 2-story Dutch Colonial Revival style house features a concrete foundation supporting the platform structure. The house is a single family building that has been converted to a multifamily dwelling. Vinyl siding clads the house. The building features a gambrel roof with pent roof beneath the second story windows on the main elevation. Shed dormers with eave returns and closed eaves further highlight the roofline. A partialwidth gabled porch has wood posts on a low porch wall. An addition projects from the front elevation. Windows are wood sash.

Cultural Data

The 1930 Census listed Ida Linn as the renter of the house. Ida worked as a stenographer for an insurance office. The 1940 Census then listed T. E. Catching as the owner of the house and a teacher at a public school.

4707 5TH AVE NE

Historic name: Coit, Wilbur,

House

Secondary building: None

Year Built: ca. 1920

Style: Classical Revival Architect/Builder:

Parcel: 8818900390 Plat: UNIVERSITY HILL TRS

2ND DIV, block 3 lots 29

Description

Built ca. 1920 according to the King County Assessor, this 1.5 story Classical Revival style house features a concrete foundation supporting the platform structure. Wood lap siding clads the building. The building features a front gable roof with moderate eaves and eave returns. Windows are vinyl, mostly 1:1 sash, in their original openings. A partial-width gabled front porch has classical columns and eave returns.

Cultural Data

The first known owner and occupant of the house, according to the 1930 Census, was Wilbur Coit. Wilbur worked as a teacher for a public school. The 1940 Census then listed William Peck as owner of the house. William worked as a mail carrier.

4711 5TH AVE NE

Historic name: Unknown Secondary building: None Year Built: ca. 1998 Style: No Style

Status: Non Contributing Architect/Builder:

Unknown/Unknown

Status: Contributing

Unknown/Unknown

Parcel: 8818900385 Plat: UNIVERSITY HILL TRS

2ND DIV, block 3 lots 28

Description

Built ca. 1998 according to the King County Assessor, this 2 story house features a concrete foundation supporting the platform structure. Horizontal boards clad the building. The building features a hipped roof with a full-width two car attached garage on the main elevation. Windows are vinyl horizontal sliders.

Cultural Data

This building was constructed outside of the period of significance for the historic district.

4715 5TH AVE NE

Historic name: Storey,

William, House

Secondary building: None

Year Built: ca. 1914

Style: Craftsman

Status: Contributing

Architect/Builder: Unknown/Unknown

Parcel: 8818900380 Plat: UNIVERSITY HILL TRS

2ND DIV, block 3 lots 27

OMB No. 1024-0018

Name of Property County and State

Description

Built ca. 1914 according to the King County Assessor, this 1 story Craftsman bungalow features a concrete foundation supporting the platform structure. Wood clapboards clad the building. The building features a front gable roof with moderate eave overhangs, slim bargeboards, and rakeboards. A partial-width gable front porch has clusters of wood posts. A clinker brink chimney is present on a side elevation. Windows are vinyl single hung sash with grids in the upper sash.

Cultural Data

The first known owner and occupant of the house, according to the 1920 Census, was William Storey. William worked as an auditor for a steamship company. The 1930 and 1940 census records listed Arthur Fitzpatrick as owner and occupant of the house. Arthur worked as a marine engineer.

4719 5TH AVE NE

Historic name: Unknown Year Built: ca. 1922 Status: Non Contributing Secondary building: None Style: No Style Architect/Builder: Unknown/Unknown

Parcel: 8818900375 Plat: UNIVERSITY HILL TRS 2ND DIV, block 3 lots 26

Description

Built ca. 1922 according to the King County Assessor, this 1.5 story, house features a concrete foundation supporting the platform structure. Vinyl clads the building. The building features a cross gable roof. The windows are vinyl.

Cultural Data

The 1930 Census listed Harrison Newkirk as the renter of the house. Harrison worked as a bookkeeper for a shipyard. The 1940 Census listed William Sherick as the renter of the house. William was born in Canada amd worked as a sales manager for a manufacturing company.

4721 5TH AVE NE

Historic name: Foye, William, Year Built: ca. 1913 Status: Non Contributing

House

Secondary building: None Style: No Style Architect/Builder: Unknown/Unknown

Parcel: 8818900370 Plat: UNIVERSITY HILL TRS

2ND DIV, block 3 lots 25

Description

Built ca. 1913 according to the King County Assessor, this 1.5 story house was constructed as a single family house but converted to a multifamily dwelling. Vinyl clads the building. The building features a side gable roof with a shed roof dormer. The windows are vinyl horizontal sliders in enlarged openings.

Cultural Data

The first known owner and occupant of the house, according to the 1920 and 1930 census records, was William Foye. William worked as a book keeper for a building company. The 1940 Census listed Logan Rector as the owner of the house. Logan worked as a municipal inspector.

4725 5TH AVE NE

Historic name: Little, Monroe,

House

Secondary building: Non

Contributing

Parcel: 8818900365

Year Built: ca. 1913 Status: Non Contributing

Style: Craftsman Architect/Builder: Unknown/Unknown

Plat: UNIVERSITY HILL TRS 2ND DIV, block 3 lots 24

OMB No. 1024-0018

Name of Property County and State

Description

Built ca. 1913 according to the King County Assessor, this 1.5 story Craftsman style house was constructed as a single family house and converted to a multifamily dwelling. Wood clapboards clad the building. The building features a side gable roof with moderate eave overhangs and rafter tails. A hipped roof dormer projects from the slope of the roof on the main elevation. The full-width recessed porch has been enclosed. Windows are vinyl, with some enlarged and some original window openings.

Cultural Data

The first known owner and occupant, according to the 1920 and 1930 census records, was Monroe Little who worked as a dancing teacher and later in real estate. The 1940 Census then listed Spenser West as the owner of the house. Spencer worked as a captain of a marine ship.

4731 5TH AVE NE

Historic name: Zeran, Berstrom, House

Secondary building: Non

Contributing

Parcel: 8818900360

Style: Craftsman

Year Built: ca. 1914

2ND DIV, block 3 lots 23

Plat: UNIVERSITY HILL TRS

Description

Built ca. 1914 according to the King County Assessor, this 1.5 story Craftsman style house features a concrete foundation supporting the platform structure. Vinyl clads the building. The building features a cross gable roof with brackets. A full-width recessed front porch has porch supports clad in vinyl. Windows are vinyl, fixed and 1:1 sash.

Cultural Data

The first known owner and occupant of the house, according to the 1920 Census, was Berstrom Zeran. Berstrom worked as a salesman for a butter and eggs company. The 1930 Census listed G. M. Blake as the renter of the house and employed as a miner.

4733 5TH AVE NE

Historic name: Brown, Lowell,

House

Secondary building: None

Year Built: ca. 1928

Style: Craftsman

Status: Contributing

Status: Non Contributing

Architect/Builder:

Unknown/Unknown

Architect/Builder: Unknown/Unknown

Parcel: 8818900355 Plat: UNIVERSITY HILL TRS

2ND DIV, block 3 lots 22

Description

Built ca. 1928 according to the King County Assessor, this 1 story Craftsman style bungalow features a concrete foundation supporting the platform structure. Shingles clad the building. The building features a front gable roof with large brackets and rafter tails. Windows are wood sash; the large window set on the main elevation features a leaded glass transom. A partial-width recessed front porch has been infilled.

Cultural Data

The first known owner and occupant of the house, according to the 1930 and 1940 census records, was Lowell J. Brown. Lowell worked as an electrical engineer for a power plant and later a public utility company.

4739 5TH AVE NE

Historic name: Unknown Secondary building: None

Year Built: ca. 1912 Style: Craftsman Status: Contributing Architect/Builder: Unknown/Unknown

Parcel: 8818900350 Plat: UNIVERSITY HILL TRS

2ND DIV, block 3 lots 21

OMB No. 1024-0018

Name of Property County and State

Description

Built ca. 1912 according to the King County Assessor, this 1 story Craftsman style bungalow features a concrete foundation supporting the platform structure. Asbestos shingles clad the building and obscure original trim elements. The building features a front gable roof with large brackets. Windows are wood with three horizontal lites. It appears there may have been a recessed front porch that has been enclosed.

Cultural Data

The 1920 Census listed Charles B. Smith as the renter of the house and employed as an engineer. The 1930 Census listed Beulah Smith as the renter of the house. The 1940 Census listed John Daugert as the owner of the house. John worked as a bus operator for city transit.

4743 5TH AVE NE

Historic name: Sandry, Year Built: ca. 1912 Status: Contributing

Thomas, House

Secondary building: None Style: Craftsman Architect/Builder: Unknown/Unknown

Parcel: 8818900345 Plat: UNIVERSITY HILL TRS

2ND DIV, block 3 lots 20

Description

Built ca. 1912 according to the King County Assessor, this 1 story Craftsman style bungalow features a concrete foundation supporting the platform structure. Vinyl clads the building. The building features a front gable roof with a partial-width gabled front porch. Windows are wood.

Cultural Data

The 1920 and 1930 census records listed Thomas Sandry as the owner of the house. Thomas was born in England and immigrated in 1889. Thomas worked as an agent of real estate and later a salesman at a power and light company.

4747 5TH AVE NE

Historic name: Smith, Ralph, Year Built: ca. 1913 Status: Contributing

House

Secondary building: None Style: Craftsman Architect/Builder: Unknown/Unknown

Parcel: 8818900340 Plat: UNIVERSITY HILL TRS

2ND DIV, block 3 lots 18-19

Description

Built ca. 1913 according to the King County Assessor, this 1.5 story Craftsman style house features a concrete foundation supporting the platform structure. Horizontal board clads the building. The building features a side gable roof. Windows are wood.

Cultural Data

The 1920 and 1940 census records listed Ralph B. Smith as the owner of the house. Ralph worked as a marine engineer and later a machinist for a navy yard.

4751 5TH AVE NE

Historic name: Unknown Year Built: ca. 1993 Status: Non Contributing

Secondary building: None Style: No Style Architect/Builder: Unknown/Unknown

Parcel: 8818900322 Plat: UNIVERSITY HILL TRS

2ND DIV, block 3 lots 18

Description

Built ca. 1993 according to the King County Assessor, this 2-story house features a concrete foundation supporting the platform structure. Cement fiber board clads the building. The building features a front gable roof. Windows are vinyl. The

OMB No. 1024-0018

WALLINGFORD-MERIDIAN STREETCAR HISTORIC DISTRICT

Name of Property County and State

house has a single car attached garage.

Cultural Data

This building was constructed outside of the period of significance for the historic district.

4753 5TH AVE NE

Historic name: Unknown Year Built: ca. 1993 Status: Non Contributing Secondary building: None Style: No Style Architect/Builder: Unknown/Unknown

Parcel: 8818900322 Plat: UNIVERSITY HILL TRS 2ND DIV, block 3 lots 17

Description

Built ca. 1993 according to the King County Assessor, this 2-story house features a concrete foundation supporting the platform structure. Horizontal board clads the building. The building features a front gable roof. Windows are vinyl. A two car attached garage is present at street level. The house is the same design as 4757 5th Avenue NE next door.

Cultural Data

This building was constructed outside of the period of significance for the historic district.

4757 5TH AVE NE

Historic name: Unknown Year Built: ca. 1993 Status: Non Contributing Secondary building: None Style: No Style Architect/Builder: Unknown/Unknown

Parcel: 8818900321 Plat: UNIVERSITY HILL TRS 2ND DIV, block 3 lots 16

Description

Built ca. 1993 according to the King County Assessor, this 2-story house features a concrete foundation supporting the platform structure. Horizontal board clads the building. The building features a front gable roof. Windows are vinyl. A two car attached garage is present at street level. The house is the same design as 4753 5th Avenue NE next door.

Cultural Data

This building was constructed outside of the period of significance for the historic district.

NE 46TH STREET

102 NE 46TH ST

Historic name: Cohen, Jessie, Year Built: ca. 1912 Status: Non Contributing

House

Secondary building: Non Style: No Style Architect/Builder: Unknown/Unknown

Parcel: 8818400825 Plat: UNIVERSITY HILL TRS.

block 6 lots 39-40

Description

Built ca. 1912 according to the King County Assessor, this 1 story bungalow features a concrete foundation supporting the platform structure. Cement fiber board clads the building. The building features a cross gable roof. Windows are wood and vinyl. The materials and appearance of the building's exterior have been significantly altered.

Cultural Data

The 1920 Census listed Jessie Cohen as the owner and occupant of the house. Jessie worked as a clerk for a cigar store. The 1930 Census listed Peter Anderson as the renter of the house. Peter worked as an auditor for a night school. The 1940 Census listed John Wollenschlager as the renter of the house. John worked as a musician at a radio station.

OMB No. 1024-0018

Name of Property County and State

103 NE 46TH ST

Status: Contributing Historic name: Unknown Year Built: ca. 1909 Architect/Builder: Secondary building: **Style: Craftsman** Unknown/Unknown Contributing

Parcel: 8818400065 Plat: UNIVERSITY HILL TRS,

block 1 lots 13

Description

Built ca. 1909 according to the King County Assessor, this 1.5 story Craftsman style house features a concrete foundation supporting the platform structure. Wood clapboards clad the building with coursed wood shingles on the dormers. The building features a side gable roof with broad eaves and bargeboards. A partial-width porch is supported by wood pillars on a low porch wall. Windows are vinyl in the original openings.

Cultural Data

The 1910 Census listed E.J. Hallett as owner and occupant of the house. They were self-employed. The 1920 Census listed Anna Saunders as the owner and occupant of the house. Anna worked as a stenographer for an oil company. The 1940 Census listed Jack Pollock as the owner and occupant of the house. Jack was born in Ireland and worked as a salmon labeler for a fish company.

106 NE 46TH ST

Historic name: Bracken. Year Built: ca. 1917 Status: Contributing

Louis, House

Secondary building: Non Style: Classical Revival Architect/Builder: Unknown/Unknown

Contributing

Parcel: 8818400820 Plat: UNIVERSITY HILL TRS E.

block 6 lots 39-40

Description

Built ca. 1917 according to the King County Assessor, this 1 story Classical Revival style bungalow features a concrete foundation supporting the platform structure. Coursed wood shingles clad the building. The building features a hip roof with a boxed eaves and a frieze board above the windows. A partial-width gabled porch is supported by classical columns. Windows are wood.

Cultural Data

The 1920 Census listed Louis D. Bracken as the owner and occupant of the house. Louis worked as a pharmacist for a drug company. The 1930 Census listed Harry Wilson as the owner and occupant of the house. Harry worked as a chiropodist for a foot specialist. The 1940 Census listed Elsworth White as the owner and occupant of the house. Elsworth worked as a meat cutter as owner of the business.

Unknown/Unknown

N 46TH STREET

1400 N 46TH ST

Historic name: Unknown Year Built: ca. 1961 **Status: Non Contributing** Secondary building: None Architect/Builder: Style: No Style

Parcel: 6865200805 Plat: PORTERFIELDS ADD,

block 16 lot 7

Description

Built ca. 1961 according to the King County Assessor, this 2-story multifamily building features a concrete foundation supporting the platform structure. Stucco clads the building. The building features a flat roof with parapet. Windows are vinyl.

Cultural Data

This building was constructed outside of the period of significance for the historic district.

OMB No. 1024-0018

KING COUNTY, WA Name of Property County and State

1401 N 46TH ST

Year Built: ca. 1920 Historic name: Russell, Lissie, Status: Contributing

Secondary building: None Style: Craftsman Architect/Builder: Unknown/Unknown

Parcel: 6865200860 Plat: PORTERFIELDS ADD,

block 17 lot 6

Description

Built ca. 1920 according to the King County Assessor, this 1.5 story Craftsman style house features a concrete foundation supporting the platform structure. Wood lap siding clads the building. The building features a cross gable roof with decorative modillions and bargeboards. A partial-width, mostly recessed proch is highlighted by a gabled roof and square pillars on brick piers. Windows are vinyl, primarily 1:1 and fixed sash, but in the original openings.

Cultural Data

The 1930 Census listed Lissie Russell as the owner of the house. The 1940 Census listed Edwin Zimmerman as the renter of the house. Edwin worked as a service station operator at a retail gas and service station.

1405 N 46TH ST

Historic name: Bailey, Year Built: ca. 1922 Status: Contributing

Charles, House

Secondary building: Style: Craftsman Architect/Builder: Contributing Unknown/Unknown

Plat: PORTERFIELDS ADD, Parcel: 6865200856

block 17 lots 5,6

Description

Built ca. 1922 according to the King County Assessor, this 1.5 story Craftsman style house features a concrete foundation supporting the platform structure. Wood lap siding clads the building. The building features a front gable roof with eave returns. A partial-width gabled front porch with eave returns features square pillars with capitals on brick piers with a brick porch wall. Windows are anodized bronze aluminum in the original openings. A detached basement/street-level garage is present at the front of the lot.

Cultural Data

The 1930 Census listed Charles Bailey as the owner and occupant of the house. Charles worked as an accountant for a securities company. The 1940 Census listed Zena King as the owner and occupant of the house. Zena worked as a pastry cook for a department store.

1406 N 46TH ST

Historic name: Kearney, Year Built: ca. 1924 Status: Contributing

Herbert, House

Secondary building: None Architect/Builder: Style: Colonial Revival Unknown/Unknown

Parcel: 6865200810 Plat: PORTERFIELDS ADD.

block 16 lots 8

Description

Built ca. 1924 according to the King County Assessor, this 1.5 story Colonial Revival bungalow features a concrete foundation supporting the platform structure. Horizontal board clads the building. The building features a clipped side gable roof with moderate eaves and slim bargeboards. A partial-width clipped gable front porch is supported by pillars with capitals. A basement-level garage is present on the main elevation. Windows are wood protected by storm windows.

Cultural Data

The 1930 and 1940 census records listed Herbert Kearney as the owner and occupant of the house. Herbert was born in Canada and immigrated in 1890. Herbert worked as a retail salesman for an oil company.

OMB No. 1024-0018

WALLINGFORD-MERIDIAN STREETCAR HISTORIC DISTRICT

Name of Property County and State

1409 N 46TH ST

Historic name: Unknown Year Built: ca. 1923 Status: Contributing Secondary building: Style: Colonial Revival Architect/Builder: Unknown/Unknown

Parcel: 6865200855 Plat: PORTERFIELDS ADD,

block 17 lots 5

Description

Built ca. 1923 according to the King County Assessor, this 1.5 story Colonial Revival bungalow features a concrete foundation supporting the platform structure. Horizontal board clads the building. The building features a side gable roof with moderate eaves, slim bargeboards, and eave returns. A partial-width gable front porch with eave returns is supported by turned posts. Windows are vinyl in the original openings. A shared detached garage is present at the rear of the lot.

Cultural Data

The 1930 and 1940 census records listed Victor Jensen as the owner and occupant of the house. Victor worked as a machinist for a ship repair.

1410 N 46TH ST

Historic name: Haakensen, Year Built: ca. 1924 Status: Non Contributing

Simon and Anna, House

Secondary building: None Style: Craftsman Architect/Builder: Unknown/Unknown

Parcel: 6865200811 Plat: PORTERFIELDS ADD,

block 16 lots 8-9

Description

Built ca. 1924 according to the King County Assessor, this 1 story Craftsman bungalow features a concrete foundation supporting the platform structure. Asbestos shingles clad the building. The building features a front gable roof with bargeboards and exposed purlins. The gabled front porch is supported by replacement wrought iron porch supports. The main elevation has been altered to create living space below. Windows are vinyl.

Cultural Data

The 1930 Census listed Simon Haakensen as the owner and occupant of the house. Simon was born in Norway and immigrated in 1907. Simon worked as a fisherman for a market. The 1940 Census listed Anna Haakensen as the household head and owner of the house. Anna was born in Norway and worked doing day work at a private home.

1411 N 46TH ST

Historic name: Thorkelson, Year Built: ca. 1922 Status: Contributing

Benjamin, House

Secondary building: Style: Craftsman Architect/Builder: Contributing Unknown/Unknown

Parcel: 6865200850

Plat: PORTERFIELDS ADD,

block 17 lots 4

Description

Built ca. 1922 according to the King County Assessor, this 1.5 story Craftsman style house features a concrete foundation supporting the platform structure. Narrow reveal vinyl siding clads the building. The building features a front gable roof with bargeboards and brackets. A partial-width, mostly recessed porch is highlighted by a gabled roof supported by wood pillars on a low porch wall. Original window openings remain with some original wood windows with leaded upper sash.

Cultural Data

The 1930 and 1940 census records listed Benjamin Thorkelson as the owner and occupant of the house. Benjamin worked as a salesman for a bakery and later a wholesale grocery.

OMB No. 1024-0018

Name of Property County and State

1412 N 46TH ST

Historic name: Oldham, Year Built: ca. 1924 Status: Contributing

David, House

Secondary building: None Style: Colonial Revival Architect/Builder: Unknown/Unknown

Parcel: 6865200815 Plat: PORTERFIELDS ADD,

block 16 lots 9

Description

Built ca. 1924 according to the King County Assessor, this 1 story Craftsman bungalow features a concrete foundation supporting the platform structure. Wood lap siding clads the building. The building features a clipped front gable roof with bargeboards and exposed purlins. The clipped gable front porch is supported by replacement wrought iron porch supports. Windows are vinyl. A basement-level garage is present on the main elevation.

Cultural Data

The 1930 Census listed David Oldham as the owner and occupant of the house. David worked as a salesman for a gas company. The 1940 Census listed Harry Galber as the owner and occupant of the house. Harry worked as a chemist for industrial chemists.

1415A N 46TH ST

Historic name: Unknown Year Built: ca. 2020 Status: Non Contributing

Secondary building: None Style: No Style Architect/Builder: Unknown/Unknown

Parcel: 6865200845 Plat: PORTERFIELDS ADD,

block 17 lots 3-4

Description

Built ca. 2020 according to the King County Assessor, this 3-story, multifamily building features a concrete foundation supporting the platform structure. Fiber cement board clads the building. The building features a flat roof with parapet. Windows are steel.

Cultural Data

This building was constructed outside of the period of significance for the historic district.

1415B N 46TH ST

Historic name: Unknown Year Built: ca. 2020 Status: Non Contributing

Secondary building: None Style: No Style Architect/Builder: Unknown/Unknown

Parcel: 6865200846 Plat: PORTERFIELDS ADD,

block 17 lots 3-4

Description

Built ca. 2020 according to the King County Assessor, this 3-story, multifamily building features a concrete foundation supporting the platform structure. Fiber cement board clads the building. The building features a flat roof with parapet. Windows are steel.

Cultural Data

This building was constructed outside of the period of significance for the historic district.

1419 N 46TH ST

Historic name: Stevens, Carl, Year Built: ca. 1920 Status: Contributing

House

Secondary building: Style: Craftsman Architect/Builder: Contributing Unknown/Unknown

Parcel: 6865200840 Plat: PORTERFIELDS ADD,

101

OMB No. 1024-0018

Name of Property County and State

block 17 lots 2-3

Description

Built ca. 1920 according to the King County Assessor, this 1 story Craftsman style bungalow features a concrete foundation supporting the platform structure. Vinyl clads the building. The building features a side gable roof with bargeboards and brackets. Windows are wood. A partial-width gabled porch has decorative bargeboards in the gable end. Tapered posts on tall piers support the porch. A detached garage is present at the rear of the lot.

Cultural Data

The 1930 and 1940 census records listed Carl Stevens as the owner and occupant of the house. Carl worked as a master mariner for a steamship and later a ferry on inland waters.

1422 N 46TH ST

Historic name: Buchan.

George, House

Secondary building: None

Parcel: 6865200825

Year Built: ca. 1919

Style: Craftsman

Plat: PORTERFIELDS ADD,

block 16 lots 11

Description

Built ca. 1919 according to the King County Assessor, this 1.5 story Craftsman style house features a concrete foundation supporting the platform structure. Wood clapboards and coursed wood shingles clad the building. The building features a side gable roof with bargeboards and brackets. Gabled dormers project from the main slope of the roof. A partial-width gabled porch is supported by wood posts on brick piers with a brick porch wall. Windows are primarily wood multi-lite over one sash. Windows are wood.

Cultural Data

The 1920, 1930, and 1940 census records listed George Buchan as the owner and occupant of the house. George was born in Scotland and immigrated in 1902. George worked as a baker for a bakery.

1425 N 46TH ST

Historic name: Unknown Secondary building: Non

Contributing

Parcel: 6865200836

Year Built: ca. 1918

Style: Craftsman

Status: Contributing Architect/Builder: Unknown/Unknown

Plat: PORTERFIELDS ADD,

block 17 lots 1-2

Description

Built ca. 1918 according to the King County Assessor, this 1 story Craftsman style bungalow features a concrete foundation supporting the platform structure. Aluminum siding clads the building. The building features a side gable roof with slim bargeboards and brackets. A partial-width gabled porch is supported by wood posts on brick piers. Windows are wood, primarily 1:1 sash.

Cultural Data

The 1930 Census listed William Lukeus as the renter of the house. William was born in Holland and immigrated in 1883. William worked as a salesman for a building tile. The 1940 Census listed Marie Harmon as the renter of the house.

1428 N 46TH ST

Historic name: Unknown Secondary building: None

Year Built: ca. 1921 **Style: Colonial Revival** Status: Contributing Architect/Builder: Unknown/Unknown

Status: Contributing

Architect/Builder: Unknown/Unknown

Parcel: 6865200831 Plat: PORTERFIELDS ADD,

block 16 lots 12

OMB No. 1024-0018

Name of Property County and State

Description

Built ca. 1921 according to the King County Assessor, this 1 story Colonial Revival style bungalow features a concrete foundation supporting the platform structure. Narrow reveal vinyl siding clads the building. The building features a clipped side gable roof. A clipped gable porch hood is carried on large modillions and features eave returns. Windows are vinyl but in the original openings.

Cultural Data

The 1920 Census listed Alvin Stone as the owner and occupant of the house. Alvin worked as a machinist in a shipyard. The 1930 Census listed Claude Shelton as the renter of the house. The 1940 Census listed Hugh Hogdahl as the renter of the house. Hugh worked as a longshoreman for a longshoreman's association.

1603 N 46TH ST

Historic name: Woodlawn Year Built: ca. 1926 Status: Contributing

Crest Apartments
Secondary building: Style: Tudor Revival Architect/Builder:
Contributing Unknown/Unknown

Parcel: 4083803125 Plat: LAKE UNION 2ND ADD,

block 20 lots 10-11-12

Description

Built ca. 1926 according to the King County Assessor, this 2 story Tudor Revival low-rise apartment block features a concrete foundation supporting the platform structure. Red brick clads the building. The building features a flat roof with parapet. Tan colored brick soldier courses and rowlocks highlight the window openings and create a decorative pattern on the wall surface. The entrance is highlighted by a wood pediment with brick framing. The front door is wood with a large lite, framed by leaded glass sidelights and transom. Windows are vinyl, fixed and 1:1 sash, in the original openings.

Cultural Data

Known occupants of the apartment building include Frank Van Tress, a traveling salesman, and family in 1930 and Canadian Joseph Dow, transfer company manager, and family in 1940.

1606 N 46TH ST

Historic name: Unknown
Secondary building: None
Style: No Style
Style: No Style
Style: No Style
Architect/Builder:
Unknown/Unknown

Parcel: 4083802126 Plat: LAKE UNION 2ND ADD,

block 13 lots 16-17

Description

Built ca. 2013 according to the King County Assessor, this 3-story multifamily building features a concrete foundation supporting the platform structure. Cement fiber board clads the building. The building features a flat roof with parapet. Windows are aluminum.

Cultural Data

This building was constructed outside of the period of significance for the historic district.

1609 N 46TH ST

Historic name: Wallingford Year Built: ca. 1925 Status: Contributing

Arms

Secondary building: Style: Tudor Revival Architect/Builder: Contributing Unknown/Unknown

Parcel: 4083803110 Plat: LAKE UNION 2ND ADD,

block 20 lots 8-9-10

Description

Built ca. 1925 according to the King County Assessor, this 3-story Tudor Revival low-rise apartment block features a

OMB No. 1024-0018

WALLINGFORD-MERIDIAN STREETCAR HISTORIC DISTRICT

KING COUNTY, WA

OMB No. 1024-0018

Name of Property

County and State

concrete foundation supporting the platform structure. Red brick clads the building. The building features a flat roof with parapet. Tan colored brick soldier courses and rowlocks highlight the window openings and create a decorative pattern on the wall surface. The entrance is highlighted by a sandstone door surround. The front door is wood with a large lite framed by sidelights. Windows are 1:1 vinyl sash in the original openings.

Cultural Data

Known occupant of the apartment building included Thomas Ireland, an operator for a manufacturing company.

1610 N 46TH ST

Historic name: Unknown **Status: Non Contributing** Year Built: ca. 2013

Architect/Builder: Secondary building: None Style: No Style Unknown/Unknown

Parcel: 4083802126 Plat: LAKE UNION 2ND ADD,

block 13 lots 16-17

Description

Built ca. 2013 according to the King County Assessor, this 3-story multifamily building features a concrete foundation supporting the platform structure. Horizontal board clads the building. The building features a flat roof with parapet. Windows are vinyl.

Cultural Data

This building was constructed outside of the period of significance for the historic district.

1614 N 46TH ST

Historic name: Unknown Year Built: ca. 2008 **Status: Non Contributing**

Secondary building: None Style: No Style Architect/Builder: Unknown/Unknown

Parcel: 4083802136 Plat: LAKE UNION 2ND ADD,

block 13 lots 18-21

Description

Built ca. 2008 according to the King County Assessor, this 2.5 story multifamily building features a concrete foundation supporting the platform structure. Horizontal board clads the building. The building features a cross gable roof. Windows are vinyl.

Cultural Data

This building was constructed outside of the period of significance for the historic district.

1615 N 46TH ST

Historic name: Unknown Year Built: ca. 1914 **Status: Contributing** Architect/Builder: Secondary building: None Style: Craftsman Unknown/Unknown

Parcel: 4083803100 Plat: LAKE UNION 2ND ADD.

block 20 lots 6,7

Description

Built ca. 1914 according to the King County Assessor, this 1.5 story Craftsman style house features a concrete foundation supporting the platform structure. Horizontal board clads the building. The building features a side gable roof with exposed rafter tails and brackets. A gabled dormer projects from the main slope of the roof. A partial-width recessed porch is supported by square pillars on low piers. Windows are a mix of original and replacement. Original windows are wood with decorative upper sashes.

Cultural Data

This house seems to have been a rental for some time. The 1920 Census listed Thomas Marshall as the renter of the house. Thomas worked as a sales manager of a produce company. The 1930 Census listed Ethel Carnes as the renter of

Name of Property

KING COUNTY, WA

OMB No. 1024-0018

County and State

the house. Ethel worked as a stenographer for an insurance office. The 1940 Census listed Charles Fischer as the renter of the house. Charles worked as a time keeper for an airplane manufacturer.

1616 N 46TH ST

Historic name: Unknown Year Built: ca. 2008 Status: Non Contributing

Secondary building: None Style: No Style Architect/Builder: Unknown/Unknown

Parcel: 4083802147 Plat: LAKE UNION 2ND ADD,

block 13 lots 18-22

Description

Built ca. 2008 according to the King County Assessor, this 2.5 story multifamily building features a concrete foundation supporting the platform structure. Horizontal board clads the building. The building features a cross gable roof. Windows are vinyl.

Cultural Data

This building was constructed outside of the period of significance for the historic district.

1618 N 46TH ST

Historic name: Unknown Year Built: ca. 2008 Status: Non Contributing

Secondary building: None Style: No Style Architect/Builder: Unknown/Unknown

Parcel: 4083802149 Plat: LAKE UNION 2ND ADD,

block 13 lots 18-23

Description

Built ca. 2008 according to the King County Assessor, this 2.5 story multifamily building features a concrete foundation supporting the platform structure. Horizontal board clads the building. The building features a cross gable roof. Windows are vinyl.

Cultural Data

This building was constructed outside of the period of significance for the historic district.

1619 N 46TH ST

Historic name: Mohn, John, Year Built: ca. 1914 Status: Contributing

House

Secondary building: None Style: Craftsman Architect/Builder: Unknown/Unknown

Parcel: 4083803090 Plat: LAKE UNION 2ND ADD,

block 20 lots 5,6

Description

Built ca. 1914 according to the King County Assessor, this 1 story Craftsman bungalow was constructed as a single family house but converted to a multifamily dwelling. Wood lap siding and coursed wood shingles clad the building. The building features a cross gable roof with bargeboards and brackets. Full-width recessed porch is supported by square pillars on low piers. Windows are wood with decorative upper sashes.

Cultural Data

The 1930 and 1940 census records listed John Mohn as the owner of the house. John was born in Germany and immigrated in 1896. John worked as a printer for a job shop and later a shop foreman at a commercial print shop.

1620 N 46TH ST

Historic name: Unknown
Secondary building: None
Style: No Style
Style: No Style
Status: Non Contributing
Architect/Builder:
Unknown/Unknown

105

KING COUNTY, WA Name of Property County and State

Parcel: 4083802145 Plat: LAKE UNION 2ND ADD,

block 13 lots 18-24

Description

Built ca. 2008 according to the King County Assessor, this 2.5 story multifamily building features a concrete foundation supporting the platform structure. Horizontal board clads the building. The building features a cross gable roof. Windows are vinyl.

Cultural Data

This building was constructed outside of the period of significance for the historic district.

1624 N 46TH ST

Year Built: ca. 1922 Status: Contributing Historic name: Haag, John,

House

Architect/Builder: Secondary building: None Style: Dutch Colonial Revival Unknown/Unknown

Parcel: 4083802155 Plat: LAKE UNION 2ND ADD.

block 13 lots 22-23-24

Description

Built ca. 1922 according to the King County Assessor, this 1.5 story Dutch Colonial Revival style house features a concrete foundation supporting the platform structure. Wood lap siding clads the house with clapboards on the dormers. The building features a gambrel roof with large shed roof dormers and boxed eaves. A centered, partial-width porch has a gabled pediment roof supported by classical columns. Windows are wood single hung sash, mostly 6:1 sash.

Cultural Data

The 1930 and 1940 census records listed John Haag as the owner and occupant of the house. John worked as a policeman for a city before a promotion to police captain for the City of Seattle.

1702 N 46TH ST

Historic name: Lincoln, Hiram, Year Built: ca. 1908 Status: Contributing

Architect/Builder: Secondary building: None Style: Classical Revival Unknown/Unknown

Parcel: 4083802255 Plat: LAKE UNION 2ND ADD,

block 14 lots 11-12

Description

Built ca. 1908 according to the King County Assessor, this 2-story Classical Revival style house features a concrete foundation supporting the platform structure. Horizontal boards and decorative shingles clad the building. The building features a hip roof with broad eaves and rafter tails. A partial-width mostly recessed porch is highlighted by a shallow hip roof at the building's corner. A classical column supports the porch corner. Windows are wood, mostly 1:1 sash. Some windows have decorative upper sashes.

Cultural Data

The 1910, 1920, 1930, and 1940 census records Census listed Hiram R. Lincoln as the occupant of the house. In 1910 Hiram rented, but owned the house by 1920. Hiram worked in real estate, then as a house painter.

1706 N 46TH ST

Historic name: Unknown Year Built: ca. 1966 **Status: Non Contributing** Architect/Builder: Secondary building: None Style: Modern Unknown/Unknown

Parcel: 4083802265 Plat: LAKE UNION 2ND ADD,

block 14 lots 13-14

OMB No. 1024-0018

WALLINGFORD-MERIDIAN STREETCAR HISTORIC DISTRICT

Name of Property County and State

Description

Built ca. 1966 according to the King County Assessor, this 3-story Modern style multifamily building features a concrete foundation supporting the platform structure. Stucco clads the building. The building features a flat roof with eaves. Windows are aluminum.

Cultural Data

This building was constructed outside of the period of significance for the historic district.

1710 N 46TH ST

Historic name: Phillips, Carl, Year Built: 1919 Status: Contributing

House

Secondary building: Non Style: Craftsman Architect/Builder: Contributing Unknown/Unknown

Parcel: 4083802275 Plat: LAKE UNION 2ND ADD,

block 14 lots 15-16

Description

Built in 1919 according to the King County property record card, this 1.5 story Craftsman style house features a concrete foundation supporting the platform structure. Horizontal board and coursed shingles clad the building. The building features a side gable roof with bargeboards, brackets, and rafter tails. A partial-width gabled porch is supported by wood pillars on tapered piers. Windows are wood, mostly 6:6 single hung sash.

Cultural Data

The 1920 Census listed Carl Phillips as the owner and occupant of the house. Carl worked as a teller for a bank. The 1930 and 1940 census records listed Sidney Duff as the owner and occupant of the house. Sidney worked as an operator for City Light and Power.

1716 N 46TH ST

Historic name: Unknown Year Built: ca. 1921 Status: Contributing Secondary building: None Style: Colonial Revival Architect/Builder: Unknown/Unknown

Parcel: 4083802285 Plat: LAKE UNION 2ND ADD,

block 14 lots 16-17-18

Description

Built ca. 1921 according to the King County Assessor, this 1 story Colonial Revival style bungalow features a concrete foundation supporting the platform structure. Horizontal board clads the building. The building features a clipped front gable roof with eave returns. A partial-width clipped gable porch is supported by wood pillars on piers. Windows are vinyl in the original openings.

Cultural Data

The 1930 Census listed Oscar Hall as the renter of the house. Oscar worked as a machinist for a brass foundry. The 1940 Census listed Roy Keeler as the renter of the house. Roy worked as a clerk at a grocery store.

1722 N 46TH ST

Historic name: Unknown
Secondary building:
Contributing
Year Built: ca. 1921
Status: Contributing
Architect/Builder:
Unknown/Unknown

Parcel: 4083802305 Plat: LAKE UNION 2ND ADD.

block 14 lots 18-19-20

Description

Built ca. 1921 according to the King County Assessor, this 1.5 story Dutch Colonial Revival style house features a concrete foundation supporting the platform structure. Wood lap siding clads the building. The building features a gambrel roof with boxed eaves. A shed roof dormer projects from the street-facing roof slope. A centered, partial-width gabled

OMB No. 1024-0018

WALLINGFORD-MERIDIAN STREETCAR HISTORIC DISTRICT

Name of Property County and State

porch has a curved ceiling with eave returns and classical columns. Windows are wood or compatible replacements in the original openings.

Cultural Data

The 1940 Census listed Nels Lofstrom as the renter of the house. Nels was born in Sweden and worked as a laborer for the WPA clean-up project.

1800 N 46TH ST

Historic name: Carrie, William, Year Built: ca. 1918 Status: Contributing

House

Secondary building: None Style: Classical Revival Architect/Builder: Unknown/Unknown

Parcel: 4083802410 Plat: LAKE UNION 2ND ADD,

block 15 lots 11-12

Description

Built ca. 1918 according to the King County Assessor, this 1 story Classical Revival style bungalow features a concrete foundation supporting the platform structure. Wood T1-11 siding clads the building. The building features a cross gable roof. A gabled porch is supported by wood pillars. Windows are wood, primarily 1:1 sash.

Cultural Data

The 1920, 1930, and 1940 census records listed William Carrie as the owner and occupant of the house. William was born in Scotland and immigrated in 1907. William worked as a machinist in a shipyard, then a machine shop, and later a deck machinery company.

1804 N 46TH ST

Historic name: Terry, Jacob, Year Built: ca. 1918 Status: Non Contributing

House

Secondary building: None Style: Craftsman Architect/Builder: Unknown/Unknown

Parcel: 4083802420 Plat: LAKE UNION 2ND ADD,

block 15 lots 12-13

Description

Built ca. 1918 according to the King County Assessor, this 1.5 story Neo-Classical style house features a concrete foundation supporting the platform structure. Vinyl siding clads the building with decorative shingles in the gable end. The building features a side gable roof with a shed roof dormer. A full-width shed roof porch is supported by wood posts. Windows are vinyl. New cladding obscures the original appearance of the main elevation.

Cultural Data

The 1920 and 1930 census records listed Jacob Terry as the owner and occupant of the house. Jacob worked as a steam fitter in a shipyard and later a salesman for a plumbing company.

1808 N 46TH ST

Historic name: Unknown Year Built: ca. 1952 Status: Non Contributing

Secondary building: Style: Modern Architect/Builder: Contributing Unknown/Unknown

Parcel: 4083802425 Plat: LAKE UNION 2ND ADD,

block 15 lots 14-15

Description

Built ca. 1952 according to the King County Assessor, this 1 story Modern style house features a concrete foundation supporting the platform structure. Brick clads the building. The building features a cross hipped roof. Windows are vinyl.

OMB No. 1024-0018

WALLINGFORD-MERIDIAN STREETCAR HISTORIC DISTRICT

Name of Property County and State

Cultural Data

This building was constructed outside of the period of significance for the historic district.

1812 N 46TH ST

Historic name: Nygren House Secondary building:

Contributing

Parcel: 4083802435

Year Built: ca. 1918 Style: Craftsman

Plat: LAKE UNION 2ND ADD,

block 15 lots 15-16

Description

Built ca. 1918 according to the King County Assessor, this 2-story Craftsman style house features a concrete foundation supporting the platform structure. Vinyl clads the building. The building features a front gable roof with broad eaves and large brackets. A full-width hipped porch is supported by wood pillars on a low porch wall. Windows are vinyl.

Cultural Data

The 1920 Census listed Henning Nygren as the owner and occupant of the house. Henning was born in Sweden and immigrated in 1880. Henning worked as a carpenter for house. The 1930 Census listed Victor Johnson as the owner and occupant of the house. Victor was born in Sweden and immigrated in 1888. Victor worked as a boom man. The 1940 Census listed Fritz Nygren as the owner and occupant of the house. Fritz worked as a joiner for a navy yard.

1814 N 46TH ST

Historic name: Coort, Peter,

Secondary building: None

Parcel: 4083802445

Year Built: ca. 1910

Style: Classical Revival

Plat: LAKE UNION 2ND ADD.

block 15 lots 17-18

Description

Built ca. 1910 according to the King County Assessor, this 1 story Classical Revival style bungalow features a concrete foundation supporting the platform structure. Wood clapboards clad the building. The building features a hip roof with boxed eaves and a frieze board. By the mid-1950s, the original corner front porch with modillions was infilled to increase living space. Windows are vinyl. The house does not look like its original appearance.

Cultural Data

The 1910 and 1920 census records listed Peter Coort as the owner and occupant of the house. Peter was born in Denmark and immigrated in 1886. Peter worked as a cook for a restaurant and later a hotel. The 1930 Census listed Anne Silene as the renter of the house. Anne was born in Sweden and immigrated in 1870.

1818 N 46TH ST

Historic name: Unknown Secondary building: None Year Built: ca. 1910 Style: No Style

Status: Non Contributing Architect/Builder:

Unknown/Unknown

Status: Non Contributing

Architect/Builder: Unknown/Unknown

Parcel: 4083802455 Plat: LAKE UNION 2ND ADD,

block 15 lots 18-19

Description

Built ca. 1910 according to the King County Assessor, this 2.5-story building was constructed as a single family building but converted to a multi-family dwelling. Horizontal board clads the building. The building features a front gable roof with bargeboards. Windows are vinyl. Original style elements and fenestration have been altered.

Cultural Data

No occupancy data was uncovered in census research.

OMB No. 1024-0018

KING COUNTY, WA

Status: Contributing Architect/Builder:

Unknown/Unknown

WALLINGFORD-MERIDIAN STREETCAR HISTORIC DISTRICT

Name of Property County and State

1902 N 46TH ST

Historic name: Albert, Year Built: ca. 1914 Status: Contributing

Charles, House

Secondary building: None Style: Craftsman Architect/Builder: Unknown/Unknown

Parcel: 4083802575 Plat: LAKE UNION 2ND ADD,

block 16 lots 13-14

Description

Built ca. 1914 according to the King County Assessor, this 1.5 story Craftsman style house features a concrete foundation supporting the platform structure. Shingles clad the building. The building features a front gable roof with bargeboards and brackets. Windows are wood. A full-width hipped porch is supported by tapered brick piers.

Cultural Data

The 1930 and 1940 census records listed Charles Albert as the owner and occupant of the house. Charles worked as an inspector at the U.S. government, specifically customs.

1903 N 46TH ST

Historic name: Verah Year Built: 1929 Status: Contributing

Apartments

Secondary building: None Style: Tudor Revival Architect/Builder:

Unknown/Landon Real Estate

OMB No. 1024-0018

KING COUNTY, WA

Co.

Parcel: 4083802715 Plat: LAKE UNION 2ND ADD,

block 17 lots 10-11-12

Description

Built in 1929, this 3-story Tudor Revival style low-rise apartment block features a concrete foundation supporting the platform structure. Brick with decorative patterns at the parapet and in the center bay clad the building. The building features a flat roof with parapet. A sandstone arched surround frames the entrance with a wood door and sidelights and an arched transom. Window openings feature flat arch panels and brick soldier and rowlock courses. Windows are aluminum.

Cultural Data

Landon Real Estate Co.'s Verah Apartments opened in 1929. This three-story brick structure contained six two-room and 13 three-room suites. It cost \$85,000 to build and contained the latest conveniences, including refrigeration and an electric stove, a wall radio, and oil burner heating (Seattle Post-Intelligencer 5/11/1929).

1904 N 46TH ST

Historic name: Shutt, Bert, Year Built: ca. 1914 Status: Contributing

House

Secondary building: Non Style: Craftsman Architect/Builder: Unknown/Unknown

Parcel: 4083802585

Plat: LAKE UNION 2ND ADD,

block 16 lots 14-15

Description

Built ca. 1914 according to the King County Assessor, this 1.5 story Craftsman style house features a concrete foundation supporting the platform structure. Horizontal board clads the building. The building features a front gable roof with bargeboards and brackets. A partial-width gabled porch is supported by wood posts. Windows are wood.

Cultural Data

The 1920 Census listed Bert Shutt as owner and occupant of the house. Bert worked as an electrician. The 1930 Census listed Walter O'Brien as the owner and occupant of the house. Walter worked as a detective for a city. The 1940 Census listed Lynn Mason as the owner and occupant of the house. Lynn worked as an assistant manager at a gas station.

WALLINGFORD-MERIDIAN STREETCAR HISTORIC DISTRICT

Name of Property County and State

1908 N 46TH ST

Historic name: Unknown Year Built: ca. 1914 Status: Contributing Secondary building: None Style: Craftsman Architect/Builder: Unknown/Unknown

Parcel: 4083802595 Plat: LAKE UNION 2ND ADD,

block 16 lots 16-17

Description

Built ca. 1914 according to the King County Assessor, this 1.5 story Craftsman style house features a concrete foundation supporting the platform structure. Wood lap siding and coursed shingles clad the building. The building features a front gable roof with brackets and decorative bargeboards. A full-width shed roof porch is supported by paired posts on a low porch wall. Windows are wood.

Cultural Data

The 1920 Census listed Walter Hummert as the renter of the house. Walter worked as a salesman for a hardware company. The 1930 Census listed Raymond Conover as the renter of the house. Raymond worked as a city fireman. The 1940 Census listed Cassius Williamson as the renter of the house. Cassius worked in clerical in an assessor's office.

1911 N 46TH ST

Historic name: Jack-Lan Year Built: 1929 Status: Contributing

Apartments

Secondary building: Style: Tudor Revival Architect/Builder:

Contributing Unknown/Landon Real Estate

Co.

Parcel: 4083802695 Plat: LAKE UNION 2ND ADD,

block 17 lots 7-8-9

Description

Built in 1929, this 3-story Tudor Revival style low-rise apartment block features a concrete foundation supporting the platform structure. Brick with decorative patterns at the parapet and in the center bay clad the building. The building features a flat roof with parapet with decorative projections. A sandstone Tudor arch surround frames the entrance with a wood door and sidelights. Window openings feature brick soldier and rowlock courses. Windows are aluminum.

Cultural Data

Landon Real Estate Co. completed a third multi-family block in late 1929, the Jack-Lan Apartments. This three-story building had 13 three-room and six two-room suites (*Seattle Times* 10/27/1929).

1912 N 46TH ST

Historic name: McKinley, Year Built: ca. 1914 Status: Contributing

John, House

Secondary building: None Style: Craftsman Architect/Builder: Unknown/Unknown

Parcel: 4083802605 Plat: LAKE UNION 2ND ADD,

block 16 lots 17-18

Description

Built ca. 1914 according to the King County Assessor, this 1.5 story Craftsman style house features a concrete foundation supporting the platform structure. Wood lap siding and coursed shingles clad the building. The building features a front gable roof with bargeboards and large brackets. A partial-width gabled porch is supported by brick pillars on tapered brick piers. Windows are vinyl in the original openings.

Cultural Data

The 1920 and 1930 census records listed John E. McKinley as the owner and occupant of the house. John worked as an engineer for stationery and later a dairy products company. The 1940 Census listed George Stewart as the renter of the house. George worked as a cook at a restaurant.

OMB No. 1024-0018

WALLINGFORD-MERIDIAN STREETCAR HISTORIC DISTRICT

Name of Property County and State

1916 N 46TH ST

Historic name: Unknown Year Built: ca. 2008 Status: Non Contributing

Secondary building: None Style: No Style Architect/Builder: Unknown/Unknown

Parcel: 4083802616 Plat: LAKE UNION 2ND ADD,

block 16 lots 19-20

Description

Built ca. 2008 according to the King County Assessor, this 3-story multifamily building features a concrete foundation supporting the platform structure. Vinyl clads the building. The building features a parallel gable roof. Windows are vinyl.

Cultural Data

This building was constructed outside of the period of significance for the historic district.

1917 N 46TH ST

Historic name: Unknown Year Built: ca. 1913 Status: Contributing Secondary building: None Style: Craftsman Architect/Builder: Unknown/Unknown

Parcel: 4083802685 Plat: LAKE UNION 2ND ADD,

block 17 lots 5-6

Description

Built ca. 1913 according to the King County Assessor, this 1.5 story Craftsman style house was constructed as a single family building but converted to a multi-family dwelling. Wood lap siding and raked cedar shakes clad the building. The building features a side gable roof with bargeboards and rafter tails. A shed roof with brackets shelters the main entry.

Cultural Data

The 1920 Census listed Silas Shipley as the renter of the building. Silas worked as an attorney for a general practice. The 1940 Census listed Wendel Phillips as owner of the house. Wendel worked as a banker as owner of the bank.

1918 N 46TH ST

Historic name: Unknown Year Built: ca. 2008 Status: Non Contributing

Secondary building: None Style: No Style Architect/Builder: Unknown/Unknown

Parcel: 4083802614 Plat: LAKE UNION 2ND ADD,

block 16 lots 19-20

Description

Built ca. 2008 according to the King County Assessor, this 3-story multifamily building features a concrete foundation supporting the platform structure. Vinyl clads the building. The building features a parallel gable roof. Windows are vinyl.

Cultural Data

This building was constructed outside of the period of significance for the historic district.

1920 N 46TH ST

Historic name: Unknown Year Built: ca. 2007 Status: Non Contributing

Secondary building: None Style: No Style Architect/Builder: Unknown/Unknown

Parcel: 4083802623 Plat: LAKE UNION 2ND ADD,

block 16 lots 21-24

Description

Built ca. 2007 according to the King County Assessor, this 3-story multifamily building features a concrete foundation supporting the platform structure. Shingles clads the building. The building features a side gable roof. Windows are vinyl.

OMB No. 1024-0018

WALLINGFORD-MERIDIAN STREETCAR HISTORIC DISTRICT

Name of Property County and State

Cultural Data

This building was constructed outside of the period of significance for the historic district.

2112 N 46TH ST

Historic name: Unknown Year Built: ca. 2013 Status: Non Contributing Secondary building: None Style: No Style Architect/Builder:

Secondary building: None Style: No Style Architect/Builder: Unknown/Unknown

Parcel: 510000530 Plat: BALTIMORE THE ADD,

block 5 lots 5-6-7-8

Description

Built ca. 2013 according to the King County Assessor, this 2-story house features a concrete foundation supporting the platform structure. Cement fiber board clads the building. The building features a flat roof with parapet. Windows are aluminum.

Cultural Data

This building was constructed outside of the period of significance for the historic district.

2115 N 46TH ST

Historic name: Unknown Year Built: ca. 1924 Status: Contributing Secondary building: None Style: Classical Revival Architect/Builder: Unknown/Unknown

Parcel: 510000639 Plat: BALTIMORE THE ADD,

block 6 lots 1-2-3

Description

Built ca. 1924 according to the King County Assessor, this 1 story Classical Revival style bungalow features a concrete foundation supporting the platform structure. Horizontal board clads the building. The building features a hipped roof with a front facing gable and boxed eaves. A pedimented porch hood on modillions shelters the front door. Windows are not original but in original openings

Cultural Data

The 1930 Census listed Valetta Smith as the owner of the house. Valetta worked as a baker for a bakery. The 1940 Census listed Mathilda Johnson as the owner of the house. Mathilda was born in Sweden.

2116 N 46TH ST

Historic name: Unknown Year Built: ca. 1911 Status: Non Contributing

Secondary building: None Style: Craftsman Architect/Builder: Unknown/Unknown

Parcel: 510000540 Plat: BALTIMORE THE ADD,

block 5 lots 5-6-7-8

Description

Built ca. 1911 according to the King County Assessor, this 1 story Craftsman style bungalow features a concrete foundation supporting the platform structure. Aluminum siding clads the building. The building features a front gable roof with brackets. Windows are fixed and replacements. A partial-width front porch was likely a full-width front porch originally. A basement-level garage is present on the main elevation.

Cultural Data

The 1920 Census listed Vine Gaylor as the renter of the house. Vine was born in Canada and worked as a book keeper for a packing company. The 1930 Census listed Emma Reiling as the occupant of the house and the proprietor of an embroidery company. The 1940 Census listed Jack Smart as the renter of the house. Jack was born in England and worked as a repair carpenter in building construction.

OMB No. 1024-0018

Name of Property County and State

2120 N 46TH ST

Historic name: Unknown Year Built: ca. 1911 Status: Contributing Secondary building: None Style: Craftsman Architect/Builder: Unknown/Unknown

Parcel: 510000535 Plat: BALTIMORE THE ADD,

block 5 lots 5-6-7-8

Description

Built ca. 1911 according to the King County Assessor, this 1 story Craftsman bungalow features a concrete foundation supporting the platform structure. Wood clapboards clad the building. The building features a hip roof with broad eaves and exposed rafter tails. Windows are compatible wood replacements in the original openings. A recessed partial-width porch is supported by a tapered panel post on stone piers.

Cultural Data

The 1920 Census listed Theophile Servardo as the owner of the house. Theophile worked as a manager for a can company. The 1940 Census listed Arthur Lundin as owner of the house. Arthur worked as a foreman janitor at an office building.

2208 N 46TH ST

Historic name: Unknown Year Built: ca. 1928 Status: Non Contributing Secondary building: None Style: No Style Architect/Builder:

Unknown/Unknown

Parcel: 510000445 Plat: BALTIMORE THE ADD,

block 4 lots 9-10-11

Description

Built ca. 1928 according to the King County Assessor, this 2-story, house features a concrete foundation supporting the platform structure. Cement fiber board clads the building. The building features a front gable roof. Windows are vinyl. The house has been altered and looks like contemporary construction not a house constructed in the 1920s.

Cultural Data

The 1940 Census listed Clias Morehouse as the renter of the house. Clias worked as a photographer as owner of their own business.

2212 N 46TH ST

Historic name: Bean, Elmo, Year Built: ca. 1915 Status: Contributing

House

Secondary building: None Style: Craftsman Architect/Builder: Unknown/Unknown

Parcel: 510000380 Plat: BALTIMORE THE ADD,

block 4 lots 5-6-7-8

Description

Built ca. 1915 according to the King County Assessor, this 1 story Craftsman style bungalow features a concrete foundation supporting the platform structure. Wood clapboards clad the building. The building features a front gable roof with bargeboards and exposed purlins. A partial-width gabled porch is supported by wood posts. Windows are a mix of vinyl and wood. A basement-level garage is present on the main elevation.

Cultural Data

The 1920 Census listed Elmo Bean as the owner of the building. Elmo worked as a clerk for ship supplies. The 1940 Census listed Helen Peters as the owner of the house.

2215 N 46TH ST

Historic name: Unknown Year Built: ca. 1985 Status: Non Contributing Secondary building: None Style: No Style Architect/Builder:

OMB No. 1024-0018

KING COUNTY, WA

OMB No. 1024-0018

Name of Property

County and State

Unknown/Unknown

Parcel: 510000815 Plat: BALTIMORE THE ADD,

block 7 lots 3-4

Description

Built ca. 1985 according to the King County Assessor, this 2.5 story house features a concrete foundation supporting the platform structure. Horizontal board clads the building. The building features a side gable roof. Windows are aluminum.

Cultural Data

This building was constructed outside of the period of significance for the historic district.

2216 N 46TH ST

Historic name: Berry, Harry, Year Built: ca. 1910 Status: Non Contributing

House

Secondary building: None Style: Craftsman Architect/Builder: Unknown/Unknown

Parcel: 510000390 Plat: BALTIMORE THE ADD.

block 4 lots 5-6-7-8

Description

Built ca. 1910 according to the King County Assessor, this 2-story Craftsman style house features a concrete foundation supporting the platform structure. Cement fiber board clads the building. The building features a complex roof clad in standing seam metal. Windows are aluminum windows.

Cultural Data

The 1920 Census listed Harry A. Berry as the owner of the building. Harry worked as a manager for a packing company. The 1940 Census listed Bert Dunham as the renter of the house. Bert worked as a bookkeeper for a fisheries office.

2219 N 46TH ST

Historic name: Swanberg, Year Built: ca. 1914 **Status: Contributing**

John, House

Secondary building: None Style: Craftsman Architect/Builder: Unknown/Unknown

Parcel: 510000820 Plat: BALTIMORE THE ADD,

block 7 lots 1-2-3

Description

Built ca. 1914 according to the King County Assessor, this 1.5 story Craftsman style house features a concrete foundation supporting the platform structure. Wood clapboards clad the building. The building features a side gable roof with broad eaves and brackets. A partial-width gabled porch is supported by wood posts on tapered piers. Windows are wood 6:1 sash.

Cultural Data

The 1920 Census listed John Swanberg as the owner and occupant of the building. John was born in Sweden and immigrated in 1888. John worked as a dentist. The 1940 Census listed James Carmen as the renter of the house. James worked as a conductor for the railroad.

2220 N 46TH ST

Historic name: Unknown Year Built: ca. 1911 Status: Contributing Architect/Builder: Secondary building: None Style: Craftsman Unknown/Unknown

Parcel: 510000385 Plat: BALTIMORE THE ADD.

block 4 lots 5-6-7-8

Description

Built ca. 1911 according to the King County Assessor, this 1.5 story Craftsman style house features a concrete foundation

WALLINGFORD-MERIDIAN STREETCAR HISTORIC DISTRICT

Name of Property

KING COUNTY, WA

OMB No. 1024-0018

County and State

supporting the platform structure. Horizontal board and decorative shingles clad the building. The building features a front roof with broad eaves, bargeboards, and brackets. A partial-width gabled porch is supported by wood posts on a low porch wall. Windows are wood with some aluminum storm windows.

Cultural Data

The 1920 Census listed William Christ as the owner and occupant of the building. William worked as a wharfinger at pier 7. The 1940 Census listed Kate Johnson as the owner of the house.

2302 N 46TH ST

Historic name: Doyle, James,

Year Built: ca. 1911

Status: Contributing

House

Secondary building: None

Style: Classical Revival Architect/Builder:

Unknown/Pearl E. Wentworth

Parcel: 510000270 Plat: BALTIMORE THE ADD,

block 3 lots 9-10-11

Description

Built ca. 1911 according to the King County Assessor, this 2-story Classical Revival style house features a concrete foundation supporting the platform structure. Wood clapboards and coursed shingles clad the building. The building features a hip roof with broad eaves. A partial-width porch is supported by paneled pillars with a low balustrade. Windows are wood, mostly 7:1 sash. The historic property card indicates it may have been constructed as early as 1902.

Cultural Data

The 1920 Census listed James J. Doyle as the owner and occupant of the house. James was born in Canada and immigrated in 1883. James worked as a captain for a steamboat. The 1930 and 1940 census recors listed Roy Collett as the owner and occupant of the house. Roy worked as an electrician for an electric shop and later . a sound operator at a submarine company.

2306 N 46TH ST

Historic name: Unknown Secondary building: None

Year Built: ca. 1905 Style: Classical Revival Status: Contributing Architect/Builder: Unknown/Unknown

Parcel: 510000285

Plat: BALTIMORE THE ADD,

block 3 lots 9-10-11

Description

Built ca. 1905 according to the King County Assessor, this 1.5 story Classical Revival style house features a concrete foundation supporting the platform structure. Wood clapboards clad the building. The building features a front gable roof with the front porch forming a pediment on the main elevation. A full-width hipped porch is supported by slim classical columns. Windows are 1:1 wood sash.

Cultural Data

The 1920 Census listed Claude Deviney as the owner and occupant of the building. Claude worked as a manager for a scale company. The 1930 Census listed Alfred Wright as the renter of the house. Alfred worked as a printer for a newspaper. The 1940 Census listed George Hathaway as owner and occupant of the house. George worked as a house painter for a contractor.

2310 N 46TH ST

Historic name: Unknown Secondary building: None

Year Built: ca. 1906 Style: Classical Revival Status: Non Contributing Architect/Builder:

Unknown/Unknown

Parcel: 510000275

Plat: BALTIMORE THE ADD,

block 3 lots 9-10-11

Description

Built ca. 1906 according to the King County Assessor, this 1.5 story Classical Revival style house features a concrete

WALLINGFORD-MERIDIAN STREETCAR HISTORIC DISTRICT

Name of Property

KING COUNTY, WA

OMB No. 1024-0018

County and State

foundation supporting the platform structure. Cement fiber board clads the building. The building features a front gable roof with slim bargeboards and small brackets. A full-width recessed porch is supported by paneled wood pillars. A basement-level garage is present on the main elevation. Windows are contemporary wood single hung units. The house appears to have been completely remodeled.

Cultural Data

The 1920 Census listed Robert J. White as the owner and occupant of the house. Robert worked as a real estate. The 1930 Census listed Thomas Grant as the renter of the house. Thomas worked as a clerk for a hotel. The 1940 Census listed Roy Dundin as the renter of the house. Roy worked as a truck driver at a sand and gravel company.

2312 N 46TH ST

Historic name: Unknown Year Built: ca. 1963 Status: Non Contributing

Secondary building: None Style: Modern Architect/Builder: Unknown/Unknown

Parcel: 510000230 Plat: BALTIMORE THE ADD,

block 3 lots 5-6-7-8

Description

Built ca. 1963 according to the King County Assessor, this 1 story Modern style multifamily building features a concrete foundation supporting the platform structure. Horizontal board clads the building. The building features a gable on hip roof. Windows are vinyl.

Cultural Data

This building was constructed outside of the period of significance for the historic district.

2410 N 46TH ST

Historic name: Unknown Year Built: ca. 1962 Status: Non Contributing Secondary building: None Style: Modern Architect/Builder:

Style: Modern Architect/Builder: Unknown/Unknown

Parcel: 510000140 Plat: BALTIMORE THE ADD, block 2 lots PORTION

Description

Built ca. 1962 according to the King County Assessor, this 2-story Modern style religious facility building features a concrete foundation supporting the platform structure. Stucco clads the building. The building features a flat roof. Windows are vinyl.

Cultural Data

This building was constructed outside of the period of significance for the historic district.

NE 47TH STREET

202 NE 47TH ST

Historic name: Moss, Harvey, Year Built: ca. 1915 Status: Contributing

House

Secondary building: Style: Craftsman Architect/Builder: Unknown/Unknown

Parcel: 8818400585 Plat: UNIVERSITY HILL TRS W

1/2, block 5 lots 29-30

Description

Built ca. 1915 according to the King County Assessor, this 1.5 story Craftsman style house was converted to a multifamily dwelling. Coursed wood shingles clad the building. The building features a side gable roof with bargeboards and large brackets. A gabled dormer projects from the main slope of the roof. A partial-width gabled porch is supported by Craftsman bracing and tapered brick piers. Windows are multi-lite over one wood sash.

Name of Property County and State

Cultural Data

The 1920 and 1930 census records listed Harvey Nuss/Moss as the owner and occupant of the house. Harvey worked as a wireman for an electrical company, and later an agent for a Seattle City Light. The 1940 Census listed Mayzella Smith as the renter of the house. Mayzella worked as a saleslady for a millinery.

203 NE 47TH ST

Historic name: Larsen,

Christian and Pauline, House

Secondary building: Contributing

Parcel: 8818400210

Year Built: ca. 1927

Style: Tudor Revival

Plat: UNIVERSITY HILL TRS.

block 2 lots 18-19

Description

Built ca. 1927 according to the King County Assessor, this 1.5 story Tudor Revival style house features a concrete foundation supporting the platform structure. Cement fiber board and stucco clad the building. The building features a steeply pitched cross roof. A rounded arched doorway shelters the front entrance. Windows are wood with leaded glass.

Cultural Data

The 1930 Census listed Christian Larsen as the owner and occupant of the house. Christian was born in Denmark and immigrated in 1897. Christian was retired. The 1940 Census listed Pauline Larson as the head of household and owner of the house. Pauline was born in Denmark.

208 NE 47TH ST

Historic name: Unknown

Secondary building: None

Parcel: 8818400580

Year Built: ca. 1923

Style: Dutch Colonial Revival

Plat: UNIVERSITY HILL TRS, block 5 lots 29-30

Description

Built ca. 1923 according to the King County Assessor, this 1.5 story Dutch Colonial Revival style house features a concrete foundation supporting the platform structure. Wood lap siding clads the building. The building features a gambrel roof with a shed roof dormer. A partial-width gabled porch with eave returns and classical columns. Windows are paired wood single hung sash with decorative upper sashes.

Cultural Data

The 1930 Census listed Edwin Babcock as the owner and occupant of the house. Edwin worked as a carpenter for a builder. The 1940 Census listed Wan Osterhout as the owne and occupant of the house. Wan worked as a banker for a mortgage-loan company.

209 NE 47TH ST

Historic name: Dever, William,

Year Built: ca. 1911

Status: Contributing

House

Secondary building:

Contributing

Style: Craftsman

Architect/Builder: Unknown/Unknown

Parcel: 8818400215

Plat: UNIVERSITY HILL TRS.

block 2 lots 18-19

Description

Built ca. 1911 according to the King County Assessor, this 1.5 story Craftsman style house features a unknown foundation supporting the platform structure. Wood clapboards clad the building. The building features a front gable roof with bargeboards and brackets. A partial-width recessed porch is supported by wood pillars on a low porch wall. Windows are wood 1:1 sash.

OMB No. 1024-0018

KING COUNTY, WA

Status: Contributing

Architect/Builder:

Unknown/Unknown

Status: Contributing

Unknown/Unknown

Architect/Builder:

Name of Property County and State

Cultural Data

The 1920, 1930, and 1940 census records listed William Dever as the owner and occupant of the house. William worked as a clerk for a jeweler.

215 NE 47TH ST

Historic name: Adams, Year Built: 1919 Status: Non Contributing

Merritt, House

Architect/Builder: Secondary building: None Style: Dutch Colonial Revival Unknown/Unknown

Parcel: 8818400205 Plat: UNIVERSITY HILL TRS.

block 2 lots 17

Description

Built in 1919 according to the King County property record card, this 1.5 story Dutch Colonial Revival style house features a concrete foundation supporting the platform structure. Vinyl clads the building which was once clad in wood clapboards and coursed shingles. The building features a gambrel roof witheave returns. A shed roof dormer with eave returns faces NE 47th Street. A partial-width gabled porch with eave returns has classical columns on brick piers. Windows are vinyl; originally they were wood with decorative upper sashes.

Cultural Data

The 1920 Census listed Merritt Adams as the owner and occupant of the house. Merritt worked as a fireman for a City Fire Dept. The 1930 and 1940 census records listed John W. Smuck as the owner and occupant of the house. John worked as a boiler inspector for a state inspector and later an engineer at a steam industrial company.

317 NE 47TH ST

Year Built: ca. 1921 **Status: Contributing Historic name: Unknown** Secondary building: None Style: Craftsman Architect/Builder: Unknown/Unknown

Parcel: 1890000215 **Plat: DANIELS UNIVERSITY**

GROVE, block 2 lots 16

Description

Built ca. 1921 according to the King County Assessor, this 1.5 story Craftsman style house features a concrete foundation supporting the platform structure. Wood lap siding and coursed shingles clad the building. The building features a clipped side gable roof with boxed eaves and brackets. A clipped gable wall dormer dominates the main elevation. A partial-width gabled porch is suppored by classical columns. A basement-level garage is present on the main elevation. Windows are wood sash with leaded glass upper sashes.

Cultural Data

The 1940 Census listed R. Guy Frederick as the owner and occupant of the house. They worked as a purchasing agent for a manufacturing chemist.

N 47TH STREET

1404 N 47TH ST

Historic name: Unknown Year Built: ca. 2007 **Status: Non Contributing** Architect/Builder: Secondary building: None Style: No Style Unknown/Unknown

Parcel: 6865200452 Plat: PORTERFIELDS ADD.

block 9 lots 7-8

Description

Built ca. 2007 according to the King County Assessor, this 3-story multifamily building features a concrete foundation supporting the platform structure. Cement fiber board clads the building. The building features a side gable roof. Windows are vinvl.

OMB No. 1024-0018

Name of Property County and State

Cultural Data

This building was constructed outside of the period of significance for the historic district.

1405A N 47TH ST

Historic name: Unknown Year Built: ca. 2018 Status: Non Contributing Secondary building: None Style: No Style Architect/Builder:

Secondary building: None Style: No Style Architect/Builder: Unknown/Unknown

Parcel: 6865200791 Plat: PORTERFIELDS ADD,

block 16 lots 4-5

Description

Built ca. 2018 according to the King County Assessor, this 3-story, multifamily building features a concrete foundation supporting the platform structure. Cement fiber board clads the building. The building features a flat roof. Windows are vinyl.

Cultural Data

This building was constructed outside of the period of significance for the historic district.

1405B N 47TH ST

Historic name: Unknown Year Built: ca. 2018 Status: Non Contributing

Secondary building: None Style: No Style Architect/Builder: Unknown/Unknown

Parcel: 6865200791 Plat: PORTERFIELDS ADD,

block 16 lots 4-5

Description

Built ca. 2018 according to the King County Assessor, this 3-story, multifamily building features a concrete foundation supporting the platform structure. Cement fiber board clads the building. The building features a flat roof. Windows are vinyl.

Cultural Data

This building was constructed outside of the period of significance for the historic district.

1408 N 47TH ST

Historic name: Unknown Year Built: ca. 1906 Status: Non Contributing Secondary building: Non Style: Classical Revival Architect/Builder:

Contributing

Parcel: 6865200455 Plat: PORTERFIELDS ADD,

block 9 lot 8

Description

Built ca. 1906 according to the King County Assessor, this 2-story Classical Revival style house features a concrete foundation supporting the platform structure. Horizontal board clads the building with corner boards. The building features a front gable roof with thick rake boards and eave returns. A partial-width gabled porch has been infilled. Windows are replacement sash.

Unknown/Unknown

Cultural Data

The 1930 and 1940 census records listed Thomas Mitchell as the owner and occupant of the house. Thomas was born in Ireland and worked as a longshoreman.

1412 N 47TH ST

Historic name: Girren, James, Year Built: ca. 1916 Status: Contributing

House

Secondary building: None Style: Classical Revival Architect/Builder:

OMB No. 1024-0018

WALLINGFORD-MERIDIAN STREETCAR HISTORIC DISTRICT

Name of Property County and State

Unknown/Unknown

OMB No. 1024-0018

KING COUNTY, WA

Plat: PORTERFIELDS ADD, Parcel: 6865200460

block 9 lot 9

Description

Built ca. 1916 according to the King County Assessor, this 1 story Classical Revival style bungalow features a concrete foundation supporting the platform structure. Wood clapboards clad the building. The building features a hipped roof. A hipped porch has square pillars. Windows are primarily 1:1 wood sash.

Cultural Data

The 1920 Census listed James Girren as the owner and occupant of the house. James worked as a logger for a logging camp. The 1930 Census listed Clarence Carad as the owner of the house. Clarence worked as a clerk for the City health department. The 1940 Census listed Kathryn McDougal as the renter of the house. Kathryn was born in Canada.

1413 N 47TH ST

Historic name: Braun, William, Year Built: ca. 1916 Status: Contributing

House

Secondary building: Style: Craftsman Architect/Builder: Unknown/Unknown

Contributing

Parcel: 6865200790 Plat: PORTERFIELDS ADD,

block 16 lots 4

Description

Built ca. 1916 according to the King County Assessor, this 1.5 story Craftsman style house features a concrete foundation supporting the platform structure. Wood lap siding and coursed shingles clad the building. The building features a front gable roof with bargeboarsd and brackets. A full-width shed roof porch is supported by wood pillars on a low porch wall. Windows are vinyl 1:1 sash in the original openings

Cultural Data

The 1920 Census listed William Braun as the owner and occupant of the building. William worked as a printer for a newspaper. The 1930 Census listed Andrew Bresheare as the renter of the house. Andrew worked as a driver for an oil company. The 1940 Census listed Charlie Randall as owner and occupant of the house. Charlie was born in Finland and worked as a carpenter in building construction.

1416 N 47TH ST

Historic name: Lawson,

Andrew. House

Secondary building: Non

Contributing

Parcel: 6865200465

Year Built: ca. 1916

Status: Contributing

Architect/Builder:

Unknown/Unknown

Plat: PORTERFIELDS ADD.

Style: Classical Revival

block 9 lots 10

Description

Built ca. 1916 according to the King County Assessor, this 1.5 story Classical Revival bungalow features a concrete foundation supporting the platform structure. Horizontal board clads the building with coursed shingles on the dormer. The building features a hip roof broad eaves and rafter tails. A hipped dormer projects from the street-facing slope of the roof. A partial-width recessed porch is supported by a pillar on a low porch wall. Windows are mostly three-lite wood sash.

Cultural Data

The 1920 Census listed Andrew Lawson as the owner and occupant of the building. Anderw was born in Sweden and immigrated in 1885. Andrew worked as a laborer. The 1930 Census listed Charles Scott as the owner and occupant of the house. Charles worked as a clerk deputy for a city. The 1940 Census listed Leonard McDougal as the owner and occupant of the house. Leonard worked as a deputy sheriff for King County.

1417 N 47TH ST

Year Built: ca. 1906 Historic name: Thomas, **Status: Contributing**

WALLINGFORD-MERIDIAN STREETCAR HISTORIC DISTRICT

Name of Property County and State

Harvey, House

Secondary building: Non Style: Craftsman Architect/Builder: Unknown/Unknown

Parcel: 6865200785 Plat: PORTERFIELDS ADD.

block 16 lots 3

Description

Built ca. 1906 according to the King County Assessor, this 1.5 story Craftsman style house features a concrete foundation supporting the platform structure. Coursed wood shingles clad the building with a belly band separating floors. The building features a front gable roof with moderate eaves, bargeboards, and brackets. A partial-width gabled porch is on square posts on a low porch wall. Windows are compatible metal replacement units.

Cultural Data

The 1920, 1930, and 1940 census records listed Harvey Thomas as the owner and occupant of the building. Harvey worked as a bookkeeper for a tax office, then a city tax clerk for the court house, and later a foreclosure clerk for the City of Seattle.

1422 N 47TH ST

Historic name: Clarkson Year Built: ca. 1919 Status: Contributing

House

Secondary building: None Style: Colonial Revival Architect/Builder: Unknown/Unknown

Parcel: 6865200470 Plat: PORTERFIELDS ADD,

block 9 lots 11

Description

Built ca. 1919 according to the King County Assessor, this 1.5 story Colonial Revival style single family dwelling was converted to a multi-family dwelling. Coursed wood shingles clad the building. The building features a clipped side gable roof with eave returns. A partial-width clipped gable roof with eave returns is carried on brick piers. Windows are vinyl in the original openings.

Cultural Data

The 1930 Census listed Mathilda Clarkson as the owner and occupant of the house. Mathilda was born in China and immigrated in 1921. The 1940 Census listed John Clarkson as the owner and occupant of the house. John was born in China and worked as a bookkeeper at a commercial bank.

1423 N 47TH ST

Historic name: Buchan, Year Built: ca. 1906 Status: Non Contributing

George, House

Secondary building: None Style: No Style Architect/Builder: Unknown/Unknown

Parcel: 6865200780 Plat: PORTERFIELDS ADD,

block 16 lots 2

Description

Built ca. 1906 according to the King County Assessor, this 1.5 story house features a concrete foundation supporting the platform structure. Stucco clads the building. The building features a hip roof and a large dormer addition obscuring the original bungalow form. A wraparound porch features flat arch openings. Windows are wood.

Cultural Data

The 1910 Census listed George Buchan as the owner and occupant of the building. George was born in Scotland and immigrated in 1902. George worked as a baker. The 1920 Census listed William Buchan as the renter of the house. William was born in Scotland and immigrated in 1909. William worked as a carpenter. The 1930 Census listed Theodore Hooper as the owner of the house. Theodore worked as a salesman for a bakery. The 1940 Census listed Robert Tibbetts as the renter of the house. Robert worked as a scaler for a wholesale bakery.

OMB No. 1024-0018

Name of Property County and State

KING COUNTY, WA

OMB No. 1024-0018

1426 N 47TH ST

Historic name: Klaebol,

Year Built: ca. 1905

Status: Contributing

Andrew, House Secondary building:

Style: Dutch Colonial Revival

Architect/Builder:

Contributing Parcel: 6865200475

Plat: PORTERFIELDS ADD,

Unknown/Unknown

block 9 lots 12

Description

Built ca. 1905 according to the King County Assessor, this 1.5 story Dutch Colonial Revival style house features a concrete foundation supporting the platform structure. Wood clapboards, coursed shingles, and decorative shingles clad the building. The building features a gambrel roof with boxed eaves. A full-width porch is supported by classical columns on brick pires. Windows are primarily 1:1 wood sash.

Cultural Data

The 1910 Census listed Andrew B. Klaebol as the owner and occupant of the building. Andrew was born in Norway and immigrated in 1883. Andrew worked as a druggist. The 1920 Census listed Ottar Hofstad as the renter of the building. Ottar was born in Norway and immigrated in 1904. Ottar worked as a manager for a fish salting industry. The 1930 Census listed Ottar Drotring as the renter of the house. Ottar was born in Norway and immigrated in 1906. Ottar worked as a master mariner for a merchant marine. The 1940 Census listed Sarah Klaeboe as the owner of the house. Sarah was born in Norway.

1427 N 47TH ST

Historic name: Liezer, Ray,

Year Built: ca. 1916

Status: Contributing

House

Secondary building: None

Style: Craftsman Architect/Builder: Unknown/Unknown

Parcel: 6865200775

Plat: PORTERFIELDS ADD,

block 16 lots 1

Description

Built ca. 1916 according to the King County Assessor, this 1.5 story Craftsman style house features a concrete foundation supporting the platform structure. Wood clapboards clad the building. The building features a side gable roof with moderate eaves, bargeboards, and brackets. A partial-width gabled porch features square pillars on a low porch wall. Windows are wood sash, mostly multi-lite over one units.

Cultural Data

The 1920 Census listed Ray Liezer as the owner and occupant of the house. Ray worked as a dentist. The 1930 Census listed John Gerhardt as the renter of the house. John worked as a plumber for a plumbing shop.

1602 N 47TH ST

Year Built: ca. 1916 Status: Non Contributing **Historic name: Unknown**

Secondary building: None **Style: Craftsman** Architect/Builder: Unknown/Unknown

Parcel: 4083801905 Plat: LAKE UNION 2ND ADD,

block 12 lots 13-14

Description

Built ca. 1916 according to the King County Assessor, this 1.5 story Craftsman style house features a concrete foundation supporting the platform structure. Shingles clads the building. The building features a front gable roof. A bay windows has been added to the main elevation along with a new porch railing. Windows are wood but not original.

Cultural Data

The 1930 Census listed Newton Wing as the renter of the house. Newton worked as a cleaner for a dry cleaner.

Name of Property County and State

1606 N 47TH ST

Historic name: Prade, Simon,

House

Secondary building: Non

Contributing

Parcel: 4083801915

Year Built: ca. 1912

Style: Craftsman

block 12 lots 14-15-16

Plat: LAKE UNION 2ND ADD,

Description

Built ca. 1912 according to the King County Assessor, this 1.5 story Craftsman style house features a concrete foundation supporting the platform structure. Fiber cement board and shingles clads the building. The building features a front gable roof with bargeboards and purlins. Windows are vinyl.

Cultural Data

The 1920 and 1930 census records listed Simon Prade as the owner and occupant of the house. Simon was born in Russia (Latvia) and immigrated in 1892. Simon worked as a tailor for a tailor shop. The 1940 Census listed Thomas Johnson as the owner and occupant of the house. Thomas worked as a warehouseman for a wholesale grocery.

1610 N 47TH ST

Historic name: Unknown Secondary building: None

Parcel: 4083801930

Year Built: ca. 1912 **Style: Craftsman**

Plat: LAKE UNION 2ND ADD,

block 12 lots 17-18

Description

Built ca. 1912 according to the King County Assessor, this 1.5 story Craftsman style house features a concrete foundation supporting the platform structure. Wood clapboards and coursed wood shingles clad the building. The building features a front gable roof with bargeboards and brackets. A partial-width porch features paired posts on a low porch wall. A corner square bay window marks one corner. Windows are mostly original wood, some fixed and multi-lite over one sash.

Cultural Data

The 1920 Census listed Dollie Brown as the occupant of the house. The 1930 and 1940 census records listed Inez Nagel as the owner and occupant of the house.

1611 N 47TH ST

Historic name: Unknown Secondary building: None Year Built: ca. 1951 **Style: Minimal Traditional** **Status: Non Contributing** Architect/Builder: Unknown/Unknown

Plat: LAKE UNION 2ND ADD, Parcel: 4083802055

block 13 lots 8-9

Description

Built ca. 1951 according to the King County Assessor, this 1 story Minimal Traditional style house features a concrete foundation supporting the platform structure. Shingles clads the building. The building features a pyramidal hip roof. Windows are vinyl.

Cultural Data

This building was constructed outside of the period of significance for the historic district.

1614 N 47TH ST

Historic name: Unknown Secondary building: None Year Built: ca. 1916 Style: Craftsman

Status: Non Contributing Architect/Builder:

Unknown/Unknown

Parcel: 4083801940 Plat: LAKE UNION 2ND ADD,

124

OMB No. 1024-0018

KING COUNTY, WA

Status: Non Contributing

Architect/Builder:

Unknown/Unknown

Status: Contributing

Unknown/Unknown

Architect/Builder:

Name of Property

KING COUNTY, WA

OMB No. 1024-0018

County and State

block 12 lots 18-19

Description

Built ca. 1916 according to the King County Assessor, this 2-story Craftsman style house features a concrete foundation supporting the platform structure. Shingles clads the building. The building features a front gable roof with bargeboards. A large second story addition obscures the original bungalow form. Windows are wood and vinyl.

Cultural Data

The 1920 Census listed Benjamin Kozicki as the owner and occupant of the house. Benjamin was born in Poland and immigrated in 1909. Benjamin worked as a machinist in a shipyard. The 1940 Census listed Richard Maurer as the owner and occupant of the house. Richard worked as a salesman for a wholesale grocery.

1615 N 47TH ST

Historic name: Unknown Secondary building:

Contributing

Parcel: 4083802045

Year Built: ca. 1924 Style: Colonial Revival

Plat: LAKE UNION 2ND ADD.

block 13 lots 6-7

Description

Built ca. 1924 according to the King County Assessor, this 1 story Colonial Revival style bungalow features a concrete foundation supporting the platform structure. Wood lap siding and coursed wood singles clad the building. The building features a clipped front gable roof with eave returns. A clipped gable porch features square pillars. Windows are wood.

Cultural Data

The 1930 Census listed Leroy Ramstead as the renter of the house. Leroy worked as a salesman for a dairy. The 1940 Census listed Edward Miliken as owner and occupant of the house. Edward worked as a transportation superintendent for a daily newspaper.

1618 N 47TH ST

Historic name: Unknown Secondary building: None Year Built: ca. 1916 Style: Craftsman

Status: Contributing Architect/Builder: Unknown/Unknown

Status: Contributing

Unknown/Unknown

Architect/Builder:

Parcel: 4083801950

Plat: LAKE UNION 2ND ADD,

block 12 lots 19-20

Description

Built ca. 1916 according to the King County Assessor, this 1.5 story Craftsman style house features a concrete foundation supporting the platform structure. Wood clapboards and coursed wood shingles clad the building. The building features a front gable roof with bargeboards and brackets. A partial-width gabled porch is supported by wood pillars. Windows are 1:1 wood sash.

Cultural Data

The 1920 Census listed William Maurice as the owner and occupant of the building. William worked as a mechanic for an automobile company. The 1930 Census listed Edward Milliken as the owner and occupant of the house. Edward worked as a clerk for a newspaper. The 1940 Census listed Elizabeth Lee as the owner and occupant of the house.

1619 N 47TH ST

Historic name: Unknown Secondary building:

Contributing Parcel: 4083802035 Year Built: ca. 1924

Style: Colonial Revival

Architect/Builder: Unknown/Unknown

Status: Contributing

Plat: LAKE UNION 2ND ADD,

block 13 lots 5-6

Description

Built ca. 1924 according to the King County Assessor, this 1 story Colonial Revival style bungalow features a concrete

WALLINGFORD-MERIDIAN STREETCAR HISTORIC DISTRICT

KING COUNTY, WA

OMB No. 1024-0018

Name of Property

County and State

foundation supporting the platform structure. Shingles clads the building. The building features a clipped side gable roof with eave returns. A clipped gable porch is supported by paired wood pillars. Windows are wood.

Cultural Data

The 1930 Census listed F. Baker as the owner and occupant of the house. They worked as a chief fixture maker for an electric firm.

1621 N 47TH ST

Historic name: Mari-Don Year Built: ca. 1966 Status: Non Contributing Architect/Builder: Lowell V. Secondary building: None Style: Modern

> Casey/Thornberg Construction Co.

Parcel: 4083802010 Plat: LAKE UNION 2ND ADD,

block 13 lots 1-2-3-4

Description

Built ca. 1966 according to the King County Assessor, this 3-story Modern style multifamily building features a concrete foundation supporting the platform structure. Stucco clads the building. The building features a flat roof with parapet. Windows are aluminum.

Cultural Data

This building was constructed outside of the period of significance for the historic district.

1622 N 47TH ST

Historic name: Wolfe, Albert,

Year Built: ca. 1916

Status: Contributing

House

Secondary building: None

Architect/Builder: Style: Classical Revival Unknown/Unknown

Parcel: 4083801960 Plat: LAKE UNION 2ND ADD,

block 12 lots 21-22

Description

Built ca. 1916 according to the King County Assessor, this 1.5 story Classical Revival style house features a concrete foundation supporting the platform structure. Coursed wood shingles clad the building. The building features a side gable roof with eave returns. A gabled dormer is present on the main elevation. A partial-width gabled porch is supported by paired wood posts. Windows are wood multi-lite over one sash. The house is the same design as 1626 N 47th Street.

Cultural Data

The 1920 Census listed Albert Wolfe as the owner and occupant of the house. Albert worked as a plumber for an engine works.

1626 N 47TH ST

Historic name: Gerdon.

Year Built: ca. 1918

Status: Contributing

William, House

Secondary building: None Style: Classical Revival Architect/Builder: Unknown/Unknown

Plat: LAKE UNION 2ND ADD, Parcel: 4083801980

block 12 lots 23-24

Description

Built ca. 1918 according to the King County Assessor, this 1.5 story Classical Revival style house features a concrete foundation supporting the platform structure. Coursed wood shingles clad the building. The building features a side gable roof with eave returns. A gabled dormer is present on the main elevation. A partial-width gabled porch is supported by paired wood posts. Windows are wood multi-lite over one sash. The house is the same design as 1626 N 47th Street.

WALLINGFORD-MERIDIAN STREETCAR HISTORIC DISTRICT

Name of Property County and State

Cultural Data

The 1920 Census listed William Gerdon as the owner and occupant of the building. William worked as a conductor for a railroad. The 1930 and 1940 census records listed Sam Pishue as the owner and occupant of the house. Sam was born in Greece and immigrated in 1914. Sam worked as a manager for a restaurant.

1702 N 47TH ST

Historic name: LaPierre, Year Built: ca. 1927 Status: Contributing

Louis, House

Secondary building: None Style: Tudor Revival Architect/Builder: Unknown/Unknown

Parcel: 4083801755 Plat: LAKE UNION 2ND ADD,

block 11 lots 11-12

Description

Built ca. 1927 according to the King County Assessor, this 1.5 story Tudor Revival style house features a concrete foundation supporting the platform structure. Brick clads the building. The building features a cross gable roof with the front-facing gable clipped. Windows are wood sash with leaded glass upper sashes. A basement-level 2-car garage is present facing Densmore Avenue. A gabled portico with a flat arc door surround shelters the front entrance.

Cultural Data

The 1930 and 1940 census records listed Louis LaPierre as the owner and occupant of the house. Louis worked as a caretaker for an apartment house and later as a fuel salesman at a retail fuel business.

1703 N 47TH ST

Historic name: Unknown Year Built: ca. 1916 Status: Contributing Secondary building: None Style: Craftsman Architect/Builder: Unknown/Unknown

Parcel: 4083802245 Plat: LAKE UNION 2ND ADD,

block 14 lots 9-10

Description

Built ca. 1916 according to the King County Assessor, this 1.5 story Craftsman style house features a concrete foundation supporting the platform structure. Wood clapboards and coursed wood shingles clad the building. The building features a cross gable roof with broad eaves and brackets. A full-width recessed front porch is supported by a curved header with paired posts on tapered brick piers. Windows are wood.

Cultural Data

The 1920 Census listed James Bagley as the owner and occupant of the building. James worked as an inspector for a mines. The 1930 Census listed William Wallace as the renter of the house. William was born in Canada and immigrated in 1930. William worked as a stereotyper for an electric type company.

1707 N 47TH ST

Historic name: Edwards, Year Built: ca. 1914 Status: Non Contributing

Ellen, House

Secondary building: None Style: Craftsman Architect/Builder: Unknown/Unknown

Parcel: 4083802230 Plat: LAKE UNION 2ND ADD,

block 14 lots 7-8-9

Description

Built ca. 1914 according to the King County Assessor, this 2-story Craftsman style house features a concrete foundation supporting the platform structure. Shingles clads the building. The building features a side gable roof with a large dormer. The front porch is full-width and recessed. The battered piers are clad in wood. Windows are vinyl.

OMB No. 1024-0018

WALLINGFORD-MERIDIAN STREETCAR HISTORIC DISTRICT

Name of Property County and State

Cultural Data

The 1920 and 1930 census records listed Ellen Edwards as the owner and occupant of the building. Ellen was born in Canada and immigrated in 1904. The 1940 Census listed Carl Kinney as the renter of the house. Carl worked as a mail carrier for the U.S. government.

1709 N 47TH ST

Parcel: 4083802220

Historic name: Unknown Year Built: ca. 1913 Status: Contributing

Secondary building: Style: Craftsman Architect/Builder: Unknown/R.

Contributing A. Ellis

Plat: LAKE UNION 2ND ADD, block 14 lots 6-7

Description

Built ca. 1913 according to the King County Assessor, this 1.5 story Craftsman style house features a concrete foundation supporting the platform structure. Wood clapboards and coursed wood shingles clad the building. The building features a cross gable roof with broad eaves and brackets. A full-width recessed front porch is supported by with pillars on tapered brick piers. Windows are wood. A single-car detached garage is present at street level at the front of the lot.

Cultural Data

The 1920 Census listed Charles McKechan as the occupant of the house and employed as a principal for the school. By 1925, Antonio Quiroga, the consul of Bolivia, lived in the house. The 1930 Census listed Oscar Olson as the owner and occupant of the house. Oscar worked as a mechanic for an automobile shop. The 1940 Census listed Charles Hutter as the renter of the house. Charles was born in England and worked as a bartender at a private club.

1715 N 47TH ST

Historic name: Unknown Year Built: ca. 1914 Status: Contributing Secondary building: Style: Craftsman Architect/Builder: Unknown/Unknown

Parcel: 4083802210 Plat: LAKE UNION 2ND ADD,

block 14 lots 4-5

Description

Built ca. 1914 according to the King County Assessor, this 1 story Craftsman style house features a concrete foundation supporting the platform structure. Wood clapboards and coursed wood shingles clad the building. The building features a front gable roof with broad eaves and brackets. A full-width recessed front porch is supported by with pillars on piers. Windows are wood.

Cultural Data

The 1920 Census listed George Wilcox as the renter of the building. George worked as a merchant for a confectioner. The 1930 Census listed L.G. Mustain as the renter of the house. They worked as a teacher for a public school. The 1940 Census listed William McKivor as the renter of the house. William was born in Canada and worked as a superintendent of maintenance at the Athletic Club.

1719 N 47TH ST

Historic name: Starbuck, Year Built: ca. 1914 Status: Contributing

Norris, House

Secondary building: None Style: Craftsman Architect/Builder: Unknown/Unknown

Parcel: 4083802195 Plat: LAKE UNION 2ND ADD,

block 14 lots 2-3-4

Description

Built ca. 1914 according to the King County Assessor, this 1 story Craftsman style bungalow features a concrete foundation supporting the platform structure. Cement fiber board clads the building. The building features a side gable roof with bargeboards and brackets. A partial-width recessed porch is supported by a wood pillar on a tall pier. Windows

OMB No. 1024-0018

WALLINGFORD-MERIDIAN STREETCAR HISTORIC DISTRICT

Name of Property County and State

are wood.

Cultural Data

The 1920, 1930, and 1940 census records listed Norris Starbuck as the owner and occupant of the building. Norris worked as a salesman for a wholesale wallpaper company.

1807 N 47TH ST

Historic name: Tundell, Claus, Year Built: ca. 1916 Status: Contributing

House

Secondary building: Style: Craftsman Architect/Builder: Contributing Unknown/W. Jones

Parcel: 4083802380 Plat: LAKE UNION 2ND ADD,

block 15 lots 7-8

Description

Built ca. 1916 according to the King County Assessor, this 1.5 story Craftsman style house features a concrete foundation supporting the platform structure. Coursed wood shingles clad the building. The building features a side gable roof with bargeboards and brackets. A gabled dormer is present on the main elevation. A partial-width gabled porch is supported by tapered pillars on brick piers. Windows are wood.

Cultural Data

The 1920 and 1930 census records listed Claus Tundell as the owner and occupant of the building. Claus was born in Norway and immigrated in 1905. Claus worked as a fisherman for halibut in the deep sea fishing industry. The 1940 Census listed Howard Stanbaugh as the renter of the house. Howard worked as a card writer at a retail drugs.

1810 N 47TH ST

Historic name: Ali, Domenick, Year Built: ca. 1920 Status: Contributing

House

Secondary building: None Style: Craftsman Architect/Builder: Unknown/D.

Masilotti

Parcel: 4083801645 Plat: LAKE UNION 2ND ADD,

block 10 lots 14-15

Description

Built ca. 1920 according to the King County Assessor, this 2-story Craftsman style house features a concrete foundation supporting the platform structure. Wood clapboards clad the building. The building features a side gable roof with brackets and bargeboards. A partial-width hipped roof porch is supported by clustered posts on tapered piers. Windows are wood multi-lite over one sash.

Cultural Data

The 1920 Census listed Domenick Ali as the owner and occupant of the building. Domenick was born in Italy and immigrated in 1910. Domenick worked as a shoemaker for a shop. The 1930 Census listed Joseph Thomas as the renter of the house. Joseph was born in Wales and immigrated in 1887. Joseph worked as a salesman for a real estate office. The 1940 Census listed John Corwin as the owner and occupant of the house. John was born in Canada and worked in building service at a telephone company.

1811 N 47TH ST

Historic name: Nordeen, Year Built: ca. 1914 Status: Contributing

Charles, House

Secondary building: Style: Craftsman Architect/Builder: Unknown/Van Emelin

Parcel: 4083802370 Plat: LAKE UNION 2ND ADD,

block 15 lots 5-6

Description

Built ca. 1914 according to the King County Assessor, this 1 story Craftsman bungalow features a concrete foundation

OMB No. 1024-0018

Name of Property

KING COUNTY, WA

OMB No. 1024-0018

County and State

supporting the platform structure. Coursed wood shingles clad the building. The building features a front gable roof with bargeboards and brackets. A full-width gabled porch, with less pitch than the main roof, is supported by battered piers. Windows are 1:1 wood sash.

Cultural Data

The 1920 and 1930 census records listed Charles A. Nordeen as the owner and occupant of the building. Charles was born in Sweden and immigrated in 1879. Charles worked as a moulder for an iron foundry and later a salesman for an electrical goods company. The 1940 Census listed George Lynch as the owner of the house. George worked as a salesman for a meat packer.

1814 N 47TH ST

Historic name: Christensen,

Oscar, House

Secondary building: Non

Contributing

Parcel: 4083801655

Year Built: ca. 1924

Style: Craftsman

Plat: LAKE UNION 2ND ADD,

block 10 lots 16-17

Description

Built ca. 1924 according to the King County Assessor, this 1 story Craftsman style bungalow features a concrete foundation supporting the platform structure. Coursed wood shingles clad the building. The building features a side gable roof with bargeboards and brackets. A full-width gabled porch is supported by paired wood pillars on brick piers. Windows are 1:1 wood sash.

Cultural Data

The 1930 Census listed Oscar Christensen as the owner and occupant of the house. Oscar was born in Norway and immigrated in 1897. Oscar worked as a salesman for a grocery store. The 1940 Census listed Leslie Morris as the renter of the house. Lewslie worked as a salesman of tank trucks.

1815 N 47TH ST

Historic name: Bordvack,

Olaf, House

Secondary building: Non

Contributing

Parcel: 4083802360

Year Built: ca. 1918

Status: Non Contributing

Status: Contributing

Unknown/Robert Catto

Architect/Builder:

Architect/Builder: Unknown/E.

H. Stewart

Plat: LAKE UNION 2ND ADD,

block 15 lots 4-5

Style: Craftsman

Description

Built ca. 1918 according to the King County Assessor, this 2-story Craftsman style house features a concrete foundation supporting the platform structure. Shingles clad the building. The building features a front gable roof. A partial-width gabled porch has tapered pillars on brick piers. A large 2nd story addition obscures the original bungalow form of the house.

Cultural Data

The 1920 Census listed Olaf Bordvack as the owner and occupant of the building. Olaf was born in Norway and immigrated in 1909. Olaf worked as a fisherman for halibut. The 1930 and 1940 census records listed Edmund Hansen as the owner and occupant of the house. Edwin worked as a mail carrier at the U.S. Postal Service.

1817 N 47TH ST

Historic name: Bean, Lewis

and Mary, House

Secondary building: Non

Contributing

Parcel: 4083802350

Year Built: ca. 1914

Status: Contributing

Style: Craftsman Architect/Builder: Unknown/R.

Vallet

Plat: LAKE UNION 2ND ADD.

block 15 lots 3-4

Name of Property County and State

Description

Built ca. 1914 according to the King County Assessor, this 1.5 story Craftsman style house features a concrete foundation supporting the platform structure. Horizontal board clads the building. The building features a side gable roof with bargeboards and brackets. A shed roof dormer is present. A full-width recessed porc is supported by battered brick piers. Windows are wood.

Cultural Data

The 1920 and 1930 census records listed Lewis (Louis) Bean as the owner and occupant of the building. Lewis worked as an engineer for a locomotive and later a contractor for a painting. The 1940 Census listed Mary Bean as the owner of the house.

1818 N 47TH ST

Historic name: Cary, Elmer,

House

Secondary building: Non

Contributing

Parcel: 4083801665

Year Built: ca. 1923

Style: Colonial Revival

Plat: LAKE UNION 2ND ADD,

block 10 lots 17-18

Description

Built ca. 1923 according to the King County Assessor, this 1 story Colonial Revival style bungalow features a concrete foundation supporting the platform structure. Combed cedar shingles clad the building. The building features a clipped side gable roof. A partial-width clipped gable porch has eave returns. Windows are vinyl. Solar panels are present on the roof.

Cultural Data

The 1930 Census listed Elmer Cary as the owner and occupant of the house. Elmer worked as a carpenter. The 1940 Census listed Olive Gay as the owner and occupant of the house.

1821 N 47TH ST

Year Built: ca. 1950 **Historic name: Unknown** Secondary building: None

Style: Minimal Traditional

Status: Non Contributing Architect/Builder:

Unknown/Frank Buckley

Status: Contributing

Unknown/Robert Catto

Architect/Builder:

Parcel: 4083802335 Plat: LAKE UNION 2ND ADD.

block 15 lots 1-2

Description

Built ca. 1950 according to the King County Assessor, this 1 story Minimal Traditional style house features a concrete block foundation supporting the platform structure. Brick clads the building. The building features a pyramidal hip roof. Windows are wood.

Cultural Data

This building was constructed outside of the period of significance for the historic district.

1822 N 47TH ST

Historic name: Clark, George,

Year Built: ca. 1923

Status: Contributing

Secondary building: None Style: Dutch Colonial Revival Architect/Builder:

Unknown/D.E. Peterson

Parcel: 4083801680 Plat: LAKE UNION 2ND ADD,

block 10 lots 18-19-20

Description

Built ca. 1923 according to the King County Assessor, this 1.5 story Dutch Colonial Revival style house features a concrete foundation supporting the platform structure. Wood lap siding clads the building. The building features a gambrel

OMB No. 1024-0018

WALLINGFORD-MERIDIAN STREETCAR HISTORIC DISTRICT

Name of Property

KING COUNTY, WA

OMB No. 1024-0018

County and State

roof with eave returns. A central front porch with classical columns shelters the front entrance. Windows are vinyl. A basement-level garage is present on the main elevation.

Cultural Data

The 1930 Census listed George Clark as the owner and occupant of the house. George worked as an advertising for a publishing. The 1940 Census listed Erving Rutledge as the owner and occupant of the house. Erving worked as a salesman at a real estate company.

1900 N 47TH ST

Historic name: McKeon,

Secondary building: None

Year Built: ca. 1924

Status: Non Contributing

James, House

Style: No Style

Architect/Builder: Unknown/Unknown

Parcel: 4083801395

Plat: LAKE UNION 2ND ADD,

block 9 lots 13-14

Description

Built ca. 1924 according to the King County Assessor, this 2-story house features a concrete foundation supporting the platform structure. Cement fiber board shingles clad the building. The building features a side gable roof. Windows are vinyl. A shed roof shelters the front entrance. The house has been remodeled.

Cultural Data

The 1930 Census listed James McKeon as the owner and occupant of the house. James was born in Northern Ireland and immigrated in 1904. James worked as a stevedore for shipping. The 1940 Census listed Nellie Holm as the renter of the house.

1901 N 47TH ST

Historic name: Unknown Secondary building: Non

Contributing

Parcel: 4083802565

Year Built: ca. 1922 Style: Craftsman

Status: Non Contributing Architect/Builder: Unknown/J.

M. Christensen

Plat: LAKE UNION 2ND ADD.

block 16 lots 11-12

Description

Built ca. 1922 according to the King County Assessor, this 2.5 story Craftsman style house features a concrete foundation supporting the platform structure. Cement fiber board clads the building. The building features a side gable roof. A partialwidth gabled porch features short tapered posts on tall piers. Windows are new, likely aluminum clad wood windows. The house has been remodeled with a new second story obscuring the original bungalow form.

Cultural Data

The 1930 Census listed Sidney Bevins as the renter of the house. Sidney worked as a salesman for a produce man. The 1940 Census listed Roland Harris as the renter of the house. Roland worked as a manager for a wholesale flower pot company.

1905 N 47TH ST

Historic name: Unknown Secondary building:

Year Built: ca. 1922 Style: Craftsman

Status: Contributing

Architect/Builder: Unknown/J.

M. Christensen

Contributing Parcel: 4083802550 Plat: LAKE UNION 2ND ADD,

block 16 lots 9-10-11

Description

Built ca. 1922 according to the King County Assessor, this 1.5 story Craftsman style house features a concrete foundation supporting the platform structure. Shingles clads the building. The building features a side gable roof with brackets and bargeboards. A partial-width gabled porch has wood pillars on piers. Windows are wood multi-lite over one sash.

Name of Property County and State

Cultural Data

The 1930 Census listed John Olson as the owner and occupant of the house. John was born in Sweden and immigrated in 1907. John worked as a carpenter. The 1940 Census listed Earl Ross as the owner and occupant of the house. Earl worked as an electrician at a grain processing company.

1906 N 47TH ST

Historic name: Unknown Year Built: ca. 1920 Status: Contributing Secondary building: None Style: No Style Architect/Builder: Unknown/Unknown

Parcel: 4083801415 Plat: LAKE UNION 2ND ADD,

block 9 lots 14-15

Description

Built ca. 1920 according to the King County Assessor, this 1.5 story, house features a concrete foundation supporting the platform structure. Wood clapboards and coursed wood shingles clad the building. The building features a front gable roof. A partial-width porch hood is carried on corbels. The front door is a wood door with 15 lites with 10-lite sidelights. Windows are vinyl.

Cultural Data

The 1920 Census listed Arthur Weissenborn as the renter of the building. Arthur worked in the building interior industry. The 1920 Census listed William C. Filer as the owner and occupant of the building. William worked as a salesman for a grocery store. The 1940 Census listed Ruby Fletcher as the renter of the house.

1908 N 47TH ST

Historic name: Unknown Year Built: ca. 1918 Status: Contributing

Secondary building: None Style: Craftsman Architect/Builder: Unknown/J.

G. Oleson

Parcel: 4083801430 Plat: LAKE UNION 2ND ADD,

block 9 lots 16-17

Description

Built ca. 1918 according to the King County Assessor, this 1.5 story Craftsman style house features a concrete foundation supporting the platform structure. Shingles clad the building. The building features a side gable roof with bargeboards and brackets. A partial-width gabled porch has a curved header and tapered posts on tall piers. Windows are vinyl. A basement-level garage is present beneath the porch.

Cultural Data

The 1940 Census listed John Olson as the owner and occupant of the house. John was born in Sweden and worked as a carpenter in the construction industry.

1909 N 47TH ST

Historic name: Unknown Year Built: ca. 1922 Status: Contributing

Secondary building: Non Style: Craftsman Architect/Builder: Unknown/L.

Contributing M. Christensen

Parcel: 4083802540 Plat: LAKE UNION 2ND ADD,

block 16 lots 8-9

Description

Built ca. 1922 according to the King County Assessor, this 1.5 story Craftsman style house features a concrete foundation supporting the platform structure. Shingles clads the building. The building features a side gable roof with bargeboards and brackets. A partial-width gabled porch features clustered wood posts on tall piers. Windows are 6:1 wood sash.

Cultural Data

The 1930 and 1940 census records listed James Gilman as the owner and occupant of the house. James was born in Canada and immigrated in 1891. James worked as a printer for a newspaper.

OMB No. 1024-0018

Name of Property County and State

1912 N 47TH ST

Historic name: Robertson,

George, House

Secondary building: Non

Contributing

Parcel: 4083801436

Year Built: ca. 1901

Style: No Style

Status: Non Contributing

OMB No. 1024-0018

KING COUNTY, WA

Architect/Builder: Unknown/Unknown

Plat: LAKE UNION 2ND ADD,

block 9 lots 17-18

Description

Built ca. 1901 according to the King County Assessor, this 2-story house features a concrete block foundation supporting the platform structure. Aluminum clads the building. The building features a front gable roof. Windows are aluminum. The house has had its original porch infilled and a second story addition added.

Cultural Data

The 1910 and 1920 census records listed George Robertson as the owner and occupant of the building. George was born in Scotland and immigrated in 1887. George worked as a blacksmith. The 1920 Census listed Clarence Conklin as the renter of the building. Clarence worked as a chauffeur for a garage. The 1930 Census listed Percy Rossman as the renter of the house. Percy worked as a clerk. The 1940 Census listed Elmer Munson as the renter of the house. Elmer worked as a pipe foreman for a navy yard.

1914 N 47TH ST

Historic name: Unknown Secondary building: Non

Contributing

Parcel: 4083801445

Year Built: ca. 2000 Style: No Style

Plat: LAKE UNION 2ND ADD,

block 9 lots 19-20

Architect/Builder:

Unknown/Edward Thomas

Status: Non Contributing

Unknown/J.R. VanEmelen

Architect/Builder:

Status: Non Contributing

Description

Built ca. 2000 according to the King County Assessor, this 2-story house features a concrete foundation supporting the platform structure. Shingles clads the building. The building features a front gable roof and a full-width porch. Windows are vinyl.

Cultural Data

This building was constructed outside of the period of significance for the historic district.

1915 N 47TH ST

Historic name: Unknown Secondary building: Non

Contributing

Parcel: 4083802525

Year Built: ca. 1922

Style: Craftsman

Plat: LAKE UNION 2ND ADD.

block 16 lots 6-7-8

Description

Built ca. 1922 according to the King County Assessor, this 1.5 story Craftsman house features a concrete foundation supporting the platform structure. Vinyl clads the building. The building features a clipped gable roof. Windows are aluminum. A partial-width porch features wood pillars on brick piers. The new cladding and windows obscure original Craftsman detailing.

Cultural Data

The 1930 Census listed Wayde Watters as the renter of the house. Wayde worked as a salesman for a real estate office. The 1940 Census listed James Holland as the renter of the house. James worked as a switchman for a Northern Pacific railroad.

1919 N 47TH ST

Historic name: Duffy, Michael, Year Built: ca. 1922 Status: Contributing

WALLINGFORD-MERIDIAN STREETCAR HISTORIC DISTRICT

Name of Property County and State

House

Secondary building: Architect/Builder: Style: Craftsman

Contributing

Parcel: 4083802515 Plat: LAKE UNION 2ND ADD,

block 16 lots 5-6

Description

Built ca. 1922 according to the King County Assessor, this 1.5 story Craftsman style house features a concrete foundation supporting the platform structure. Wood lap siding and coursed shingles clad the building. The building features a side gable roof with bargeboards and brackets. A partial-width porch is supported by tapered pillars on tall brick piers. Windows are wood.

Cultural Data

The 1930 and 1940 census records listed Michael Duffy as the owner and occupant of the house. Michael was the proprietor of a cigar stand.

1920 N 47TH ST

Historic name: Barr, William, Year Built: ca. 1908 Status: Contributing

House

Secondary building: None Style: Craftsman Architect/Builder:

Unknown/W. Barr

Plat: LAKE UNION 2ND ADD, Parcel: 4083801455

block 9 lots 20-21

Description

Built ca. 1908 according to the King County Assessor, this 1.5 story Craftsman style house features a concrete foundation supporting the platform structure. Combed cedar shakes clad the building. The building features a front gable roof with bargeboards and brackets. A partial-width porch is supported by tapered pillars. Windows are wood.

Cultural Data

The 1910 Census listed William Barr as the owner and occupant of the building. William was born in Canada and immigrated in 1880. William worked as a contractor. The 1920, 1930, and 1940 census records listed Leonard J Boyle as the owner and occupant of the building. Leonard was born in Canada and immigrated in 1906. Leonard worked as a washer and later a foreman for a laundry.

N 48TH STREET

1406 N 48TH ST

Historic name: Martin, Earl, Year Built: ca. 1928 Status: Contributing

House

Architect/Builder: Secondary building: Style: Tudor Revival Unknown/Unknown

Contributing Parcel: 6865200395 Plat: PORTERFIELDS ADD,

block 8 lots 9

Description

Built ca. 1928 according to the King County Assessor, this 1.5 story Tudor Revival style converted single to multi-family building features a concrete foundation supporting the platform structure. Brick clads the building. The building features a cross gable roof. A gable with a recessed alcove highlights the entrance. Windows are wood sash with leaded lites.

Cultural Data

The 1930 Census listed Earl Martin as the owner and occupant of the house. Earl worked as a contractor for a building. The 1940 Census listed Wilbert Saunders as the as the owner and occupant of the house. Wilbert worked as a bakery commission man for a wholesale bakery.

OMB No. 1024-0018

KING COUNTY, WA

Unknown/J.R. VanEmelen

WALLINGFORD-MERIDIAN STREETCAR HISTORIC DISTRICT

Name of Property County and State

1409 N 48TH ST

Historic name: Unknown Year Built: ca. 1916 Status: Non Contributing

Secondary building: None Style: No Style Architect/Builder: Unknown/Unknown

Parcel: 6865200440 Plat: PORTERFIELDS ADD,

block 9 lots 5

Description

Built ca. 1916 according to the King County Assessor, this 2-story house features a concrete foundation supporting the platform structure. Decorative shake clads the building. The building features a front gable roof. Windows are vinyl. The house has a large addition.

Cultural Data

The 1920 Census listed Henry Green as the renter of the house. Henry worked as a Description director for a high school. The 1930 Census listed Adah Trafton as the renter of the house. The 1940 Census listed Anne Murray as the renter of the house. Anne worked as a reader to blind for the WPA reader to blind.

1411 N 48TH ST

Historic name: Espland, Year Built: ca. 1908 Status: Non Contributing

Magnus, House

Secondary building: None Style: No Style Architect/Builder: Unknown/Unknown

Parcel: 6865200435 Plat: PORTERFIELDS ADD,

block 9 lots 4

Description

Built ca. 1908 according to the King County Assessor, this 1 story house features a concrete foundation supporting the platform structure. Horizontal board clads the building. The building features a side gable roof with a shed roof. Windows are vinyl.

Cultural Data

The 1910 and 1920 census records listed Magnus Espland as the owner and occupant of the house. Magnus was born in Norway and immigrated in 1894. Magnus worked as a laborer and later a foreman for a street grading company. The 1930 Census listed John Whiteaker as the owner and occupant of the house. John worked as a credit man for a rubber company.

1412 N 48TH ST

Historic name: Booth, Year Built: ca. 1924 Status: Contributing

Charlotte, House

Secondary building: None Style: Craftsman Architect/Builder: Unknown/Unknown

Parcel: 6865200400 Plat: PORTERFIELDS ADD,

block 8 lots 9

Description

Built ca. 1924 according to the King County Assessor, this 1.5 story Craftsman style house features a concrete foundation supporting the platform structure. Horizontal board clads the building. The building features a clipped side gable roof with bargeboards and brackets. A partial-width clipped gable roof with wood pillars on brick piers. A basement-level garage is present on the main elevation. Windows are wood.

Cultural Data

The 1930 Census listed Charlotte Booth as the owner and occupant of the house. The 1940 Census listed Mary Cultain as the owner and occupant of the house. Mary worked as an assistant bookkeeper for a wholesale dry cleaning company.

OMB No. 1024-0018

WALLINGFORD-MERIDIAN STREETCAR HISTORIC DISTRICT

Name of Property County and State

1417 N 48TH ST

Historic name: Smith, F. W., Year Built: ca. 1908

Status: Contributing

OMB No. 1024-0018

KING COUNTY, WA

House

Secondary building:

Style: Classical Revival

Architect/Builder: Unknown/Unknown

Contributing Parcel: 6865200430

Plat: PORTERFIELDS ADD,

block 9 lots 3

Description

Built ca. 1908 according to the King County Assessor, this 1 story Classical Revival style bungalow features a concrete foundation supporting the platform structure. Horizontal board and coursed shingles clad the building. The building features a cross gable roof with bargeboards and purlins. A full-width front porch with wood pillars on stucco-clad piers. Windows are 1:1 wood sash.

Cultural Data

The 1910 Census listed F.W. Smith as the owner and occupant of the house. Smith worked as a builder. The 1920 Census listed Harold Collins as the renter of the house. Harold worked as a driver for a taxi. The 1930 Census listed Robert Draper as the renter of the house. Robert worked as a mining engineer. The 1940 Census listed Richard Kemp as the owner and occupant of the house. Richad worked as a salesman for a gas company.

1418 N 48TH ST

Historic name: Kroeger, John,

Year Built: ca. 1906

Status: Contributing

House

Secondary building: Non

Parcel: 6865200405

Contributing

Style: Classical Revival

Architect/Builder: Unknown/Unknown

Plat: PORTERFIELDS ADD,

block 8 lots 10

Description

Built ca. 1906 according to the King County Assessor, this 1.5 story Classical Revival style house features a concrete foundation supporting the platform structure. Shingles clads the building. The building features a front roof. A full-width hipped porch is supported by pillars. Windows are vinyl.

Cultural Data

The 1910 Census listed John Kroeger as the owner and occupant of the house. John was born in Germany and immigrated in 1881. John worked as a washer for a laundry. The 1930 Census listed Elmer Bartlett as the owner and occupant of the house. Elmer worked as an engineer for a logging camp. The 1940 Census listed John W. Russell as the renter of the house. John worked as a sewer work in street construction.

1420 N 48TH ST

Historic name: Larrison, Earl,

Year Built: ca. 1906

Status: Non Contributing

House

Secondary building:

Style: Classical Revival

Architect/Builder: Unknown/Unknown

Contributing

Parcel: 6865200410

Plat: PORTERFIELDS ADD,

block 8 lots 11

Description

Built ca. 1906 according to the King County Assessor, this 2-story Classical Revival style house features a concrete foundation supporting the platform structure. Horizontal board clads the building. The building features a front gable roof and a gabled porch. A large two-story addition obscures the original bungalow form. The original windows are 1:1 wood sash: there are new material windows in the addition.

Cultural Data

The 1930 and 1940 census records listed Earl Larrison as the owner and occupant of the house. Earl worked as an accountant for a life insurance company.

Name of Property County and State

1421 N 48TH ST

Historic name: Unknown Secondary building: Non

Contributing

Parcel: 6865200425

Year Built: ca. 1908 Style: Craftsman

Status: Contributing Architect/Builder: Unknown/Unknown

Status: Non Contributing

Architect/Builder:

Unknown/Unknown

Status: Contributing

Architect/Builder:

Unknown/Unknown

Plat: PORTERFIELDS ADD,

block 9 lots 2

Description

Built ca. 1908 according to the King County Assessor, this 2-story Craftsman style house features a concrete foundation supporting the platform structure. Horizontal board clads the building. The building features a front gable roof with bargeboards, rafter tails, and brackets. A partial-width gabled porch has tapered pillars on short piers. Windows are 1:1 wood sash. A street-level garage is present on the front elevation (added in 1947). The original stickwork on the house was removed by the 1940s. This house is the same original design as 1425 and 1429 N 48th Street.

Cultural Data

The 1920 Census listed Alma Witt as the occupant of the house. The 1930 Census listed Dora Lanning as the owner and occupant of the house. Dora worked as an operator for a beauty parlor. The 1940 Census listed E. C. Clayton, Jr, as the owner and occupant of the house. They worked as a marine engineer at a steam ship company.

1425 N 48TH ST

Historic name: Unknown Secondary building: Non

Contributing

Parcel: 6865200421

Year Built: ca. 1908

Style: No Style

Plat: PORTERFIELDS ADD.

block 9 lots 1-2

Description

Built ca. 1908 according to the King County Assessor, this 2-story Craftsman style house features a concrete foundation supporting the platform structure. Cement fiber board clads the building. The building features a front gable roof with bargeboards, rafter tails, and brackets. A partial-width gabled porch has tapered pillars on short piers. Windows are metal compatible replacement sash. The original stickwork on the house was removed by the 1940s. This house is the same original design as 1421 and 1429 N 48th Street.

Cultural Data

The 1910 Census listed Delbert H. Lovery as the renter of the house. Delbert worked as a newspaperman. The 1920, 19330, and 1940 census records listed William Gates as the owner and occupant of the house. William was an inspector for steel ships and later a marine engineer at a stream ship company.

1426 N 48TH ST

Historic name: Anderson,

John, House

Secondary building: Non

Contributing

Parcel: 6865200415

Year Built: ca. 1928

Style: Tudor Revival

Plat: PORTERFIELDS ADD.

block 8 lots 12

Description

Built ca. 1928 according to the King County Assessor, this 1.5 story Tudor Revival style house features a concrete foundation supporting the platform structure. Cement fiber board clads the building. The building features a cross gable roof with eave returns. A gable highlights the front entrance with a curved entryway. Windows are replacement multi-lite sash.

Cultural Data

The 1930 and 1940 census records listed John Anderson as the owner and occupant of the house. John worked as an accountant for a building company and later a wholesale bakery.

OMB No. 1024-0018

Name of Property County and State

1429 N 48TH ST

Historic name: Unknown Secondary building:

Contributing

Parcel: 6865200420

Year Built: ca. 1908 Style: Craftsman Status: Contributing Architect/Builder: Unknown/Unknown

Status: Contributing

Architect/Builder:

Unknown/Unknown

OMB No. 1024-0018

KING COUNTY, WA

Plat: PORTERFIELDS ADD,

block 9 lots 1

Description

Built ca. 1908 according to the King County Assessor, this 2-story Craftsman style house features a concrete foundation supporting the platform structure. Combed cedar shakes clad the building. The building features a front gable roof with bargeboards, rafter tails, and brackets. A partial-width gabled porch has tapered pillars on short piers and is glassed in. Windows are 1:1 wood sash. The original stickwork on the house was removed by the 1940s. This house is the same original design as 1421 and 1425 N 48th Street.

Cultural Data

The 1920 and 1930 census records listed Bessie White as the owner and occupant of the house. Bessie worked as a keeper for a boarding house. The 1940 Census listed Felix Ortman as the renter of the house. Felix worked as a registered druggist at a retail drug store.

1603 N 48TH ST

Historic name: Mangini, Joe

and Mary, House

Secondary building:

Contributing Parcel: 4083801895

Year Built: ca. 1900

Style: Classical Revival

Plat: LAKE UNION 2ND ADD,

block 12 lots 11-12

Description

Built ca. 1900 according to the King County property record card, this 1.5 story Classical Revival style house features a concrete foundation supporting the platform structure. Shingles clads the building. The building features a front gable roof with prominent gable wall dormers with eave returns. A full-width porch is supported by turned posts. Windows are 1:1 wood sash.

Cultural Data

The house was built in ca. 1900 on a large corner lot at 46th and Stone Way, where Bizzarro Italian Café and Blue Star Pub & Café now stand. Its address was 1307 N. 46th, according to some sources, and 4512 Stone Way according to others. By the 1920s, Joe (Giuseppe) Mangini, who emigrated from Italy in about 1902, owned the house. Joe and his brother Jack (Giacomo) Mangini were principals in the Seattle Garbage Co., sometimes called Seattle Hauling Co. or Seattle Garbage and Hauling Co., which contracted with the City of Seattle for many years. In 1925, Joe applied for a city permit to excavate a basement at 1603 N. 48th Street, where he would later move the house. The owner recently spoke with Joe's great-grandnephew, John Mangini, who confirmed that Joe moved the house to clear the lot at 46th and Stone Way and redevelop it with a more lucrative mixed-use commercial and residential building – today's Blue Star building. Joe and his wife Mary then resided in the new building

1607 N 48TH ST

Historic name: Unknown Secondary building:

Contributing Parcel: 4083801885

Plat: LAKE UNION 2ND ADD,

block 12 lots 9-10

Year Built: ca. 1906

Style: Free Classic

Status: Contributing Architect/Builder: Unknown/Unknown

Description

Built ca. 1906 according to the King County Assessor, this 1 story Free Classic style house features a concrete foundation supporting the platform structure. Wood clapboards and coursed shingles the building. The building features a cross gable roof with pediments. A flat roof porch shelters the front entrance and has decorative scrollwork. Windows are 1:1 wood sash.

WALLINGFORD-MERIDIAN STREETCAR HISTORIC DISTRICT

Name of Property County and State

Cultural Data

The 1910 Census listed Fredrick Bay as the renter of the house. Frederick worked in the produce business. The 1920 Census listed Conrad Bigland as the renter of the house. Conrad worked as a plasterer for houses. The 1930 Census listed Charles Byington as the renter of the house. Charles worked as a laborer doing odd jobs. The 1940 Census listed Ray Hedrick as the owner and occupant of the house. Ray worked as a laborer for the WPA work at Sand Point Naval Air station.

1608 N 48TH ST

Historic name: Keller, William, Year Built: ca. 1910 Status: Contributing

House

Secondary building: None Style: Craftsman Architect/Builder: Unknown/Unknown

Parcel: 4083800770 Plat: LAKE UNION 2ND ADD,

block 5 lots 16-17

Description

Built ca. 1910 according to the King County Assessor, this 1.5 story Craftsman style house features a concrete foundation supporting the platform structure. Horizontal board clads the building. The building features a front gable roof with broad eaves and brackets. A partial-width gabled porch has wood posts on a low porch wall. A corner square bay window has a gabled roof. Windows are aluminum.

Cultural Data

The 1920 Census listed William Keller as the owner and occupant of the house. William worked as a switchman for a railroad. The 1930 Census listed James McNerney as the renter of the house. James worked as a barber for a barber shop. The 1940 Census listed Willard Danskin as the owner and occupant of the house. Willard worked as a salesman for food products to homes.

1611 N 48TH ST

Historic name: Unknown Year Built: ca. 2014 Status: Non Contributing

Secondary building: None Style: No Style Architect/Builder: Unknown/Unknown

Parcel: 4083801875 Plat: LAKE UNION 2ND ADD,

block 12 lots 7-8

Description

Built ca. 2014 according to the King County Assessor, this 2-story house features a concrete foundation supporting the platform structure. Horizontal board clads the building. The building features a flat roof with eaves. Windows are wood.

Cultural Data

This building was constructed outside of the period of significance for the historic district.

1614 N 48TH ST

Historic name: Sternberg, Year Built: ca. 1911 Status: Contributing

Harry, House

Secondary building: None Style: Craftsman Architect/Builder: Unknown/Unknown

Parcel: 4083800780 Plat: LAKE UNION 2ND ADD,

block 5 lots 17-18-19

Description

Built ca. 1911 according to the King County Assessor, this 1 story Craftsman style bungalow features a concrete foundation supporting the platform structure. Horizontal board clads the building. The building features a front gable roof. A curved porch hood on corbels with wood posts shelters the front entrance. Windows are wood multi-lite sash.

OMB No. 1024-0018

WALLINGFORD-MERIDIAN STREETCAR HISTORIC DISTRICT

Name of Property County and State

Cultural Data

The 1920 and 1930 census records listed Harry Sternberg as the owner and occupant of the house. Harry worked as a longshoreman for a port commission. The 1940 Census listed Clara Smith as the owner and occupant of the house. Clara worked as a waitress at a restaurant.

1616 N 48TH ST

Historic name: Sweeney, Year Built: ca. 1914 Status: Non Contributing

Mary, House

Secondary building: None Style: No Style Architect/Builder: Unknown/Unknown

Parcel: 4083800795 Plat: LAKE UNION 2ND ADD,

block 5 lots 19-20

Description

Built ca. 1914 according to the King County Assessor, this 2-story house was converted from single family to multi-family. Shingles and cement fiber board clad the building. The building features a front gable roof. Windows are vinyl. The house looks like new construction due to extensive renovation.

Cultural Data

The 1920 and 1930 census records listed Mary A. Sweeney as the owner and occupant of the house. The 1940 Census listed Robert Krause as the renter of the house. Robert worked as a clerk at a retail grocery.

1617 N 48TH ST

Historic name: Unknown Year Built: ca. 2020 Status: Non Contributing Secondary building: None Style: No Style Architect/Builder: Unknown/Unknown

Parcel: 4083801865 Plat: LAKE UNION 2ND ADD.

block 12 lots 5-6

Description

Built ca. 2020 according to the King County Assessor, this 3-story, multifamily building features a concrete foundation supporting the platform structure. Cement fiber board clads the building. The building features a flat roof withparapet. Windows are vinyl.

Cultural Data

This building was constructed outside of the period of significance for the historic district.

1618 N 48TH ST

Historic name: Davis, John, Year Built: ca. 1916 Status: Non Contributing

House

Secondary building: None Style: Classical Revival Architect/Builder:

Unknown/Unknown

Parcel: 4083800805 Plat: LAKE UNION 2ND ADD,

block 5 lots 20-21

Description

Built ca. 1916 according to the King County Assessor, this 1 story Classical Revival style bungalow features a concrete foundation supporting the platform structure. Asbestos clads the building. The building features a hip roof with rafter tails and broad eaves. Windows are vinyl. The house has been quite altered.

Cultural Data

The 1920 Census listed John E. Davis as the owner and occupant of the house. John worked as a bookkeeper for an engineering company. The 1930 Census listed Lloyd Callison as the renter of the house. Lloyd worked as a foreman for an auto freight company.

OMB No. 1024-0018

WALLINGFORD-MERIDIAN STREETCAR HISTORIC DISTRICT

Name of Property County and State

1622 N 48TH ST

Status: Non Contributing Historic name: Unknown Year Built: ca. 1916

Architect/Builder: Secondary building: None Style: Craftsman Unknown/Unknown

Parcel: 4083800815 Plat: LAKE UNION 2ND ADD,

block 5 lots 21-22

Description

Built ca. 1916 according to the King County Assessor, this 1.5 story Craftsman style house features a concrete foundation supporting the platform structure. Cement fiber board clads the building and obscures original details. The building features a front gable roof with bargeboards. Windows are wood, but replacement units. A gabled porch is supported with wrought iron posts.

Cultural Data

The 1920 Census listed Thomas McNerney as the renter of the house. Thomas worked as a driver for a bakery. The 1930 Census listed Helen Roeneman as the owner and occupant of the house. Helen worked as a laundress for a laundry. The 1940 Census listed Albert Larson as the owner and occupant of the house. Albert was born in Norway and worked as a fisherman in the commercial fishing industry.

1628 N 48TH ST

Historic name: Unknown Year Built: ca. 1949 **Status: Non Contributing** Secondary building: Non **Style: Minimal Traditional** Architect/Builder: Unknown/Unknown Contributing

Parcel: 4083800825 Plat: LAKE UNION 2ND ADD,

block 5 lots 23-24

Description

Built ca. 1949 according to the King County Assessor, this 1 story Minimal Traditional style house features a concrete block foundation supporting the platform structure. Shingles clads the building. The building features a side gable roof. Windows are wood.

Cultural Data

This building was constructed outside of the period of significance for the historic district.

1701 N 48TH ST

Court Apartments

Year Built: 1929 **Historic name: Bungalow Status: Contributing**

Secondary building: Style: Tudor Revival Architect/Builder: Harry B.

Contributing McKnight/Unknown

Parcel: 4083801705 Plat: LAKE UNION 2ND ADD, block 11 lots 1 THRU 10

Description

Built ca. 1930 according to the King County Assessor, this 1.5 story Tudor Revival style apartment building features a concrete foundation supporting the platform structure. Brick clads the building with some stucco and half timbering in gable ends. The building features a cross gable roof with some gabled dormers. Windows are vinyl in the original openings. Porch hoods with corbels mark each entrance. This building is similar design to 1715 N 48th Street.

Cultural Data

The 1940 Census listed Ruth Taber as a renter in the building. Ruth worked as a secretary at a prosecuting attorney office.

OMB No. 1024-0018

Name of Property County and State

1715 N 48TH ST

Historic name: Unknown Year Built: ca. 1929 Status: Contributing Secondary building: Style: Tudor Revival Architect/Builder: Unknown/Unknown

Parcel: 4083801705 Plat: LAKE UNION 2ND ADD,

block 11 lots 1-10

Description

Built ca. 1929 according to the King County Assessor, this 1.5 story Tudor Revival style apartment building features a concrete foundation supporting the platform structure. Brick clads the building with some stucco and half timbering in gable ends. The building features a cross gable roof with some gabled dormers. Windows are vinyl in the original openings. Porch hoods with corbels mark each entrance. This building is similar design to 1701 N 48th Street.

Cultural Data

The 1930 Census listed Raha Louring as a rener in the building. Raha was born in Denmark and immigrated in 1919. Raha worked as a salesman for a glassware company.

1800 N 48TH ST

Historic name: Unknown Year Built: ca. 1920 Status: Non Contributing Secondary building: Non Style: Colonial Revival Architect/Builder: Unknown/Unknown

Parcel: 4083801010 Plat: LAKE UNION 2ND ADD,

block 7 lots 11-12

Description

Built ca. 1920 according to the King County Assessor, this 1 story Colonial Revival style house features a concrete foundation supporting the platform structure. Brick and wood lapped siding clads the building. The building features a side clipped gable roof. Windows are aluminum. A detached street-level garage is present at the back of the lot.

Cultural Data

The 1930 Census listed William Rufus as the owner and occupant of the house. William worked as a painter of houses.

1806 N 48TH ST

Historic name: Hughes, Altae, Year Built: ca. 1923 Status: Contributing

House

Secondary building: Style: Craftsman Architect/Builder: Contributing Unknown/Unknown

Parcel: 4083801020 Plat: LAKE UNION 2ND ADD,

block 7 lots 13-14

Description

Built ca. 1923 according to the King County Assessor, this 1.5 story Craftsman style house features a concrete foundation supporting the platform structure. Wood lap siding and coursed wood shingles clad the building. The building features a clipped side gable roof with bargeboards and brackets. A partial-width clipped gable porch has tapered wood pillars on tall brick piers. Windows are wood.

Cultural Data

The 1930 Census listed Altae Hughes as the owner and occupant of the house. Altae worked as a barber for a beauty parlor. The 1940 Census listed Martin Fall as the owner and occupant of the house. Martin was born in Norway and worked in the halibut fishing industry.

1811 N 48TH ST

Historic name: Enochson, Year Built: 1919 Status: Contributing

Sewell, House

Secondary building: Non Style: Craftsman Architect/Builder:

OMB No. 1024-0018

KING COUNTY, WA

OMB No. 1024-0018

Name of Property

County and State

Status: Contributing

Architect/Builder:

Unknown/Unknown

Status: Contributing

Architect/Builder:

Unknown/Unknown

Unknown/Unknown Contributing

Parcel: 4083801505 Plat: LAKE UNION 2ND ADD,

block 10 lots 6-7

Description

Built 1919 according to the King County property record card, this 1.5 story Craftsman style house features a concrete foundation supporting the platform structure. Coursed wood shingles clad the building. The building features a side gable roof with broad eaves, bargeboards, and brackets. A partial-width gabled porch has tapered pillars with a low balustrade. Windows are multi-lite over one wood sash.

Cultural Data

The 1920 Census listed Sewell Enochson as the owner and occupant of the house. Sewell worked as a teller for a bank. The 1930 Census listed John Jones as the owner and occupant of the house. John was born in England and immigrated in 1906. John worked as a night watchman for a store building.

1812 N 48TH ST

Historic name: Trumbull,

Edward, House

Secondary building:

Contributing

Parcel: 4083801030

Year Built: ca. 1914

Style: Craftsman

block 7 lots 14-15-16

Plat: LAKE UNION 2ND ADD,

Description

Built ca. 1914 according to the King County Assessor, this 1.5 story Craftsman style house features a concrete foundation supporting the platform structure. Coursed shingles clad the building. The building features a side gable roof with a shed dormer. A full-width porch shelters the front entrance. Windows are wood.

Cultural Data

The 1920 Census listed Edward Trumbull as the owner and occupant of the house. Trumbull worked as a commercial traveler for a rubber company. The 1930 and 1940 census records listed John A. Earley as the owner and occupant of the house. John worked as a civil engineer for a road construction and later a commissioner at a port.

1815 N 48TH ST

Historic name: Carman,

James, House

Secondary building: Non

Contributing

Parcel: 4083801505

Year Built: ca. 1923

Style: Craftsman

Plat: LAKE UNION 2ND ADD,

block 10 lots 4-5

Description

Built ca. 1923 according to the King County Assessor, this 1.5 story Craftsman style house features a concrete foundation supporting the platform structure. Horizontal board clads the building. The building features a front gable roof with bargeboards and brackets. A partial-width gabled porch classical columns. Windows are wood. Windows are wood.

Cultural Data

The 1930 Census listed James Carman as the owner and occupant of the house. James worked as a conductor for a railroad. The 1940 Census listed James Varney as the owner and occupant of the house. James was born in Canada and worked as a diesel engineer for a freight boat.

1816 N 48TH ST

Historic name: Miller, Catherine, House

Secondary building: Contributing

Year Built: ca. 1914

Status: Contributing

Style: Craftsman Architect/Builder: Unknown/Unknown

144

Name of Property County and State

Parcel: 4083801030 Plat: LAKE UNION 2ND ADD,

block 7 lots 17-18

Description

Built ca. 1914 according to the King County Assessor, this 1.5 story Craftsman style house features a concrete foundation supporting the platform structure. Raked cedar shingles clad the building. The building features a front gable with brackets. A full-width recessed porch is supported by wood pillars. A basement-level garage is present beneath the porch. Windows are 1:1 wood sash.

Cultural Data

The 1920 Census listed Catherine Miller as the owner and occupant of the house. The 1930 Census listed Charles Bisbee as the owner and occupant of the house. Charles worked as a clerk for wholesale house. The 1940 Census listed Frank Knox as the renter of the house. Frank worked as a truck driver at a beverage firm.

1819 N 48TH ST

Historic name: Jones, John,

House

Secondary building: Non

Contributing

Parcel: 4083801490

Year Built: ca. 1923 Status: Contributing

Architect/Builder: Unknown/Unknown

Plat: LAKE UNION 2ND ADD,

block 10 lots 2-4

Style: Craftsman

Description

Built ca. 1923 according to the King County Assessor, this 1.5 story Craftsman style house features a concrete foundation supporting the platform structure. Asbestos shingles clad the building. The building features a front gable roof with bargeboards and brackets. A partial-width gabled porch has short pillars on brick piers. Windows are wood. Windows are wood.

Cultural Data

The 1930 and 1940 census records listed John Jones as the owner and occupant of the house. John worked as a clerk at the U.S. Postal Service.

1820 N 48TH ST

Historic name: Burns, John,

Year Built: ca. 1914

Status: Contributing

Secondary building: None

Style: Craftsman

Architect/Builder: Unknown/Unknown

Parcel: 4083801056 Plat: LAKE UNION 2ND ADD,

block 7 lots 18-19

Description

House

Built ca. 1914 according to the King County Assessor, this 1.5 story Craftsman style house features a concrete foundation supporting the platform structure. Raked cedar shingles clad the building. The building features a front gable with brackets. A full-width recessed porch is supported by wood pillars. A basement-level garage is present beneath the porch. Windows are 1:1 wood sash.

Cultural Data

The 1920, 1930, and 1940 census records listed John Burns as the owner and occupant of the house. John was born in Ireland and immigrated in 1884. John worked as a bailiff for a courthouse.

1823 N 48TH ST

Historic name: Burnham,

William, House

Secondary building: Non

Contributing

Parcel: 4083801480

Year Built: ca. 1923

Status: Contributing

Style: Craftsman Architect/Builder: Unknown/Unknown

Plat: LAKE UNION 2ND ADD,

145

OMB No. 1024-0018

Name of Property County and State

block 10 lots 1-2

Description

Built ca. 1923 according to the King County Assessor, this 1.5 story Craftsman style house features a concrete foundation supporting the platform structure. Asbestos shingles clad the building. The building features a side gable roof with bargeboards and brackets. A full-width gabled porch has square pillars on brick piers. Windows are replacement units in the original openings.

Cultural Data

The 1930 Census listed William Burnham as the owner and occupant of the house. William was born in England and immigrated in 1906. William worked as a buyer for a lumber mill. The 1940 Census listed Vincent Skreivan as the owner and occupant of the house. Vincent was born in Bohemia and worked as a barber as owner of the business.

1824 N 48TH ST

Historic name: Conners,

Frank, House

Secondary building:

Contributing Parcel: 4083801065 Style: Craftsman

Year Built: ca. 1915

block 7 lots 19-20

Plat: LAKE UNION 2ND ADD,

Description

Built ca. 1914 according to the King County Assessor, this 1.5 story Craftsman style house features a concrete foundation supporting the platform structure. Coursed wood shingles clad the building. The building features a side gable roof with broad eaves and brackets. A flat-roof porch with wrought iron supports and brick piers is present on the main elevation. Windows are multi-lite over one sash.

Cultural Data

The 1920 Census listed Frank Conners as the owner and occupant of the house. Frank worked as a master for a dry dock. The 1930 Census listed Wendell Daggett as the owner and occupant of the house. Wendell worked as a painter. The 1940 Census listed Nobel Strubin as the owner and occupant of the house. Nobel worked as an investigator for the Internal Revenue Service.

1908 N 48TH ST

Historic name: Williams, Ellis,

Year Built: ca. 1923

Status: Contributing

Status: Contributing

Architect/Builder:

Unknown/Unknown

House

Secondary building:

Style: Craftsman

Architect/Builder: Unknown/Unknown

Contributing Parcel: 4083801205

Plat: LAKE UNION 2ND ADD,

block 8 lots 16-17

Description

Built ca. 1923 according to the King County Assessor, this 1.5 story Craftsman style house features a concrete foundation supporting the platform structure. Horizontal board clads the building. The building features a side gable roof with bargeboards and brackets. A centered gabled porch has wood pillars and a low porch wall with glazing added. Windows are fixed wood sash.

Cultural Data

The 1930 Census listed Ellis Williams as the owner and occupant of the house. Ellis worked as a clerk for a butter store. The 1940 Census listed Joseph Sommer as the owner and occupant of the house. Joseph worked as an adjuster in auto insurance.

1909 N 48TH ST

Historic name: Phillips,

Selma, House

Secondary building: None

Year Built: ca. 1918

Style: Craftsman

Status: Contributing

Architect/Builder:

146

OMB No. 1024-0018

KING COUNTY, WA County and State

Name of Property

Unknown/Unknown

OMB No. 1024-0018

Parcel: 4083801340 Plat: LAKE UNION 2ND ADD,

block 9 lots 8-9

Description

Built ca. 1918 according to the King County Assessor, this 1.5 story Craftsman style house features a concrete foundation supporting the platform structure. Horizontal board clads the building. The building features a front gable roof. Windows are wood.

Cultural Data

The 1920 Census listed Selma Phillips as the owner and occupant of the house. Selma worked as a clerical work for a railroad office. The 1930 Census listed Harry Battomley as the renter of the house. Harry worked as a clerk for a gas company. The 1940 Census listed Butler Paige as the owner and occupant of the house. Butler worked as an accountant.

1913 N 48TH ST

Historic name: Sharkey,

Charles, House

Secondary building:

Contributing

Parcel: 4083801330

Year Built: ca. 1913 Status: Contributing

> Architect/Builder: Unknown/Unknown

Plat: LAKE UNION 2ND ADD,

block 9 lots 7-8

Style: Craftsman

Description

Built ca. 1913 according to the King County Assessor, this 1.5 story Craftsman style house ffeatures a concrete foundation supporting the platform structure. Horizontal board clads the building. The building features a front gable roof with bargeboars and brackets. A partial-width gabled porch shelters the front entrance. Windows are wood.

Cultural Data

The 1920, 1930, and 1940 census records listed Charles Sharkey as the owner and occupant of the house. Charles worked as a steward for a lumber company, then a steward for a steam ship, and later a waiter for a lunch room.

1914 N 48TH ST

Year Built: ca. 1918 **Status: Non Contributing Historic name: Unknown**

Architect/Builder: Secondary building: None Style: Colonial Revival Unknown/Unknown

Parcel: 4083801215 Plat: LAKE UNION 2ND ADD,

block 8 lots 17-18-19

Description

Built ca. 1918 according to the King County Assessor, this 1 story Colonial Revival style bungalow features a concrete foundation supporting the platform structure. Cement fiber board clads the building. The building features a side gable roof with boxed eaves. A gabled porch hood on corbels shelters the front door. Windows are vinyl.

Cultural Data

The 1930 Census listed Grace Bryant as the owner and occupant of the house. Grace worked as a bookkeeper for an electric shop. The 1940 Census listed James Piston as the owner and occupant of the house. James was born in Wales and worked as a janitor at the University of Washington.

1916 N 48TH ST

Historic name: Morgan, David, Year Built: ca. 1911 Status: Contributing

House

Secondary building:

Parcel: 4083801230

Contributing

Plat: LAKE UNION 2ND ADD,

block 8 lots 19-20

Style: Craftsman

Architect/Builder: Unknown/Unknown

Name of Property County and State

Description

Built ca. 1911 according to the King County Assessor, this 1 story Craftsman style bungalow features a concrete foundation supporting the platform structure. Horizontal board clads the building. The building features a front gable roof with bargeboards and brackets. A partial-width gabled porch shelters the front entrance. Windows are wood. A street-level garage is present on the main elevation.

Cultural Data

The 1920 Census listed David Morgan as the owner and occupant of the house. David was born in Wales and immigrated in 1886. David worked as a deputy sheriff for a city. The 1930 Census listed Harry Culver as the renter of the house. Harry worked as a salesman for a real estate office. The 1940 Census listed Elizabeth Morgan as the owner and occupant of the house. Elizabeth was born in Wales and worked in housework.

1917 N 48TH ST

Historic name: Lyons, Daniel, Year Built: ca. 1932 Status: Contributing

House

Secondary building: None Style: Tudor Revival Architect/Builder: Unknown/Unknown

Parcel: 4083801320 Plat: LAKE UNION 2ND ADD,

block 9 lots 5-6

Description

Built ca. 1932 according to the King County Assessor, this 1.5 story Tudor Revival style house features a concrete foundation supporting the platform structure. Brick clads the building. The building features a parallel gable roof. Windows are leaded glass wood casements. Brick soldier courses form the headers for the windows. A basement-level garage is present on the main elevation.

Cultural Data

The 1940 Census listed Daniel Lyons as the owner and occupant of the house. David worked at a circulation for a daily paper.

1920 N 48TH ST

Historic name: Unknown
Secondary building: None
Style: Minimal Traditional
Style: Minimal Traditional
Architect/Builder:
Unknown/Unknown

Parcel: 4083801238 Plat: LAKE UNION 2ND ADD, block 8 lots 21 THRU 24

Description

Built ca. 1944 according to the King County Assessor, this 1 story Minimal Traditional style house features a concrete block foundation supporting the platform structure. Brick clads the building. The building features a hip roof. Windows are wood.

Cultural Data

This building was constructed outside of the period of significance for the historic district.

1921 N 48TH ST

Historic name: Lokken, Year Built: ca. 1932 Status: Contributing

Harold, House

Secondary building: None Style: Tudor Revival Architect/Builder: Unknown/Unknown

Parcel: 4083801310 Plat: LAKE UNION 2ND ADD,

block 9 lots 4-5

Description

Built ca. 1932 according to the King County Assessor, this 1.5 story Tudor Revival style house features a concrete

OMB No. 1024-0018

WALLINGFORD-MERIDIAN STREETCAR HISTORIC DISTRICT

Name of Property County and State

foundation supporting the platform structure. Brick clads the building. The building features a cross gable roof with rakeboards. A gable above a curved entryway marks the front entrance. Windows are leaded glass wood sash. A basement-level garage is present on the main elevation

Cultural Data

The 1940 Census listed Harold Lokken as the owner and occupant of the house. Harold worked as an office manager at a trade association.

1924 N 48TH ST

Historic name: Unknown Year Built: ca. 1948 Status: Non Contributing

Secondary building: None Style: Modern Architect/Builder: Unknown/Unknown

Parcel: 4083801240 Plat: LAKE UNION 2ND ADD,

block 8 lots 21 THRU 24

Description

Built ca. 1948 according to the King County Assessor, this 1 story Modern style house features a concrete block foundation supporting the platform structure. Brick clads the building. The building features a hip roof. Windows are wood.

Cultural Data

This building was constructed outside of the period of significance for the historic district.

N 49TH ST

1412 N 49TH ST

Historic name: Kaul, Fred, Year Built: ca. 1921 Status: Contributing

House

Secondary building: Style: Tudor Revival Architect/Builder: Contributing Unknown/Unknown

Parcel: 6865200045 Plat: PORTERFIELDS ADD,

block 1 lots 9

Description

Built ca. 1921 according to the King County Assessor, this 1.5 story Tudor Revival style house features a concrete foundation supporting the platform structure. Brick clads the building. The building features a front gable roof with minimal eaves. A gabled front porch features a wide arched entry. Windows are mostly 1:1 wood sash with some vinyl replacements. A detached garage is present at the rear of the lot.

Cultural Data

The 1920 Census listed Fred Kaul as the owner and occupant of the house. Fred was born in Germany and immigrated in 1879. Fred worked as a baker for a railroad. The 1930 Census listed William Smith as the renter of the house. William worked as a salesman for a commission house. The 1940 Census listed Leonard Lally as the renter of the house. Leonard worked as a patrolman for the City of Seattle.

Status: Contributing

1413 N 49TH ST

Historic name: Litsey, Robert Year Built: ca. 1913

and Palma, House

Secondary building: Non Style: Craftsman Architect/Builder: Unknown/Unknown

Parcel: 6865200375 Plat: PORTERFIELDS ADD,

block 8 lots 4

bloc

Description

Built ca. 1913 according to the King County Assessor, this 1.5 story Craftsman style house was constructed as a single family building and converted to a multi-family building. Horizontal board clads the building. The building features a side gable roof. A full-width recessed porch has wood posts and a low balustrade. Windows are aluminum.

OMB No. 1024-0018

Name of Property

KING COUNTY, WA

OMB No. 1024-0018

County and State

Cultural Data

In 1910, Robert L. Litsey, wife Palma, their children Audrey, Edna, and Robert, and Palma's sister Ella Parker, a dress maker, and her daughter Arline lived at 1409 N 49th St. By 1920, the family had relocated to this house, which they owned. Robert worked as a policeman for a city. Palma was listed as the owner in 1930 and 1940.

1416 N 49TH ST

Historic name: Kroeger, John, Year Built: ca. 1921 Status: Contributing

House

Secondary building: Architect/Builder: Style: Craftsman Contributing Unknown/Unknown

Parcel: 6865200050 Plat: PORTERFIELDS ADD,

block 1 lots 10

Description

Built ca. 1921 according to the King County Assessor, this 1 story Craftsman style bungalow features a concrete foundation supporting the platform structure. Horizontal board clads the building. The building features a side gable roof with brackets and pierced bargeboards. A full-width gabled porch has wood pillars on brick piers. Windows are 1:1 wood sash.

Cultural Data

The 1920 Census listed John Kroeger as the owner and occupant of the house. John was born in Denmark and immigrated in 1885. John worked as a janitor for a clothing store. The Kauls lived at 1412 N. 49th St. in 1920, but in 1930 and 1940 were listed as the owners and occupants of this house. Fred was born in Germany and immigrated in 1885. Fred worked as a baker for a railroad commissary dept.

1417 N 49TH ST

Historic name: Beddow, H., Year Built: ca. 1905 **Status: Non Contributing**

House

Architect/Builder: Secondary building: Non Style: No Style

Contributing

Unknown/Unknown

Parcel: 6865200366 Plat: PORTERFIELDS ADD,

block 8 lots 2-3

Description

Built ca. 1905 according to the King County Assessor, this 1.5 story, house features a concrete block foundation supporting the platform structure. Stone, brick, and horizontal board clads the building. The building features a front gable roof with close eaves. Windows are vinyl. A partial-width gabled porch is present on the main elevation. Extensive alterations obscure the original appearance of the house.

Cultural Data

The 1910 Census listed H. Beddow as the owner and occupant of the house. They were born in England and immigrated in 1870. They worked as a jeweler. The 1920 Census listed Edward Meeker as the owner and occupant of the house. Edward worked as a driver for an auto truck company. The 1930 and 1940 census records listed Soren Oistad as the owner and occupant of the house. Soren worked as a salesman for school supplies.

1422 N 49TH ST

Status: Contributing Historic name: Unknown Year Built: ca. 1923 Architect/Builder: Secondary building: None Style: Tudor Revival Unknown/Unknown

Parcel: 6865200055 Plat: PORTERFIELDS ADD.

block 1 lots 11

Description

Built ca. 1923 according to the King County Assessor, this 1 story Tudor Revival style house features a concrete foundation supporting the platform structure. Wood lap siding clads the building. The building features a cross gable roof

WALLINGFORD-MERIDIAN STREETCAR HISTORIC DISTRICT

Name of Property

KING COUNTY, WA

OMB No. 1024-0018

County and State

Status: Non Contributing

with minimal eaves. Windows are leaded glass wood. A gabled porch with a classical pillar shelters the front entrance. A basement-level garage is present on the front elevation.

Cultural Data

The 1930 Census listed Walter Lommel as the renter of the house. Walter worked as an accountant for a jewelry store. The 1940 Census listed Charles Ivett as the renter of the house. Charles was born in England and worked as a carpenter in building construction.

1423 N 49TH ST

Historic name: Unknown Secondary building: Non

Contributing

Parcel: 6865200365

Year Built: ca. 1922

Style: Colonial Revival

Architect/Builder: Unknown/Unknown

Plat: PORTERFIELDS ADD, block 8 lots 2

Description

Built ca. 1922 according to the King County Assessor, this 1.5 story Colonial Revival style house features a concrete foundation supporting the platform structure. Brick clads the first story of the building with vinyl siding above the first floor windows and on the dormers. . The building features a side gable roof. A partial-width recessed porch has been infilled with brick and glazing. Vinyl siding obscures some of the original details. Windows are wood and vinyl.

Cultural Data

The 1930 Census listed Ray Trawbridge as the renter of the house. Ray worked as an engineer for a gas company. The 1940 Census listed Jessie Cox as the owner and occupant of the house. Jessie worked in painting for a building contractor.

1427 N 49TH ST

Historic name: Gaffney House Secondary building: Non

Contributing

Parcel: 6865200360

Year Built: 1912 **Style: Classical Revival**

Plat: PORTERFIELDS ADD,

block 8 lots 1

Description

Built in 1912 according to the King County property record card, this 1.5 story Classical Revival style house features a stone foundation supporting the platform structure. Brick clad and wood lap siding clad the building. Stone quoins frame the corners. The building features a front gable roof with reave returns and dormers with pediments. A partial-width portico has wood supports with a balcony above. Windows are 1:1 wood sash...

Cultural Data

The 1910 and 1920 census records listed Leslie (or Lawrence) Gaffney as the owner and occupant of the house. They worked as a bricklayer. The 1930 Census listed Orville Andrews as the renter of the house. Orville worked as an iron worker for bridge construction. The 1940 Census listed Julia Gaffney as the owner and occupant of the house. Julia was born in Canada.

1600 N 49TH ST

Parcel: 4083800550

Historic name: Unknown Secondary building: None Year Built: ca. 1910 Style: Craftsman

Status: Contributing Architect/Builder: Unknown/Unknown

Status: Contributing Architect/Builder:

Unknown/Unknown

Plat: LAKE UNION 2ND ADD,

block 4 lots 13-14

Description

Built ca. 1910 according to the King County Assessor, this 1.5 story Craftsman style house features a concrete foundation supporting the platform structure. Wood lap siding clads the building. The building features a front gable roof with bargeboards and brackets. A partial-width gabled porch has been infilled but retains its form. A decorative wood handrail

WALLINGFORD-MERIDIAN STREETCAR HISTORIC DISTRICT

Name of Property County and State

highlights the front steps. Windows are aluminum.

Cultural Data

The 1910 Census listed Wilbert Lanning as the renter of the house. Wilbert worked as a president of a building company. The 1930 Census listed John Carlisle as the renter of the house. John was born in Scotland and immigrated in 1889. The 1940 Census listed Blanche Phipps as the renter of the house. Blanche worked as a waitress at a restaurant.

1606 N 49TH ST

Historic name: Bartlett, King, Year Built: ca. 1916 Status: Contributing

House

Secondary building: None Style: Craftsman Architect/Builder: Unknown/Unknown

Parcel: 4083800570 Plat: LAKE UNION 2ND ADD,

block 4 lots 15

Description

Built ca. 1916 according to the King County Assessor, this 1 story Craftsman style bungalow features a concrete foundation supporting the platform structure. Wood lap siding and coursed shingles clad the building. The building features a front gable roof with bargeboards and brackets. A small gabled porch has wood pillars on a low porch wall. A shallow square gabled bay highlights the front elevation. A basement-level garage is present on the main elevation. Windows are vinyl.

Cultural Data

The 1920 Census listed King S. Bartlett as the owner and occupant of the house. King worked as a mechanic for an auto company. The 1940 Census listed Patrick Murphy as the owner and occupant of the house. Patrick worked as an auto mechanic for a wholesale oil company.

1608 N 49TH ST

Historic name: Unknown Year Built: ca. 2003 Status: Non Contributing

Secondary building: None Style: No Style Architect/Builder: Unknown/Unknown

Parcel: 4083800575 Plat: LAKE UNION 2ND ADD,

block 4 lots 16

Description

Built ca. 2003 according to the King County Assessor, this 3-story house features a concrete foundation supporting the platform structure. Horizontal board clads the building. The building features a front roof. Windows are vinyl.

Cultural Data

This building was constructed outside of the period of significance for the historic district.

1609 N 49TH ST

Contributing

Historic name: Haley House Year Built: ca. 1910 Status: Contributing Secondary building: Style: Craftsman Architect/Builder:

Parcel: 4083800686 Plat: LAKE UNION 2ND ADD.

block 5 lots 9 TO 12

Description

Built ca. 1910 according to the King County Assessor, this 1.5 story Craftsman style house features a cast stone foundation supporting the platform structure. Wood clapboards clad the building. The building features a cross gable roof with bargeboards and brackets. A partial-width gabled porch has been infilled. Windows are 1:1 wood sash. A detached two car garage is present on the property, which is a large corner parcel.

Unknown/Unknown

OMB No. 1024-0018

WALLINGFORD-MERIDIAN STREETCAR HISTORIC DISTRICT

Name of Property County and State

Cultural Data

The 1910 Census listed Robert M. Haley as the owner and occupant of the house. Robert worked as a contractor. The 1920 Census listed George P. Haley as the owner and occupant of the house. George worked as a contractor for a sewer company. The 1930 and 1940 census records listed Mary Haley as the owner and occupant of the house. Mary worked as a writer of fiction. The 1940 Census listed Mary Haley as the household head with a household size of 2. They owned the house. The household head was born in Massachusetts.

1611 N 49TH ST

Historic name: Unknown Year Built: ca. 1966 Status: Non Contributing

Secondary building: None Style: Modern Architect/Builder: Unknown/Unknown

Parcel: 4083800685 Plat: LAKE UNION 2ND ADD,

block 5 lots 8-9

Description

Built ca. 1966 according to the King County Assessor, this 2-story Modern style house features a concrete foundation supporting the platform structure. Horizontal board clads the building. The building features a front gable roof. Windows are aluminum.

Cultural Data

This building was constructed outside of the period of significance for the historic district.

1612 N 49TH ST

Historic name: Unknown Secondary building: Non

Contributing

Parcel: 4083800585

Year Built: ca. 1906 Style: Craftsman

Plat: LAKE UNION 2ND ADD, block 4 lots 20-21-22

Description

Built ca. 1906 according to the King County Assessor, this 1.5 story Craftsman style house features a concrete foundation supporting the platform structure. Shingles clads the building. The building features a front gable roof with bargeboards and brackets. A partial-width gabled porch is supported by wood pillars. A corner square bay windows is highlighted by a gable roof. Windows are vinyl 1:1 sash.

Cultural Data

The 1920 Census listed Arthur Shuhan as the owner and occupant of the house. Arthur worked as a vice president for a creamery. The 1930 Census listed Lawrence Toner as the renter of the house. Lawrence worked as a bookkeeper for an oil company. The 1940 Census listed Sven Larson as the owner and occupant of the house. Sven was born in Sweden and worked as a cake decorator at a retail bakery.

1615 N 49TH ST

Historic name: Hanna,

Secondary building: None

Year Built: 1912

Status: Non Contributing

Thomas, House

Style: Colonial Revival

Architect/Builder: Unknown/Unknown

Status: Contributing

Unknown/Unknown

Architect/Builder:

Parcel: 4083800675

Plat: LAKE UNION 2ND ADD,

block 5 lots 7-8

Description

Built ca. 1920 according to the King County Assessor, this 1.5 story Colonial Revival style house features a concrete foundation supporting the platform structure. Wood clapboards clad the building. The building features a front gable roof with rakeboards and close eaves. A partial-width gabled porch has been enclosed with wood multi-lite sash. Windows are 1:1 wood sash with storm windows. This house was modified from its original Craftsman appearance to its current appearance in the early 1950s.

OMB No. 1024-0018

Name of Property County and State

Cultural Data

The 1920 Census listed Thomas Hanna as the owner and occupant of the house. Thomas was born in Scotland and worked as a blacksmith in a shipyard. The house was originally 1613 N 49th Street.

1616 N 49TH ST

Historic name: Whitney, Paul, Year Built: ca. 1916 Status: Contributing

Secondary building: None Architect/Builder: Style: Craftsman Unknown/Unknown

Parcel: 4083800595 Plat: LAKE UNION 2ND ADD.

block 4 lots 18-19

Description

Built ca. 1916 according to the King County Assessor, this 1.5 story Craftsman style house features a concrete block foundation supporting the platform structure. Wood lap siding and coursed wood shingles clad the building. The building features a front gable roof with bargeboards and brackets. A partial-width gabled porch has wood pillars on low porch walls. Windows are 1:1 vinyl sash.

Cultural Data

The 1920 and 1940 Census listed Paul Whitney as the owner and occupant of the house. Paul worked as a teamster for a dairy. The 1930 Census listed Harry Cullinance as the renter of the house. Harry worked as a plumber for a plumbing shop.

Architect/Builder:

1619 N 49TH ST

Historic name: Easter, Edith, Year Built: ca. 1906 Status: Contributing

Style: Classical Revival

House

Secondary building: Non

Contributing

Unknown/Unknown Parcel: 4083800660 Plat: LAKE UNION 2ND ADD,

block 5 lots 4-5-6

Description

Built ca. 1906 according to the King County Assessor, this 2.5 story Classical Revival style foursquare house a concrete foundation supporting the platform structure. Wood clapboards clad the building. The building features a pyramidal hip roof with boxed eaves. A full-width hipped porch is supported by large wood pillars. Windows are 1:1 wood sash.

Cultural Data

The 1920 Census listed Edith J. Easter as the owner and occupant of the house. Edith was born in Canada and immigrated in 1857. The 1930 and 1940 census records listed James Morrison as the owner and occupant of the house. James was born in Scotland and immigrated in 1890. James worked as a carpenter and later in general maintenance at the University of Washington.

1621 N 49TH ST

Historic name: Unknown Year Built: ca. 1916 Status: Contributing Secondary building: **Style: Craftsman** Architect/Builder: Contributing Unknown/Unknown

Parcel: 4083800650

Plat: LAKE UNION 2ND ADD.

block 5 lots 3-4

Description

Built ca. 1916 according to the King County Assessor, this 1 story Craftsman style bungalow features a concrete foundation supporting the platform structure. Horizontal board and coursed wood shingles clad the building. The building features a front gable roof with bargeboards and brackets. A partial-width gabled porch is supported slim wood posts on a porch wall. Windows are 1:1 vinyl sash.

OMB No. 1024-0018

WALLINGFORD-MERIDIAN STREETCAR HISTORIC DISTRICT

Name of Property County and State

Cultural Data

The 1930 Census listed Martin Noffsinger as the renter of the house. Martin worked as an auditor for a hotel. The 1940 Census listed Viney Simpson as the owner and occupant of the house. Viney was born in Canada.

1622 N 49TH ST

Historic name: Unknown Year Built: ca. 2017 **Status: Non Contributing**

Secondary building: None Style: No Style Architect/Builder: Unknown/Unknown

Parcel: 4083800686 Plat: LAKE UNION 2ND ADD,

block 5 lots 9 TO 12

Description

Built ca. 2017 according to the King County Assessor, this 2-story house features a concrete foundation supporting the platform structure. Cement fiber board clads the building. The building features a side gable roof. Windows are vinyl.

Cultural Data

This building was constructed outside of the period of significance for the historic district.

1625 N 49TH ST

Year Built: ca. 1912 **Historic name: Unknown Status: Contributing** Architect/Builder: Secondary building: **Style: Craftsman**

Contributing Unknown/Unknown

Parcel: 4083800640 Plat: LAKE UNION 2ND ADD,

block 5 lots 2-3

Description

Built ca. 1912 according to the King County Assessor, this 1.5 story Craftsman style house features a concrete foundation supporting the platform structure. Asbestos shingles clad the building. The building features a side gable roof with bargeboards and brackets. A partial-width gabled porch shelters the front entrance. Windows are multi-lite over one wood sash.

Cultural Data

The 1930 Census listed H. Beverly as the owner and occupant of the house. They worked as a contractor. The 1940 Census listed Eunice Hubbard as the owner and occupant of the house.

1627 N 49TH ST

Historic name: Montag, Year Built: ca. 1924 Status: Contributing

Roland, House

Secondary building: **Style: Colonial Revival** Architect/Builder: Contributing Unknown/Unknown

Parcel: 4083800630 Plat: LAKE UNION 2ND ADD,

block 5 lots 1-2

Description

Built ca. 1924 according to the King County Assessor, this 1 story Colonial Revival style bungalow features a concrete foundation supporting the platform structure. Combed cedar shingles clad the building. The building features a cross gable roof with minimal eaves and rakeboards. A partial-width hipped porch leads to an enclosed porch. Windows are 6:1 wood sash with decorative arched windows in the gable end on the main elevation.

Cultural Data

The 1930 Census listed Roland Montag as the owner and occupant of the house. Roland worked as a stereotype for a newspaper. The 1940 Census listed Eugene Cordry as the owner and occupant of the house. Eugene worked as a salesman at a sporting goods house.

OMB No. 1024-0018

WALLINGFORD-MERIDIAN STREETCAR HISTORIC DISTRICT

Name of Property County and State

1700 N 49TH ST

Historic name: Unknown Year Built: ca. 1954 Status: Non Contributing

Secondary building: None Style: Modern Architect/Builder: Unknown/Unknown

Parcel: 4083800425 Plat: LAKE UNION 2ND ADD,

block 3 lots 11-20

Description

Built ca. 1954 according to the King County Assessor, this 2-story Modern style religious facility building features a concrete foundation supporting the platform structure. Brick clads the building. The building features a front gable roof. Windows are aluminum.

Cultural Data

This building was constructed outside of the period of significance for the historic district.

1707 N 49TH ST

Historic name: St. Benedict Year Built: 1924 Status: Contributing

School

Secondary building: Non

Contributing

Parcel: 4083800835

Style: Collegiate Gothic

Architect/Builder: Unknown/Unknown

Plat: LAKE UNION 2ND ADD,

block 6 lots 1 THRU 20

Description

Built ca. 1924 according to the King County Assessor, this 2-story on a raised basement religious school is designed in the Collegiate Gothic style. Brick with decorative patterns and terra cotta (or cast stone) quoins and coping clad the building. The building features a flat roof with parapet. The main entrance faces Wallingford Avenue N. A terra cotta wrapped center bay highlights the Tudor arch recessed entryway. Brick cheek walls with terra cotta coping flank the front steps. Windows figure cast stone lug sills. Windows are wood. An addition is present on the back of the building but does not compromise the original main elevation's appearance.

Cultural Data

St. Benedict Cathollic School opened in 1908 with eight grades and 66 students. It was initially staffed by two sisters from the Edmonds Dominican Order who lived at Holy Angels Academy in Ballard and walked to and from school. The school's enrollment grew steadily. In 1924 increasing enrollment necessitated the construction of a new, larger school. At that time classes were moved out of the church and into the current school building. Interest in the school continued to grow as the Wallingford and Green Lake neighborhoods developed and enrollment peaked in the 1960s. In 1982, the Great Wallingford Wurst Fest started as a fundraiser for the school and continues to this day.

1804 N 49TH ST

Historic name: Willein, Year Built: ca. 1924 Status: Contributing

George, House

Secondary building: None Style: Craftsman Architect/Builder: Unknown/Unknown

Parcel: 4083800270 Plat: LAKE UNION 2ND ADD,

block 2 lots 12-13

Description

Built ca. 1924 according to the King County Assessor, this 1.5 story Craftsman style house features a concrete foundation supporting the platform structure. Wood lap siding clads the building. The building features a clipped side gable roof with bargeboards and bracket and a cliped gable dormer. A partial-width clipped gable porch has square pillars on brick piers. Windows are multi-lite over one wood sash.

Cultural Data

The 1930 Census listed George Willein as the owner and occupant of the house. George was born in Canada and immigrated in 1891. George worked as a train dispatcher for a railroad. The 1940 Census listed Paul Rebhahn as the

OMB No. 1024-0018

Name of Property County and State

renter of the house. Paul worked as a salesman for a lumber and fuel.

1805 N 49TH ST

Historic name: Unknown Year Built: ca. 1959 Status: Non Contributing

Secondary building: None Style: Modern Architect/Builder: Unknown/Unknown

Parcel: 4083800990 Plat: LAKE UNION 2ND ADD,

block 7 lots 7-8-9-10

Description

Built ca. 1959 according to the King County Assessor, this 3-story Modern style church building features a concrete foundation supporting the platform structure. Brick clads the building with a distinctive concrete clad bell tower. The building features a cross hipped roof. Windows are aluminum with a mid-century style rose window.

Cultural Data

This building was constructed outside of the period of significance for the historic district.

1808 N 49TH ST

Historic name: Unknown Year Built: ca. 1920 Status: Contributing Secondary building: Style: Craftsman Architect/Builder:

Contributing
Parcel: 4083800280 Plat: LAKE UNION 2ND ADD,

block 2 lots 14-15

Description

Built ca. 1920 according to the King County Assessor, this 1 story Craftsman style bungalow features a concrete foundation supporting the platform structure. Wood lap siding and coursed wood shingles clad the building. The building features a front gable roof with bargeboards. A full-width recessed porch has tapered wood posts on tall brick piers.

Unknown/Unknown

Cultural Data

The 1930 Census listed Gustave O'Brien as the owner and occupant of the house. Gustave worked as a truck driver for a dry goods store. The 1940 Census listed Howard Caves as the owner and occupant of the house. Howard worked as a mechanic and a boat worker.

1811 N 49TH ST

Historic name: Wolfe, George, Year Built: ca. 1916 Status: Contributing

House

Secondary building: Style: Classical Revival Architect/Builder: Unknown/Unknown

Parcel: 4083800980 Plat: LAKE UNION 2ND ADD,

block 7 lots 5-6

Description

Built ca. 1916 according to the King County Assessor, this 1 story Classical Revival style bungalow features a concrete foundation supporting the platform structure. Shingles clads the building. The building features a clipped side gable roof. A partial-width porch with a pediment is supported by paired wood posts. Windows are fixed sash.

Cultural Data

The 1930 and 1940 census records listed George Wolfe as the owner and occupant of the house. George worked as an auditor for a tug and barge company.

1812 N 49TH ST

Historic name: Erickson, Year Built: ca. 1922 Status: Contributing

Oscar, House

Secondary building: Style: Craftsman Architect/Builder:

157

OMB No. 1024-0018

KING COUNTY, WA County and State Name of Property

Unknown/Unknown Contributing

Parcel: 4083800290 Plat: LAKE UNION 2ND ADD,

block 2 lots 15-16

Description

Built ca. 1922 according to the King County Assessor, this 1.5 story Craftsman style house features a concrete foundation supporting the platform structure. Horizontal board clads the building. The building features a side gable roof with bargeboards and brackets. A partial-width porch has short posts on battered brick piers. Windows are multi-lite over one sash.

Cultural Data

The 1930 Census listed Oscar Erickson as the owner and occupant of the house. Oscar was born in Sweden and immigrated in 1905. Oscar worked as an engineer for a logging camp. The 1940 Census listed Virgil Adams as the owner and occupant of the house. Virgil worked as a contractor at a billboards company.

1816 N 49TH ST

Historic name: Unknown Year Built: ca. 1924 **Status: Contributing** Secondary building: None Style: Craftsman Architect/Builder: Unknown/Unknown

Parcel: 4083800300 Plat: LAKE UNION 2ND ADD,

block 2 lots 16-17

Description

Built ca. 1924 according to the King County Assessor, this 1 story Craftsman style bungalow features a concrete foundation supporting the platform structure. Horizontal board clads the building. The building features a side gable roof. Windows are wood.

The plan, cladding, and windows remain intact.

Cultural Data

The 1930 Census listed Louise Anderson as the owner and occupant of the house. Louise worked as a cutter for a garment shop. The 1940 Census listed Mary Salvas as the renter of the house.

1817 N 49TH ST

Historic name: Unknown Year Built: ca. 1914 **Status: Contributing** Architect/Builder: Secondary building: None **Style: Craftsman** Unknown/Unknown

Parcel: 4083800965 Plat: LAKE UNION 2ND ADD.

block 7 lots 3-4-5

Description

Built ca. 1914 according to the King County Assessor, this 1 story Craftsman style bungalow features a concrete foundation supporting the platform structure. Cement fiber board clads the building. The building features a front gable roof with bargeboards and brackets. A full-width recessed porch is supported by wood pillars. Windows are wood.

Cultural Data

The 1920 Census listed Joseph P. Welch as the renter of the house. Joseph worked as a machinist in a shipyard. The 1930 Census listed Lula Cranston as the owner and occupant of the house. The 1940 Census listed Richard Johnston as the renter of the house. Richard worked as a buyer at a retail electrical store.

1902 N 49TH ST

Year Built: ca. 1910 Historic name: Unknown **Status: Non Contributing** Secondary building: None **Style: Classical Revival** Architect/Builder: Unknown/Unknown

Parcel: 4083800100 Plat: LAKE UNION 2ND ADD,

block 1 lots 13-14

OMB No. 1024-0018

Name of Property County and State

Description

Built ca. 1910 according to the King County Assessor, this 1 story Classical Revival style bungalow features a concrete foundation supporting the platform structure. Cement fiber board and shingles clad the building. The building features a front gable roof. A partial-width porch is located under an eave that extends the full-width of the main elevation. Windows are vinyl.

Cultural Data

The 1920 Census listed William A. and Marie Norton as the owner and occupant of the house. William worked as a traffic manager for a hardware company. William and Marie Norton also lived at 1906 N 49th St in 1926. The 1930 Census listed Eugenia Schatz as the owner and occupant of the house. The 1940 Census listed Robert Asa Smith as the renter of the house. Robert worked as a pastor at a church.

1906 N 49TH ST

Historic name: Unknown Year Built: ca. 1916 Status: Contributing Secondary building: None Style: Classical Revival Architect/Builder: Unknown/Unknown

Parcel: 4083800110 Plat: LAKE UNION 2ND ADD,

block 1 lots 14-15

Description

Built ca. 1916 according to the King County Assessor, this 1 story Classical Revival style bungalow features a concrete foundation supporting the platform structure. Wood clapboards clad the building with a frieze board above the windows. The building features a pyramidal hip roof with closed eaves. A partial-width hipped porch with wood pillars. Windows are multi-lite over one windows.

Cultural Data

The 1920 Census listed William Morrison as the renter of the house. William worked as a machinist for a machine shop. The 1930 Census listed George Kieffer as the renter of the house. George worked as a purchasing agent for a steam ship company. The 1940 Census listed Francis Van Snyders as the owner and occupant of the house.

1910 N 49TH ST

Historic name: Unknown Year Built: ca. 1910 Status: Non Contributing Secondary building: Non Style: Craftsman Architect/Builder: Unknown/Unknown

Parcel: 4083800120 Plat: LAKE UNION 2ND ADD,

block 1 lots 16-17

Description

Built ca. 1910 according to the King County Assessor, this 1 story Craftsman style bungalow features a concrete foundation supporting the platform structure. Vinyl clads the building obscuring original craftsman details. The building features a front gable roof with bargeboards, rafter tails, and brackets. A partial-width porch has been enclosed. A street-level garage is present at the front of the parcel. Windows are aluminum.

Cultural Data

The 1920 Census listed Lawrence Bergeron as the owner and occupant of the house. Lawrence worked as a stock keeper for an auto company. The 1930 Census listed Blanche Dunmore as the owner and occupant of the house. Blanche worked as a teacher for a grade school. The 1940 Census listed George P. Craine as the renter of the house. George worked as a lineman for an electric company.

1911 N 49TH ST

Historic name: Switzer, A. F., Year Built: ca. 1910 Status: Contributing

House

Secondary building: Style: Classical Revival Architect/Builder: Contributing Unknown/Unknown

Parcel: 4083801140 Plat: LAKE UNION 2ND ADD,

OMB No. 1024-0018

Name of Property County and State

block 8 lots 8-9

Description

Built ca. 1910 according to the King County Assessor, this 1.5 story Classical Revival style house features a concrete foundation supporting the platform structure. Stucco clads the building. The building features a front gable roof with broad eaves. A full-width gabled porch is supported by pillars on a low porch wall. Windows are multi-lite wood sash. A flat arch window is present in the gable end.

Cultural Data

The 1910 Census listed A. F. Switzer as the owner and occupant of the house. They worked as a contractor and builder. The 1920 Census listed Harry Thomas as the renter of the house. Harry worked as an operator for a copper mine. The 1930 and 1940 census records listed Margaret Hoxsie as the owner and occupant of the house.

1912 N 49TH ST

Historic name: Holloway,

Charles, House

Secondary building:

Contributing

Parcel: 4083800130

Year Built: ca. 1910

Style: Craftsman

Plat: LAKE UNION 2ND ADD,

block 1 lots 17-18

Architect/Builder: Unknown/Unknown

Status: Contributing

Status: Non Contributing

Architect/Builder:

Unknown/Unknown

Description

Built ca. 1910 according to the King County Assessor, this 1 story, house features a concrete foundation supporting the platform structure. Vinyl clads the building. The building features a front gable roof. A partial-width recessed porch is supported by wood posts. Windows are multi-lite over one sash. A street-level concrete garage is present at the front of the parcel.

Cultural Data

The 1910 Census listed Charles Holloway as the owner and occupant of the house. Charles worked in real estate. The 1920 Census listed Edward Brainerd as the owner and occupant of the house. Edward worked as an engineer for a civil city. The 1930 Census listed Alfred Smith as the owner and occupant of the house. Alfred was born in England and immigrated in 1907. Alfred worked as a superintendent for a building. The 1940 Census listed James Murray a as the owner and occupant of the house. James worked as a storekeeper for a naval base.

1915 N 49TH ST

Historic name: Ewing, Albert,

House

Secondary building: Non

Contributing

Parcel: 4083801120

Year Built: ca. 1911

Style: No Style

Plat: LAKE UNION 2ND ADD.

block 8 lots 6-7-8

Description

Built ca. 1911 according to the King County Assessor, this 1 story, house features a concrete foundation supporting the platform structure. Vinyl clads the building which obscures the original Craftsman details. The building features a front gable roof with bargeboards and exposed purlins. A partial-width recessed porch with a gable features wood pillars. Windows are aluminum.

Cultural Data

The 1920 and 1930 census records listed Albert Ewing as the owner and occupant of the house. Albert worked as a bookkeeper and later an office manager for an ice company.

1916 N 49TH ST

Historic name: Unknown Secondary building: Non

Contributing

Year Built: ca. 1916 Style: Classical Revival **Status: Contributing** Architect/Builder: Unknown/Unknown

OMB No. 1024-0018

KING COUNTY, WA
County and State

OMB No. 1024-0018

Name of Property

Parcel: 4083800140 Plat: LAKE UNION 2ND ADD,

block 1 lots 19-20

Description

Built ca. 1916 according to the King County Assessor, this 1 story Classical Revival style house features a concrete foundation supporting the platform structure. Coursed wood shingle clads the building. The building features a hip roof with boxed eaves. A partial-width hipped porch is supported by wrought iron posts. Windows are vinyl.

Cultural Data

The 1920 Census listed Charles E. Stroop as the owner and occupant of the house. Charles worked as a chief clerk for an electric light company. The 1930 and 1940 census records listed Arthur Burkland as the renter of the house. Arthur worked as a salesman for a marine supplies.

1919 N 49TH ST

Historic name: Unknown Year Built: ca. 1916 Status: Non Contributing

Secondary building: None Style: Classical Revival Architect/Builder: Unknown/Unknown

Parcel: 4083801105 Plat: LAKE UNION 2ND ADD,

block 8 lots 4-5-6

Description

Built ca. 1916 according to the King County Assessor, this 1 story Classical Revival style house features a concrete foundation supporting the platform structure. Asphalt shingle siding clads the building. The building features a side gable roof with bargeboards and brackets. A partial-width porch is supported by two clusters of wood posts. Windows are multilite wood casements.

Cultural Data

The 1930 and 1940 census records listed John Whistler as the owner and occupant of the house. John worked as a payroll clerk for a American express railroad.

1920 N 49TH ST

Historic name: Unknown Year Built: ca. 1906 Status: Non Contributing

Secondary building: None Style: No Style Architect/Builder: Unknown/Unknown

Parcel: 4083800150 Plat: LAKE UNION 2ND ADD,

block 1 lots 21-22

Description

Built ca. 1906 according to the King County Assessor, this 1 story, house features a concrete foundation supporting the platform structure. Shingles clads the building. The building features a front gable roof. Windows are vinyl.

Cultural Data

The 1910 Census listed C.E. Stroop as the owner and occupant of the house. They worked as a cashier for an electric supply company. The 1920, 1930, and 1940 census records listed Frank W. Miller as the owner and occupant of the house.

1925 N 49TH ST

Historic name: Loudon, Year Built: ca. 1916 Status: Non Contributing

Georgina, House

Secondary building: None Style: Classical Revival Architect/Builder: Unknown/Unknown

Parcel: 4083801095 Plat: LAKE UNION 2ND ADD,

block 8 lots 3-4

Description

Built ca. 1916 according to the King County Assessor, this 1.5 story Classical Revival style house features a concrete

WALLINGFORD-MERIDIAN STREETCAR HISTORIC DISTRICT

Name of Property

KING COUNTY, WA

OMB No. 1024-0018

County and State

foundation supporting the platform structure. Vinyl clads the building. The building features a hip roof with a large gable roof addition obscuring the original bungalow form. Windows are wood and vinyl. A clipped gable porch hood has large corbels.

Cultural Data

The 1920 Census listed Georgina Loudon as the owner and occupant of the house. Georgina worked as a dishwasher for a cafeteria. The 1930 Census listed Richard Nicholas as the renter of the house. Richard worked as a serviceman for a radio shop. The 1940 Census listed Gustav Lundin as the owner and occupant of the house. Gustav was born in Sweden and worked as a cement finisher.

NE 50TH STREET

101 NE 50TH ST

Historic name: Unknown Year Built: ca. 1987 Status: Non Contributing

Secondary building: None Style: Neighborhood Store Architect/Builder: Unknown/Unknown

Parcel: 8818400720 Plat: UNIVERSITY HILL TRS,

block 6 lots 21-24

Description

Built ca. 1987 according to the King County Assessor, this 1 story neighborhood store building features a concrete foundation supporting the platform structure. Stucco clads the building. The building features a flat roof with parapet. Windows are aluminum.

Cultural Data

This building was constructed outside of the period of significance for the historic district.

111 NE 50TH ST

Historic name: Skeen, Amos, Year Built: ca. 1911 Status: Contributing

House

Secondary building: Style: Craftsman Architect/Builder: Contributing Unknown/Unknown

Parcel: 8818400710 Plat: UNIVERSITY HILL TRS.

block 6 lots 20

Description

Built ca. 1911 according to the King County Assessor, this 1.5 story Craftsman style house features a concrete foundation supporting the platform structure. Horizontal board clads the building. The building features a front gable roof with bargeboards. The porch is located along the side of the house. Windows are 1:1 wood sash. There is a basement/street-level garage present on the main elevation.

Cultural Data

The 1920 and 1930 census records listed Amos (A.) Skeen as the owner and occupant of the building. Amos worked as a fireman for the City of Seattle Fire Department. The 1940 Census listed Jack Mathews as the renter of the house. Jack worked as a truck driver for a milk retail business.

253 NE 50TH ST

Historic name: Zanides, Year Built: ca. 1922 Status: Contributing

Nicholas, House

Secondary building: None Style: Dutch Colonial Revival Architect/Builder: Unknown/Unknown

Parcel: 8818400430 Plat: UNIVERSITY HILL TRS,

block 4 lots 14-15

Description

Built ca. 1922 according to the King County Assessor, this 1.5 story Dutch Colonial Revival style house features a

WALLINGFORD-MERIDIAN STREETCAR HISTORIC DISTRICT

Name of Property

KING COUNTY, WA

OMB No. 1024-0018

County and State

concrete foundation supporting the platform structure. Vinyl clads the building. The building features a gambrel roof with a shed dormer. A gabled porch with classical columns and a curved ceiling shelters the front door. Windows are wood. There is a basement/street-level garage present on the main elevation.

Cultural Data

The 1930 and 1940 census records listed Nicholas (Nick) Zanides as the owner and occupant of the house. Nicholas was born in Greece and immigrated in 1908. He worked as a manager for a restaurant.

265 NE 50TH ST

Historic name: Unknown Year Built: ca. 1925 Status: Contributing Secondary building: None Style: Colonial Revival Architect/Builder: Unknown/Unknown

Parcel: 8818900075 Plat: UNIVERSITY HILL TRS 2ND DIV, block 1 lots 15

Description

Built ca. 1925 according to the King County Assessor, this 1.5 story Colonial Revival style house features a concrete foundation supporting the platform structure. Aluminum siding clads the building. The building features a clipped side gable roof with eave returns. Two arched dormers project from the street-facing roof slope. A gabled porch with eave returns is carried on replacement wrought iron supports. Windows are wood with leaded glass, protected by storm windows.

Cultural Data

The 1930 Census listed Frank Crook as the owner of the house. Frank worked as a civil engineer for a sand and gravel company. The 1940 Census listed Lynn Eastham as the renter of the house. Lynn worked as a buyer for a lumber.

305 NE 50TH ST

Historic name: Unknown
Secondary building: None
Style: Dutch Colonial Revival
Style: Dutch Colonial Revival
Architect/Builder:
Unknown/Unknown

Parcel: 8818900150 Plat: UNIVERSITY HILL TRS

2ND DIV, block 2 lots 15

Description

Built ca. 1922 according to the King County Assessor, this 1.5 story Dutch Colonial Revival style house features a concrete foundation supporting the platform structure. Wood lap siding clads the building. The building features a gambrel roof with shed dormers. A partial-width gabled porch is supported by classical columns. Windows are vinyl.

Cultural Data

The 1930 and 1940 census records listed Frank M. Brennan as the owner and occupant of the house. Frank worked as a contractor for a general contractor and later a road construction company.

N 50TH STREET

1609 N 50TH ST

Historic name: Kirstein,

Julius, House

Secondary building:

Contributing

Parcel: 4083800515

Year Built: ca. 1910

.

Style: Classical Revival

Plat: LAKE UNION 2ND ADD,

block 4 lots 9-10

Status: Contributing

Architect/Builder: Unknown/Unknown

Description

Built ca. 1910 according to the King County Assessor, this 1 story Classical Revival style house features a concrete foundation supporting the platform structure. Wood lap siding and coursed shingles clad the building. The building features a side gable roof. A corner recessed porch is supported by a wood pillar on a stucco-clad pier. Windows are

WALLINGFORD-MERIDIAN STREETCAR HISTORIC DISTRICT

Name of Property County and State

wood with some leaded glass upper sashes.

Cultural Data

The 1920 and 1930 census records listed Julius Kirstein as the owner and occupant of the building. Julius was born in Russia and immigrated in 1900. Julius worked as a proprietor for a grocery store and later a laborer for a fruit warehouse. The 1940 Census listed W. E. Collins as the renter of the house. They worked as a truck driver for a laundry.

1615 N 50TH ST

Historic name: Unknown Year Built: ca. 1979 Status: Non Contributing

Secondary building: None Style: No Style Architect/Builder: Unknown/Unknown

Parcel: 4083800500 Plat: LAKE UNION 2ND ADD,

block 4 lots 6-7-8

Description

Built ca. 1979 according to the King County Assessor, this 1 story house features a concrete foundation supporting the platform structure. Horizontal board clads the building. The building features a gable on hip roof. Windows are aluminum.

Cultural Data

This building was constructed outside of the period of significance for the historic district.

1619 N 50TH ST

Historic name: Unknown Year Built: ca. 2021 Status: Non Contributing

Secondary building: None Style: No Style Architect/Builder: Unknown/Unknown

Parcel: 4083800490 Plat: LAKE UNION 2ND ADD,

block 4 lots 4-5-6

Description

Built ca. 2021 according to the King County Assessor, this 3-story multi-family building features a concrete foundation supporting the platform structure. Cement fiber board clads the building. The building features a flat roof with parapet. Windows are vinyl.

Cultural Data

This building was constructed outside of the period of significance for the historic district.

1623 N 50TH ST

Historic name: Ogden, Year Built: ca. 1909 Status: Non Contributing

William, House

Secondary building: None Style: Craftsman Architect/Builder: Unknown/Unknown

Parcel: 4083800485 Plat: LAKE UNION 2ND ADD,

block 4 lots 3-4

Description

Built ca. 1909 according to the King County Assessor, this 1.5 story Craftsman style house features a concrete foundation supporting the platform structure. Wood lap siding clads the building. The building features a front gable roof with bargeboards and brackets. A partial-width gabled porch is supported by wood posts on a low porch wall. Windows are vinyl.

Cultural Data

The 1910 Census listed William A. Ogden as the owner and occupant of the building. William worked as a carpenter for a house. The 1920 Census listed Haakon Dahl as the owner and occupant of the building. Haakon born in Norway and immigrated in 1904. Haakon worked as a polisher for a jewelry business. The 1930 Census listed Ida Dahl as the head of household and owner of the house. Ida was born in Norway and immigrated in 1904. The 1940 Census listed William

OMB No. 1024-0018

WALLINGFORD-MERIDIAN STREETCAR HISTORIC DISTRICT

KING COUNTY, WA

OMB No. 1024-0018

Name of Property

County and State

Kohler as the renter of the house. William worked as a tile contractor at a commercial building.

1627 N 50TH ST

Historic name: Unknown Year Built: ca. 1906 **Status: Contributing** Secondary building: None Style: No Style Architect/Builder: Unknown/Unknown

Parcel: 4083800475 Plat: LAKE UNION 2ND ADD,

block 4 lots 1-2

Description

Built ca. 1906 according to the King County Assessor, this 1.5 story, house features a concrete foundation supporting the platform structure. Horizontal boards clad the building. The building features a cross gable roof with moderate eaves. A partial-width gabled porch is supported by posts on a low porch wall. Windows are a mix of wood and vinyl.

Cultural Data

The 1910 Census listed Osceola Carpenter as the owner and occupant of the house. Osceola worked as a chain man for a city surveying. The 1920 Census listed Thomas Sheehan as the owner and occupant of the building. Thomas worked as a salesman for a creamery. The 1930 Census listed Elmer Shifflet as the renter of the house. Elmer worked as a bookkeeper for a lumber mill. The 1940 Census listed Charles Dayton as the renter of the house. Charles worked as a house painter for a painting contractor.

1703 N 50TH ST

Historic name: Rock, Samuel, Year Built: ca. 1922 Status: Contributing

House

Secondary building: None Style: Craftsman Architect/Builder: Unknown/Unknown

Parcel: 4083800415 Plat: LAKE UNION 2ND ADD.

block 3 lots 9-10

Description

Built ca. 1922 according to the King County Assessor, this 1.5 story Craftsman style house features a concrete foundation supporting the platform structure. Horizontal board clads the building. The building features a side gable roof with bargeboards and brackets. A full-width porch features a shed and gabled roof supported by tapered posts on brick piers. Windows are wood.

Cultural Data

The 1930 and 1940 census records listed Samuel Rock as the owner and occupant of the house. Samuel was born in Canada and immigrated in 1876. Samuel worked as a packer for a shingle mill.

1707 N 50TH ST

Historic name: Westin, Carl, Year Built: ca. 1915 **Status: Contributing**

House

Architect/Builder: Secondary building: Non Style: Craftsman

Unknown/Unknown Contributing Parcel: 4083800405 Plat: LAKE UNION 2ND ADD,

block 3 lots 7-8

Description

Built ca. 1915 according to the King County Assessor, this 1.5 story Craftsman style house features a concrete foundation supporting the platform structure. Horizontal board clads the building. The building features a side gable roof with moderate eaves and brackets. A full-width porch is supported by a curved header on paneled pillars on brick piers. Windows are mostly wood with some leaded glass upper sash.

Cultural Data

The 1920 Census listed Carl A. Westin as the owner and occupant of the building. Carl was born in Sweden and immigrated in 1902. Carl worked as a proprietor for a machine shop. The 1930 Census listed Maurice Galbraith as the

WALLINGFORD-MERIDIAN STREETCAR HISTORIC DISTRICT

Name of Property

KING COUNTY, WA

OMB No. 1024-0018

County and State

Status: Contributing

Architect/Builder:

Unknown/Unknown

Status: Contributing

Architect/Builder:

Unknown/Unknown

Status: Contributing

Architect/Builder:

Unknown/Unknown

renter of the house. Maurice worked as an accountant for a railway. The 1940 Census listed Wilber Irwin as the renter of the house. Wilbur worked as a stationery engineer at a commercial bag manufacturer.

1711 N 50TH ST

Historic name: Anderson, Year Built: ca. 1914

Emil, House

Secondary building: Non

Contributing

Parcel: 4083800390

Style: Craftsman

Plat: LAKE UNION 2ND ADD,

block 3 lots 5-6-7

Description

Built ca. 1914 according to the King County Assessor, this 1 story Craftsman style bungalow features a concrete foundation supporting the platform structure. Wood clapboards and coursed shingles clad the building. The building features a front gable roof with bargeboards and brackets. A full-width recessed porch has a header highlithed with dentils and tapered posts on brick piers. Stepped brick cheek walls flanks the steps to the front porch. Windows are wood. A new addition was constructed in 1969.

Cultural Data

The 1920 Census listed Emil Anderson as the owner and occupant of the building. Emil was born in Sweden and immigrated in 1906. Emil worked as a galvanizer for an iron works. The 1930 Census listed Edward McCauley as the owner and occupant of the house. Edward worked as a mechanic for an automobile shop. The 1940 Census then listed Helen McCauley as the head of household and owner of the house. Helen worked in practical nursing for a private family.

1715 N 50TH ST

Historic name: Young,

Edward, House

Secondary building:

Contributing

Parcel: 4083800380

Year Built: ca. 1912

Style: Craftsman

Plat: LAKE UNION 2ND ADD,

block 3 lots 4-5

Description

Built ca. 1912 according to the King County Assessor, this 1.5 story Craftsman style house features a concrete foundation supporting the platform structure. Wood clapboards clad the building with stucco in the gable end. The building features a front gable roof with bargeboards and brackets. A full-width recessed porch is supported by tapered posts on brick piers. Windows are wood single hung sash with decorative upper sashes.

Cultural Data

The 1920 Census listed Edward Young as the owner and occupant of the building. The 1930 and 1940 census records listed Richard Kringle as the owner and occupant of the house. Richard worked as a merchant for a general store.

1809 N 50TH ST

Historic name: Unknown Secondary building: Non

Contributing

Parcel: 4083800220

Year Built: ca. 1926 Style: Craftsman

Plat: LAKE UNION 2ND ADD.

block 2 lots 6-7

Description

Built ca. 1926 according to the King County Assessor, this 1.5 story Craftsman style house features a concrete foundation supporting the platform structure. Asphalt shingles clad the building. The building features a front gable roof with pierced bargeboards and brackets. A partial-width hipped porch with rafter tails is supported by wood posts on brick piers. Windows are wood single hung sash with decorative upper sashes. Storm windows protect the windows.

WALLINGFORD-MERIDIAN STREETCAR HISTORIC DISTRICT

Name of Property County and State

Cultural Data

The 1930 Census listed Leslie Brisbois as the renter of the house. Leslie worked as a salesman for a cosmetics. The 1940 Census listed Cecil Caley as the owner and occupant of the house. Cecil worked in the heating industry.

1815 N 50TH ST

Historic name: Unknown Year Built: ca. 1912 Status: Non Contributing

Secondary building: Non Style: No Style Architect/Builder: Contributing Unknown/Unknown

Parcel: 4083800215 Plat: LAKE UNION 2ND ADD,

block 2 lots 5-6

Description

Built ca. 1912 according to the King County Assessor, this 2-story house features a concrete foundation supporting the platform structure. Shingles and wood sheeting clad the building. The building features a side gable roof. Windows are vinyl. The house was heavily remodeled in 1951.

Cultural Data

The 1920 Census listed Johanna Bark as the renter of the building. Johanna was born in Sweden and immigrated in 1899. The 1930 Census listed Harry Purvis as the renter of the house. Harry was born in England and immigrated in 1900. Harry worked as an electrician for an electrical plant. The 1940 Census listed Hubert Schroeder as the renter of the house. Hubert worked as a laborer for a building contractor.

1817 N 50TH ST

Historic name: Nashem, Year Built: ca. 1924 Status: Contributing

Norman, House

Secondary building: None Style: Colonial Revival Architect/Builder: Unknown/Unknown

Parcel: 4083800195 Plat: LAKE UNION 2ND ADD,

block 2 lots 3-4

Description

Built ca. 1924 according to the King County Assessor, this 1 story Colonial Revival style bungalow features a concrete foundation supporting the platform structure. Horizontal board clads the building. The building features a clipped side gable roof with eave returns. A hipped porch hood is carried on large modillions. Windows are vinyl.

Cultural Data

The 1930 Census listed Norman Nashem as the owner of the house. Norman worked as a salesman for a furniture company. The 1940 Census listed Oscar Olsen as owner of the house. Oscar was born in Norway and worked as a chief mate on a steam ship.

1821 N 50TH ST

Historic name: Kistler, Ray, Year Built: ca. 1926 Status: Contributing

House

Secondary building: None Style: Colonial Revival Architect/Builder: Unknown/Unknown

Parcel: 4083800170 Plat: LAKE UNION 2ND ADD,

block 2 lots 1-2-3

Description

Built ca. 1926 according to the King County Assessor, this 1 story Colonial Revival style house was constructed as a single family building and converted to a multi-family dwelling. Wood lap siding clads the building. The building features a clipped side gable roof with eave returns. A partial-width is supported by wood pillars. Windows are wood, primarily single hung sash with decorative upper sashes.

OMB No. 1024-0018

Name of Property County and State

Cultural Data

The 1930 Census listed Ray Kistler as the owner of the house. Ray worked as an engineer for an electric company. The 1940 Census listed Henry Nord as the owner of the house. Henry worked as a salesman at a retail electrical store.

1909 N 50TH ST

Historic name: Unknown Secondary building: Non

Contributing

Parcel: 4083800045

Year Built: ca. 1916 **Style: Classical Revival**

Plat: LAKE UNION 2ND ADD,

block 1 lots 8-9

Description

Built ca. 1916 according to the King County Assessor, this 1 story Classical Revival style bungalow features a concrete foundation supporting the platform structure. Vinyl clads the building. The building features a hip roof with eave returns. A gabled porch has replacement wrought iron posts. Windows are vinyl.

Cultural Data

The 1930 Census listed James Bridges as the owner of the house. James worked as a high rigger for a logging camp. The 1940 Census listed Howard Alexander as the renter of the house. Howard was born in Canada and worked as a pie baker for a wholesale bakery.

1913 N 50TH ST

Historic name: Unknown Secondary building: None Year Built: ca. 1920 **Style: Colonial Revival** Status: Contributing Architect/Builder: Unknown/Unknown

Status: Non Contributing

Architect/Builder:

Unknown/Unknown

Status: Non Contributing

Architect/Builder: Unknown/Unknown

Parcel: 4083800035

Plat: LAKE UNION 2ND ADD,

block 1 lots 7-8

Description

Built ca. 1920 according to the King County Assessor, this 1 story Colonial Revival style house features a concrete foundation supporting the platform structure. Horizontal board clads the building. The building features a front gable roof with boxed eaves. A partial-width gabled porch is supported by paired wood posts. Windows are wood protected by storm windows.

Cultural Data

The 1930 Census listed Charles Fleming as the owner of the house. Charles worked as a rate clerk for a railroad. The 1940 Census listed Robert Yeager as the owner of the house. Robert worked as a salesman for a daily paper.

1919 N 50TH ST

Historic name: Unknown Secondary building: Non

Contributing

Parcel: 4083800025

Year Built: ca. 1910 **Style: Classical Revival**

Plat: LAKE UNION 2ND ADD,

block 1 lots 5-6

Description

Built ca. 1910 according to the King County Assessor, this 1 story Classical Revival style house was constructed as a single family building but converted to a multi-family dwelling. Fiber cement board and decorative shingles clad the building. The building features a cross gable roof. Windows are vinyl. The front porch has pressure-treated lumber supports.

Cultural Data

Occupant history was not found in census research.

OMB No. 1024-0018

WALLINGFORD-MERIDIAN STREETCAR HISTORIC DISTRICT

Name of Property County and State

2309 N 50TH ST

Historic name: Peterson, Carl, Year Built: ca. 1922 Status: Non Contributing

House

Secondary building: None Style: Craftsman Architect/Builder: Unknown/Unknown

Parcel: 3454000007 Plat: HOPE ADD, block lots 1-

2-3

Description

Built ca. 1922 according to the King County Assessor, this 1.5 story Craftsman style house features a concrete foundation supporting the platform structure. Asbestos shingles clad the building. The building features a side gable roof with brackets. A gabled porch has brick posts. Windows are a mix of wood and aluminum. New siding obscures original wood trim.

Cultural Data

The 1930 and 1940 census records listed Carl Peterson as the owner of the house. Carl was born in Sweden and immigrated in 1900. Carl worked as a realtor for a real estate office and later a partner in dairy company.

2315 N 50TH ST

Historic name: Butler, Murray, Year Built: ca. 1923 Status: Contributing

House

Secondary building: None Style: Dutch Colonial Revival Architect/Builder: Unknown/Unknown

Parcel: 3454000005 Plat: HOPE ADD, block lots 1-

2-3

Description

Built ca. 1923 according to the King County Assessor, this 1.5 story Dutch Colonial Revival style house features a concrete foundation supporting the platform structure. Horizontal board clads the building. The building features a gambrel roof with eave returns. A partial-width gabled porch has eave returns and classical columns. Windows are wood.

Cultural Data

The 1930 and 1940 census records listed Murray Butler as the owner of the house. Murray worked as a dealer for an automobile shop and later owned a potato chip factory.

2319 N 50TH ST

Historic name: Clark, William, Year Built: ca. 1908 Status: Contributing

House

Secondary building: Style: Craftsman Architect/Builder: Contributing Unknown/Unknown

Parcel: 7834800175 Plat: SMITHS UNIVERSITY

ADD, block 2 lots 1

Description

Built ca. 1908 according to the King County Assessor, this 2-story Craftsman style house features a concrete foundation supporting the platform structure. Aluminum siding clads the building. The building features a side gable roof with rafter tails. A shed dormer projects from the street-facing roof slope. A partial-width recessed port is supported by wood posts on a low porch wall. Windows are 1:1 wood sash.

Cultural Data

The 1910 and 1920 census records listed William G. Clark as the owner of the building. William worked as a mining engineer for a construction company. The 1930 Census listed James Lemon as the owner of the house. James worked as a carpenter. The 1940 Census listed Godfrey Jenkins as the owner of the house. Godfrey was born in Wales and owned a sign manufacturing business.

OMB No. 1024-0018

Name of Property County and State

2511 N 50TH ST

Historic name: Unknown Year Built: ca. 1909 Status: Non Contributing

Secondary building: None Style: Classical Revival Architect/Builder:

Unknown/Lucas Building

OMB No. 1024-0018

KING COUNTY, WA

Company

Parcel: 7834800005 Plat: SMITHS UNIVERSITY

ADD, block 1 lots 1-2

Description

Built ca. 1909 according to the King County Assessor, this 2.5 story Classical Revival mixed use building features a unknown foundation supporting the platform structure. Shingles, brick veneer, and fiber cement board clads the building. The building features a hip roof with hipped dormers. Second story square oriel windows marks the corners. Windows are vinyl. The storefront has been heavily modified.

Cultural Data

The building was constructed as a mixed use building with a store on the ground level and apartments upstairs. Barbara and Ann Krippner were the owners in 1939 according to the King County property record card.

The 1910 Census listed Joel M. Miller as the renter of the building. Joel. worked as a plumber for a plumbing shop. The 1920 Census listed Edward Jones as a renter in the building. Edward worked as a clerk for a railroad office. The 1920 Census also listed Robert Gourley as a renter in the building. Robert worked as a machinist for the Puget Sound company. The 1930 Census listed Irving Braun as the renter of the house. Irvin worked as a gardener for a nursery. The 1940 Census listed Jack Harper as the renter of the house. Jack worked as an electrician for a navy yard.

BAGLEY AVENUE N

4506 BAGLEY AVE N

Historic name: Unknown Year Built: ca. 1910 Status: Contributing Secondary building: None Style: Craftsman Architect/Builder: Unknown/Unknown

Parcel: 510000960 Plat: BALTIMORE THE ADD,

block 7 lots 17-18

Description

Built ca. 1910 according to the King County Assessor, this 1.5 story Craftsman style house features a concrete foundation supporting the platform structure. Asbestos shingles clad the building. The building features a cross gable roof with a front gable dormer. Bargeboards and brackets highlight the roofline. A partial-width gabled porch is supported by wood pillars on a low porch wall. Windows are wood.

Cultural Data

The 1920 and 1930 census records listed John Blankenship as the owner and occupant of the house. John was born in England and immigrated in 1903. John worked as a manager and later a superintendent for building construction. The 1940 Census listed John Hanfeld as the renter of the house.

4508 BAGLEY AVE N

Historic name: Lovett, Clark, Year Built: ca. 1901 Status: Contributing

House

Secondary building: None Style: Classical Revival Architect/Builder: Unknown/Unknown

Parcel: 510000980 Plat: BALTIMORE THE ADD,

block 7 lots 18-19

Description

Built ca. 1901 according to the King County Assessor, this 1.5 story Classical Revival style house features a concrete foundation supporting the platform structure. Coursed wood shingles clad the building. The building features a hip roof with boxed eaves and rake boards. A pedimented gabled partial-width porch is supported by squared pillars. Windows are multi-lites over one wood sash.

Name of Property County and State

Cultural Data

The 1910, 1920, 1930, and 1940 census listed Clark E. Lovett as the owner and occupant of the building. Clarke worked as a receiving clerk for a department store.

4509 BAGLEY AVE N

Historic name: Huntley, Clyde, Year Built: ca. 1906 Status: Non Contributing

House

Secondary building: Style: Classical Revival Architect/Builder: Unknown/Unknown

Parcel: 510000699 Plat: BALTIMORE THE ADD,

block 6 lots 11-12

Description

Built ca. 1906 according to the King County Assessor, this 1 story Classical Revival style bungalow features a concrete foundation supporting the platform structure. Asbestos clads the building. The building features a pyramidal hip roof. The windows are vinyl. A porch addition obscures the original main elevation.

Cultural Data

The 1910 Census listed Clyde M. Huntley as the owner and occupant of the house. Clyde worked as a machinist for an electric supply company. The 1920 Census listed Lounz Baumgartner as the owner and occupant of the house. Lounz was born in Austria and immigrated in 1903. Lounz worked as a ship fitter in a shipyard. The 1930 Census listed Harry Fernald as the renter of the house. Harry worked as a longshoreman for loading boats. The 1940 Census listed Thomas Norman as the renter of the house. Thomas worked as a sheet metal worker for a navy yard.

4512 BAGLEY AVE N

Historic name: Unknown Year Built: ca. 2020 Status: Non Contributing

Secondary building: None Style: No Style Architect/Builder: Unknown/Unknown

Parcel: 510000990 Plat: BALTIMORE THE ADD,

block 7 lots 20-21

Description

Built ca. 2020 according to the King County Assessor, this 3-story, multifamily building features a concrete foundation supporting the platform structure. Cement fiber board clads the building. The building features a front gable roof. Windows are vinyl.

Cultural Data

This building was constructed outside of the period of significance for the historic district.

4514 BAGLEY AVE N

Historic name: Unknown Year Built: ca. 2020 Status: Non Contributing

Secondary building: None Style: No Style Architect/Builder: Unknown/Unknown

Parcel: 510000990 Plat: BALTIMORE THE ADD,

block 7 lots 20-21

Description

Built ca. 2020 according to the King County Assessor, this 3-story, multifamily building features a concrete foundation supporting the platform structure. Cement fiber board clads the building. The building features a front gable roof. Windows are vinyl.

Cultural Data

This building was constructed outside of the period of significance for the historic district.

OMB No. 1024-0018

Name of Property County and State

4515 BAGLEY AVE N

Historic name: Unknown Year Built: ca. 2021 Status: Non Contributing

Secondary building: None Style: No Style Architect/Builder: Unknown/Unknown

Parcel: 510000685 Plat: BALTIMORE THE ADD,

block 6 lots 9-10

Description

Built ca. 2021 according to the King County Assessor, this 3-story multifamily building features a concrete foundation supporting the platform structure. Cement fiber board clads the building. The building features a front gable roof. Windows are vinyl.

Cultural Data

This building was constructed outside of the period of significance for the historic district.

4516 BAGLEY AVE N

Historic name: Unknown Year Built: ca. 1921 Status: Contributing Secondary building: Non Style: Colonial Revival Architect/Builder:

Contributing
Parcel: 510001000 Plat: BALTIMORE THE ADD.

block 7 lots 21-22

Description

Built ca. 1921 according to the King County Assessor, this 1.5 story Colonial Revival style house features a concrete foundation supporting the platform structure. Wood lap siding clads the building. The building features a side gable roof with boxed eaves. A shed dormer projects from the front roof slope. A gabled porch with curved ceiling is supported by wood pillars. Windows are wood with single hung sash and casements.

Cultural Data

The 1930 Census listed Harry Wilson as the renter of the house. Harry worked as a plasterer for a contracting company. By the 1940 Census, Harry was listed as the owner of the house and the owner of his own contracting business.

4520 BAGLEY AVE N

Historic name: Unknown Year Built: ca. 1911 Status: Contributing Secondary building: Non Style: Craftsman Architect/Builder: Unknown/Unknown

Parcel: 510001010 Plat: BALTIMORE THE ADD,

block 7 lots 22-23

Description

Built ca. 1911 according to the King County Assessor, this 1.5 story Craftsman style house features a concrete foundation supporting the platform structure. Wood clapboards clad the building with stucco in the gable ends. The building features a front gable roof with broad eaves, rafter tails, bargeboards, and brackets. A partial-width gabled porch is supported by square wood pillars on a low porch wall. A gabled corner bay window highlights the main elevation. Windows are 1:1 wood sash with some leaded glass uppers.

Cultural Data

The 1920 Census listed George Warner as the owner and occupant of the house. George worked as a watchman at the waterfront. The 1930 and 1940 census records listed Nathan Brooks as the owner and occupant of the house. Nathan worked as a sawyer for a lumber mill.

4521 BAGLEY AVE N

Historic name: Thurston, Year Built: ca. 1916 Status: Contributing

Florence, House

Secondary building: Non Style: Classical Revival Architect/Builder:

OMB No. 1024-0018

KING COUNTY, WA

Unknown/Unknown

KING COUNTY, WA Name of Property County and State

Unknown/Unknown Contributing

Parcel: 510000675 Plat: BALTIMORE THE ADD,

block 6 lots 7-8

Description

Built ca. 1916 according to the King County Assessor, this 1.5 story Classical Revival style house features a concrete foundation supporting the platform structure. Coursed wood shingles clad the building. The building features a front gable roof with rakeboards. A full-width porch shelters the main enrance. Windows are aluminum sliders in the original openings.

Cultural Data

The 1920 Census listed Florence Thurston as the owner and occupant of the house. The 1930 and 1940 census listed Leonard Schwertzer as the owner and occupant of the house. Leonard worked as a time keeper for a fire department and later a painter for their own business.

4524 BAGLEY AVE N

Historic name: Unknown Year Built: ca. 1911 **Status: Contributing** Secondary building: None Style: Craftsman Architect/Builder: Unknown/Unknown

Parcel: 510001020 Plat: BALTIMORE THE ADD.

block 7 lots 24-25

Description

Built ca. 1911 according to the King County Assessor, this 1.5 story Craftsman style house features a concrete foundation supporting the platform structure. Asbestos shingles clad the building. The building features a front gable roof with slim bargeboards and brackets. A partial-width gabled porch is supported by wood posts on a low porch wall. Windows are wood, a mix of fixed sash and multi lite over one sash.

Cultural Data

The 1920 Census listed Eugene J. Kennedy as the renter of the building. Eugene worked as a teacher for a Broadway High School. The 1930 Census listed Eli Hamblet as the owner and occupant of the house. Eli was born in Canada and immigrated in 1898. Eli worked as a upholsterer for a furniture company. The 1940 Census listed Colin Darrah as the renter of the house. Colin was born in Canada.

4525 BAGLEY AVE N

Historic name: Hess House Year Built: ca. 1914 Status: Contributing Secondary building: Non **Style: Classical Revival** Architect/Builder: Contributing Unknown/Unknown

Parcel: 510000665 Plat: BALTIMORE THE ADD,

block 6 lots 5-6

Description

Built ca. 1914 according to the King County Assessor, this 1 story Classical Revival style bungalow features a concrete foundation supporting the platform structure. Wood clapboards clad the building. The building features a hip roof with boxed eaves. A partial width recessed porch shelters the front entrance. Windows are vinyl in the original openings.

Cultural Data

The 1920 Census listed Shirley Hess as the owner and occupant of the house. The 1930 Census then listed Emory Hess as the household head and owner of the house. Emory worked as a lawyer for a corporation. The 1940 Census listed Roy Russel as the owner and occupant of the house. Roy worked as a painter at a painting contractor.

4528 BAGLEY AVE N

Historic name: Unknown Year Built: ca. 1909 **Status: Contributing** Secondary building: **Style: Classical Revival** Architect/Builder: Contributing Unknown/Unknown

Parcel: 510001030 Plat: BALTIMORE THE ADD, OMB No. 1024-0018

Name of Property

KING COUNTY, WA

OMB No. 1024-0018

County and State

block 7 lots 25-26

Description

Built ca. 1909 according to the King County Assessor, this 1 story Classical Revival style bungalow features a concrete foundation supporting the platform structure. Wood shingles clad the building. The building features a hip roof with boxed eaves. A partial-width hipped porch has been enclosed. Windows are wood.

Cultural Data

The 1910 Census listed Richard W. Hargin as the owner and occupant of the house. Richard worked as a purchasing agent for an electric supply company. The 1920, 1930, and 1940 census records listed James Randall as the owner and occupant of the house. James worked as a postman for the Seattle post office.

4529 BAGLEY AVE N

Historic name: Boyce,

Edward, House

Secondary building: Non

Contributing

Parcel: 510000655

Year Built: ca. 1911

Style: Craftsman Architect/Builder: Unknown/Unknown

Plat: BALTIMORE THE ADD,

block 6 lots 3-4

Description

Built ca. 1911 according to the King County Assessor, this 2-story Craftsman style house was constructed as a single family house but has been converted to a multifamily dwelling. Wood clapboards and coursed wood shingles clad the building. The building features a front gable roof with broad eaves and brackets. A full-width hipped porch is supported by wood pillars. Windows are multi-lite wood sash, a mix of fixed and single hung sash units.

Cultural Data

The 1920 Census listed Edward J. Boyce as the owner and occupant of the house. Edward worked as a buyer for a lumber company. The 1930 Census listed Edgar Gadd as the owner and occupant of the house. Edgar worked as a cement contractor. The 1940 Census listed George Dalthorpe as the owner and occupant of the house. George worked as a riveter and solderer.

4533 BAGLEY AVE N

Historic name: Unknown
Secondary building: None
Year Built: ca. 1906
Style: Craftsman

Status: Contributing Architect/Builder: Unknown/Unknown

Status: Contributing

Parcel: 510000641 Plat: BALTIMORE THE ADD,

block 6 lots 1-2-3

Description

Built ca. 1906 according to the King County Assessor, this 1.5-story Craftsman style house was constructed as a single family house but has been converted to a multifamily dwelling. Wood clapboards and coursed wood shingles clad the building. The building features a front gable roof with broad eaves and brackets. A partial-width recessed porch is highlighted by a gable and supported by a wood pillar. Windows are bronze anodized aluminum in the original openings.

Cultural Data

The 1910 Census listed John J. Carrigan as the owner and occupant of the house. John was born in Ireland and immigrated in 1860. John worked as a miner. The 1930 Census listed Olaf Johnson as the owner and occupant of the house. Olaf was born in Sweden and immigrated in 1889. Olaf worked as a laborer for a park dept. The 1940 Census listed George C. Gordon as the renter of the house. George worked as a planer for a lumber company.

4534 BAGLEY AVE N

Historic name: Unknown Year Built: ca. 1914 Status: Contributing Secondary building: None Style: Craftsman Architect/Builder: Unknown/Unknown

Parcel: 510001040 Plat: BALTIMORE THE ADD,

Name of Property County and State

block 7 lots 27-28

Description

Built ca. 1914 according to the King County Assessor, this 1.5 story Craftsman style house features a concrete foundation supporting the platform structure. Raked cedar shingles clad the building. The building features a side gable roof with broad eaves, decorative bargeboards, and brackets. A full-width recessed porch is supported by paired Craftsman posts on short piers with a decorative balustrade. Windows are wood 1:1 sash.

Cultural Data

The 1920 Census listed Leone Barr as the owner and occupant of the building. Leone worked as a saleslady for a dry goods store. The 1930 Census listed Gustav Sherbern as the owner of the house. Gustav worked as a salesman in advertising. The 1940 Census listed Bernard Sheridan as the renter of the house. Bernard worked as a model builder for the army.

4600 BAGLEY AVE N

Historic name: Unknown Year Built: ca. 1990 Status: Non Contributing

Secondary building: None Style: No Style Architect/Builder: Unknown/Unknown

Parcel: 510000440 Plat: BALTIMORE THE ADD,

block 4 lots 9-10-11

Description

Built ca. 1990 according to the King County Assessor, this 1.5 story house features a concrete foundation supporting the platform structure. Horizontal board clads the building. The building features a cross gable roof. Windows are aluminum.

Cultural Data

This building was constructed outside of the period of significance for the historic district.

4608 BAGLEY AVE N

Historic name: Babcock, Year Built: ca. 1911 Status: Contributing

Edwin, House

Secondary building: None Style: Craftsman Architect/Builder:

Unknown/Mr. Montgomery

Parcel: 510000470 Plat: BALTIMORE THE ADD,

block 4 lots 12-13

Description

Built ca. 1911 according to the King County Assessor, this 1.5 story Craftsman style house features a concrete foundation supporting the platform structure. Coursed wood shingles clad the building. The building features a front gable roof with large bargeboards and brackets. A recessed front porch is infilled with glazing but still functions and appears as a porch. Windows are multi-lite wood sash.

Cultural Data

The 1920 Census listed Edwin Babcock as the owner and occupant of the house. Edwin worked as an inspector for an engineering firm. The 1930 and 1940 census records listed Michael Cudahy as owner of the house. Michael was born in Ireland and immigrated in 1883. Michael worked as an electrician for a fire station and later an electrical assistant for City Light and Power.

4610 BAGLEY AVE N

Historic name: Unknown Year Built: ca. 1911 Status: Contributing Secondary building: None Style: Craftsman Architect/Builder:

Unknown/John R. Van Emelen

Parcel: 510000480 Plat: BALTIMORE THE ADD,

block 4 lots 13-14

OMB No. 1024-0018

Name of Property County and State

Description

Built ca. 1911 according to the King County Assessor, this 1.5 story Craftsman style house features a concrete foundation supporting the platform structure. Coursed wood shingles clad the building. The building features a front gable roof with bargeboards and brackets. A porch hood highlights the front entrance. Windows are vinyl in original openings.

Cultural Data

The 1920 Census listed James Reader as the renter of the house and employed as a grocery man for a grocery store. The 1930 Census listed Ross Kinaier as the renter of the house. Ross worked as a salesman for a cigar store. The 1940 Census listed a Sam (last name illegible) as the renter of the house. Sam worked as a barber as owner of the business.

4611 BAGLEY AVE N

Historic name: Atchison Year Built: ca. 1908 Status: Contributing

House

Architect/Builder: Secondary building: None Style: Classical Revival Unknown/Unknown

Parcel: 510000520 Plat: BALTIMORE THE ADD,

block 5 lots 3-4

Description

Built ca. 1908 according to the King County Assessor, this 1 story Classical Revival style bungalow features a concrete foundation supporting the platform structure. Raked cedar shingles clad the building. The building features a hip roof with moderate eaves and rafter tails. A partial-width recessed porch is supported by shingle-clad posts on a low porch wall. Windows are 1:1 wood sash.

Cultural Data

The 1910 and 1920 census records listed John H. Atchison as the owner and occupant of the house. John was born in Canada and immigrated in 1877. John worked as a brakeman for a railroad and later a conductor. The 1930 Census listed Ralph Atchison as the owner and occupant of the house. Ralph worked as an office clerk for an oil company.

4614 BAGLEY AVE N

Historic name: Brine, Frank, Year Built: ca. 1906 Status: Non Contributing

House

Secondary building: Non Style: No Style Architect/Builder:

Contributing

Unknown/Unknown

Parcel: 510000490 Plat: BALTIMORE THE ADD. block 4 lots 14-15-16

Description

Built ca. 1906 according to the King County Assessor, this 1 story house features a concrete foundation supporting the platform structure. Coursed wood shingles clad the building. The building features a gable on hip roof. A wraparound porch with garage below appears to be an addition to the house. Windows are wood but don't appear original.

Cultural Data

The 1910 Census listed Landon J. Jakway as the owner and occupant of the building. Landon worked as an engineer for a hotel stationary engine. The 1910 Census listed Edgar G. Bort as a renter in the house. Edgar worked as a contractor for a building company. The 1920 and 1930 census records listed Frank Brine as the owner and occupant of the house. Frank was born in England and immigrated in 1884. Frank worked as a checker and later a clerk for a railroad. The 1940 Census listed Wilhelima Linden as the owner of the house. Wilhelima was born in Norway.

4615 BAGLEY AVE N

Historic name: Weber, Year Built: ca. 1909 **Status: Contributing**

Adelhud, House

Secondary building: None Style: Craftsman Architect/Builder: Unknown/Unknown

Parcel: 510000505 Plat: BALTIMORE THE ADD, OMB No. 1024-0018

Name of Property County and State

block 5 lots 3-4

Description

Built ca. 1909 according to the King County Assessor, this 2-story Craftsman style house features a unknown foundation supporting the platform structure. Wood clapboards clad the building. The building features a front gable roof with bargeboards, rafter tails, and brackets. A partial-width recessed porch is supported by a wood pillar on a low porch wall and is marked by a gable overhang. Windows are vinyl in the original openings.

Cultural Data

The 1910 and 1920 census records listed Adelhud Weber as the owner and occupant of the house. Adelhud was born in Germany and immigrated in 1890. Adelhud worked as a laundress. The 1930 and 1940 census records listed Leonard Silvaggio as the owner and occupant of the house. Leonard was born in Italy and immigrated in 1878. Leonard worked as a laborer for a street paving.

BURKE AVENUE N

4515 BURKE AVE N

Historic name: Landon Arms

Apartments

Secondary building: None

Year Built: 1928

Style: Tudor Revival

Status: Contributing

Architect/Builder: H. B.

McKnight/Landon Construction Co.

Parcel: 4083802805 Plat: LAKE UNION 2ND ADD,

block 18 lots 1-2

Description

Built 1928, this 3-story Tudor Revival style low-rise apartment block features a concrete foundation supporting the platform structure. Brick and stucco clad the building. The building features a flat roof with parapet. The building has a central round stair tower with one bay on either side, all clad in stucco. Brick three-bay wide blocks then flank this center block. Windows are wood casement with glass block in the stair tower.

Cultural Data

The Landon Real Estate Company developed three 19 unit apartment blocks along 46th Street N and Burke Avenue NE. Landon hired architect H. B. McKnight to design an apartment block at 4515 Burke Avenue N. The building opened in 1928 as the Landon Arms Apartments and featured 19 "ultra-modern apartments," with two-, three-, and four-room units.

4611 BURKE AVE N

Historic name: Unknown
Secondary building: None
Style: Colonial Revival
Status: Contributing
Architect/Builder:
Unknown/Unknown

Parcel: 4083802330 Plat: LAKE UNION 2ND ADD,

block 15 lots 1-2

Description

Built ca. 1927 according to the King County Assessor, this 1 story Colonial Revival bungalow features a concrete foundation supporting the platform structure. Wood lap siding clads the building. The building features a clipped side gable roof with boxed eaves. A pedimented gabled porch hood is carried on modillions and shelters the original wood front door with an arched window. Stepped brick cheek walls flank the concrete steps leading to the front door. Windows are wood with leaded glass upper lites. A basement level garage is present on the main elevation.

Cultural Data

The 1930 Census listed Frederick Rainu as the renter of the house. Frederick was born in Germany and worked as a carpenter for buildings. The 1940 Census listed Anna Atchison as the owner of the house.

4707 BURKE AVE N

Historic name: Unknown Year Built: ca. 1924 Status: Contributing

OMB No. 1024-0018

County and State Name of Property

Secondary building: Non

Contributing

Style: Colonial Revival

Architect/Builder: Unknown/Unknown OMB No. 1024-0018

KING COUNTY, WA

Parcel: 4083801675

Plat: LAKE UNION 2ND ADD.

block 10 lots 18-19-20

Description

Built ca. 1924 according to the King County Assessor, this 1 story Colonial Revival bungalow features a concrete foundation supporting the platform structure. Asbestos shingles clad the building. The building features a clipped front gable roof with a pent roof pediment along the main elevation. A clipped gable porch hood with eave returns shelters the front door which is flanked by sidelights. Windows are vinyl.

Cultural Data

The 1930 and 1940 census records listed William Hammack as the owner of the house and employed as a packer for a hardware store.

4708 BURKE AVE N

Historic name: Unknown Secondary building: None Year Built: ca. 1910 Style: Classical Revival **Status: Contributing** Architect/Builder: Unknown/Unknown

Parcel: 4083801400

Plat: LAKE UNION 2ND ADD.

block 9 lots 13-14-15

Description

Built ca. 1910 according to the King County Assessor, this 1 story Classical Revival style bungalow features a concrete foundation supporting the platform structure. Asbestos shingles clad the building. The building features a hip roof with boxed eaves. A partial-width recessed porch is supported by a single post. Windows are 1:1 wood sash.

Cultural Data

The 1910 Census listed Markham as the renter of the house and employed as a steward for a steamer. The 1920 Census listed A. Haddad as the renter of the building. Haddad was born in Syria and immigrated in 1899. Haddad worked as a salesman of oriental goods. The 1930 and 1940 census records listed Charles Hofsvang as the owner and occupant of the house. Charles was born in Norway and immigrated in 1904. Charles worked as a clerk for a grocery store and later a bartender at a tavern.

4710 BURKE AVE N

Historic name: Numair, Nicholas, House

Year Built: ca. 1910

Status: Non Contributing

Secondary building: None

Style: Craftsman

Architect/Builder:

Parcel: 4083801350

Unknown/Unknown

Plat: LAKE UNION 2ND ADD.

block 9 lots 10-11-12

Description

Built ca. 1910 according to the King County Assessor, this 1.5 story Craftsman style house features a concrete foundation supporting the platform structure. Aluminum clads the building with coursed wood shingles in the gable end. The building features a front gable roof with brackets. A full-width hipped porch is supported by wood posts and has a wood balustrade. Wood steps lead to the front porch. Windows are vinyl.

Cultural Data

The 1910, 1920, 1930, and 1940 census records listed Nicholas Mumair/Numair as the owner of the building. Nicholas was born in Syria and immigrated in 1890. Nicholas worked as a grocer and later a tailor for a tailor shop.

4714 BURKE AVE N

Historic name: Unknown Secondary building: None Year Built: ca. 1915 Style: No Style

Status: Non Contributing Architect/Builder: Unknown/Unknown

Name of Property County and State

Parcel: 4083801360 Plat: LAKE UNION 2ND ADD,

block 9 lots 10-11-12

Description

Built ca. 1915 according to the King County Assessor, this 1.5 story house features a concrete foundation supporting the platform structure. Horizontal boards clad the building. The building features a front gable roof with brackets. A centered, partial-width gabled porch is supported by slim classical columns. Windows are vinyl, primarily 1:1 sash with a large vinyl fanlight in the gable end.

Cultural Data

The 1920 Census listed Alexander Christie as the renter of the house and employed as a plumber for a general contractor. The 1930 Census listed Robert Bennet as the renter of the house. Robert was born in Scotland and immigrated in 1920. Robert worked as a pipe fitter for a gas company. The 1940 Census listed Katherine Hazelton as the renter of the house. Katherine worked as a bookkeeper at a general office.

4718 BURKE AVE N

Historic name: Unknown Year Built: ca. 1911 **Status: Contributing** Secondary building: None Style: No Style Architect/Builder: Unknown/Unknown

Parcel: 4083801355 Plat: LAKE UNION 2ND ADD.

block 9 lots 10-11-12

Description

Built ca. 1911 according to the King County Assessor, this 1.5 story, house features a concrete foundation supporting the platform structure. Raked cedar shingles clad the building. The building features a cross gable roof with bargeboards. A partial width hipped roof supported by slim posts. A basement level garage is present below the porch. Windows are vinyl.

Cultural Data

The 1920 Census listed Nemer Nahhas as the owner and occupant of the house. Nemer was born in Syria and immigrated in 1892. Nemer worked at an oriental goods store. The 1930 Census then listed Annie Nahhas as the owner and occupant of the house. Annie was born in Syria and immigrated in 1893. The 1940 Census listed Charles Diggs as the owner and occupant of the house.

4802 BURKE AVE N

Year Built: ca. 1924 Status: Non Contributing Historic name: Unknown Secondary building: Non Architect/Builder: Style: Colonial Revival

Contributing Unknown/Unknown

Parcel: 4083801175 Plat: LAKE UNION 2ND ADD.

block 8 lots 13-14-15

Description

Built ca. 1924 according to the King County Assessor, this 1.5 story Colonial Revival style house features a concrete foundation supporting the platform structure. Fiber fent board clads the building. The building features a side gable roof with boxed eaves and eave returns. A brick and stucco chimney dominates the main elevation. The entrance is recessed and supported by a post. A street/basement-level garage is present at the front of the lot. Windows are vinyl.

Cultural Data

The 1930 Census listed Frederick Fall as the renter of the house and employed as a tariff inspector for the Union Pacific railroad. The 1940 Census listed John Ward as the renter of the house. John worked as a truck driver at a transfer company.

4808 BURKE AVE N

Historic name: Zinthes, Year Built: ca. 1924 Status: Non Contributing

Clarence, House

Secondary building: Non **Style: Colonial Revival** Architect/Builder: Unknown/Unknown

Contributing

OMB No. 1024-0018

RIC DISTRICT KING COUNTY, WA

OMB No. 1024-0018

Name of Property County and State

Parcel: 4083801180 Plat: LAKE UNION 2ND ADD,

block 8 lots 13-14-15

Description

Built ca. 1924 according to the King County Assessor, this 1.5 story Colonial Revival bungalow features a concrete foundation supporting the platform structure. Horizontal boards clad the building. The building features a side gable roof with eave returns. A small clipped gable porch with wood posts shelters the front door. A street/basement-level garage is present at the front of the lot. Windows are vinyl.

Cultural Data

The 1930 and 1940 census records listed Clarence Zinthes as the owner of the house. Clarence was born in France and immigrated in 1887.

4812 BURKE AVE N

Historic name: Gerharz, Hugo, Year Built: ca. 1924 Status: Non Contributing

House

Secondary building: Non Style: No Style Architect/Builder: Unknown/Unknown

Parcel: 4083801145 Plat: LAKE UNION 2ND ADD,

block 8 lots 10-11-12

Description

Built ca. 1924 according to the King County Assessor, this 1.5 story house features a concrete foundation supporting the platform structure. Vinyl clads the building. The building features a side gable roof. A partial-width gabled front porch has square posts. Windows are aluminum. A street/basement-level garage is present at the front of the lot. It was remodeled in 1968.

Cultural Data

The 1930 Census listed Hugo Gerharz as the owner and occupant of the house. Hugo worked as a salesman for a real estate office. The 1940 Census listed Joseph Montplinir as owner and occupant of the house. Joseph worked as an assistant superintendent for a life insurance company.

4819 BURKE AVE N

Historic name: Unknown Year Built: ca. 1906 Status: Contributing
Secondary building: Style: Craftsman Architect/Builder:
Unknown/Unknown

Parcel: 4083800935 Plat: LAKE UNION 2ND ADD,

block 7 lots 1-2-3

Description

Built ca. 1906 according to the King County Assessor, this 1.5 story Craftsman style house features a concrete foundation supporting the platform structure. Wood clapboards and diamond shingles clad the building. The building features a side gable roof with bargeboards and exposed purlins. A partial-width gabled porch is supported by wood posts on brick piers. The windows are wood.

Cultural Data

The 1920 Census listed Amos Pugh as renter of the house and employed as a district auditor for Armour Company. The 1930 and 1940 census records listed Thomas Fox as the owner of the house and employed as a truck driver for a bottling works and later salesman at a beverage firm.

4820 BURKE AVE N

Historic name: Cathro, Verner, Year Built: ca. 1925 Status: Contributing

House

Secondary building: Style: Colonial Revival Architect/Builder:

Contributing Unknown/Herman Austin

Parcel: 4083801150 Plat: LAKE UNION 2ND ADD,

Name of Property County and State

block 8 lots 10-11-12

Description

Built ca. 1925 according to the King County Assessor, this 1.5 story Colonial Revival bungalow features a concrete foundation supporting the platform structure. Wood lap siding clads the building. The building features a cross gable roof with boxed eaves. Windows are vinyl. A street/basement-level garage is present at the front of the lot.

Cultural Data

The 1930 Census listed Verner Cathro as the owner of the house and employed as a manager of a yeast company. The 1940 Census listed Sigurd Mehus as the owner of the house. Sigurd was born in Norway and worked with diesel engines for the ferry line.

4903 BURKE AVE N

Historic name: Unknown Year Built: ca. 1925 Status: Contributing

Secondary building: None Style: Craftsman Architect/Builder: Unknown/H.

Reinertsen

Parcel: 4083800315 Plat: LAKE UNION 2ND ADD,

block 2 lots 18-19-20

Description

Built ca. 1925 according to the King County Assessor, this 1.5 story Craftsman bungalow features a concrete foundation supporting the platform structure. Wood lap siding clads the building with coursed wood shingles in the gable ends. The building features a side gable roof with bargeboards and brackets. A partial-width gabled porch has large tapered posts on square brick piers. Windows are vinyl in their original openings.

Cultural Data

The 1940 Census listed Henry Hammock as the owner and occupant of the house and employed as a salesman for a locomotive work.

4907 BURKE AVE N

Historic name: Unknown Year Built: ca. 1925 Status: Contributing

Secondary building: Non Style: Craftsman Architect/Builder: Unknown/H.

Contributing Reinertsen

Parcel: 4083800310 Plat: LAKE UNION 2ND ADD, block 2 lots 18-19-20

Description

Built ca. 1925 according to the King County Assessor, this 1.5 story Craftsman bungalow features a concrete foundation supporting the platform structure. Wood lap siding clads the building. The building features a cross gable roof with bargeboards and brackets. A partial-width gabled porch is supported by paired wood pillars on brick piers. Windows are replacement vinyl in the original openings.

Cultural Data

The 1930 Census listed Henry Hannuack as the owner and occupant of the house and employed as a salesman for a locomotive company. The 1940 Census listed Emil Branden as the owner of the house. Emil was born in Sweden and worked as a taxidermist as owner of the business.

4910 BURKE AVE N

Historic name: Unknown
Secondary building: None
Style: Craftsman
Year Built: ca. 1916
Status: Contributing
Architect/Builder:
Unknown/O.H. Lunde

Parcel: 4083800055 Plat: LAKE UNION 2ND ADD,

block 1 lots 10-11-12

Description

Built ca. 1916 according to the King County Assessor, this 1.5 story Craftsman bungalow features a concrete foundation

OMB No. 1024-0018

WALLINGFORD-MERIDIAN STREETCAR HISTORIC DISTRICT

Name of Property

KING COUNTY, WA

OMB No. 1024-0018

County and State

supporting the platform structure. Horizontal board clads the building. The building features a side gable roof with brackets. A gabled porch with a shed roof extension shelters the front entrance. A basement level garage is present beneath the porch on the main elevation. Windows are wood.

Cultural Data

The 1920 Census listed Mary Matsen as the owner of the house. Mary was born in Denmark and immigrated in 1884. The 1930 Census listed Emil Branden as the owner of the house. Emil was born in Sweden and immigrated in 1903. Emil worked as a taxidermist for a taxidermy. The 1940 Census listed Clifford Perry as the renter of the house. Clifford was born in Canada.

4911 BURKE AVE N

Historic name: Unknown Year Built: ca. 1922 Status: Contributing

Secondary building: None Style: Colonial Revival Architect/Builder: Unknown/R.

Nygren

Parcel: 4083800175 Plat: LAKE UNION 2ND ADD,

block 2 lots 1-2-3-4

Description

Built ca. 1922 according to the King County Assessor, this 1.5 story Colonial Revival bungalow features a concrete foundation supporting the platform structure. Vinyl siding clads the building. The building features a clipped side gable roof with eave returns. A shed roof porch hood on modillions shelters the front entrance. Windows are vinyl but in the original openings.

Cultural Data

The 1930 Census listed Earnest Paradis as the owner of the house and employed as an engineer for an electric company. The 1940 Census listed Roy Worrell as owner of the house and employed as a window washer at a building maintenance company.

4914 BURKE AVE N

Historic name: Unknown Year Built: ca. 1913 Status: Non Contributing

Secondary building: None Style: Craftsman Architect/Builder: Unknown/O.H. Lunde

Parcel: 4083800060 Plat: LAKE UNION 2ND ADD,

block 1 lots 10-11-12

Description

Built ca. 1913 according to the King County Assessor, this 1.5 story Craftsman bungalow features a concrete foundation supporting the platform structure. Vinyl siding clads the building. The building features a side gable roof with a balcony added from the gabled dormer. Windows are vinyl.

Cultural Data

The 1920 Census listed Bessie Edmonds as the owner and occupant of the house and employed as a saleswoman for a music house. The 1930 Census listed Dewey Sutton as the renter of the house. Dewey worked as a packer for a fish cannery. The 1940 Census listed Olin Fowler as the renter of the house. Olin worked as a gardener at a cemetery.

4918 BURKE AVE N

Historic name: Unknown Year Built: ca. 1916 Status: Contributing Secondary building: None Style: Craftsman Architect/Builder: Unknown/O.H. Lunde

Parcel: 4083800065 Plat: LAKE UNION 2ND ADD,

block 1 lots 10-11-12

Description

Built ca. 1916 according to the King County Assessor, this 1.5 story Craftsman bungalow features a concrete foundation supporting the platform structure. Wood clapboards and coursed shingles clad the building. The building features a side gable roof with bargeboards and brackets. A gabled dormer projects from the main slope of the roof. A full-width recessed

WALLINGFORD-MERIDIAN STREETCAR HISTORIC DISTRICT

KING COUNTY, WA

OMB No. 1024-0018

County and State

Name of Property

porch is supported by brick piers and square tapered posts. Windows are multi-lite over one wood sash.

Cultural Data

The 1920 Census listed Pierson Bingay as the owner of the house. Pierson was born in Canada and immigrated in 1914. Pierson worked as a manager for a team owners association.

CORLISS AVENUE N

4508 CORLISS AVE N

Historic name: Unknown Year Built: ca. 1950 Status: Non Contributing Secondary building: None Style: No Style Architect/Builder:

Unknown/Unknown

Parcel: 510001170 Plat: BALTIMORE THE ADD,

block 8 lots 17-18

Description

Built ca. 1950 according to the King County Assessor, this 2-story multifamily building features a concrete foundation supporting the platform structure. Aluminum clads the building. The building features a side gable roof. Windows are vinyl.

Cultural Data

This building was constructed outside of the period of significance for the historic district.

4511 CORLISS AVE N

Historic name: Conkling, Year Built: ca. 1915 Status: Contributing

George, House

Secondary building: None Style: Craftsman Architect/Builder: Unknown/L.

Rolling

Parcel: 510000895 Plat: BALTIMORE THE ADD,

block 7 lots 10-11

Description

Built ca. 1915 according to the King County Assessor, this 1 story Craftsman style bungalow features a concrete foundation supporting the platform structure. Wood lap siding clads the building. The building features a front gable roof with moderate eaves, rafter tails, bargeboards, and brackets. A full-width recessed front porch is supported by square pillars clad in wood. Windows are wood.

Cultural Data

The 1920 and 1930 census records listed George Conkling as the owner and occupant of the house. George worked as a clerk for a general store. The 1940 Census listed Albert Rekenthaler as the owner and occupant of the house. They worked as a salesman for an automobile company.

4514 CORLISS AVE N

Historic name: Unknown Year Built: ca. 1909 Status: Non Contributing Secondary building: Non Style: No Style Architect/Builder: Unknown/P.F. Thomas

Parcel: 510001180 Plat: BALTIMORE THE ADD,

block 8 lots 19-20

Description

Built ca. 1909 according to the King County Assessor, this 1.5 story, house features a concrete foundation supporting the platform structure. Aluminum clads the building. The building features a pyramidal hip roof with a large gabled dormer. Much of the original detail has been obscured by new siding. Windows are aluminum.

Cultural Data

The 1930 Census listed Samuel Haight as the owner and occupant of the house. Samuel worked as a mechanic for a service station. The 1940 Census listed Theo Bond as the renter of the house and owner of a service station.

Name of Property County and State

4515 CORLISS AVE N

Historic name: Neylan, Year Built: ca. 1915 Status: Non Contributing

George, House

Secondary building: Non Style: No Style Architect/Builder: Unknown/L.

Contributing Rolling

Parcel: 510000885 Plat: BALTIMORE THE ADD, block 7 lots 9-10

Description

Built ca. 1915 according to the King County Assessor, this 1.5 story house features a concrete foundation supporting the platform structure. Shingles and T1-11 clad the building. The building features a side gable roof. A small gabled dormer with large bargeboards and eave returns projects from the front slope of the roof. Windows are vinyl.

Cultural Data

The 1920 Census listed George Neylan as the owner and occupant of the house and employed as a ship fitter in a shipyard. The 1930 and 1940 census records listed Roy Marshall as the owner and occupant of the house. Roy worked in outdoor advertising for a signs company.

4517 CORLISS AVE N

Historic name: Kleing, Sarah, Year Built: ca. 1914 Status: Non Contributing

House

Secondary building: Non Style: No Style Architect/Builder: Unknown/L.

Contributing

Parcel: 510000875 Plat: BALTIMORE THE ADD,

block 7 lots 8-9

Description

Built ca. 1914 according to the King County Assessor, this 2-story house features a concrete foundation supporting the platform structure. Wood lap siding and cedar shingles clad the building. The building features a front gable roof with eave returns. It appears the second story is a large addition on the house obscuring its original bungalow form. Windows are wood.

Rolling

Cultural Data

The 1920 Census listed Sarah Klein as the owner and occupant of the house. The 1930 Census listed Thomas Daugherty as the renter of the house and employed as a salesman for a real estate office. The 1940 Census listed Glenn Davis as the renter of the house and employed as a truck driver for a milk company.

4518 CORLISS AVE N

Historic name: Bulmer, Year Built: ca. 1911 Status: Contributing

Charles, House

Secondary building: Non Style: Craftsman Architect/Builder: Contributing Unknown/Unknown

Parcel: 510001190 Plat: BALTIMORE THE ADD,

block 8 lots 21-22

Description

Built ca. 1911 according to the King County Assessor, this 1 story Craftsman style bungalow features a concrete foundation supporting the platform structure. Wood clapboards and coursed shingles clad the building. The building features a front gable roof with decorative bargeboards and brackets. A partial-width gabled front porch has been infilled with glazing but the original form is still visible. Windows are primarily 1:1 wood sash.

Cultural Data

The 1920 Census listed Charles Bulmer as the owner and occupant of the house. Charles was born in Germany and immigrated in 1869. Charles worked as a sheet metal for a manufacturing company. The 1930 and 1940 census records listed William Nettleship as the owner and occupant of the house. William worked as a foreman for a dairy plant.

OMB No. 1024-0018

Name of Property County and State

4521 CORLISS AVE N

Historic name: Erskine, Year Built: ca. 1906 Status: Contributing

Walter, House

Secondary building: Non Style: Craftsman Architect/Builder: Unknown/Unknown

Parcel: 510000865 Plat: BALTIMORE THE ADD,

block 7 lots 6-7

Description

Built ca. 1906 according to the King County Assessor, this 1.5 story Craftsman style house features a concrete foundation supporting the platform structure. Wood clapboards and coursed shingles clad the building. The building features a front gable roof with rafter tails, slim bargeboards, and brackets. A partial-width gabled porch is supported by square pillars. Windows are primarily wood.

Cultural Data

The 1920 and 1930 census records listed Walter Erskine as the owner and occupant of the house. Walter as a contractor for buildings.

4523 CORLISS AVE N

Historic name: Dysart House Year Built: ca. 1914 Status: Contributing Secondary building: None Style: Craftsman Architect/Builder: Unknown/Unknown

Parcel: 510000855 Plat: BALTIMORE THE ADD,

block 7 lots 5-6

Description

Built ca. 1914 according to the King County Assessor, this 1.5-story Craftsman style house features a concrete foundation supporting the platform structure. Vertical boards clad the building. The building features a front gable roof with simple bargeboards and large brackets. A nearly full-width hipped porch is supported by square posts. Corner square bay windows flank the front porch. Windows are multi-lite over one wood sash.

Cultural Data

The 1920 Census listed Finis Dysart as the owner and occupant of the building. The 1930 Census then listed Betty Dysart as owner and sole occupant of the house. The 1940 Census listed Louis Popp as the owner and occupant of the house. Louis worked as a partner at a hardware company.

4524 CORLISS AVE N

Historic name: Waite, Year Built: ca. 1904 Status: Contributing

Osmond M., House Secondary building: Style: Classical Revival Architect/Builder:

Contributing Unknown/Osmond M. Waite

Parcel: 510001200 Plat: BALTIMORE THE ADD,

block 8 lots 23-24

Description

Built ca. 1904 according to a June 1904 notice of a building permit in *The Seattle Times*, this 1 story Classical Revival style bungalow features a concrete foundation supporting the platform structure. Wood clapboards clad the building. The building features a hip roof with boxed eaves. A hipped dormer features a decorative wood window. A partial-width low-pitch hipped roof porch is supported by square pillars. Windows are wood.

Cultural Data

Osmond M. Waite took out a building permit to construct the 1-story cottage in June 1904. He may have briefly lived in the house, but he was listed at 4324 Corliss Avenue N by 1906. The 1910 Census listed Elizabeth Lounsbury as the renter of the house. The 1920 Census listed Frank Seman as the owner and occupant of the house. Frank worked as a city civil engineer. The 1940 Census listed Edwin Case as the renter of the house and employed as a clerk for the government.

OMB No. 1024-0018

WALLINGFORD-MERIDIAN STREETCAR HISTORIC DISTRICT

Name of Property County and State

4527 CORLISS AVE N

Historic name: Unknown Year Built: ca. 1906 Status: Contributing Secondary building: Style: Craftsman Architect/Builder: Unknown/Unknown

Parcel: 510001210 Plat: BALTIMORE THE ADD,

block 8 lots 25-26

Description

Built ca. 1906 according to the King County Assessor, this 1 story Craftsman style bungalow features a concrete foundation supporting the platform structure. Wood lap siding clads the building. The building features a front gable roof with bargeboards, rafter tails, and brackets. A partial-width gabled porch is supported by pillars on a low porch wall. Windows are multi-lite over one wood sash.

Cultural Data

The 1930 Census listed Louis Popp as the owner and occupant of the house and employed as a merchant for a hardware store. The 1940 Census listed Richard Stradling as the renter of the house and employed in a production office for a navy yard.

4528 CORLISS AVE N

Historic name: Duplex Year Built: ca. 1974 Status: Non Contributing Secondary building: None Style: Mansard Architect/Builder: Unknown/Unknown

Parcel: 510001210 Plat: BALTIMORE THE ADD,

block 8 lots 25-26

Description

Built ca. 1974 according to the King County Assessor, this 2-story multifamily building features a concrete foundation supporting the platform structure. Aluminum clads the building. The building features a mansard roof. Windows are aluminum.

Cultural Data

This building was constructed outside of the period of significance for the historic district.

4532 CORLISS AVE N

Historic name: Crawford, Year Built: ca. 1909 Status: Contributing

Edward, House

Secondary building: Style: Classical Revival Architect/Builder:

Contributing

Parcel: 510001220 Plat: BALTIMORE THE ADD,

block 8 lots 27-28

Description

Although the King County Assessor lists the date of construction as 1900, the house does not appear on the 1905 Baist Real Estate map, but is present by the 1912 map. The address is referenced in a May 1909 classified. This 1.5 story Classical Revival style house features a concrete foundation supporting the platform structure. Wood clapboards clad the building. The building features a hip roof with boxed eaves and hipped dormers. The front elevation has a large bay window and a partial-width recessed porch supported by a square post. Windows are primarily 1:1 wood sash with some decorative leaded glass lites.

Unknown/Unknown

Cultural Data

The 1910 and 1920 census records listed Edward Crawford as the owner and occupant of the house. Edward worked as an agent for a real estate company and later a miner for an Alaska company. The 1930 Census listed Martini Damorette as the renter of the house. Martini was born in Switzerland and immigrated in 1873. Martini worked as a manager for a mining company. The 1940 Census listed Jacob Gates as the owner of the house. Jacob worked as a farmer on their own land.

OMB No. 1024-0018

WALLINGFORD-MERIDIAN STREETCAR HISTORIC DISTRICT

Name of Property County and State

4608 CORLISS AVE N

Historic name: Unknown Year Built: ca. 1906 Status: Contributing Secondary building: None Style: Classical Revival Architect/Builder: Unknown/McCoy

Parcel: 510000315 Plat: BALTIMORE THE ADD,

block 3 lots 12-13

Description

Built ca. 1906 according to the King County Assessor, this 1.5 story Classical Revival style house features a concrete foundation supporting the platform structure. Asbestos shingles clad the building. The building features a front gable roof with exposed rafter tails and purlins. A partial-width recessed porch is marked by a gabled roof carried on large brackets. A rectangular hipped roof bay window is present on the main elevation. Windows are primarily 1:1 wood sash.

Cultural Data

The 1920 Census listed Corrill Buck as the renter of the house and employed as a book keeper for City Light. The 1940 Census listed Margaret O'Hara as the owner and occupant of th house. Margarete was born in Ireland and worked in housework at a private home.

4609 CORLISS AVE N

Historic name: Unknown Year Built: ca. 1925 Status: Contributing Secondary building: None Style: Craftsman Architect/Builder: Unknown/Unknown

Parcel: 510000365 Plat: BALTIMORE THE ADD,

block 4 lots 3-4-5

Description

Built ca. 1925 according to the King County Assessor, this 1.5 story Craftsman style house features a concrete foundation supporting the platform structure. Vinyl clads the building. The building features a front gable roof with bargeboards and brackets. A partial-width hipped porch is supported by wood posts with a vinyl-clad balcony above. Doors are 1:1 wood sash.

Cultural Data

The 1930 Census listed Ernest Ege as the renter of the house and employed as a laborer at the U.S. Postal Service. The 1940 Census listed John Mayes as the renter of the house. John was born in Canada and worked in building construction at a private party.

4612 CORLISS AVE N

Historic name: Jensen, Alfred, Year Built: ca. 1911 Status: Contributing

House

Secondary building: None Style: Craftsman Architect/Builder: Unknown/Henry Nelson

Parcel: 510000325 Plat: BALTIMORE THE ADD,

block 3 lots 13-14

Description

Built ca. 1911 according to the King County Assessor, this 1.5 story Craftsman style house features a concrete foundation supporting the platform structure. Wood clapboards clad the building. The building features a front gable roof with brackets and decorative bargeboards. A partial-width gabled porch is supported by square pillars on brick piers. Windows are multi-lite over one wood sash.

Cultural Data

The 1920 and 1930 census records listed Alfred A. Jenson as the owner and occupant of the house. Alfred worked as a driver for a laundry. The 1940 Census listed William Stratton as the renter of te house and employed as a city salesman for a direct sales company.

OMB No. 1024-0018

WALLINGFORD-MERIDIAN STREETCAR HISTORIC DISTRICT

Name of Property County and State

4615 CORLISS AVE N

Historic name: Boyle, Joseph, Year Built: ca. 1910 Status: Contributing

House

Secondary building: Style: Craftsman Architect/Builder: Unknown/Unknown

Parcel: 510000350 Plat: BALTIMORE THE ADD,

block 4 lots 1-2-3

Description

Built ca. 1910 according to the King County Assessor, this 1.5 story Craftsman style house features a concrete foundation supporting the platform structure. Wood clapboards and coursed wood shingles clad the building. The building features a front gable roof with bargeboards and brackets. A full-width hipped porch is supported by wood posts on a low porch wall. One half of the porch has glazing to shelter the porch. Windows are primarily 1:1 wood sash.

Cultural Data

The 1920 Census listed Joseph Boyle as the owner and occupant of the house. Joseph was born in Canada and worked as a laundry man for House of the Good Shepherd. The 1930 Census listed Clark Moore as the renter of the house and employed as a technician for a radio shop. The 1940 Census listed William Snell as the renter of the house. Snell worked as a druggist for a drug store.

4618 CORLISS AVE N

Historic name: Unknown Year Built: ca. 1906 Status: Non Contributing

Secondary building: None Style: No Style Architect/Builder: Unknown/McCoy

Parcel: 510000335 Plat: BALTIMORE THE ADD,

block 3 lots 14-15-16

Description

Built ca. 1906 according to the King County Assessor, this 2-story house features a concrete foundation supporting the platform structure. Horizontal boards and coursed shingles clad the building. The building features a front gable. A second story addition obscures the house's original bungalow form and detailing. The windows are vinyl.

Cultural Data

The 1920 Census listed Thomas Jones as the renter of the house and employed as a salesman for a milk company. The 1930 Census listed John Betts as the owner of the house and employed as an independent interior decorator. The 1940 Census listed Theo Peterson as renter of the house. Theo worked in ice cream manufacturing for a dairy.

DENSMORE AVENUE N

4511 DENSMORE AVE N

Historic name: Hoffman, Year Built: ca. 1914 Status: Contributing

Arthur, House

Secondary building: Style: Craftsman Architect/Builder: Unknown/J.

Contributing R. Van Emlin

Parcel: 4083803040 Plat: LAKE UNION 2ND ADD,

block 20 lots 1-2-3-4

Description

Built ca. 1914 according to the King County Assessor, this 1.5 story Craftsman style house was constructed as a single family house but converted to a multifamily dwelling. Wood clapboards clad the building. The building features a front gable roof with bargeboards and brackets. A shed roof porch has been enclosed. Windows are 1:1 wood sash with a decorative diamond pane window in the gable end. A detached garage is present at the rear of the lot.

Cultural Data

The 1920 Census listed Arthur Hoffman as the owner of the building and employed as an agent for a steamship. The 1930 Census listed John McGuire as the renter of the house and employed as an architect for a building. The 1940 Census listed Fred Johnson as the renter of the house and employed as an automobile mechanic at a retail auto sales

OMB No. 1024-0018

WALLINGFORD-MERIDIAN STREETCAR HISTORIC DISTRICT

Name of Property County and State

agency.

4515 DENSMORE AVE N

Historic name: Clark, George, Year Built: ca. 1914 Status: Contributing

House

Secondary building: Style: Craftsman Architect/Builder: Unknown/J.

Contributing R. Van Emlin

Parcel: 4083803035 Plat: LAKE UNION 2ND ADD,

block 20 lots 1-2-3-4

Description

Built ca. 1914 according to the King County Assessor, this 1 story Craftsman bungalow features a concrete foundation supporting the platform structure. Wood clapboards clad the building. The building features a front gable roof with slim bargeboards and brackets. The gabled front porch has large multi-lite windows infilling the open spaces. Tapered brick piers support the porch. Windows are primarily 1:1 wood sash.

Cultural Data

The 1920 Census listed George Clark as the owner of the house and employed as an advertiser for a magazine. The 1930 and 1940 census records listed Claude Hart as the owner of the house and the proprietor of a malt shop.

4519 DENSMORE AVE N

Historic name: Muck, Guy, Year Built: ca. 1916 Status: Contributing

House

Secondary building: None Style: Craftsman Architect/Builder: Unknown/J.

R. Van Emlin

Parcel: 4083803030 Plat: LAKE UNION 2ND ADD,

block 20 lots 1-2-3-4

Description

Built ca. 1916 according to the King County Assessor, this 1.5-story Craftsman bungalow features a concrete foundation supporting the platform structure. Coursed wood shingles clad the building. The building features a front gable roof with slim bargeboards and brackets. The gabled front porch is supported by brick piers. Windows are primarily 1:1 wood sash.

Cultural Data

The 1920 Census listed Guy Muck as the owner and occupant of the house. Guy worked as a merchant for a tailor. The 1930 Census listed William Clark as the owner and occupant of the house. William worked as a salesman for a furniture store. The 1940 Census listed Roy Johnston as the owner and occupant of the house. Roy worked as a dairy worker for a creamery.

4609 DENSMORE AVE N

Historic name: Herr, Norbert, Year Built: ca. 1922 Status: Contributing

House

Secondary building: None Style: Craftsman Architect/Builder: Unknown/Unknown

Parcel: 4083802005 Plat: LAKE UNION 2ND ADD,

block 13 lots 1-2-3 & 22-24

Description

Built ca. 1922 according to the King County Assessor, this 1.5 story Craftsman style house features a concrete foundation supporting the platform structure. Wood clapboards clad the building. The building features a cross gable roof with bargeboards and brackets. A gabled front porch is supported by short tapered posts on brick piers. Windows are primarily 1:1 wood sash. An attached basement/street-level garage is present next to the house.

Cultural Data

The 1930 and 1940 census records listed Norbert Herr as the owner and occupant of the house. Norbert worked as an engineer for a telephone company.

OMB No. 1024-0018

Name of Property County and State

4707 DENSMORE AVE N

Historic name: Unknown
Secondary building: None
Style: No Style
Architect/Builder:
Unknown/Unknown

Parcel: 4083801965 Plat: LAKE UNION 2ND ADD,

block 12 lots 21-24

Description

Built ca. 1917 according to the King County Assessor, this 1 story cottage features a concrete foundation supporting the platform structure. Coursed wood shingles clad the building. The building features a side gable roof with a shed roof projection, possibly an enclosed front porch. Windows are wood, a mix of single hung sash and casements. The property was remodeled in 1968.

Cultural Data

The 1920 Census listed Richard A. Wright as the owner and occupant of the house. Richard worked as a U.S. Customs inspector. The 1930 Census listed Carl Reini as the renter of the house. Carl worked as a boiler maker for a construction company. The 1940 Census listed Emma Lester as the renter of the house.

4711 DENSMORE AVE N

Historic name: Unknown Year Built: ca. 1910 Status: Contributing Secondary building: None Style: Classical Revival Architect/Builder: Unknown/Unknown

Parcel: 4083801815 Plat: LAKE UNION 2ND ADD,

block 12 lots 1-2-3-4

Description

Built ca. 1910 according to the King County Assessor, this 1.5 story Classical Revival style house features a concrete foundation supporting the platform structure. Wood clapboards and coursed wood shingles clad the building. The building features a front gable roof with bargeboards, brackets, and eave returns. A partial-width gabled front porch is supported by square posts on a low porch wall. Windows are vinyl.

Cultural Data

The 1910 Census listed Fred Dustin as the owner and occupant of the house. Fred worked as a plasterer for a house. The 1930 and 1940 census records listed D. Laird Cameron as the renter of the house. They were born in Canada and immigrated in 1927. They worked as a clerk for a bank.

4715 DENSMORE AVE N

Historic name: Hansen, Year Built: ca. 1910 Status: Contributing

William, House

Secondary building: None Style: Craftsman Architect/Builder: Unknown/Unknown

Parcel: 4083801805 Plat: LAKE UNION 2ND ADD,

block 12 lots 1-2-3-4

Description

Built ca. 1910 according to the King County Assessor, this 1.5 story Classical Revival style house features a concrete foundation supporting the platform structure. Wood clapboards and coursed wood shingles clad the building. The building features a front gable roof with bargeboards, brackets, and eave returns. A partial-width gabled front porch is supported by square posts on a low porch wall. Windows are wood, a mix of 1:1 sash and fixed.

Cultural Data

The 1910 and 1920 census records listed William G. Hansen as the owner and occupant of the house and employed as a salesman and later a broker for steel goods. The 1930 and 1940 census records listed Opal Gregory as the owner and occupant of the house. Opal worked as a hair dresser for a beauty parlor and later an office worker at a public library.

OMB No. 1024-0018

Name of Property County and State

4717 DENSMORE AVE N

Historic name: Unknown Year Built: ca. 1910 Status: Non Contributing

Secondary building: None Style: Craftsman Architect/Builder: Unknown/Unknown

Parcel: 4083801810 Plat: LAKE UNION 2ND ADD,

block 12 lots 1-2-3-4

Description

Built ca. 1910 according to the King County Assessor, this 1.5 story Craftsman house was built as a single family building but remodeled as a rooming house in 1968. Wood clapboards and coursed wood shingles clad the building. The building features a cross gable roof. A partial-width gabled front porch is supported by square posts on a low porch wall. Windows are vinyl.

Cultural Data

The 1930 Census listed Peter Tocco as renter of the house. Peter was born in Italy and immigrated in 1910. Peter worked as a shipping clerk for wholesale house. The 1940 Census listed Rene Weiss as the owner and occupant of the house. Rene worked as a dentist with their own practice.

4901 DENSMORE AVE N

Historic name: Unknown Year Built: ca. 1976 Status: Non Contributing Secondary building: None Style: No Style Architect/Builder:

econdary building: None Style: No Style Architect/Builder:
Unknown/Unknown

Parcel: 4083800620 Plat: LAKE UNION 2ND ADD,

block 4 lots 23-24

Description

Built ca. 1976 according to the King County Assessor, this 1.5 story multifamily building features a concrete foundation supporting the platform structure. Aluminum clads the building. The building features a side gable roof. Windows are aluminum.

Cultural Data

This building was constructed outside of the period of significance for the historic district.

4907 DENSMORE AVE N

Historic name: Unknown Year Built: ca. 1960 Status: Non Contributing Secondary building: None Style: No Style Architect/Builder:

Unknown/Unknown

Parcel: 4083800621 Plat: LAKE UNION 2ND ADD,

block 4 lots 23-24

Description

Built ca. 1960 according to the King County Assessor, this 1 story house features a concrete foundation supporting the platform structure. Horizontal board clads the building. The building features a front gable roof. Windows are aluminum.

Cultural Data

This building was constructed outside of the period of significance for the historic district.

EASTERN AVENUE N

4505 EASTERN AVE N

Historic name: Unknown
Secondary building: None
Style: Craftsman

Year Built: ca. 1906
Status: Contributing
Architect/Builder:
Unknown/Unknown

Parcel: 510001305 Plat: BALTIMORE THE ADD,

block 9 lots 12-13

OMB No. 1024-0018

Name of Property County and State

Description

Built ca. 1906 according to the King County Assessor, this 1.5 story Craftsman style house was constructed as a single family house but converted to a multi-family dwelling. Horizontal board clads the building. The building features a front gable roof with brackets. Windows are wood.

Cultural Data

The 1910 Census listed Samuel J. McDonald the renter of the house. Samuel worked as a salesman for a haberdashery. The 1920 and 1930 census records listed Fred Ayers the owner and occupant of the house. Fred was born in England and immigrated in 1892. The household head worked as a planer for a saw mill and later a cabinet maker for a cabinet works. The 1940 Census listed Anton Roterman as the renter of the house. Anton worked as an ingredient clerk at a cake company.

4508 EASTERN AVE N

Historic name: McCanne, Year Built: ca. 1925 Status: Non Contributing

Leslie, House

Secondary building: None Style: Colonial Revival Architect/Builder:

Unknown/Burroughs Realty

Parcel: 510001605 Plat: BALTIMORE THE ADD,

block 10 lots 12-13

Description

Built ca. 1925 according to the King County Assessor, this 1 story Colonial Revival style bungalow features a concrete foundation supporting the platform structure. Asbestos shingles clad the building. The building features a clipped side gable roof with eave returns. A porch hood shelters the front entrance. Windows are wood. A basement-level garage is present on the main elevation.

Cultural Data

The 1930 Census listed Leslie McCanne as the owner and occupant of the house. Leslie worked as a floorman for a department store. The 1940 Census listed Esther McGinnis as the owner and occupant of the house. Esther was born in Sweden.

4509 EASTERN AVE N

Historic name: Unknown
Secondary building: None
Style: No Style
Style: No Style
Status: Non Contributing
Architect/Builder:
Unknown/Unknown

Parcel: 510001290 Plat: BALTIMORE THE ADD,

block 9 lots 9-10-11

Description

Built ca. 1974 according to the King County Assessor, this 2-story multifamily building features a concrete foundation supporting the platform structure. Stucco clads the building. The building features a flat roof. Windows are vinyl. A three-car basement-level garage is present on the main elevation.

Cultural Data

This building was constructed outside of the period of significance for the historic district.

4510 EASTERN AVE N

Historic name: Unknown Year Built: ca. 1915 Status: Non Contributing

Secondary building: None Style: Craftsman Architect/Builder: Unknown/Unknown

Parcel: 510001580 Plat: BALTIMORE THE ADD,

block 10 lots 10-11-12

Description

Built ca. 1915 according to the King County Assessor, this 2-story, house features a unknown foundation supporting the

OMB No. 1024-0018

WALLINGFORD-MERIDIAN STREETCAR HISTORIC DISTRICT

Name of Property

KING COUNTY, WA

OMB No. 1024-0018

County and State

platform structure. Cement fiber boards, horizontal and panels with half-timbering, clad the building. The building features a cross gable roof. Windows are vinyl. This house has been extensively remodeled with all new materials.

Cultural Data

The 1920 Census listed Eber Knapp as the owner and occupant of the house. Eber worked as a printer for a newspaper. The 1940 Census listed Paul Donaldson as the owner and occupant of the house. Paul worked as a broker at a real estate company.

4514 EASTERN AVE N

Historic name: Unknown Year Built: ca. 1909 Status: Contributing Secondary building: None Style: Craftsman Architect/Builder: Unknown/Unknown

Parcel: 510001560 Plat: BALTIMORE THE ADD,

block 10 lots 9-10

Description

Built ca. 1909 according to the King County Assessor, this 1.5 story Craftsman style house features a concrete foundation supporting the platform structure. Shingles clads the building. The building features a side gable roof with a large shed roof dormer with an integrated partial-width second story porch. A shed roof porch is supported by wood pillars on a low porch wall. Windows are wood.

Cultural Data

The 1920, 1930, and 1940 census records listed Frank A. Heath as the owner and occupant of the house. Frank worked as a minister of a Presbyterian church, but worked as a newspaper man at a public library by 1940.

4515 EASTERN AVE N

Historic name: Unknown
Secondary building: None
Style: Classical Revival
Status: Contributing
Architect/Builder:
Unknown/Unknown

Parcel: 510001280 Plat: BALTIMORE THE ADD,

block 9 lots 8-9

Description

Built ca. 1910 according to the King County Assessor, this 2-story Classical Revival style foursquare house features a unknown foundation supporting the platform structure. Vinyl clads the building. The building features a hip roof with broad eaves. A hipped roof dormer is present on the main elevation. A full-width hipped porch is supported by wood pillars. Windows are vinyl sash.

Cultural Data

The 1910 Census listed William H. Weston as the renter of the house. William worked as a janitor for a business block. The 1920 Census listed William the owner and occupant of the house. At that time, William worked as an engineer for a elks club. The 1940 Census listed Winifred Short as the renter of the house. Winnifred worked as a maid at a hotel.

4520 EASTERN AVE N

Historic name: Unknown
Secondary building: None
Style: No Style
Style: No Style
Architect/Builder:
Unknown/Unknown

Parcel: 510001525 Plat: BALTIMORE THE ADD,

block 10 lots 7-8-9

Description

Built ca. 1909 according to the King County Assessor, this 2-story, house features a unknown foundation supporting the platform structure. Asbestos shingles clads the building. The building features a front gable roof with bargeboards. A partial-width gabled porch shelters the main elevation. Windows are multi-lite single hung sash.

Name of Property County and State

KING COUNTY, WA

OMB No. 1024-0018

Cultural Data

The 1910 Census listed Orison Dickinson as the the owner and occupant of the house. Orison worked as an architect for a building company. The 1930 Census listed Lloyd Wiley as the renter of the house. Lloyd worked as a painter. The 1940 Census listed Swight Framer as the renter of the house. They worked as a traveling salesman for barber supplies.

4521 EASTERN AVE N

Historic name: Unknown Secondary building: Non

Contributing

Parcel: 510001270

Year Built: ca. 1910 Style: Classical Revival

Plat: BALTIMORE THE ADD,

block 9 lots 6-7

Status: Non Contributing

Architect/Builder: Unknown/Unknown

Description

Built ca. 1910 according to the King County Assessor, this 1.5 story Classical Revival style house features a unknown foundation supporting the platform structure. Cement fiber board clads the building. The building features a side gable roof with a hipped dormer clad in coursed wood shingles. Windows are wood clad replacements.

Cultural Data

The 1910 Census listed Robert H. Mills as the renter of the house. Robert was born in Canada and worked as a lumber man for a own office. The 1920 Census listed Edwin P. Frick as the owner and occupant of the house. Edwin worked as a traveling salesman for a gloves company. The 1930 Census listed Louis Murdock as the owner and occupant of the house. Louis worked as an independent photographer. The 1940 Census listed Victor Bush as the owner and occupant of the house. Victor worked as a foreman for an electrical company.

4522 EASTERN AVE N

Historic name: Unknown Secondary building: Non

Contributing

Parcel: 510001510

Year Built: ca. 1909 Style: Classical Revival

Plat: BALTIMORE THE ADD,

block 10 lots 6-7

Status: Contributing Architect/Builder: Unknown/Unknown

Description

Built ca. 1909 according to the King County Assessor, this 2-story Classical Revival style house features a stone foundation supporting the platform structure. Coursed wood shingles clad the building. The building features a front gable roof with brackets. A full-width shed roof shelters the front entrance. Windows are primarily 1:1 wood sash.

Cultural Data

The 1920 Census listed Harry H. Wilson as the owner and occupant of the house. Harry worked as a contractor in plastering. The 1930 Census listed Edgar Long the renter of the house. Edgar worked as a mortar mixer for a building company. The 1940 Census listed John Chamberlin as the renter of the house. John worked as an inspector at an airplane factory.

4525 EASTERN AVE N

Historic name: Unknown Secondary building: None

Year Built: ca. 1906 Style: Classical Revival Status: Contributing Architect/Builder: Unknown/Unknown

Parcel: 510001255 Plat: BALTIMORE THE ADD,

block 9 lots 4-5-6

Description

Built ca. 1906 according to the King County Assessor, this 2-story Classical Revival style house features a unknown foundation supporting the platform structure. Horizontal board clads the building. The building features a hip roof with broad eaves and rafter tails. A full-width hipped porch has wood pillars. Windows are 1:1 wood sash. A basement-level garage is present on the main elevation.

Name of Property County and State

Cultural Data

The 1930 Census listed Charles Harding the renter of the house. Charles was born in Canada and immigrated in 1909. Charles worked as a dentist with their own practice. The 1940 Census listed John Gustafson as the owner and occupant of the house. John worked as a traveling salesman for a wholesale dresses company.

4526 EASTERN AVE N

Historic name: Unknown Year Built: ca. 1908 Status: Non Contributing

Secondary building: None Style: Classical Revival Architect/Builder: Unknown/Unknown

Parcel: 510001480 Plat: BALTIMORE THE ADD,

block 10 lots 4-5

Description

Built ca. 1908 according to the King County Assessor, this 1 story Classical Revival style bungalow features a unknown foundation supporting the platform structure. T1-11 sheeting clads the building. The building features a pyramidal hip roof. Windows are aluminum. A partial-width large hipped porch is partially enclosed.

Cultural Data

The 1910 Census listed Victor Place as the owner and occupant of the house. Victor worked as a lawyer for a law office. The 1920 Census listed William H. R. Cleary as the owner and occupant of the house. William worked as an agent for an insurance company. The 1930 Census listed William Dodds as the renter of the house. William was born in Canada and immigrated in 1922. William worked as a salesman for a stocks and bonds. The 1940 Census listed Marie Smith as the renter of the house. Marie was born in Germany and worked as an inspector in the dry cleaning industry.

4528 EASTERN AVE N

Historic name: Unknown Year Built: ca. 1910 Status: Contributing Secondary building: None Style: Craftsman Architect/Builder: Unknown/Unknown

Parcel: 510001465 Plat: BALTIMORE THE ADD,

block 10 lots 2-4

Description

Built ca. 1910 according to the King County Assessor, this 1.5 story Craftsman style house features a concrete foundation supporting the platform structure. Wood lap siding and coursed wood shingles clad the building. The building features a side gable roof with bargeboards and brackets. A large shed roof dormer is present on the main elevation. A partial-width hipped porch is supported by wood posts on piers. Windows are vinyl in the original openings.

Cultural Data

The 1920 Census listed Dr. Charles A. Lane as the renter of the house. Charles worked as a physician for a general practice. The 1930 Census listed Roy Welshous the renter of the house. Roy worked as a salesman for a hardware store. The 1940 Census listed Anton Millenberger as the renter of the house. Anton was born in Germany.

4529 EASTERN AVE N

Historic name: Fournier, Year Built: ca. 1918 Status: Contributing William and Lulu, House

Secondary building: None Style: Classical Revival Architect/Builder:

Unknown/Henry B. Williams

Parcel: 510001245 Plat: BALTIMORE THE ADD,

block 9 lots 3-4

Description

Built ca. 1918 according to the King County Assessor, this 1 story Classical Revival style bungalow features a concrete foundation supporting the platform structure. Shingles clads the building. The building features a cross hipped roof with boxed eaves. A partial-width recessed porch is present. Windows are wood or compatible replacements.

OMB No. 1024-0018

Name of Property

KING COUNTY, WA

OMB No. 1024-0018

County and State

Cultural Data

The 1920 and 1930 Census listed William Fornier as the owner and occupant of the house. William worked as an instructor then operator for street cars. The 1940 Census listed Lulu Fournier as the owner and occupant of the house.

4533 EASTERN AVE N

Historic name: Unknown Secondary building: Non

Contributing

Parcel: 510001230

Year Built: ca. 1906 **Style: Classical Revival**

Plat: BALTIMORE THE ADD, block 9 lots 1-2-3

Status: Contributing Architect/Builder: Unknown/Unknown

Description

Built ca. 1906 according to the King County Assessor, this 1.5 story Classical Revival style house was built as a single family house and converted to a multi-family dwelling. The house features a stone foundation supporting the platform structure. Wood clapboards clad the building. The building features a pyramidal hip roof with broad eaves and rafter tails. One large hipped roof wall dormers projects from each slope of the roof, for a total of four dormers. A partial-width hipped porch has square wood pillars on a low porch wall. Windows are wood, mostly 1:1 sash with some decorative upper sashes. A detached garage is present at the rear of the parcel.

Cultural Data

The 1910 Census listed Benjamin Worcester as the owner and occupant of the house. Benjamin worked as a carpenter for a house. The 1920 Census listed Alfred Gore, a restaurant owner, and family as renters of the house. 1920 Census also listed Carl Lutze, a baker, as a renter of the house. Carl was born in Germany and immigrated in 1900. The 1930 Census listed Chester Parke as the renter of the house. Chester worked as a salesman for a grocery store. The 1940 Census listed Mary Schmutz as the owner and occupant of the house.

4536 EASTERN AVE N

Historic name: Bain, John and Year Built: ca. 1923

Ann, House

Secondary building: Non

Contributing

Parcel: 510001450

Style: Craftsman

Plat: NA, block lots

Status: Contributing

Architect/Builder: Unknown/Unknown

Status: Contributing

Unknown/Unknown

Architect/Builder:

Description

Built ca. 1923 according to the King County Assessor, this 1.5 story Craftsman style house was built as a single-family house but converted to a multi-family dwelling. Wood lap siding and coursed wood shingles clad the building. The building features a side gable roof withbroad eaves, bargeboards, and brackets. A gabled dormer is present on the main elevation. A full-width recessed porch has clustered wood posts on brick piers. Windows are 1:1 vinyl sash in the original openings.

Cultural Data

The 1930 Census listed John Bain the owner and occupant of the house. John was born in Scotland and immigrated in 1902. John worked as a steam engineer for a public school. The 1940 Census then listed Ann Bain as the owner and occupant of the house.

4604 EASTERN AVE N

Historic name: Unknown Secondary building: Non

Contributing

Parcel: 510000075

Year Built: ca. 1906 Style: Arts and Crafts

Plat: BALTIMORE THE ADD.

block 1 lots 6-7-8

Description

Built ca. 1906 according to the King County Assessor, this 2-story Arts and Crafts style house features a concrete foundation supporting the platform structure. Horizontal board clads the building. The building features a front gable roof

WALLINGFORD-MERIDIAN STREETCAR HISTORIC DISTRICT

Name of Property

KING COUNTY, WA

OMB No. 1024-0018

County and State

with bargeboards and paired wood corbels. A gabled porch hood is carried on corbels. Windows are multi-lite over one sash, often paired or in trios.

Cultural Data

The 1920 Census listed Walter P. Osburn as the owner and occupant of the house. Walter worked as a broker for a merchandise. The 1930 and 1940 census records listed Edgar Gottswchamer as the owner and occupant of the house. Edgar worked as a lumber buyer for a car building company and later an assistant agent at a railroad manufacturing company.

4608 EASTERN AVE N

Historic name: Unknown Secondary building: None

Year Built: ca. 1906 Style: Dutch Colonial Revival Status: Contributing Architect/Builder: Unknown/Unknown

Parcel: 510000050

Plat: BALTIMORE THE ADD,

block 1 lots 5-6

Description

Built ca. 1906 according to the King County Assessor, this 1.5 story Dutch Colonial Revival style house features a unknown foundation supporting the platform structure. Shingles clad the building. The building features a gambrel roof with boxed eaves and decorative bargeboards. A gabled porch with a curved ceiling and wood pillars shelters the front entrance. Windows are vinyl.

Cultural Data

The 1920 Census listed Eliann Gurldyon as the owner and occupant of the house. Eliann worked as a housekeeper of a private house. The 1930 and 1940 census records listed Harry Martin the owner and occupant of the house. Harry worked as a reporter for a county court house.

4611 EASTERN AVE N

Historic name: Unknown Secondary building: None

Year Built: ca. 1910 Style: Craftsman Status: Contributing Architect/Builder: Unknown/Unknown

Parcel: 510000115

Plat: BALTIMORE THE ADD,

block 2 lots 1 TO 5

Description

Built ca. 1910 according to the King County Assessor, this 2.5 story Craftsman style house features a unknown foundation supporting the platform structure. Wood clapboards and coursed wood shingles clad the building. The building features a front gable roof with bargeboards and brackets. A shed roof porch shelters the front entrance. Windows are wood.

Cultural Data

The 1930 and 1940 census records listed John Margraf as the owner and occupant of the house. John worked as a switch foreman for a railroad and as a yard man for Northern Pacific Railroad.

4612 EASTERN AVE N

Historic name: Unknown Secondary building: None

Year Built: ca. 1906 Style: Craftsman Status: Contributing Architect/Builder: Unknown/Unknown

Parcel: 510000015

Plat: BALTIMORE THE ADD,

block 1 lots 3-4-5

Description

Built ca. 1906 according to the King County Assessor, this 2-story Craftsman style house features a unknown foundation supporting the platform structure. Coursed wood shingles clad the building. The building features a front gable roof with broad overhangs, brackets, and bargeboards. A decorative bargeboard piece is present in the gable end. A partial-width recessed porch is present on the main elevation. Windows are wood multi-lite sash.

Name of Property County and State

Cultural Data

The 1920 Census listed Andrew Knutson as the renter of the house. Andrew worked as a manager for hotel. The 1920 Census listed William R. Carroll the owner and occupant of the house. William worked as a hotel keeper. The 1930 Census listed Andrew Knutson as the owner and occupant of the house. Andrew worked as a night clerk for a hotel. The 1940 Census listed Roy Allbee as the renter of the house. Roy worked as a laborer for a lumber company.

C

Historic name: Sonne, Year Built: ca. 1906 Status: Contributing

William, House

Secondary building: None Style: Craftsman Architect/Builder: Unknown/Unknown

Parcel: 510000010 Plat: BALTIMORE THE ADD,

block 1 lots 1-2-3

Description

Built ca. 1906 according to the King County Assessor, this 1.5 story Craftsman style house features a concrete block foundation supporting the platform structure. Wood clapboards and cedar shingles clad the building. The building features a side gable roof with bargeboards.

Cultural Data

The 1910, 1920, 1930, and 1940 census records listed William Sonne as the owner and occupant of the house. William was born in Canada and immigrated in 1896. William worked as a manufacturer's agent for a groceries and later a traveling salesman.

4624 EASTERN AVE N

Historic name: Unknown Year Built: ca. 1906 Status: Contributing
Secondary building: None Style: Craftsman Architect/Builder:
Unknown/E.C. Gilliland

Parcel: 7834800160 Plat: SMITHS UNIVERSITY

ADD, block 1 lots 15-16

Description

Built ca. 1906 according to the King County Assessor, this 1.5 story Craftsman style house features a concrete foundation supporting the platform structure. Stucco with half-timbering clads the building. The building features a front gable roof with brackets. A gabled porch is supported by wood pillars. Windows are 1:1 wood sash. A gabled corner bay windows is present on the main elevation.

Cultural Data

The 1910 Census listed Wayne D. Ludwick as the owner and occupant of the house. Wayne worked as a mining engineer for a steel company. The 1920 Census listed Glen Dunbar as the owner and occupant of the house. Glen worked as an electrical engineer for a street railway. The 1940 Census listed Elmer Barrett as the renter of the house.

4625 EASTERN AVE N

Historic name: Bittman, Henry Year Built: ca. 1916 Status: Contributing

and Jessie, House

Parcel: 7834800240

Secondary building: Style: Tudor Revival Architect/Builder: Henry

Contributing

Bittman/Unknown Plat: SMITHS UNIVERSITY

ADD, block 2 lots 13-14-15

Description

Built ca. 1916 according to the King County Assessor, this 1.5 story Tudor Revival style house features a concrete foundation supporting the platform structure. The building is clad in brick with stucco and half-timbering details on the upper story and dormers. The building features a cross gable roof with numerous dormers. Windows are original leaded glass wood sash.

OMB No. 1024-0018

Name of Property County and State

Cultural Data

The 1920 and 1940 census records listed Henry and Jessie Bittman as the owners and occupants of the house. Henry worked as a structural engineer and later an architect and structural engineer with his own practice. This residence was his own design. Henry was a prominent architect and engineer in Seattle and designed many high quality prominent buildings in the city.

4626 EASTERN AVE N

Historic name: Unknown Secondary building: Non

Contributing

Parcel: 7834800150

Style: No Style

Year Built: ca. 1913

Plat: SMITHS UNIVERSITY ADD, block 1 lots 14

Description

Built ca. 1913 according to the King County Assessor, this 2-story, house features a concrete foundation supporting the platform structure. Shingles and contemporary board and batten clad the building. The building features a front gable roof. Windows are wood clad replacement windows. The house has been extensively altered and has a large 2nd story addition.

Cultural Data

The 1920 Census listed Peter Linford as the renter of the house. The 1930 and 1940 census records listed Herman Witte as the owner and occupant of the house. Herman worked as a structural engineer for city (bridges).

4630 EASTERN AVE N

Historic name: Unknown Secondary building: None

Style: Craftsman

Year Built: ca. 1909

Status: Contributing Architect/Builder: Unknown/Arthur B. Corsier

Status: Non Contributing

Unknown/A.B. Corsier

Architect/Builder:

Parcel: 7834800140 Plat: SMITHS UNIVERSITY

ADD, block 1 lots 13

Description

Built ca. 1909 according to the King County Assessor, this 1.5 story Craftsman style house features a concrete foundation supporting the platform structure. Coursed wood shingles clad the building. The building features a front gable roof with brackets. Windows are wood. A partial-width gabled porch is present on the main elevation.

Cultural Data

The 1910 Census listed Arthur B. Crozier as the owner and occupant of the house. Arthur worked as a real estate for a real estate office. The 1920 Census listed Warren Nahm as the owner and occupant of the house. Warren worked as a mechanic for an auto truck company. The 1930 Census listed Harry Peterson as the owner and occupant of the house. Harry worked as an electrician for a Seattle City Light. The 1940 Census listed Cyril Hanson as the owner and occupant of the house. Cyril worked as a railroad oiler at a railroad round house.

4635 EASTERN AVE N

Historic name: Unknown Secondary building: None Year Built: ca. 1912 **Style: Craftsman**

Status: Contributing Architect/Builder: Unknown/W. Sheer

Plat: SMITHS UNIVERSITY Parcel: 7834800230 ADD, block 2 lots 12

Description

Built ca. 1912 according to the King County Assessor, this 1.5 story Craftsman style house features a unknown foundation supporting the platform structure. Wood clapboards and coursed wood shingles the building. The building features a front gable roof with bargeboards and brackets. A partial-width gabled porch is supported by wood pillars. Windows are wood.

OMB No. 1024-0018

Name of Property County and State

Cultural Data

The 1920 Census listed James Greig as the owner and occupant of the house. James worked as an importer for a manufactured goods. The 1940 Census listed Frank Hunt as the owner and occupant of the house.

4636 EASTERN AVE N

Historic name: Unknown Year Built: ca. 1912 Status: Non Contributing

Secondary building: None Style: Craftsman Architect/Builder: Unknown/Unknown

Parcel: 7834800130 Plat: SMITHS UNIVERSITY

ADD, block 1 lots 12

Description

Built ca. 1912 according to the King County Assessor, this 2-story Craftsman style house features a concrete foundation supporting the platform structure. Fiber cement board clads building. The building features a front gable roof. Windows are vinyl in the original openings A partial-width porch is supported by wood pillars. A basement-level garage is present on the main elevation.

Cultural Data

The 1920 Census listed Howard M. Finch as the owner and occupant of the house. Howard worked as a foreman in a shipyard. The 1930 and 1940 census records listed Arbo Whitfield as the owner and occupant of the house. Arbo worked as a laborer for a Seattle City Light.

4638 EASTERN AVE N

Historic name: Unknown Year Built: ca. 1912 Status: Non Contributing

Secondary building: None Style: No Style Architect/Builder: Unknown/Sancor

Construction

Parcel: 7834800115 Plat: SMITHS UNIVERSITY

ADD, block 1 lots 11

Cultural Data

Arthur Junkerman was listed at the address in 1913; he worked as a stenographer for Chicago, Milwaukee, and St. Paul Railway. Other occupants were not found in census research.

Description

Built ca. 1912 according to the King County Assessor, this 2.5 story, house features an unknown foundation type supporting the platform structure. Cement fiber board clads the building. The building features a front gable roof. Windows are vinyl.

Alterations include extensive plan, moderate cladding, and extensive window changes.

4639 EASTERN AVE N

Historic name: Unknown Year Built: ca. 1915 Status: Contributing Secondary building: None Style: Craftsman Architect/Builder: Unknown/D.A. Miller

Parcel: 7834800225 Plat: SMITHS UNIVERSITY

ADD, block 2 lots 11

Description

Built ca. 1915 according to the King County Assessor, this 1 story Craftsman style bungalow features a unknown foundation supporting the platform structure. Coursed wood shingles clad the building. The building features a front gable roof and bargeboards and brackets. Windows are wood. A partial-width gabled porch with wood pillars and brick piers.

Cultural Data

The 1920 Census listed Clarence Newman as the owner and occupant of the house. Clarence worked as a traveling salesman for textile. The 1930 Census listed Thomas Moore as the owner and occupant of the house. Thomas was born

OMB No. 1024-0018

WALLINGFORD-MERIDIAN STREETCAR HISTORIC DISTRICT

Name of Property

KING COUNTY, WA

OMB No. 1024-0018

County and State

in Canada and immigrated in 1880. The 1940 Census listed Claude Tucker as the owner and occupant of the house. Claude worked as a team engineer at a hotel.

4642 EASTERN AVE N

Historic name: Unknown Year Bu Secondary building: None Style: C

Year Built: ca. 1912 Style: Classical Revival Status: Contributing Architect/Builder: Unknown/E.C. Hayden

Parcel: 7834800105

Plat: SMITHS UNIVERSITY ADD, block 1 lots 10-11

Description

Built ca. 1912 according to the King County Assessor, this 1 story Classical Revival style bungalow features a concrete foundation supporting the platform structure. Wood clapboards clad the building. The building features a hip roof. A partial-width recessed porch is supported by classical columns. Windows are wood.

Cultural Data

The 1920 Census listed John W. Edgecourt as the renter of the house. John worked as a manager for a lumber company. The 1930 Census listed John Heck as the owner and occupant of the house. John worked as a machinist for a machine shop contractor. The 1940 Census listed George Poencet the owner and occupant of the house. George worked as an elevator operator at a bank building.

4643 EASTERN AVE N

Historic name: Unknown Secondary building: None

Year Built: ca. 1910 Style: Classical Revival Status: Contributing Architect/Builder: Unknown/Unknown

Parcel: 7834800220

Plat: SMITHS UNIVERSITY ADD, block 2 lots 10

Description

Built ca. 1910 according to the King County Assessor, this 1.5 story Classical Revival style bungalow features an unknown foundation type supporting the platform structure. Wood clapboards clad the building. The building features a hip roof with broad eaves and a hipped roof dormer. Windows are wood.

Cultural Data

The 1910 Census listed Hans P. Jensen as the renter of the house. Hans was born in Denmark and immigrated in 1891. Hans worked as a tailor for his a own shop. The 1920 Census listed Emeline Prescott as the owner and occupant of the house. The 1930 Census listed Elmer Harthrong as the owner and occupant of the house. Elmer worked as a salesman for a fountain supplies. The 1940 Census listed Floyd Nelson as the renter of the house. Floyd worked as a joiner for a navy yard.

4646 EASTERN AVE N

Historic name: Unknown Secondary building:

Contributing

Parcel: 7834800095

Year Built: ca. 1910 Style: Classical Revival Status: Contributing Architect/Builder: Unknown/Unknown

Plat: SMITHS UNIVERSITY

ADD, block 1 lots 9

Description

Built ca. 1910 based on Census data, this 1 story Classical Revival style bungalow was constructed as a single family house and converted to a multi-family dwelling. Coursed wood shingles clad the building. The building features a hip roof with broad eaves. A shed roof porch shelters the front door. Windows are wood.

Cultural Data

The 1910 and 1920 census records listed Almer C. Smith the owner and occupant of the house. Almer worked as a bookkeeper for a county auditor and later an auto freight owner. The 1940 Census listed John Buckles as the renter of the house. John worked as a livestock cost auditor for a meat packing company.

Name of Property County and State

4647 EASTERN AVE N

Historic name: Unknown Year Built: ca. 1913 Status: Contributing Secondary building: None Style: Craftsman Architect/Builder: Unknown/Unknown

Parcel: 7834800215 Plat: SMITHS UNIVERSITY

ADD, block 2 lots 9

Description

Built ca. 1913 according to the King County Assessor, this 1.5 story Craftsman style house features a unknown foundation supporting the platform structure. Coursed wood shingles clad the building. The building features a side gable roof with bargeboards, rafter tails, and a gabled dormer. Windows are wood. A partial-width recessed porch is supported by a battered brick pier.

Cultural Data

The 1920, 1930, and 1940 census records listed Henry B. Williams as the owner and occupant of the house. Henry was born in Canada and immigrated in 1890. Henry worked as a carpenter for the school board.

4648 EASTERN AVE N

Historic name: Unknown Year Built: ca. 1906 Status: Contributing
Secondary building: Style: Craftsman Architect/Builder:
Contributing Unknown/Unknown

Parcel: 7834800090 Plat: SMITHS UNIVERSITY

ADD, block 1 lots 8

Description

Built ca. 1906 according to the King County Assessor, this 1.5 story Craftsman style house features a concrete foundation supporting the platform structure. Wood shingles clad the building. The building features a front gable roof with bargeboards and brackets. Windows are vinyl. A partial-width gabled porch shelters the front entrance.

Cultural Data

The 1920 Census listed Randolph Pearson as the owner and occupant of the house. Randolph was born in Canada and immigrated in 1906. Randolph worked as a boat maker in a shipyard. The 1930 Census listed William Mickey as the owner and occupant of the house. William worked as a traffic manager at a wholesale drug company. The 1940 Census listed Robert Smith as the renter of the house. Robert worked as a civil engineer for an oil company.

4649 EASTERN AVE N

Historic name: Unknown Year Built: ca. 1916 Status: Contributing Secondary building: None Style: Craftsman Architect/Builder: Unknown/Unknown

Parcel: 7834800210 Plat: SMITHS UNIVERSITY

ADD, block 2 lots 8

Description

Built ca. 1916 according to the King County Assessor, this 1 story Craftsman style bungalow features a unknown foundation supporting the platform structure. Horizontal boards and wood shingles clad the building. The building features a side gable roof with brackets. A partial-width gabled porch has pierced bargeboards. Windows are wood.

Cultural Data

The 1940 Census listed Albert Gillion as the owner and occupant of the house. Albert worked as a cigar clerk at a retail store.

4655 EASTERN AVE N

Historic name: Unknown Secondary building: Contributing

Year Built: ca. 1915 Style: Craftsman Status: Contributing Architect/Builder: Unknown/Unknown OMB No. 1024-0018

KING COUNTY, WA Name of Property County and State

Parcel: 7834800205 Plat: SMITHS UNIVERSITY

ADD, block 2 lots 7

Description

Built ca. 1915 according to the King County Assessor, this 1.5 story Craftsman style house features a unknown foundation supporting the platform structure. Coursed wood shingles clad the building. The building features a front gable roof with bargeboards and brackets. Windows are wood. A full-width recessed porch is supported by wood pillars on a low porch wall. A decorative band runs above the porch.

Cultural Data

The 1920 Census listed Henry Wright as the owner and occupant of the house. Henry worked as a salesman for tobacco. The 1930 Census listed Wilbert Fuller as the owner and occupant of the house. Wilbert worked as an interior decorator with their own shop. The 1940 Census listed Frank Fox as the renter of the house. Frank worked as a project superintendent at a CCC camp.

4656 EASTERN AVE N

Historic name: Unknown Year Built: ca. 1924 **Status: Contributing** Secondary building: None Style: Craftsman Architect/Builder: Unknown/Unknown

Parcel: 7834800070 **Plat: SMITHS UNIVERSITY**

ADD, block 1 lots 7

Description

Built ca. 1924 according to the King County Assessor, this 1.5 story Craftsman style house features a concrete foundation supporting the platform structure. Shingles clad the building. The building features a clipped side gable roof with bargeboards and brackets. A clipped gable dormer is present on the main elevation. A clipped gable porch is supported by wood pillars on brick piers. Windows are wood. A basement-level garage is present on the main elevation.

Cultural Data

The 1930 Census listed William Cartwright as the owner and occupant of the house. William was born in Canada and immigrated in 1914. William worked as a building contractor for a homes.

4658 EASTERN AVE N

Historic name: Unknown Year Built: ca. 1924 Status: Non Contributing Architect/Builder: Secondary building: None **Style: Craftsman** Unknown/Unknown

Parcel: 7834800069 Plat: SMITHS UNIVERSITY

ADD, block 1 lots 6

Description

Built ca. 1924 according to the King County Assessor, this 1.5 story Craftsman style house features a concrete foundation supporting the platform structure. Horizontal board clads the building. The building features a cross gable roof. Windows are vinyl. A basement-level garage is present on the main elevation. The house has been extensively altered.

Cultural Data

Description

No occupancy information was found in census research.

4659 EASTERN AVE N

Historic name: Unknown Secondary building: Non

Contributing Parcel: 7834800200 Year Built: ca. 2003 Style: No Style

Status: Non Contributing Architect/Builder: Unknown/Unknown

Plat: SMITHS UNIVERSITY

ADD, block 2 lots 6

Built ca. 2003 according to the King County Assessor, this 2-story house features a concrete foundation supporting the

OMB No. 1024-0018

WALLINGFORD-MERIDIAN STREETCAR HISTORIC DISTRICT

Name of Property County and State

platform structure. Cement fiber board clads the building. The building features a pyramidal hip roof. Windows are vinyl.

This building was constructed outside of the period of significance for the historic district.

4663 EASTERN AVE N

Historic name: Unknown Secondary building:

Contributing

Parcel: 7834800195

Year Built: ca. 1916 Style: Craftsman

Plat: SMITHS UNIVERSITY

ADD, block 2 lots 5

Description

Built ca. 1916 according to the King County Assessor, this 1.5 story Craftsman style house features a unknown foundation supporting the platform structure. Wood lap siding clads the building. The building features a front gable roof with bargeboards and exposed purlins. A partial-width gabled porch has stucco-clad pillars. Windows are wood multi-lite over one sash.

Cultural Data

The 1920 Census listed Anna Hollenbeck as the owner and occupant of the house. Anna worked as a manager for a cafeteria. The 1930 Census listed Alvin Marchand as the owner and occupant of the house. Alvin worked as an inventor. The 1940 Census listed Alexis Marehund the owner and occupant of the house.

4664 EASTERN AVE N

Historic name: Unknown Secondary building: Non

Contributing

Parcel: 7834800055

Year Built: ca. 1920 Style: Craftsman

Plat: SMITHS UNIVERSITY

ADD, block 1 lots 5

Description

Built ca. 1920 according to the King County Assessor, this 1.5 story Craftsman style house features a concrete foundation supporting the platform structure. Coursed wood shingles clads the building. The building features a side gable roof with bargeboards and brackets. A partial-width gabled roof is present. Windows are wood.

Cultural Data

The 1930 Census listed Gilbert Nevengil as the renter of the house. Gilbert worked as an abstractor for an insurance office. The 1940 Census listed Ernest Arterbern as the owner and occupant of the house. Ernest worked as a chief yeoman for the U.S. Navy.

4667 EASTERN AVE N

Historic name: Erickson,

Ella/Ellen. House

Secondary building: None

Year Built: ca. 1914

Style: Craftsman

Status: Contributing

Architect/Builder: Unknown/Unknown

Parcel: 7834800190 Plat: SMITHS UNIVERSITY

ADD, block 2 lots 4

Description

Built ca. 1914 according to the King County Assessor, this 1.5 story Craftsman style house features a unknown foundation supporting the platform structure. Wood clapboards clad the building. The building features a front gable roof with bargeboards and brackets. A full-width porch is supported by wood pillars on a low porch wall. Windows are primarily 1:1 wood sash.

OMB No. 1024-0018

KING COUNTY, WA

Status: Contributing

Unknown/Unknown

Status: Contributing

Unknown/Unknown

Architect/Builder:

Architect/Builder:

Name of Property County and State

Cultural Data

The 1920, 1930, and 1940 census records listed Ella/Ellen Erickson as the owner and occupant of the house. She worked as a janitress for a business building and later a housekeeper for a family.

4668 EASTERN AVE N

Historic name: Unknown Secondary building: Non

Contributing

Parcel: 7834800045

Year Built: ca. 1920 Style: No Style

Style. No Style

Status: Contributing Architect/Builder: Unknown/Unknown OMB No. 1024-0018

KING COUNTY, WA

Plat: SMITHS UNIVERSITY ADD. block 1 lots 4

Description

Built ca. 1920 according to the King County Assessor, this 1.5 story, house features a concrete foundation supporting the platform structure. Horizontal wood boards and coursed shingles clad the building. The building features a side gable roof with eave returns. A gabled dormer has eave returns. A full-width recessed porch has been infilled with glazing. Windows are wood and vinyl.

Cultural Data

The 1930 Census listed Norman Taylor as the owner and occupant of the house. Norman was born in Canada and immigrated in 1926. Norman worked as a machine operator for a mill. The 1940 Census listed Coral Stambhope as the renter of the house. Coral worked as a printing broker from their own home.

4669 EASTERN AVE N

Historic name: Unknown Secondary building:

Contributing

Parcel: 7834800185

Year Built: ca. 1912 Style: Classical Revival

Plat: SMITHS UNIVERSITY ADD, block 2 lots 3

Status: Contributing Architect/Builder: Unknown/Unknown

Description

Built ca. 1912 according to the King County Assessor, this 1.5 story Classical Revival style house features a unknown foundation supporting the platform structure. Horizontal board clads the building. The building features a side gable roof. A partial-width porch has eave returns. A gabled dormer has a balcony. Windows are wood.

Cultural Data

The 1930 Census listed George Handley as the owner and occupant of the house. George was the proprietor of a print shop. The 1940 Census listed Herman Meyer as the renter of the house. Herman worked as an assistant professor of German at the University of Washington.

4672 EASTERN AVE N

Historic name: Unknown Secondary building: None

Year Built: ca. 1920 Style: Craftsman Status: Contributing Architect/Builder: Unknown/Unknown

Parcel: 7834800035 Plat: SMITHS UNIVERSITY

ADD, block 1 lots 3

Description

Built ca. 1920 according to the King County Assessor, this 1.5 story Craftsman style house features a concrete foundation supporting the platform structure. Shingles clads the building. The building features a cross gable roof with brackets. Windows are wood. The front entry is sheltered beneath a shed roof hood.

Cultural Data

The 1930 Census listed Rolla Houghton as the owner and occupant of the house. Rolla worked as an attorney for a general practice.

Name of Property County and State

4673 EASTERN AVE N

Year Built: ca. 1921 **Status: Non Contributing** Historic name: Unknown

Architect/Builder: Secondary building: None Style: No Style Unknown/Unknown

Parcel: 7834800180 **Plat: SMITHS UNIVERSITY**

ADD, block 2 lots 2

Description

Built ca. 1921 according to the King County Assessor, this 1.5 story, house features a unknown foundation supporting the platform structure. Vinyl clads the building. The building features a side gable roof and a large shed roof wall dormer. Windows are wood. The house was completely remodeled and its exterior appearance completely changed from a Craftsman bungalow with a 1949 renovation according to the property card.

Cultural Data

The 1930 Census listed Wallace Lovett as the owner and occupant of the house. Wallace worked as a roofing contractor with their own business. The 1940 Census listed Robert Lowe as the owner and occupant of the house. Robert worked as a bookkeeper at a transport company.

4674 EASTERN AVE N

Historic name: Unknown Secondary building: Non

Contributing

Parcel: 7834800020

Year Built: ca. 1909 Style: Craftsman

Plat: SMITHS UNIVERSITY ADD, block 1 lots 2

Status: Contributing Architect/Builder: Unknown/Unknown

Description

Built ca. 1909 according to the King County Assessor, this 1.5 story Craftsman style house features a unknown foundation supporting the platform structure. Horizontal boards and coursed wood shingles clad the building. The building features a front gable roof with decorative bargeboards. A full-width recessed porch has wood posts on a low porch wall. Windows are vinyl.

Cultural Data

The 1920 Census listed Mary H. Miller as the owner and occupant of the house. Mary worked as a foreman for buildings. The 1930 Census listed Alice Miller as the owner and occupant of the house. The 1940 Census listed Abe Aaron as the renter of the house. Abe worked as a shipping clerk at a sporting goods.

4676 EASTERN AVE N

Historic name: Gilleland, Year Built: ca. 1909 **Status: Contributing**

Edwin, House

Secondary building: Architect/Builder: Style: Craftsman Unknown/Unknown

Contributing

Parcel: 7834800005

Plat: SMITHS UNIVERSITY

ADD, block 1 lots 1-2

Description

Built ca. 1909 according to the King County Assessor, this 1.5 story Craftsman style house features a unknown foundation supporting the platform structure. Horizontal board clad the building. The building features a side gable roof with brackets. A full-width gabled porch shelters the front entrance. Windows are wood.

Cultural Data

The 1910, 1920, 1930, and 1940 census records listed Edwin C. Gilleland as the owner and occupant of the house. Edwin worked as a manager for a coal yard, then a draftsman for the school board, and an electrical engineer for a power plant.

OMB No. 1024-0018

Name of Property

KING COUNTY, WA

OMB No. 1024-0018

County and State

INTERLAKE AVENUE N

4610 INTERLAKE AVE N

Historic name: Unknown Year Built: ca. 2005 Status: Non Contributing

Secondary building: None Style: No Style Architect/Builder: Unknown/Unknown

Parcel: 6865200803 Plat: PORTERFIELDS ADD,

block 16 lots 6

Description

Built ca. 2005 according to the King County Assessor, this 3-story multifamily building features a concrete foundation supporting the platform structure. Cement fiber board clads the building. The building features a front gable roof. Windows

are vinyl.

Cultural Data

This building was constructed outside of the period of significance for the historic district.

4614 INTERLAKE AVE N

Historic name: Unknown Year Built: ca. 2005 Status: Non Contributing

Secondary building: None Style: No Style Architect/Builder: Unknown/Unknown

Parcel: 6865200801 Plat: PORTERFIELDS ADD,

block 16 lots 6

Description

Built ca. 2005 according to the King County Assessor, this 3-story multifamily building features a concrete foundation supporting the platform structure. Cement fiber board clads the building. The building features a front gable roof. Windows

are vinyl.

Cultural Data

This building was constructed outside of the period of significance for the historic district.

4706 INTERLAKE AVE N

Historic name: Unknown Year Built: ca. 1924 Status: Contributing Secondary building: None Style: Colonial Revival Architect/Builder: Unknown/Unknown

Parcel: 6865200450 Plat: PORTERFIELDS ADD,

block 9 lots 7-8

Description

Built ca. 1924 according to the King County Assessor, this 1 story Colonial Revival style bungalow features a concrete foundation supporting the platform structure. Asbestos shingles clad the building. The building features a side gable roof with boxed eaves. A clipped gable enclosed porch shelters the front entrance. Windows are 1:1 wood sash.

Cultural Data

The 1930 Census listed Ernest Everett as the renter of the house; Ernest worked as a presser for a dry cleaning. The 1940 Census listed Charles G. Nelson as the renter of the house. Charles was born in Sweden and worked as a saw filer

for a lumber mill.

4712 INTERLAKE AVE N

Historic name: Unknown
Secondary building: None
Style: No Style
Style: No Style
Architect/Builder:
Unknown/Unknown

Parcel: 6865200446 Plat: PORTERFIELDS ADD,

block 9 lots 5-6

WALLINGFORD-MERIDIAN STREETCAR HISTORIC DISTRICT

Name of Property County and State

Description

Built ca. 2000 according to the King County Assessor, this 2-story multifamily building features a concrete foundation supporting the platform structure. Shingles clads the building. The building features a gable on hip roof. Windows are vinyl.

Cultural Data

This building was constructed outside of the period of significance for the historic district.

4716 INTERLAKE AVE N

Historic name: Unknown Year Built: ca. 2000 Status: Non Contributing

Secondary building: None Style: No Style Architect/Builder: Unknown/Unknown

Parcel: 6865200444 Plat: PORTERFIELDS ADD,

block 9 lots 5-6

Description

Built ca. 2000 according to the King County Assessor, this 2-story multifamily building features a concrete foundation supporting the platform structure. Shingles clads the building. The building features a gable on hip roof. Windows are vinyl.

Cultural Data

This building was constructed outside of the period of significance for the historic district.

4802 INTERLAKE AVE N

Historic name: Scearce, H. M., Year Built: ca. 1906 Status: Contributing

House

Secondary building: None Style: Craftsman Architect/Builder: Unknown/Unknown

Parcel: 6865200391 Plat: PORTERFIELDS ADD,

block 8 lots 7-8

Description

Built ca. 1906 according to the King County Assessor, this 1.5-story Craftsman style house features a concrete foundation supporting the platform structure. Wood clapboards clad the building. The building features a front gable roof with broad eaves, slim bargeboards, and brackets. A nearly full-width hipped porch has square posts. Windows are primarily 1:1 wood sash with some decorative sash.

Cultural Data

The 1910 Census listed H.M. Scearce as the owner and occupant of the house and employed as a traveling salesman for a monument company. The 1920 Census listed William McCormick as the renter fo the building and employed as a stone mason for buildings. The 1930 Census listed Lewis Bruce as the renter of the house and employed as a gardener for a landscape. The 1940 Census listed Elmer Johnson as the renter of the house. Elmer was born in Sweden and worked as a carpenter at a house contractor.

4808 INTERLAKE AVE N

Historic name: Unknown Year Built: ca. 1952 Status: Non Contributing

Secondary building: None Style: Modern Architect/Builder: Unknown/Unknown

Parcel: 6865200390 Plat: PORTERFIELDS ADD,

block 8 lots 7-8

Description

Built ca. 1952 according to the King County Assessor, this 2-story Modern style multifamily building features a concrete foundation supporting the platform structure. Brick clads the building. The building features a hip roof. Windows are vinyl.

OMB No. 1024-0018

Name of Property County and State

Cultural Data

This building was constructed outside of the period of significance for the historic district.

LATONA AVENUE NE

4509 LATONA AVE NE

Historic name: Unknown Year Built: ca. 1920 Status: Non Contributing

Secondary building: None Style: Colonial Revival Architect/Builder: Unknown/Unknown

Parcel: 1890000295 Plat: DANIELS UNIVERSITY

GROVE, block 3 lots 2-3

Description

Built ca. 1920 according to the King County Assessor, this 1.5 story Colonial Revival style house was a single family house converted to a multi-family dwelling. Asbestos clads the building. The building features a gambrel roof. Windows are wood. A partial-width gabled porch is supported by classical posts.

Cultural Data

The 1930 Census listed Theodore Palmquist as the renter of the house. Theodore worked as a Methodist student preacher. The 1940 Census listed Julius Palmquist as the owner and occupant of the house. Julius was born in Sweden and worked as a cabinet maker in building construction.

4514 LATONA AVE NE

Historic name: Morgan, Jerry, Year Built: ca. 1916 Status: Contributing

House

Secondary building: None Style: Colonial Revival Architect/Builder: Unknown/Unknown

Parcel: 1890000275 Plat: DANIELS UNIVERSITY

GROVE, block 2 lots 28

Description

Built ca. 1916 according to the King County Assessor, this 2-story Colonial Revival style house features a concrete foundation supporting the platform structure. Cement fiber board clads the building. The building features a front gable roof with boxed eaves and eave returns. Windows are wood multi-lite sash with a fanlight in the gable end. A full-width porch is supported by classical columns.

Cultural Data

The 1930 Census listed Wallace (Jerry) Morgan as the owner and occupant of the house. Jerry worked as a captain for a steamboat and later on a ferry boat for a merchant marine.

4515 LATONA AVE NE

Historic name: Unknown Year Built: ca. 1922 Status: Contributing Secondary building: None Style: Classical Revival Architect/Builder: Unknown/Unknown

Parcel: 1890000305 Plat: DANIELS UNIVERSITY

GROVE, block 3 lots 3

Description

Built ca. 1922 according to the King County Assessor, this 1 story Classical Revival style bungalow features a concrete foundation supporting the platform structure. Horizontal board clads the building. The building features a side gable roof. Windows are wood.

Cultural Data

The 1930 Census listed Ray Brown the owner and occupant of the house. Ray worked as a manager for a theatrical. The 1940 Census listed Marion Gober as the owner and occupant of the house. Marion worked as a supervisor.

OMB No. 1024-0018

Name of Property County and State

4516 LATONA AVE NE

Historic name: Unknown Secondary building:

Contributing

Parcel: 1890000270

Year Built: ca. 1916 Style: Colonial Revival Status: Contributing Architect/Builder: Unknown/Unknown OMB No. 1024-0018

KING COUNTY, WA

Plat: DANIELS UNIVERSITY

GROVE, block 2 lots 27

Description

Built ca. 1916 according to the King County Assessor, this 2-story Colonial Revival style house features a concrete foundation supporting the platform structure. Coursed wood shingles clad the building. The building features a front gable roof with boxed eaves and eave returns. A classed in sun room is present on the main elevation with a brick chimney. Fanlights flank the chimney. The gabled entry porch is present on a side elevation. Windows are wood multi-lite over sash.

Cultural Data

The 1920 Census listed William Cumming as the owner and occupant of the house. William worked as a dentist for a general practice. The 1930 Census listed John E. Horton as the owner and occupant of the house. John was born in Canada and immigrated in 1898. John worked as a salesman for a life insurance company. The 1940 Census listed Ben Snowden as the owner and occupant of the house. Ben was born in England and worked as a manager for a lumber company.

4517 LATONA AVE NE

Historic name: Lassen, Leo,

House

Secondary building: None

Year Built: ca. 1925

Style: Craftsman

-

Status: Contributing

Architect/Builder: Unknown/Unknown

Parcel: 1890000310 Plat: DANIELS UNIVERSITY

GROVE, block 3 lots 4

Description

Built ca. 1925 according to the King County Assessor, this 1.5 story Craftsman style house features a concrete foundation supporting the platform structure. Shingles clads the building. The building features a side gable roof with bargeboards and brackets. A partial-width gabled porch has short pillars on tall brick piers. Windows are wood.

Cultural Data

The 1930 and 1940 census records listed Leo Lassen as the owner and occupant of the house. Leo worked as a managing editor for a daily newspaper. In addition to being a sportswriter and publicist, Leo served as a baseball radio broadcaster from 1931 to 1960.

4520 LATONA AVE NE

Historic name: Unknown Secondary building:

Contributing

Year Built: ca. 1916 Style: Colonial Revival Status: Contributing Architect/Builder: Unknown/Unknown

Parcel: 1890000265 Plat: DANIELS UNIVERSITY

GROVE, block 2 lots 26

Description

Built ca. 1916 according to the King County Assessor, this 1.5 story Colonial Revival style house features a concrete foundation supporting the platform structure. Shingles clads the building. The building features a cross gable roof with eave returns. Windows are wood. A partial-width gabled porch with eave returns is supported by paired classical columns.

Cultural Data

The 1920 Census listed Kenneth J. Holtz as the owner and occupant of the house. Kenneth worked as a physician for a diagnostician. The 1930 Census listed Claude Urie as the owner and occupant of the house. Claude worked as a manager for a retail agency. The 1940 Census listed Harold Haymaker the owner and occupant of the house. Harold worked as a mail carrier for the U.S. government.

Name of Property County and State

4521 LATONA AVE NE

Historic name: Andersen, Year Built: ca. 1922 Status: Contributing

Peter, House

Secondary building: Style: Colonial Revival Architect/Builder: Wells

Contributing Gwinn/Unknown

Parcel: 1890000315 Plat: DANIELS UNIVERSITY GROVE, block 3 lots 5

Description

Built ca. 1922 according to the King County Assessor, this 1.5 story Colonial Revival style house features a concrete foundation supporting the platform structure. Cement fiber board clads the building but with a narrow reveal. The house had similar wood siding originally, but had rake boards and frieze boards where the siding met the roofline. The building features a side clipped gable roof with decorative bargeboards. Windows are wood or vinyl, but compatible replacements in the original openings. A clipped gable porch is supported by decorative posts.

Cultural Data

The 1930 and 1940 census records listed Peter C. Andersen as the owner and occupant of the house. Peter was born in Denmark and immigrated in 1878. Peter worked as a manager for a manufactory of mirror frames. The house appears to have been designed by Wells (Wellsley) Gwinn as it matches a colonial bungalow design of his highlighted in a May 28, 1923, Seattle Times design.

4524 LATONA AVE NE

Historic name: Chabot, Year Built: ca. 1912 Status: Contributing

Misael, House

Secondary building: Style: Dutch Colonial Revival Architect/Builder: Contributing Unknown/Unknown

Parcel: 1890000260 Plat: DANIELS UNIVERSITY

GROVE, block 2 lots 25

Description

Built ca. 1912 according to the King County Assessor, this 1.5 story Dutch Colonial Revival style house features a concrete foundation supporting the platform structure. Horizontal board and coursed shingles clad the building. The building features a gambrel roof. Windows are wood. A full-width hipped porch has tapered columns on brick piers. A pent roof is above the second story main elevation windows. A fanlight is present in the gable end.

Cultural Data

The 1920 and 1930 census records listed Misail Chabot as the owner and occupant of the house. Misail was born in Canada and immigrated in 1877. The 1940 Census listed Edward Chabot as the owner and occupant of the house. Edward worked as an tax accountant.

4525 LATONA AVE NE

Historic name: Oos, Peter, Year Built: ca. 1922 Status: Contributing

House

Secondary building: None Style: Colonial Revival Architect/Builder:

Unknown/R.L. Wentworth

Plat: DANIELS UNIVERSITY Parcel: 1890000320

GROVE, block 3 lots 6

Description

Built ca. 1922 according to the King County Assessor, this 1.5 story Colonial Revival style house features a concrete foundation supporting the platform structure. Shingles clads the building. The building features a side gable roof with eave returns. A partial-width gabled porch has wood posts on brick piers. Windows are wood. A basement-level garage is present on the main elevation.

Cultural Data

The 1930 and 1940 census records listed Peter Oos as the owner and occupant of the house. Peter worked as a

OMB No. 1024-0018

WALLINGFORD-MERIDIAN STREETCAR HISTORIC DISTRICT

Name of Property County and State

manager for a clothing store.

4530 LATONA AVE NE

Historic name: Unknown Secondary building: Non

Contributing

Parcel: 1890000255

Year Built: ca. 1915 Style: No Style

Plat: DANIELS UNIVERSITY

GROVE, block 2 lots 24

Description

Built ca. 1915 according to the King County Assessor, this 2-story, house features a concrete block foundation supporting the platform structure. Vinyl clads the building. The building features a front gable roof. Windows are vinyl. The house was originally a Colonial Revival with eave returns and a second story balcony above the front porch. These details have been removed.

Cultural Data

The 1920 and 1940 census records listed Walter Robertson as the owner and occupant of the house. Walter worked as an agent for a fire insurance company and later a life insurance office. The 1940 Census listed Otto William as the owner and occupant of the house. Otto worked as a meat cutter for a meat market.

4531 LATONA AVE NE

Historic name: Tucker House

Secondary building:

Contributing

Parcel: 1890000325

Year Built: ca. 1909 Style: Classical Revival

Plat: DANIELS UNIVERSITY

Unknown/Unknown **GROVE, block 3 lots 7**

Description

Built ca. 1909 according to the King County Assessor, this 2-story Classical Revival style house features a concrete foundation supporting the platform structure. Shingles clads the building. The building features a hip roof. A full-width recessed porch is supported by paired columns on a porch wall. Windows are wood. A basement-level garage is present on the main elevation.

Cultural Data

The 1910 and 1920 census records listed Leonard Tucker as the owner and occupant of the house. Leonard worked as an inspector for a city. The 1930 Census listed Louise Tucker as the owner and occupant of the house. The 1940 Census listed Edith Tucker as the owner and occupant of the house. Edith worked as a teacher at a public school.

4532 LATONA AVE NE

Historic name: Unknown Secondary building: Non

Contributing

Parcel: 1890000250

Year Built: ca. 1916 Style: Craftsman

Plat: DANIELS UNIVERSITY **GROVE, block 2 lots 23**

Status: Contributing Architect/Builder: Unknown/Unknown

Status: Contributing Architect/Builder:

Description

Built ca. 1916 according to the King County Assessor, this 1.5 story Craftsman style house features a concrete foundation supporting the platform structure. Horizontal board clads the building. The building features a front gable roof with brackets and bargeboards. A partial-width hipped porch has wood pillars. Windows are wood.

Cultural Data

The 1920 Census listed L. Blair as the renter of the house. The 1930 Census listed Mary Knight as the renter of the house. Mary worked as an operator of the Latona Beauty Shoppe.

OMB No. 1024-0018

KING COUNTY, WA

Status: Non Contributing

Haggblom

Architect/Builder: Unknown/C.

Name of Property County and State

4533 LATONA AVE NE

Historic name: Unknown
Secondary building: None

Year Built: ca. 1921
Status: Contributing
Architect/Builder:
Unknown/Unknown

Parcel: 1890000330 Plat: DANIELS UNIVERSITY

GROVE, block 3 lots 8

Description

Built ca. 1921 according to the King County Assessor, this 1 story Colonial Revival style bungalow features a concrete foundation supporting the platform structure. Wood clapboards clad the building. The building features a side gable roof with eave returns. Windows are wood. A partial-width gabled porch with eave returns with classical wood posts. A basement-level garage is present on the main elevation.

Cultural Data

The 1930 and 1940 census records listed Edward Hughes as the owner and occupant of the house. Edward worked as an engineer for a municipality.

4536 LATONA AVE NE

Historic name: Unknown Year Built: ca. 1914 Status: Contributing

Secondary building: Style: Craftsman Architect/Builder: Unknown/C.

Contributing Haggblom

Parcel: 1890000245 Plat: DANIELS UNIVERSITY GROVE, block 2 lots 22

Description

Built ca. 1914 according to the King County Assessor, this 1.5 story Craftsman style domestic - single to multi building features a concrete block foundation supporting the platform structure. Horizontal board and board and batten clads the building. The building features a cross gable roof with decorative corbels. Windows are vinyl. A full-width recessed porch is supported by classical columns.

Cultural Data

The 1920 Census listed Andrew Bernth as the owner and occupant of the house. Andrew was born in Sweden and immigrated in 1903. Andrew worked as a blacksmith with their own shop. The 1930 and 1940 census records listed Harvey Boyer as the owner and occupant of the house. Harvey worked as a salesman for an insurance office.

4537 LATONA AVE NE

Historic name: Unknown Year Built: ca. 1921 Status: Contributing Secondary building: None Style: Colonial Revival Architect/Builder: Unknown/Patrick A.

Cunningham

Parcel: 1890000335 Plat: DANIELS UNIVERSITY GROVE, block 3 lots 9

Description

Built ca. 1921 according to the King County Assessor, this 1 story Colonial Revival style bungalow features a concrete foundation supporting the platform structure. Shingles clads the building. The building features a side gable roof with eyebrow dormers. A partial-width gabled porch is supported by columns. Windows are wood. A basement-level garage is present on the main elevation.

Cultural Data

The 1930 Census listed Stephen Johnson as the owner and occupant of the house. Stephen worked as a salesman for a tobacco retail. The 1940 Census listed Dennis Friel as the renter of the house.

4540 LATONA AVE NE

Historic name: Unknown Year Built: ca. 1912 Status: Contributing

OMB No. 1024-0018

Name of Property County and State

Secondary building: Style: Classical Revival Architect/Builder: Unknown/Unknown

Parcel: 1890000240 Plat: DANIELS UNIVERSITY GROVE, block 2 lots 21

Description

Built ca. 1912 according to the King County Assessor, this 2-story Classical Revival style house features a concrete foundation supporting the platform structure. Wood clapboards clad the building. The building features a pyramidal hip roof with broad eaves. Windows are 1:1 wood sash. A full-width hipped porch is supported by square posts.

Cultural Data

The 1920 Census listed Thomas D. Lomax as the owner and occupant of the house. Thomas was born in England and immigrated in 1894. Thomas worked as an accountant in shipyards. The 1930 Census listed Frank Harris as the renter of the house. Frank was born in England and immigrated in 1887. Frank worked as an engineer for a civil engineering company. The 1940 Census listed Albert Ladum as the renter of the house. Albert worked as a broker in vegetables and produce.

4541 LATONA AVE NE

Historic name: Unknown Year Built: ca. 1921 Status: Contributing
Secondary building: None Style: Colonial Revival Architect/Builder:
Unknown/C.M. Cunningham

Parcel: 1890000340 Plat: DANIELS UNIVERSITY GROVE. block 3 lots 10

Description

Built ca. 1921 according to the King County Assessor, this 1 story Colonial Revival style bungalow features a concrete foundation supporting the platform structure. Shingles clads the building. The building features a side gable roof with eyebrow dormers. A partial-width gabled porch is supported by columns. Windows are wood.

Cultural Data

The 1930 Census listed George Polson as the renter of the house. George worked as an engineer for an electrical power company. The 1940 Census listed Albert Slock as the owner and occupant of the house. Albert worked as a salesman of automobiles.

4544 LATONA AVE NE

Historic name: Unknown Year Built: ca. 1923 Status: Contributing

Secondary building: Style: Dutch Colonial Revival Architect/Builder: Unknown/A. Contributing Ryberg

Parcel: 1890000235 Plat: DANIELS UNIVERSITY GROVE, block 2 lots 20

Description

Built ca. 1923 according to the King County Assessor, this 1.5 story Dutch Colonial Revival style house features a concrete foundation supporting the platform structure. Shingles clads the building. The building features a gambrel roof. A full-width hipped porch is supported by classical columns. Windows are wood with a fanlight in the attic.

Cultural Data

The 1920 Census listed Charles H.E. Williams as the owner and occupant of the house. Charles worked as a contractor for an electrical company. The 1930 Census listed Harold Gaunce as the owner and occupant of the house. Harold was born in Canada and immigrated in 1889. Harold worked as a credit adjustment for an office.

4545 LATONA AVE NE

Historic name: Widholm, Year Built: ca. 1922 Status: Contributing

Peter, House

Secondary building: Style: Dutch Colonial Revival Architect/Builder: Unknown/Unknown

214

OMB No. 1024-0018

KING COUNTY, WA Name of Property County and State

Parcel: 1890000345 Plat: DANIELS UNIVERSITY GROVE, block 3 lots 11

Description

Built ca. 1922 according to the King County Assessor, this 1.5 story Dutch Colonial Revival style house features a concrete foundation supporting the platform structure. Wood lap siding clads the building. The building features a gambrel roof. Windows are wood. A full-width porch and balcony are present on the main elevation, with a partial-width porch on a side elevation. A brick chimney is present on the main elevation.

Cultural Data

The 1930 and 1940 census records listed Peter Widholm as the owner and occupant of the house. Peter was born in Sweden and immigrated in 1878. Peter worked as a mechanical engineer for a steel plant and later a gas corporation.

4549 LATONA AVE NE

Historic name: Pixley, Milo, Year Built: ca. 1920 Status: Contributing

House

Secondary building: None **Style: Colonial Revival** Architect/Builder: Unknown/Unknown

Parcel: 1890000350 **Plat: DANIELS UNIVERSITY**

GROVE, block 3 lots 12

Description

Built ca. 1920 according to the King County Assessor, this 1 story Colonial Revival style bungalow features a concrete foundation supporting the platform structure. Shingles clads the building. The building features a side clipped gable roof. Windows are wood. A partial-width gabled porch with eave returns is supported by slim classical columns.

Cultural Data

The 1930 and 1940 census records listed Milo Pixley as the owner and occupant of the house. Milo worked as an attorney for a general practice.

4550 LATONA AVE NE

Historic name: Brumback, Year Built: ca. 1912 **Status: Contributing**

Allie, House

Architect/Builder: Secondary building: None Style: Craftsman Unknown/Unknown

Parcel: 1890000230 **Plat: DANIELS UNIVERSITY**

GROVE. block 2 lots 19

Description

Built ca. 1912 according to the King County Assessor, this 2-story Craftsman style house features a concrete foundation supporting the platform structure. Wood clapboards clad the building. The building features a front gable roof with bargeboards, rafter tails, and brackets. A full-width hipped porch is supported by wood pillars on a porch wall. A pent roof shelters the centered 2nd story windows on the main elevation and the attic window in the gable end. Windows are wood.

Cultural Data

The 1920, 1930, and 1940 census records listed Allie M. Brumback as the owner and occupant of the house. Allie worked as a contractor in painting.

4553 LATONA AVE NE

Year Built: ca. 1921 Status: Contributing Historic name: Robb, Mayne,

House

Secondary building: None Style: Craftsman Architect/Builder: Unknown/Unknown

Parcel: 1890000355 Plat: DANIELS UNIVERSITY

GROVE, block 3 lots 13

OMB No. 1024-0018

Name of Property County and State

Description

Built ca. 1921 according to the King County Assessor, this 1 story Craftsman style bungalow features a concrete foundation supporting the platform structure. Horizontal board clads the building. The building features a cross gable roof with brackets and bargeboards. Windows are wood. A partial-width gabled porch is supported by battered wood posts on piers.

Cultural Data

The 1930 Census listed Mayne Robb as the owner and occupant of the house. Mayne worked as an adjuster for an insurance office and later a transportation company.

4554 LATONA AVE NE

Historic name: Curry, Richard, Year Built: ca. 1917 Status: Contributing

House

Architect/Builder: William J. Secondary building: None **Style: Prairie** Jones/James B. Barber

Parcel: 1890000225 **Plat: DANIELS UNIVERSITY GROVE, block 2 lots 18**

Description

Built ca. 1917 according to the King County Assessor, this 2-story Prairie style single family house was converted to a multi-family dwelling. Coursed wood shingles clad the building. The building features a hip roof with boxed eaves and a frieze board between the roof line and the 2nd story windows. Windows are multi-lite wood sash, a mix of single hung sash and casements. A partial-width hipped porch has broad posts on a low porch wall.

Cultural Data

The 1920 Census listed Richard J. Curry the owner and occupant of the house. Richard worked as a cutter for a tailor. The 1930 Census listed Lydia Colvin as the renter of the house. Lydia worked as a housekeeper for a private home. The 1940 Census listed Albert Taylor as the owner and occupant of the house. Albert was born in Canada and worked as a salesman at an insurance company.

4557 LATONA AVE NE

Historic name: Ketteuring, Year Built: ca. 1921 **Status: Contributing**

Lewis, House

Architect/Builder: Secondary building: None Style: Craftsman Unknown/Unknown

Parcel: 1890000360 Plat: DANIELS UNIVERSITY

GROVE, block 3 lots 14

Cultural Data

The 1930 and 1940 census records listed Lewis Ketteuring as the owner and occupant of the house. Lewis worked as an engineer for an electrical store.

Description

Built ca. 1921 according to the King County Assessor, this 1 story Craftsman style bungalow features a concrete foundation supporting the platform structure. Horizontal board clads the building. The building features a side gable roof with a centered shed roof dormer, bargeboards, and brackets. A gabled porch is present on the main elevation. Windows are vinvl.

4558 LATONA AVE NE

Historic name: Unknown Year Built: ca. 1921 Status: Contributing Secondary building: None **Style: Colonial Revival** Architect/Builder: Unknown/Unknown

Parcel: 1890000220 **Plat: DANIELS UNIVERSITY**

GROVE, block 2 lots 17

OMB No. 1024-0018

Name of Property County and State

Description

Built ca. 1921 according to the King County Assessor, this 1.5 story Colonial Revival style house features a concrete foundation supporting the platform structure. Wood clapboards and coursed wood shingles clad the building. The building features a cross gable roof with pediments. Windows are wood and vinyl. A partial-width gabled porch features a curved ceiling with classical columns on a porch wall. The entrance faces NE 47th Street.

Cultural Data

The 1930 Census listed John L. W. Gordon as the renter of the house. John worked as a salesman for a traveling retail machinery. The 1940 Census listed Duncan Purdy as the renter of the house. Duncan was born in Canada and worked as a train engineer for the railroad.

4700 LATONA AVE NE

Historic name: Wolf, Otto, Year Built: ca. 1919 Status: Contributing

House

Secondary building: Style: Craftsman Architect/Builder: Contributing Unknown/Unknown

Parcel: 8818900080 Plat: UNIVERSITY HILL TRS

2ND DIV, block 2 lots 1

Description

Built ca. 1919 according to the King County Assessor, this 1.5 story Craftsman style house features a concrete foundation supporting the platform structure. Wood lap siding and stucco with half-timbering clads the building. The building features a cross gable roof. Windows are multi-lite over one wood sash. A full-width porch has a gable marking the front entrance.

Cultural Data

The 1920 Census listed Otto Wolf the owner and occupant of the house. Otto worked as a caterer with their own store. The 1940 Census listed Thomas O'Connor as the owner and occupant of the house. Thomas worked as a teacher at a public school.

4701 LATONA AVE NE

Historic name: Unknown Year Built: ca. 1909 Status: Contributing Secondary building: Style: Classical Revival Architect/Builder: Unknown/Unknown

Parcel: 8818900005 Plat: UNIVERSITY HILL TRS

2ND DIV, block 1 lots 1

Description

Built ca. 1909 according to the King County Assessor, this 2-story Classical Revival style house features a concrete foundation supporting the platform structure. Asbestos clads the building. The building features a pyramidal hip roof with boxed eaves. Windows are wood. A full-width porch is present on the main elevation.

Cultural Data

The 1910 Census listed E.L. Humphrey as the owner and occupant of the house. They worked as a tallyman for a lumber mill. The 1920 Census listed Arthur E. Ransom the renter of the house. Arthur worked as an agent for a life insurance. The 1930 Census listed Emmett Ball as the renter of the house. Emmett worked as a manager for an auto transfer. The 1940 Census listed Earl Robbins as the owner and occupant of the house. Earl worked as a truck driver for a flour mill.

4706 LATONA AVE NE

Historic name: Unknown Year Built: ca. 1911 Status: Contributing Secondary building: Style: No Style Architect/Builder: Unknown/Unknown

Parcel: 8818900085 Plat: UNIVERSITY HILL TRS

2ND DIV, block 2 lots 2

OMB No. 1024-0018

Name of Property County and State

Description

Built ca. 1911 according to the King County Assessor, this 1.5 story Colonial Revival house features a concrete foundation supporting the platform structure. Horizontal boards and coursed shingles clad the building. The building features a front gable roof with minimal eaves. Windows are vinyl. A full-width porch has decorative columns.

Cultural Data

The 1920 Census listed Gertrude M. McCrory as the owner and occupant of the house. The 1930 and 1940 census records listed Walter Hummert as the owner and occupant of the house. Walter worked as a salesman for a crockery

4707 LATONA AVE NE

Historic name: Unknown Secondary building:

Contributing

Parcel: 8818900010

Style: Classical Revival

Year Built: ca. 1912

Plat: UNIVERSITY HILL TRS 2ND DIV, block 1 lots 2

Description

Built ca. 1912 according to the King County Assessor, this 2-story Classical Revival style house features a concrete foundation supporting the platform structure. Horizontal board clads the building. The building features a pyramidal hip roof with boxed eaves. Windows are wood. A partial-width gabled porch shelters the front entrance. A basement-level detached garage is present at the front of the lot.

Cultural Data

The 1930 and 1940 census records listed Samuel Aharan as the owner and occupant of the house. Samuel was born in Canada and immigrated in 1890. Samuel worked as a buyer for a dry goods store.

4710 LATONA AVE NE

Historic name: Markus, Albert, Year Built: ca. 1911

House

Secondary building: None

Style: Craftsman

Status: Contributing

Status: Contributing Architect/Builder:

Unknown/Unknown

Architect/Builder: Unknown/Unknown

Parcel: 8818900090 Plat: UNIVERSITY HILL TRS

2ND DIV, block 2 lots 3

Description

Built ca. 1911 according to the King County Assessor, this 2.5 story Craftsman style house features a concrete foundation supporting the platform structure. Wood clapboards and coursed wood shingles clad the building. The building features a pyramidal hip roof with broad eaves and brackets. Windows are wood. A dormer projects from the front roof slope. A partial-width front porch is supported by wood pillars.

Cultural Data

The 1920 and 1930 census records listed Albert Markus as the owner and occupant of the house. Albert was born in Germany and immigrated in 1879. Albert worked as a voice and piano teacher. The 1940 Census listed Philip Knox as the renter of the house. Philip worked as a sales manager for a manufacturing company.

4711 LATONA AVE NE

Year Built: ca. 1909 **Historic name: Unknown** Status: Contributing Secondary building: None **Style: Craftsman** Architect/Builder: Unknown/Unknown

Parcel: 8818900015 **Plat: UNIVERSITY HILL TRS**

2ND DIV, block 1 lots 3

Description

Built ca. 1909 according to the King County Assessor, this 1.5 story Craftsman style house features a concrete foundation

OMB No. 1024-0018

WALLINGFORD-MERIDIAN STREETCAR HISTORIC DISTRICT

Name of Property

KING COUNTY, WA

OMB No. 1024-0018

County and State

supporting the platform structure. Shingles clads the building. The building features a front gable roof with brackets and bargeboards. Windows are wood. A full-width recessed porch features decorative porch columns.

Cultural Data

The 1910 Census listed Will Howard as the owner and occupant of the house. Will worked as a broker for a lumber company. The 1920 Census listed Emma J. Helland as the renter of the house. The 1930 Census listed William Halffman the owner and occupant of the house. William was born in Belgium and immigrated in 1907. William worked for an electrical wiring company. The 1940 Census listed Maud Hoffman as the owner and occupant of the house.

4714 LATONA AVE NE

Historic name: Unknown Secondary building: None

Year Built: ca. 1917 Style: Craftsman Status: Contributing Architect/Builder: Unknown/Unknown

Parcel: 8818900095

Plat: UNIVERSITY HILL TRS 2ND DIV, block 2 lots 4

Description

Built ca. 1917 according to the King County Assessor, this 2-story Craftsman style house features a concrete foundation supporting the platform structure. Coursed wood shingles and stucco with half-timbering clad the building. The building features a cross gable roof. Windows are wood multi-lite over one sash. A partial-width gabled porch has columns.

Cultural Data

The 1920 Census listed Levi Karr as the owner and occupant of the house. Levi worked as a farmer with their own farm. The 1930 Census listed Origen Williams as the owner and occupant of the house. Origen worked as an examiner for a bank. The 1940 Census listed John Todd as the renter of the house. John was born in Canada and worked as a librarian at the University of Washington.

4715 LATONA AVE NE

Historic name: Unknown Secondary building: None

Year Built: ca. 1910 Style: Craftsman Status: Contributing Architect/Builder: Unknown/Unknown

Parcel: 8818900020

Plat: UNIVERSITY HILL TRS 2ND DIV, block 1 lots 4

Description

Built ca. 1910 according to the King County Assessor, this 2-story Craftsman style house features a concrete foundation supporting the platform structure. Horizontal board clads the building. The building features a front gable roof with bargeboards. Windows are wood. A partial-width gabled porch is supported by wood posts on brick piers.

Cultural Data

The 1920 Census listed James Nisbet the owner and occupant of the house. James worked as a real estate agent. The 1930 Census listed Elmer Perkins as the owner and occupant of the house. Elmer worked as a manager for an automobile shop. The 1940 Census listed William Wade as the owner and occupant of the house. William worked as a cutter at a public utility.

4718 LATONA AVE NE

Historic name: Hesketh,

Year Built: ca. 1911

Status: Contributing

Robert, House Secondary building: None

Style: Classical Revival

Architect/Builder: Unknown/Unknown

Parcel: 8818900100

Plat: UNIVERSITY HILL TRS 2ND DIV, block 2 lots 5

Description

Built ca. 1911 according to the King County Assessor, this 1.5 story Classical Revival style house features a concrete foundation supporting the platform structure. Shingles clads the building. The building features a hipped roof with broad

WALLINGFORD-MERIDIAN STREETCAR HISTORIC DISTRICT

Name of Property County and State

eaves with rafter tails. A partial-width gabled porch has brackets and wood posts. Windows are wood.

Cultural Data

The 1920 and 1940 Census listed Robert B. Hesketh as the owner and occupant of the house. Robert born in England and immigrated in 1889. Robert worked as a councilman for the City of Seattle and later a salesman of automobiles.

4719 LATONA AVE NE

Historic name: Unknown Year Built: ca. 2000 Status: Non Contributing

Secondary building: None Style: No Style Architect/Builder: Unknown/Unknown

Parcel: 8818900025 Plat: UNIVERSITY HILL TRS 2ND DIV, block 1 lots 5

Description

Built ca. 2000 according to the King County Assessor, this 2-story house features a concrete foundation supporting the platform structure. Vinyl clads the building. The building features a pyramidal hip roof. Windows are vinyl.

Cultural Data

This building was constructed outside of the period of significance for the historic district.

4721 LATONA AVE NE

Historic name: Unknown Year Built: ca. 1901 Status: Non Contributing

Secondary building: None Style: Classical Revival Architect/Builder: Unknown/Unknown

Parcel: 8818900030 Plat: UNIVERSITY HILL TRS

2ND DIV, block 1 lots 6

Description

Built ca. 1901 according to the King County Assessor, this 1.5-story Craftsman style bungalow features a concrete foundation supporting the platform structure. Asbestos clads the building. The building features a front gable roof. Windows are wood. New cladding obscures original details and new windows are present in the gable end.

Cultural Data

The 1930 Census listed Hugh Jenkins the owner and occupant of the house. Hugh worked as a head waiter for a hotel. The 1940 Census listed John Webber as the owner and occupant of the house. John worked as a tractor operator at a public utility.

Status: Contributing

4722 LATONA AVE NE

Historic name: Reeves, Carl Year Built: ca. 1909

and Clara, House

Secondary building: Style: Neo-Classical Architect/Builder:

Contributing Unknown/Unknown
Parcel: 8818900105 Plat: UNIVERSITY HILL TRS

rcei: 8818900105 Plat: UNIVERSITY HILL TF
2ND DIV, block 2 lots 6-7

Description

Built ca. 1909 according to the King County Assessor, this 2.5 story Neo-Classical style house features a concrete foundation supporting the platform structure. Horizontal board clads the building. The building features a side gable roof with boxed decorative eaves and gabled pediment dormers. A 2-story gabled portico with fluted columns shelters the front entrance. Windows are wood.

Cultural Data

The 1910 and 1920 census records listed Carl Reeves as the owner and occupant of the house. Carl worked as a civil engineer for a general practice. The 1930 and 1940 census records listed Clara Reeves as the owner and occupant of the house. Clara worked as a teacher for a public school and later a music teacher in their own home.

OMB No. 1024-0018

Name of Property County and State

4725 LATONA AVE NE

Historic name: Unknown Year Built: ca. 1924 Status: Non Contributing

Secondary building: None Style: No Style Architect/Builder: Unknown/Unknown

Parcel: 8818900035 Plat: UNIVERSITY HILL TRS

2ND DIV, block 1 lots 7

Description

Built ca. 1924 according to the King County Assessor, this 2-story, house features a concrete block foundation supporting the platform structure. Horizontal board clads the building. The building features a side gable roof. Windows are wood and vinyl. The second story addition obscures the original form and style.

Cultural Data

Clark and Betty Penner lived in the house in 1953. Clark worked as a manager.

4730 LATONA AVE NE

Historic name: Pinkham, Year Built: ca. 1908 Status: Contributing

Albert, House

Secondary building: None Style: Craftsman Architect/Builder: Unknown/Unknown

Parcel: 8818900115 Plat: UNIVERSITY HILL TRS

2ND DIV, block 2 lots 8

Description

Built ca. 1908 according to the King County Assessor, this 1.5 story Craftsman style house features a concrete foundation supporting the platform structure. Asbestos clads the building. The building features a front gable roof with bargeboards and brackets. Windows are wood. A partial-width gabled porch has wood pillars on a low porch wall. A basement-level garage is present on the main elevation.

Cultural Data

The 1910 Census listed Albert Pinkham as the owner and occupant of the house. Albert worked as a marine engineer. The 1920 Census listed Ada Airheart as the household head with a household size of 4. They rented the building. The household head was born in Colorado. The 1930 and 1940 census records listed Edwin James as the owner and occupant of the house. Edwin was born in England and immigrated in 1900. Edwin worked as a plumber for a plumbing company.

4731 LATONA AVE NE

Historic name: Unknown Year Built: ca. 1924 Status: Non Contributing Secondary building: Non Style: Colonial Revival Architect/Builder: Unknown/Unknown

Parcel: 8818900040 Plat: UNIVERSITY HILL TRS

2ND DIV, block 1 lots 8

Description

Built ca. 1924 according to the King County Assessor, this 1.5 story Colonial Revival style house features a concrete foundation supporting the platform structure. Asbestos clads the building. The building features a clipped gable roof with boxed eaves. A hipped porch hood is carried on corbels. Windows are wood.

Cultural Data

The 1930 Census listed Lewis Kelley as the renter of the house. Lewis worked as an assistant cashier for an insurance office. The 1940 Census listed Jacob Jackson as the owner and occupant of the house. Jacob was born in Norway.

4734 LATONA AVE NE

Historic name: Unknown Year Built: ca. 1909 Status: Contributing Secondary building: None Style: Craftsman Architect/Builder:

OMB No. 1024-0018

Name of Property County and State

Unknown/Unknown

OMB No. 1024-0018

KING COUNTY, WA

Plat: UNIVERSITY HILL TRS Parcel: 8818900120

2ND DIV, block 2 lots 9

Description

Built ca. 1909 according to the King County Assessor, this 1 story Craftsman style bungalow features a concrete foundation supporting the platform structure. Wood clapboards and shingles clad the building. The building features a front gable roof with bargeboards and brackets. A partial-width gabled porch is supported by paired wood posts on low porch walls. Windows are wood. A basement-level garage is present on the main elevation.

Cultural Data

The 1920 Census listed Omar Chamberlin as the renter of the house. Omar worked as a carpenter in shipyards. The 1920 Census listed Charles M. Ludham as the owner and occupant of the house. Charles worked as a teacher for a public school.

4735 LATONA AVE NE

Historic name: Unknown Year Built: ca. 2001 **Status: Non Contributing**

Secondary building: None Style: No Style Architect/Builder: Unknown/Unknown

Parcel: 8818900045 **Plat: UNIVERSITY HILL TRS**

2ND DIV, block 1 lots 9

Description

Built ca. 2001 according to the King County Assessor, this 2.5 story house features a unknown foundation supporting the platform structure. Horizontal board clads the building. The building features a pyramidal hip roof. Windows are vinyl.

Cultural Data

This building was constructed outside of the period of significance for the historic district.

4736 LATONA AVE NE

Historic name: Bennett, Year Built: ca. 1913 Status: Contributing

Rockliff, House

Architect/Builder: Secondary building: None Style: Craftsman Unknown/Unknown

Parcel: 8818900125 **Plat: UNIVERSITY HILL TRS**

2ND DIV, block 2 lots 10

Description

Built ca. 1913 according to the King County Assessor, this 1 story Craftsman style bungalow features a unknown foundation supporting the platform structure. Shingles clad the building. The building features a front gable roof with brackets. Windows are wood. A partial-width recessed porch is supported by wood pillars. A basement-level garage is present on the main elevation.

Cultural Data

The 1920, 1930, and 1940 census records listed D. Rockliff Bennett as the owner and occupant of the house. Rockliff worked as a photographer for a studio.

4739 LATONA AVE NE

Historic name: Unknown Year Built: ca. 1909 Status: Contributing Architect/Builder: Secondary building: None Style: No Style Unknown/Unknown

Parcel: 8818900045 Plat: UNIVERSITY HILL TRS

2ND DIV, block 1 lots 10

Description

Built ca. 1909 according to the King County Assessor, this 2-story, house features a concrete foundation supporting the

WALLINGFORD-MERIDIAN STREETCAR HISTORIC DISTRICT

Name of Property

KING COUNTY, WA

OMB No. 1024-0018

County and State

platform structure. Wood lap siding and coursed wood shingles clad the building. The building features a front gable roof with bargeboards and brackets. Windows are wood. A full-width recessed porch features wood pillars. A basement-level garage is present on the main elevation.

Cultural Data

The 1930 Census listed Charles Leedham the owner and occupant of the house. Charles worked as a teacher for a public school. The 1940 Census listed Homer Read as the owner and occupant of the house. Homer worked as an engineer at a public utility.

4740 LATONA AVE NE

Historic name: Unknown Year Built: ca. 1911 Status: Contributing Secondary building: None Style: No Style Architect/Builder: Unknown/Unknown

Parcel: 8818900130 Plat: UNIVERSITY HILL TRS

2ND DIV, block 2 lots 11

Description

Built ca. 1911 according to the King County Assessor, this 1 story, house features a unknown foundation supporting the platform structure. Horizontal board clads the building. The building features a side gable roof. Windows are wood.

Cultural Data

The 1920 Census listed Richard J. Husing as the owner and occupant of the house. Richard worked as an assistant cashier for a county treasurer's office. The 1930 Census listed Ed Moulten as the owner and occupant of the house. Ed worked as a salesman for a paper. The 1940 Census listed Mildred Tugwell as the renter of the house. Mildred worked in dress making from their own home.

4741 LATONA AVE NE

Historic name: Frances, Roy, Year Built: ca. 1908 Status: Contributing

House

Secondary building: None Style: Craftsman Architect/Builder: Unknown/Unknown

Parcel: 8818900055 Plat: UNIVERSITY HILL TRS

2ND DIV, block 1 lots 11

Description

Built ca. 1908 according to the King County Assessor, this 1.5 story Craftsman style house features a concrete foundation supporting the platform structure. Coursed wood shingles clad the building. The building features a side gable roof with bargeboards and rafter tails and brackets. A full-width recessed porch has wood pillars on piers. Windows are wood.

Cultural Data

The 1920, 1930, and 1940 census records listed Roy C. Frances the owner and occupant of the house. Roy worked as a lumberman for a wholesale dry goods.

4744 LATONA AVE NE

Historic name: Unknown Year Built: ca. 1911 Status: Non Contributing Secondary building: None Style: No Style Architect/Builder: Unknown/Unknown

Parcel: 8818900135 Plat: UNIVERSITY HILL TRS

2ND DIV, block 2 lots 12

Description

Built ca. 1911 according to the King County Assessor, this 1 story, house features a concrete foundation supporting the platform structure. Aluminum clads the building. The building features a side gable roof. Windows are aluminum. A partial-width porch shelters the front entrance.

Name of Property County and State

Cultural Data

The 1920 Census listed Jess Ford Maswell as the owner and occupant of the house. Jess worked as a sales manager for a wholesale dry goods. The 1930 Census listed Jane Tremaine as the owner and occupant of the house. Jane was born in Canada and immigrated in 1868. The 1940 Census listed Elmer Olson the owner and occupant of the house. Elmer worked as a pipe fitter for a navy yards.

4747 LATONA AVE NE

Historic name: Berry, William, Year Built: ca. 1912 Status: Contributing

House

Secondary building: None Style: Craftsman Architect/Builder: Unknown/Unknown

Parcel: 8818900060 Plat: UNIVERSITY HILL TRS

2ND DIV, block 1 lots 12

Description

Built ca. 1912 according to the King County Assessor, this 1.5 story Craftsman style house features a unknown foundation supporting the platform structure. Wood clapboards clad the building. The building features a front gable roof with bargeboards and brackets. A full-width porch features square pillars on a clinker brick piers. Windows are wood.

Cultural Data

The 1920 and 1930 census records listed William Berry as the owner and occupant of the house. William worked as a switchman for a railroad. The 1940 Census listed Karst Bergsma as the owner and occupant of the house. Karts was born in Netherlands and worked as a minister at a Protestant church.

4748 LATONA AVE NE

Historic name: Unknown Year Built: ca. 1946 Status: Non Contributing

Secondary building: None Style: Minimal Traditional Architect/Builder: Unknown/Unknown

Parcel: 8818900140 Plat: UNIVERSITY HILL TRS

2ND DIV, block 2 lots 13

Description

Built ca. 1946 according to the King County Assessor, this 1 story Minimal Traditional style house features a concrete foundation supporting the platform structure. Shingles clad the building. The building features a front gable roof. Windows are wood and vinyl.

Cultural Data

This building was constructed outside of the period of significance for the historic district.

4749 LATONA AVE NE

Historic name: Unknown Year Built: ca. 1924 Status: Non Contributing

Secondary building: Non Style: No Style Architect/Builder: Unknown/Unknown

Parcel: 8818900065 Plat: UNIVERSITY HILL TRS 2ND DIV, block 1 lots 13

Description

Built ca. 1924 according to the King County Assessor, this 1.5 story, house features a concrete foundation supporting the platform structure. Vinyl clads the building. The building features a side gable roof. Windows are vinyl. A partial-width porch is supported by wrought iron supports. A basement/street-level garage is present on the main elevation.

Cultural Data

The 1930 Census listed Andrew Bernth as the owner and occupant of the house. Andrew was born in Sweden and immigrated in 1903. Andrew worked as a manager for an iron works. The 1940 Census listed Henry Ness as the owner and occupant of the house. Henry was born in Norway and worked as a minister at a Protestant church.

OMB No. 1024-0018

Name of Property County and State

4753 LATONA AVE NE

Historic name: Unknown Secondary building:

Contributing

Parcel: 8818900070

Year Built: ca. 1926 Style: Tudor Revival Status: Contributing Architect/Builder: Unknown/Unknown OMB No. 1024-0018

KING COUNTY, WA

Plat: UNIVERSITY HILL TRS 2ND DIV, block 1 lots 14

Description

Built ca. 1926 according to the King County Assessor, this 1.5 story Tudor Revival style house features a concrete foundation supporting the platform structure. Stucco clads the building with half-timbering in the gable end. The building features a cross gable roof. Windows are vinyl. A gabled portico with a rounded archway shelters the front entrance. A basement-level garage is present at the front of the lot.

Cultural Data

The 1930 Census listed John Pearson as the owner and occupant of the house. John was born in Sweden and immigrated in 1903. John worked as a construction for a superintendent county. The 1940 Census listed Ray Tapert as the owner and occupant of the house. Ray worked as a meat cutter for a wholesale.

4754 LATONA AVE NE

Historic name: Eckman,

George, House

Secondary building: None

Year Built: ca. 1921

Style: Prairie

Status: Contributing

Architect/Builder: Unknown/Unknown

Parcel: 8818900145 Plat: UNIVERSITY HILL TRS 2ND DIV, block 2 lots 14

Description

Built ca. 1921 according to the King County Assessor, this 2-story Prairie style house features a concrete foundation supporting the platform structure. Horizontal boards and stucco clad the building. The building features a pyramidal hip roof with boxed eaves Windows are wood with decorative upper sashes. A partial-width hipped porch has decorative supports.

Cultural Data

The 1930 and 1940 census records listed George Eckman as the owner and occupant of the house. George was the proprietor of a contracting company.

MERIDIAN AVENUE N

4516 MERIDIAN AVE N

Historic name: Unknown Secondary building: None

Year Built: ca. 2013 Style: No Style Status: Non Contributing Architect/Builder:

Unknown/Unknown

Parcel: 510000775 Plat: BALTIMORE THE ADD,

block 6 lots 21-22

Description

Built ca. 2013 according to the King County Assessor, this 5 story multifamily building features a concrete foundation supporting the platform structure. Cement fiber board clads the building. The building features a flat roof. Windows are vinyl.

Cultural Data

This building was constructed outside of the period of significance for the historic district.

4522 MERIDIAN AVE N

Historic name: Unknown Secondary building: None

Year Built: ca. 1970 Style: Modern Status: Non Contributing Architect/Builder:

Name of Property

KING COUNTY, WA

OMB No. 1024-0018

County and State

Unknown/Thornberg Construction Co.

Parcel: 510000785 Plat: BALTIMORE THE ADD,

block 6 lots 23-24

Description

Built ca. 1970 according to the King County Assessor, this 1.5 story Modern style multifamily building features a concrete foundation supporting the platform structure. Stucco clads the building. The building features a flat roof with eaves. Windows are aluminum.

Cultural Data

This building was constructed outside of the period of significance for the historic district.

4530A MERIDIAN AVE N

Historic name: Unknown Year Built: ca. 1985 Status: Non Contributing Secondary building: None Style: No Style Architect/Builder:

Unknown/Unknown

Parcel: 9134000000 Plat: NA, block N lots UNIT N-

01

Description

Built ca. 1985 according to the King County Assessor, this 3-story domestic multifamily building features a concrete foundation supporting the platform structure. Horizontal board clads the building. The building features a flat roof with parapet. Windows are vinyl.

Cultural Data

This building was constructed outside of the period of significance for the historic district.

4530B MERIDIAN AVE N

Historic name: Unknown Year Built: ca. 1985 Status: Non Contributing Secondary building: None Style: No Style Architect/Builder: Unknown/Unknown

Parcel: 9134000000 Plat: NA, block N lots UNIT N-

01

Description

Built ca. 1985 according to the King County Assessor, this 3-story multifamily building features a concrete foundation supporting the platform structure. Horizontal board clads the building. The building features a flat roof. Windows are vinyl.

Cultural Data

This building was constructed outside of the period of significance for the historic district.

4604 MERIDIAN AVE N

Historic name: Unknown Year Built: ca. 1906 Status: Contributing Secondary building: None Style: Classical Revival Architect/Builder: Unknown/Unknown

Parcel: 510000590 Plat: BALTIMORE THE ADD,

block 5 lots 9-10-11

Description

Built ca. 1906 according to the King County Assessor, this 1.5 story Classical Revival style house features a concrete foundation supporting the platform structure. Stucco and stone veneer clads the building. The building features a front gable roof with wood bargeboards and brackets. A partial-width gabled front porch has stucco-clad pillars on a low porch wall. A gabled bay window highlights multi-lite over one leaded wood windows. Windows are wood.

WALLINGFORD-MERIDIAN STREETCAR HISTORIC DISTRICT

Name of Property County and State

Cultural Data

The 1910 Census listed Louis L. Mackert as the owner and occupant of the house and employed as an architect. The 1920, 1903, 1940 census records listed Gilman T. Philbrick as the owner and occupant of the building and employed as a policeman for the City of Seattle.

4607 MERIDIAN AVE N

Historic name: Unknown Secondary building:

Contributing Parcel: 4083802630 Year Built: ca. 1919 **Style: Craftsman**

Architect/Builder: Unknown/Unknown Plat: LAKE UNION 2ND ADD.

block 16 lots 21 THRU 24

Description

Built ca. 1919 according to the King County Assessor, this 1.5 story Craftsman style house features a concrete foundation supporting the platform structure. Horizontal board clads the building. The building features a side gable roof with broad eaves, bargeboards, and brackets. A gabled dormer projects from the main slope of the roof. A full-width recessed porch is supported by wood posts. A basement level garage is present beneath the porch. Windows are wood.

Cultural Data

The 1920, 1930, and 1940 census records listed George L. Dow as the owner and occupant of the house and employed as a butcher with their own shop.

4608 MERIDIAN AVE N

Historic name: Wascher.

Frank, House

Secondary building: Non

Contributing

Parcel: 510000605

Year Built: ca. 1911

Style: Dutch Colonial Revival

Plat: BALTIMORE THE ADD,

block 5 lots 11-12

Status: Contributing

Status: Contributing

Architect/Builder: Unknown/Unknown

Status: Non Contributing

Architect/Builder:

Unknown/Unknown

Description

Built ca. 1911 according to the King County Assessor, this 1.5 story Dutch Colonial Revival style single family house has been converted to a multifamily dwelling. Wood clapboards and coursed wood shingles clad the building. The building features a gambrel roof with boxed eaves and rakeboards. A full-width recessed porch is supported by square pillars on a low porch wall. Windows are vinyl.

Cultural Data

The 1920 and 1930 Census listed Frank M. Wascher as the owner and occupant of the house. Frank was born in Germany and immigrated in 1883. Frank worked as a baker.

4611 MERIDIAN AVE N

Historic name: Davis, Addie,

House

Secondary building: Non

Contributing

Parcel: 4083802480

Year Built: ca. 1919

Style: Dutch Colonial Revival

Plat: LAKE UNION 2ND ADD,

block 16 lots 1-2-3-4

Description

Built ca. 1919 according to the King County Assessor, this 1.5 story Dutch Colonial Revival style single family house has been converted to a multifamily dwelling. Non-original wood lap siding clads the building. The building features a gambrel roof with boxed eaves. A partial-width porch is supported by clusters of wood posts on brick piers. Windows pillars on a low porch wall. Windows are vinyl in enlarged openings.

OMB No. 1024-0018

WALLINGFORD-MERIDIAN STREETCAR HISTORIC DISTRICT

Name of Property County and State

Cultural Data

The 1920 Census listed Addie Davis as the owner of the house. The 1920 Census listed Hewitt Wilson as the renter of the house. Hewitt worked as a professor for a university. The 1930 Census listed Ernest Norton as the renter of the house. Ernest worked as a manufacturer agent for a heating and plumbing supplies. The 1940 Census listed a Bradford as the renter of the house. They worked as a pipe fitter for the dry docks.

4612 MERIDIAN AVE N

Historic name: Unknown Secondary building: Non

Contributing

Parcel: 510000615

Year Built: ca. 1909

Style: Craftsman

Architect/Builder: Unknown/Unknown Plat: BALTIMORE THE ADD,

block 5 lots 13-14

Description

Built ca. 1909 according to the King County Assessor, this 1.5 story Craftsman style house features a concrete foundation supporting the platform structure. Vinvl clads the building and covers original window trim. The building features a front gable roof with moderate eaves, bargeboards, and brackets. A partial-width gabled porch has square pillars on a low porch wall. Windows are aluminum.

Cultural Data

The 1920 Census listed Ragner Bruhl as the owner of the house. Ragner was born in Sweden and immigrated in 1907. Ragner worked as a mechanic for a clocks. The 1930 Census listed William Legas as the renter of the house. William worked as a railway clerk for a steam railroad. The 1940 Census listed William Wisker as the owner of the house. William worked as a traffic department for the railroad.

4616 MERIDIAN AVE N

Historic name: Unknown Secondary building: None Year Built: ca. 1911 Style: Craftsman

Status: Contributing Architect/Builder: Unknown/Unknown

Status: Non Contributing

Parcel: 510000625 Plat: BALTIMORE THE ADD.

block 5 lots 14-15-16

Description

Built ca. 1911 according to the King County Assessor, this 1.5 story Craftsman style house features a concrete foundation supporting the platform structure. Coursed wood shingles and wood clapboards clad the building with half timbering and decorative stucco in the gable ends. A front gable roof has bargeboards, rafter tails, and large brackets. A partial-width gabled porch has square pillars on a low porch wall. A gabled bay window has large brackets beneath it. Windows are mostly 1:1 wood sash with some vinyl replacement.

Cultural Data

The 1920 Census listed John A. Watson as the owner and occupant of the house. John worked as a mechanic in a shipyard. The 1930 Census listed Louis Giraldin as the renter of the house. Louis worked as a printer for a printing company. The 1940 Census listed Lilllian Myers as the owner and occupant of the house. Lillian was born in Canada.

4617 MERIDIAN AVE N

Historic name: Unknown Secondary building:

Contributing

Parcel: 4083802475

Year Built: ca. 1919 Style: Colonial Revival

Status: Contributing Architect/Builder: Unknown/Unknown

Plat: LAKE UNION 2ND ADD,

block 16 lots 1-2-3-4

Description

Built ca. 1919 according to the King County Assessor, this 1.5 story Colonial Revival bungalow features a concrete foundation supporting the platform structure. Wood clapboards clad the building. The building features a clipped cross gable roof with boxed eaves, rakeboards, and eave returns. A centered gabled porch hood with eave returns and a curved

OMB No. 1024-0018

WALLINGFORD-MERIDIAN STREETCAR HISTORIC DISTRICT

Name of Property County and State

ceiling is supported on large modillions. Windows are vinyl in the original openings.

Cultural Data

The 1930 Census listed Bert Supplee as the owner and occupant of the building. Bert worked as a grocer for a grocery store. The 1940 Census listed Ellen Supplee as the owner and occupant of the house.

4703 MERIDIAN AVE N

Historic name: Unknown Year Built: ca. 1947 Status: Non Contributing

Secondary building: None Style: Minimal Traditional Architect/Builder: Unknown/Unknown

Parcel: 4083801463 Plat: LAKE UNION 2ND ADD,

block 9 lots 22-23-24

Description

Built ca. 1947 according to the King County Assessor, this 1 story Minimal Traditional style house features a concrete foundation supporting the platform structure. Brick clads the building. The building features a pyramidal hip roof. Windows are aluminum.

Cultural Data

This building was constructed outside of the period of significance for the historic district.

4709 MERIDIAN AVE N

Historic name: Unknown Year Built: ca. 1910 Status: Contributing Secondary building: None Style: Classical Revival Architect/Builder: Unknown/Unknown

Parcel: 4083801464 Plat: LAKE UNION 2ND ADD,

block 9 lots 22-23-24

Description

Built ca. 1910 according to the King County Assessor, this 1.5 story Classical Revival style house features a concrete foundation supporting the platform structure. Coursed wood shingles clad the building. The building features a cross gable roof with broad eaves, bargeboards, and brackets. A partial-width recessed porch is supported by paired wood posts with capitals. Windows are primarily 1:1 wood sash.

Cultural Data

The 1920 Census listed Leander Palm as the owner and occupant of the house. Leander was born in Finland and immigrated in 1881. Leander worked as a farmer but by 1920 was retired. The 1930 Census listed Bert Shutt as the owner and occupant of the house. Bert worked as an electrician for a light power company. The 1940 Census listed Loron Hassenpflug as the renter of the house. Loron worked as a driver of an armored car.

4711 MERIDIAN AVE N

Historic name: Unknown
Secondary building: None
Style: Craftsman
Style: Craftsman
Architect/Builder:
Unknown/Unknown

Parcel: 4083801280 Plat: LAKE UNION 2ND ADD,

block 9 lots 1-2-3

Description

Built ca. 1920 according to the King County Assessor, this 1.5 story Craftsman style house features a concrete foundation supporting the platform structure. Raked cedar shakes clad the building. The building features a side gable roof with broad eaves and brackets. A shed roof dormer projects from the front slope of the roof. A partial-width gabled porch is supported wood posts on brick piers. Windows are multi-lite over one wood sash. A basement level garage is present on the main elevation.

OMB No. 1024-0018

Name of Property County and State

Cultural Data

The 1930 Census listed Florence Geitzen as the owner and occupant of the house. Florence worked as a dentist for a dental office. The 1940 Census listed Mary Shutt as the owner and occupant of the house.

4717 MERIDIAN AVE N

Historic name: Unknown Year Built: ca. 1920 Status: Contributing Secondary building: None Style: Colonial Revival Architect/Builder: Unknown/Unknown

Parcel: 4083801285 Plat: LAKE UNION 2ND ADD,

block 9 lots 1-2-3

Description

Built ca. 1920 according to the King County Assessor, this 1.5 story Colonial Revival style house features a concrete foundation supporting the platform structure. Wood clapboards clad the building. The building features a side gable roof with eave returns. Two gabled dormers with eave returns project from the front slope of the roof. A partial-width gabled porch is supported by paired wood posts. Windows are vinyl.

Cultural Data

The 1940 Census listed Estelle Barnes as the owner and occupant of the house. Estelle worked as a saleslady at a retail department store.

4809 MERIDIAN AVE N

Historic name: Unknown
Secondary building: None
Style: Colonial Revival
Style: Colonial Revival
Architect/Builder:
Unknown/Unknown

Parcel: 4083801245 Plat: LAKE UNION 2ND ADD, block 8 lots 21 THRU 24

Description

Built ca. 1920 according to the King County Assessor, this 1.5 story Colonial Revival bungalow features a concrete foundation supporting the platform structure. Raked cedar shingles clad the building. The building features a side gable roof with boxed eaves. A partial-width centered gabled porch is supported by tapered posts with capitols. The porch roof has eave returns with a curved ceiling. Windows are wood.

Cultural Data

The 1930 Census listed Leon Spaulding as the household head with a household size of 4. They rented the house. The household head was born in Iowa. The household head worked as an engineer for a pipe factory. The 1940 Census listed Napoleon Martineau as the owner and occupant of the house. Napoleon was born in Canada.

4811 MERIDIAN AVE N

Historic name: Unknown Year Built: ca. 1906 Status: Non Contributing Secondary building: None Style: Classical Revival Architect/Builder: Unknown/Unknown

Parcel: 4083801080 Plat: LAKE UNION 2ND ADD,

block 8 lots 1-2

Description

Built ca. 1906 according to the King County Assessor, this 1.5 story Classical Revival style house features a concrete foundation supporting the platform structure. Horizontal boards and coursed wood shingles clad the building. The building features a front gable roof. Large shed roof dormers project from the roof slopes. A full-width porch has wood posts. Windows are vinyl.

Cultural Data

The 1910 Census listed H.A. Howells as occupant of the house. They were born in Wales and immigrated in 1880. They worked as a farmer. The 1920 Census listed Edward A. Waller as the renter of the building. Edward worked as a

OMB No. 1024-0018

WALLINGFORD-MERIDIAN STREETCAR HISTORIC DISTRICT

Name of Property

KING COUNTY, WA

OMB No. 1024-0018

County and State

commercial traveler for an undertaker. The 1930 and 1940 census records listed Emil Baumann as the owner and occupant of the house. Emil was born in Switzerland and immigrated in 1910. Emil worked as an accountant for a contractor.

4817 MERIDIAN AVE N

Historic name: Unknown Year Built: ca. 1906 Status: Non Contributing

Secondary building: None Style: Craftsman Architect/Builder: Unknown/Unknown

Parcel: 4083801075 Plat: LAKE UNION 2ND ADD,

block 8 lots 1-2

Description

Built ca. 1906 according to the King County Assessor, this 1.5 story Craftsman style house features a concrete foundation supporting the platform structure. Fiber cement board clads the building. The building features a front gable roof with brackets. A large shed dormer projects from one of the roof slopes. A partial-width recessed porch is supported by a wood pillar and has an added deck. Windows are vinyl.

Cultural Data

The 1910 and 1920 census records listed Elliott (E.G.) Stewart as the renter of the house. They were born in Ireland and immigrated in 1860. They worked as a clerk for a dry goods store. The 1940 Census listed Albert Hanson as the renter of the house. Albert was born in Canada.

4907 MERIDIAN AVE N

Historic name: Unknown Year Built: ca. 1906 Status: Non Contributing

Secondary building: None Style: No Style Architect/Builder: Unknown/Unknown

Parcel: 4083800160 Plat: LAKE UNION 2ND ADD.

block 1 lots 23-24

Description

Built ca. 1906 according to the King County Assessor, this 2-story house features a concrete foundation supporting the platform structure. Horizontal board and coursed shingles clad the building. The building features a hip roof. Windows are wood. The large 2-story addition dwarfs the original 1-story bungalow as the house was originally constructed.

Cultural Data

The 1910 and 1920 census records listed Jesse (J.A.) Barton as the owner and occupant of the house. They worked as a contractor and builder and later a blacksmith for a shop. The 1930 Census listed Benjamin Burrimond as the renter of the house. Benjamin was born in England and immigrated in 1888. Benjamin worked as a janitor for a laundry. The 1940 Census listed Sigvard Spurkland as the renter of the house. Sigvard was born in Norway and worked as a sheet metal worker at an airplane factory.

SUNNYSIDE AVENUE N

4507 SUNNYSIDE AVE N

Historic name: Unknown Year Built: ca. 1991 Status: Non Contributing Secondary building: None Style: No Style Architect/Builder: Unknown/Unknown

Parcel: 510001109 Plat: BALTIMORE THE ADD,

block 8 lots 11-12

Description

Built ca. 1991 according to the King County Assessor, this 2.5 story multifamily building features a concrete foundation supporting the platform structure. Cement fiber board clads the building. The building features a side gable roof. Windows are vinyl.

Name of Property County and State

Cultural Data

This building was constructed outside of the period of significance for the historic district.

4512 SUNNYSIDE AVE N

Historic name: Unknown Year Built: ca. 1962 Status: Non Contributing Secondary building: None Style: Modern Architect/Builder: Unknown/Unknown

Parcel: 510001380 Plat: BALTIMORE THE ADD,

block 9 lots 18-19-20

Description

Built ca. 1962 according to the King County Assessor, this 1 story Modern style domestic multifamily building features a concrete foundation supporting the platform structure. Horizontal board clads the building. The building features a front gable roof. Windows are aluminum.

Cultural Data

This building was constructed outside of the period of significance for the historic district.

4516 SUNNYSIDE AVE N

Historic name: Unknown Year Built: ca. 1959 Status: Non Contributing

Secondary building: None Style: Modern Architect/Builder: Unknown/Unknown

Parcel: 510001391 Plat: BALTIMORE THE ADD,

block 9 lots 20-21

Description

Built ca. 1959 according to the King County Assessor, this 2-story Modern style multifamily building features a concrete foundation supporting the platform structure. Stucco clads the building. The building features a front gable roof. Windows are vinyl.

Cultural Data

This building was constructed outside of the period of significance for the historic district.

4520 SUNNYSIDE AVE N

Historic name: Unknown Year Built: ca. 1964 Status: Non Contributing Secondary building: None Style: Modern Architect/Builder:

econdary building: None Style: Modern Architect/Builder:
Unknown/Unknown

Parcel: 510001400 Plat: BALTIMORE THE ADD,

block 9 lots 22-23

Description

Built ca. 1964 according to the King County Assessor, this 1 story Modern style multifamily building features a concrete foundation supporting the platform structure. Stucco clads the building. The building features a flat roof with parapet. Windows are vinyl.

Unknown/Unknown

Cultural Data

This building was constructed outside of the period of significance for the historic district.

4523 SUNNYSIDE AVE N

Historic name: Unknown Year Built: ca. 1914 Status: Non Contributing Secondary building: Non Style: Classical Revival Architect/Builder:

Contributing
Parcel: 510001080 Plat: BALTIMORE THE ADD.

block 8 lots 5-6

232

OMB No. 1024-0018

Name of Property County and State

Description

Built ca. 1914 according to the King County Assessor, this 1 story Classical Revival style house features a concrete foundation supporting the platform structure. Horizontal board clads the building. The building features a hip roof with boxed eaves. A partial-width hipped porch has wood pillars. Windows are vinyl. A detached garage is present at the back of the parcel.

Cultural Data

The 1920 Census listed Emma Myers as the owner and occupant of the house. Emma worked as a merchant for a grocery store. The 1930 Census listed James Curtis as the owner and occupant of the house. James worked as a machinist for a machine factory. The 1940 Census listed Peter Grunther as the owner and occupant of the house. Peter worked as a bridge man for the City of Seattle.

4524 SUNNYSIDE AVE N

Historic name: Unknown Secondary building: Non

Contributing

Parcel: 510001415

Year Built: ca. 1914 Style: Craftsman

Plat: BALTIMORE THE ADD,

block 9 lots 24-25

Description

Built ca. 1914 according to the King County Assessor, this 1.5 story Craftsman style house features a concrete foundation supporting the platform structure. Shingles clad the building. The building features a side gable roof with a false gable dormer. Windows are wood. A partial-width porch has tapered wood posts on piers.

Cultural Data

The 1930 Census listed Andrew Swenson as the owner and occupant of the house. Andrew was born in Norway and immigrated in 1906. Andrew worked as a salesman for a men's clothing store. The 1940 Census listed Florence Lister as the owner and occupant of the house. Florence was born in England and worked as a housekeeper at a private home.

4527 SUNNYSIDE AVE N

Historic name: Unknown Secondary building: Non

Contributing

Parcel: 510001070

Year Built: ca. 1907 Style: No Style

Plat: BALTIMORE THE ADD.

block 8 lots 3-4

Description

Built ca. 1907 according to the King County Assessor, this 1.5 story, house features a concrete foundation supporting the platform structure. Shingles clads the building. The building features a side gable roof. Windows are vinyl. The house appears to have an addition or enclosed porched.

Cultural Data

The 1910 Census listed James M. Stuart as the renter of the house. James worked as a carpenter for a house. The 1920, 1930, and 1940 census records listed Grace Lohrer as the owner and occupant of the house. Grace worked as a timekeeper for a factory.

4528 SUNNYSIDE AVE N

Historic name: Unknown Secondary building:

Contributing

Parcel: 510001425

Year Built: ca. 1914

Style: Craftsman

Status: Contributing Architect/Builder: Unknown/Unknown

Status: Contributing

Unknown/Unknown

Status: Non Contributing

Architect/Builder:

Unknown/Unknown

Architect/Builder:

Plat: BALTIMORE THE ADD,

block 9 lots 25-26-27

Description

Built ca. 1914 according to the King County Assessor, this 1.5 story Craftsman style house features a concrete foundation

OMB No. 1024-0018

WALLINGFORD-MERIDIAN STREETCAR HISTORIC DISTRICT

Name of Property

KING COUNTY, WA

OMB No. 1024-0018

County and State

supporting the platform structure. Horizontal board clads the building. The building features a cross gable roof with bargeboards and brackets. A full-width gabled porch has paired posts on piers. Windows are wood.

Cultural Data

The 1930 Census listed Lynn Fell as the owner and occupant of the house. Lynn worked as a driver for a taxi cab. The 1940 Census listed Elizabeth Fall as the owner and occupant of the house. Elizabeth was born in Canada.

4532 SUNNYSIDE AVE N

Historic name: Oertel, George, Year Built: ca. 1909

Status: Contributing

House

Secondary building: Non

Style: Queen Anne

Architect/Builder: Unknown/Unknown

Contributing Parcel: 510001440

Plat: BALTIMORE THE ADD,

block 9 lots 27-28

Description

Built ca. 1909 according to the King County Assessor, this 1.5 story Queen Anne style house features a concrete foundation supporting the platform structure. Horizontal board clads the building. The building features a complex roof with with rakeboards and eave returns. Windows are wood and vinyl. A partial-width recessed porch has wood pillars with a turned post balustrade.

Cultural Data

The 1910 and 1920 census records listed George Oertel as the owner and occupant of the house. George was born in Germany and immigrated in 1885. George worked as a stonecutter for a marble works. The 1930 and 1940 census records listed Richard Ryan as the owner and occupant of the house. Richard worked as a mail carrier at the U.S. Postal Service.

4533 SUNNYSIDE AVE N

Historic name: Unknown Secondary building: Non

Contributing

Parcel: 510001060

Year Built: ca. 1908 **Style: Craftsman**

Status: Contributing Architect/Builder: Unknown/Unknown

Plat: BALTIMORE THE ADD,

block 8 lots 1-2

Description

Built ca. 1908 according to the King County Assessor, this 1.5 story Craftsman style house features a unknown foundation supporting the platform structure. Horizontal board clads the building. The building features a front gable roof withbrackets and bargeboards. Windows are wood. A full-width porch has wood posts.

Cultural Data

The 1910 Census listed Harriet Grover as the owner and occupant of the house. The 1920 and 1930 census records listed William J. Terry as the owner and occupant of the house. The 1940 Census listed Raymond Johnson as the owner and occupant of the house. Raymond worked as a clerk for the PWA government.

4600 SUNNYSIDE AVE N

Historic name: Unknown Secondary building: None Year Built: ca. 1962 Style: Neo-Tudor

Status: Non Contributing Architect/Builder: Unknown/Unknown

Parcel: 510000140 Plat: BALTIMORE THE ADD.

block 2 lots PORTION

Description

Built ca. 1962 according to the King County Assessor, this 2-story Neo-Tudor style religious facility building features a concrete foundation supporting the platform structure. Brick clads the building. The building features a front gable roof. Windows are wood.

WALLINGFORD-MERIDIAN STREETCAR HISTORIC DISTRICT

Name of Property County and State

Cultural Data

This building was constructed outside of the period of significance for the historic district.

4603 SUNNYSIDE AVE N

Historic name: Unknown Year Built: ca. 1918 Status: Contributing Secondary building: None Style: No Style Architect/Builder: Unknown/Unknown

Parcel: 510000245 Plat: BALTIMORE THE ADD,

block 3 lots 6-7-8

Description

Built ca. 1918 according to the King County Assessor, this 1 story Craftsman style house features a concrete foundation supporting the platform structure. Cement fiber board clads the building. The building features a front gable roof with a front gable projection. Windows are wood. A partial-width recessed porch has decorative supports.

Cultural Data

The 1920 Census listed James Mullin as the owner and occupant of the house. James was born in Ireland and immigrated in 1909. James worked as a salesman for a hardware company. The 1920 Census listed James Campbell as the renter of the house. James was born in Ireland and immigrated in 1914. James worked as a clerk for a jobbing house. The 1930 Census listed Everett Smith as the occupant of the house. Everett worked as a merchandise clerk for a department store. The 1940 Census listed John Scott as the renter of the house. John worked as a baker at a bakery.

4607 SUNNYSIDE AVE N

Historic name: Underhill, Year Built: ca. 1910 Status: Contributing

Frank, House

Secondary building: None Style: Classical Revival Architect/Builder: Unknown/Unknown

Parcel: 510000225 Plat: BALTIMORE THE ADD,

block 3 lots 5-6

Description

Built ca. 1910 according to the King County Assessor, this 1.5 story Classical Revival style house Built ca. 1910 according to the King County Assessor, this 1.5 story Classical Revival style house features a unknown foundation supporting the platform structure. Horizontal board clads the building. The building features a side gable roof with decorative bargeboards and eave returns. Windows are vinyl. A partial-width gabled porch has wood pillars.

Cultural Data

The 1920 and 1930 census records listed Frank H. Underhill as the owner and occupant of the house. Frank worked as a stenographer for City Hall and later an accountant for the City health department. The 1940 Census listed Edwin Gross as the renter of the house. Edwin worked as an auto salesman for a motor company.

4608 SUNNYSIDE AVE N

Historic name: Unknown Year Built: ca. 1911 Status: Contributing Secondary building: None Style: Classical Revival Architect/Builder: Unknown/Unknown

Parcel: 510000165 Plat: BALTIMORE THE ADD,

block 2 lots 11-12

Description

Built ca. 1911 according to the King County Assessor, this 1.5 story Classical Revival style house features a concrete foundation supporting the platform structure. Wood clapboards and coursed wood shingles clad the building. The building features a hip roof with broad eaves. A full-width recessed porch is supported by wood pillars on a porch wall. Windows are wood.

OMB No. 1024-0018

Name of Property County and State

Cultural Data

The 1930 Census listed Howard Yapp as the renter of the house. Howard was born in Canada and immigrated in 1886. Howard worked as a bookkeeper for a flour mill. The 1940 Census listed Edna Howard as the owner and occupant of the house. Edna worked as a piano teacher.

4610 SUNNYSIDE AVE N

Historic name: Unknown Year Built: ca. 1910 Status: Contributing Secondary building: None Style: Classical Revival Architect/Builder: Unknown/Unknown

Parcel: 510000175 Plat: BALTIMORE THE ADD,

block 2 lots 13-14

Description

Built ca. 1910 according to the King County Assessor, this 1.5 story Classical Revival style house features a concrete foundation supporting the platform structure. Wood clapboards and coursed wood shingles clad the building. The building features a hip roof with broad eaves. A full-width recessed porch is supported by wood pillars on a porch wall. Windows are wood.

Cultural Data

The 1920 Census listed Peter Midholm as the owner and occupant of the house. Peter was born in Sweden and immigrated in 1876. Peter worked as an engineer for a gas company. The 1930 and 1940 census records listed Emma Carlson as the owner and occupant of the house.

4611 SUNNYSIDE AVE N

Historic name: Margraf, John, Year Built: ca. 1911 Status: Non Contributing

House

Secondary building: None Style: Craftsman Architect/Builder: Unknown/Unknown

Parcel: 510001100 Plat: BALTIMORE THE ADD,

block 8 lots 9-10

Description

Built ca. 1911 according to the King County Assessor, this 1.5 story Craftsman style house features a unknown foundation supporting the platform structure. Vinyl clads the building. The building features a clipped side gable roof with bargeboards and brackets. Windows are aluminum or vinyl in the original openings. A partial-width clipped gable porch is on the main elevation. A basement-level garage is present beneath the porch on the main elevation.

Cultural Data

The 1920 Census listed John Margraf as the owner and occupant of the house. John worked as a switchman for a railroad. The 1930 and 1940 census records listed Harry Sebernick as the owner and occupant of the house. Harry worked as a police officer for the City of Seattle.

4614 SUNNYSIDE AVE N

Historic name: Unknown Year Built: ca. 1913 Status: Contributing Secondary building: Style: Craftsman Architect/Builder: Unknown/Unknown

Parcel: 510000185 Plat: BALTIMORE THE ADD,

block 2 lots 15-16

Description

Built ca. 1913 according to the King County Assessor, this 1.5 story Craftsman style house features a unknown foundation supporting the platform structure. Shingles clads the building. The building features a front gable roof with decorative bargeboards. Windows are wood. A full-width gabled porch is supported by battered pillars.

OMB No. 1024-0018

Name of Property County and State

Cultural Data

The 1920 Census listed Raymond Theron as the owner and occupant of the house. Raymond worked as an owner for a lumber company. The 1930 and 1940 census records listed Edward Cornell as the owner and occupant of the house. Edward worked as a salesman for an oil company.

4617 SUNNYSIDE AVE N

Historic name: Unknown Secondary building:

Contributing

Parcel: 510000200

Year Built: ca. 1911 **Style: Classical Revival**

Plat: BALTIMORE THE ADD.

block 3 lots 1-2-3

Description

Built ca. 1911 according to the King County Assessor, this 1.5 story Classical Revival style house features a concrete block foundation supporting the platform structure. Wood lap siding clads the building. The building features a front gable roof. Windows are 1:1 wood sash. A partial-width hipped porch has slender porch supports.

Cultural Data

The 1920 Census listed Ingeborg Tone as the owner and occupant of the house. Ingeborg was born in Norway and immigrated in 1903. The 1930 Census listed Christian Jordal as the renter of the house. Christian was born in Norway and immigrated in 1901. Christian worked as a painter for a contractor. The 1940 Census listed Jacob Hellestad as the owner and occupant of the house. Jacob was born in Norway and worked in painting and decorating as owner of the business.

4620 SUNNYSIDE AVE N

Historic name: Holmes,

George, House

Secondary building: None

Parcel: 3454000075

Year Built: ca. 1922 Status: Contributing

Style: Dutch Colonial Revival Architect/Builder: Unknown/Unknown

Plat: HOPE ADD, block lots 15

Description

Built ca. 1922 according to the King County Assessor, this 1.5 story Dutch Colonial Revival style house features a concrete foundation supporting the platform structure. Lap siding clads building. The building features a gambrel roof. Windows are vinyl in the original openings.

Cultural Data

The 1930 Census listed George Holmes as the owner and occupant of the house. George was born in Canada and immigrated in 1892. George worked as a police officer for the City of Seattle.

4624 SUNNYSIDE AVE N

Historic name: Unknown Secondary building: None

Parcel: 3454000070

Year Built: ca. 1922 Style: Craftsman

Status: Contributing Architect/Builder: Unknown/Unknown

Status: Contributing

Unknown/Unknown

Architect/Builder:

Plat: HOPE ADD, block lots

14-15

Description

Built ca. 1922 according to the King County Assessor, this 1.5 story Craftsman style house features a concrete foundation supporting the platform structure. Wood lap siding and coursed shingles clad building. The building features a cross gable roof with bargeboards and brackets. A partial-width gabled porch has wood posts on brick piers. Windows are wood multilite sash. A basement-level garage is present beneath the porch on the main elevation.

Cultural Data

The 1930 Census listed Jane Williams as the renter of the house. Jane was born in Wales and immigrated in 1887.

OMB No. 1024-0018

Name of Property County and State

4628 SUNNYSIDE AVE N

Historic name: Thompson, Year Built: ca. 1922 Status: Contributing

Oscar, House

Secondary building: None Style: Craftsman Architect/Builder: Unknown/Unknown

Parcel: 3454000065 Plat: HOPE ADD, block lots

13-14

Description

Built ca. 1922 according to the King County Assessor, this 1.5 story Craftsman style house features a concrete foundation supporting the platform structure. Horizontal board clads the building. The building features a cross gable roof. Windows are wood. A full-width recessed porch has brick piers. A basement-level garage is present beneath the porch on the main elevation.

Cultural Data

The 1930 Census listed Oscar Thompson as the towner and occupant of the house. Oscar worked as a upholsterer for a department store. The 1940 Census listed James Barry as the renter of the house. James worked as an engineer at a telephone company.

4632 SUNNYSIDE AVE N

Historic name: Unknown Year Built: ca. 1922 Status: Contributing Secondary building: Style: Colonial Revival Architect/Builder: Unknown/Unknown

Parcel: 3454000060 Plat: HOPE ADD, block lots

12-13

Description

Built ca. 1922 according to the King County Assessor, this 1.5 story Colonial Revival style house features a concrete foundation supporting the platform structure. Horizontal board clads the building. The building features a side gable roof with eave returns and gabled dormers. A gabled partial-width porch has a curved ceiling and columns on battered piers. Windows are wood. A basement-level garage is present beneath the porch on the main elevation.

Cultural Data

The 1930 and 1940 census records listed Guy Bower as the owner and occupant of the house. Guy worked as a traveling salesman of their own auto concern.

4636 SUNNYSIDE AVE N

Historic name: Unknown Year Built: ca. 1922 Status: Non Contributing Secondary building: None Style: No Style Architect/Builder: Unknown/Unknown

Parcel: 3454000055 Plat: HOPE ADD, block lots

11-12

Description

Built ca. 1922 according to the King County Assessor, this 1.5 story, house features a brick foundation supporting the platform structure. Shingles clads the building. The building features a gambrel roof. Windows are aluminum clad casements. The house has been reclad, the porch infilled, and a second story balcony added above the porch. A basement-level garage is present beneath the porch on the main elevation.

Cultural Data

The 1930 Census listed Robert Davis as the owner and occupant of the house. Robert worked as a salesman for a rubber factory. The 1940 Census listed Christina Deputy as the renter of the house. Christina was born in Canada.

4640 SUNNYSIDE AVE N

Historic name: DeBruler Year Built: ca. 1922 Status: Contributing

OMB No. 1024-0018

Name of Property County and State

House

Secondary building: None Style: Craftsman Architect/Builder: Unknown/Unknown

Parcel: 3454000050 Plat: HOPE ADD, block lots

10-11

Description

Built ca. 1922 according to the King County Assessor, this 1.5 story Craftsman style house features a concrete foundation supporting the platform structure. Horizontal board clads the building. The building features a side gable roof with rafter tails. Windows are wood. A partial-width gabled porch has wood pillars on brick piers. A basement-level garage is present beneath the porch on the main elevation.

Cultural Data

The 1930 Census listed Lully DeBruler as the owner and occupant of the house. Lully worked as a salesman at a wholesale grocery. The 1940 Census listed Bessie DeBruler as the owner and occupant of the house. Bessie worked as a forelady at a potato chip factory.

4644 SUNNYSIDE AVE N

Historic name: Unknown Year Built: ca. 1922 Status: Non Contributing

Secondary building: None Style: No Style Architect/Builder: Unknown/Unknown

Parcel: 3454000045 Plat: HOPE ADD, block lots 9-

10

Description

Built ca. 1922 according to the King County Assessor, this 2-story house features a concrete foundation supporting the platform structure. Cement fiber board clads the building. The building features a front gable roof. Windows are aluminum in enlarged openings. A partial-width gabled porch has wood posts.

Cultural Data

The 1930 and 1940 census records listed Ernest Keene as the owner and occupant of the house. Ernest worked as an agent for an insurance office and later the owner of a cleaning company.

4648 SUNNYSIDE AVE N

Historic name: Unknown Year Built: ca. 1922 Status: Contributing Secondary building: Non Style: Craftsman Architect/Builder: Unknown/Unknown

Parcel: 3454000040 Plat: HOPE ADD, block lots

44417

Description

Built ca. 1922 according to the King County Assessor, this 2.5 story Craftsman style house features a concrete foundation supporting the platform structure. Wood clapboards and coursed wood shingles clad the building. The building features a front gable roof with brackets and bargeboards. Windows are wood. A partial-width gabled porch features paired wood posts on brick piers.

Cultural Data

The 1930 Census listed Patrick McGlinchy as the owner and occupant of the house. Patrick was born in Ireland and immigrated in 1909. Patrick worked as a steel melter for a steel mill. The 1940 Census listed Harry Peterson the owner and occupant of the house. Harry worked as an auto electrician for an appliance company.

4649 SUNNYSIDE AVE N

Historic name: Home of the Year Built: 1906 Status: NRHP Listed

Good Shepherd

Secondary building: NRHP Style: Neo-Classical Architect/Builder: Listed Unknown/Unknown

239

OMB No. 1024-0018

Name of Property County and State

Parcel: 825049102 Plat: Not Applicable

Description

Built in 1906 according to the National Register nomination, this 3.5 story Neo-Classical style building features a brick foundation supporting the platform structure. Brick clads the building. The building features a hip roof with prominent dormers. Windows are 1:1 wood sash. Pilasters, quoins, corbels, capitals, and a rusticated first floor decorate the building. Windows are wood.

Cultural Data

The Home of the Good Shepherd is individually listed to the NRHP. The Sisters of the Good Shepherd ran their home for young women for over 60 years. It is owned and operated by Historic Seattle, a historic preservation advocacy non-profit organization.

4652 SUNNYSIDE AVE N

Historic name: Gustafson, Year Built: ca. 1922 Status: Contributing

Otto, House

Secondary building: None Style: Craftsman Architect/Builder: Unknown/Unknown

Parcel: 3454000035 Plat: HOPE ADD, block lots 7-

8

Description

Built ca. 1922 according to the King County Assessor, this 1.5 story Craftsman style house features a concrete foundation supporting the platform structure. Horizontal board and coursed wood shingles clad the building. The building features a side gable roof with broad eaves, brackets, and bargeboards. Windows are wood. A partial-width gabled porch has square pillars on battered brick piers.

Cultural Data

The 1930 Census listed Otto Gustafson as the owner and occupant of the house. Otto was born in Sweden and immigrated in 1910. Otto worked as a brick setter for a brick plant. The 1940 Census listed Ernest Deal as the owner and occupant of the house. Ernest worked as state patrol for the State of Washington.

4656 SUNNYSIDE AVE N

Historic name: Unknown Year Built: ca. 1922 Status: Contributing Secondary building: None Style: No Style Architect/Builder: Unknown/Unknown

Parcel: 3454000030 Plat: HOPE ADD, block lots 6-

7

Description

Built ca. 1922 according to the King County Assessor, this 2-story Colonial Revival house features a concrete foundation supporting the platform structure. Horizontal boards and shingles clad the building. The building features a cross gable roof. Windows are wood. The front porch has been altered from a curved roof to a gable roof.

Cultural Data

The 1930 and 1940 census records listed Edwin Echern as the owner and occupant of the house. Edward was born in Norway and immigrated in 1902. Edward worked as a salesman for a real estate office.

4660 SUNNYSIDE AVE N

Historic name: Peterson, Year Built: ca. 1922 Status: Contributing

Russell, House

Secondary building: None Style: Colonial Revival Architect/Builder: Unknown/Unknown

Parcel: 3454000025 Plat: HOPE ADD, block lots 5-

6

OMB No. 1024-0018

Name of Property County and State

Description

Built ca. 1922 according to the King County Assessor, this 1 story Colonial Revival style bungalow features a concrete foundation supporting the platform structure. Shingles clads the building. The building features a clipped front gable roof with boxed eaves and eave returns Windows are multi-lite over one wood sash. A fanlight is present in the gable end. A partial-width arched roof porch is supported by classical columns. A pergola extends from the porch to another classical column on a brick pier.

Cultural Data

The 1930 Census listed Russell Peterson as the owner and occupant of the house. Russell worked as a staff accountant for a power and light company. The 1940 Census listed Albert Collins as the owner and occupant of the house. Albert worked as a conductor for the railroad.

4664 SUNNYSIDE AVE N

Historic name: Swanson, Ben, Year Built: ca. 1923 Status: Contributing

House

Secondary building: None Style: Craftsman Architect/Builder: Unknown/Unknown

Parcel: 3454000020 Plat: HOPE ADD, block lots 4-

5

Description

Built ca. 1923 according to the King County Assessor, this 1 story Craftsman style bungalow features a unknown foundation supporting the platform structure. Horizontal board and shingles clad the building. The building features a front gable roof with bargeboards. Windows are vinyl. A partial-width gabled porch is supported by wood posts.

Cultural Data

The 1930 and 1940 census records listed Ben Swanson as the owner and occupant of the house. Ben worked as a salesman for a hardware store and later a janitor at a school building. Ben was born in Sweden.

4668 SUNNYSIDE AVE N

Historic name: Unknown Year Built: ca. 1923 Status: Contributing Secondary building: Style: Craftsman Architect/Builder: Unknown/Unknown

Parcel: 3454000015 Plat: HOPE ADD, block lots 3-

4

Description

Built ca. 1923 according to the King County Assessor, this 1.5 story Craftsman style house features a unknown foundation supporting the platform structure. Asbestos shingles clad the building. The building features a side gable roof with bargeboards. Windows are wood. A partial-width gabled porch is supported by square posts on battered brick piers.

Cultural Data

The 1930 Census listed Emerson Knaier as the owner and occupant of the house. Emerson worked as a commercial traveler for a wholesale biscuit company. The 1940 Census listed Russel Peterson as the owner and occupant of the house. Russel worked as a credit manager for a light company.

4672 SUNNYSIDE AVE N

Historic name: Unknown Year Built: ca. 1921 Status: Contributing Secondary building: Style: Dutch Colonial Revival Architect/Builder: Unknown/Unknown

Parcel: 3454000006 Plat: HOPE ADD, block lots 1-

2-3

Description

Built ca. 1921 according to the King County Assessor, this 1.5 story Dutch Colonial Revival style house features a

OMB No. 1024-0018

WALLINGFORD-MERIDIAN STREETCAR HISTORIC DISTRICT

Name of Property

KING COUNTY, WA

OMB No. 1024-0018

County and State

unknown foundation supporting the platform structure. Wood lap siding clads the building. The building features a gambrel roof with eave returns and a shed roof dormer on the main elevation. Windows are wood multi-lite over one sash. A partial-width segmental arch porch is supported by classical columns. The front door is a 15-lite door flanked by 10-lite sidelights. A detached garage is present on the property.

Cultural Data

The 1930 Census listed Bertil Sandstedt as the owner and occupant of the house. Bertil worked for a bank. The 1940 Census listed Edith Landstedt as the owner and occupant of the house.

THACKERAY PLACE NE

4510 THACKERAY PL NE

Historic name: Keister,

Year Built: ca. 1909

Status: Non Contributing

Clinton, House

Style: No Style

Architect/Builder: Unknown/Unknown

Parcel: 8818400290

Secondary building: None

Plat: UNIVERSITY HILL TRS,

block 3 lots 3

Description

Built ca. 1909 according to the King County Assessor, this 2-story, commercial building features a concrete foundation supporting the platform structure. Cement fiber board clads the building. The building features a front gable roof. Windows are vinyl. The house has been altered.

Cultural Data

The 1910, 1920, 1930, and 1940 census records listed Clinton L. Keister as the owner and occupant of the house. Clinton worked as a solicitor for a wholesale fish company, then a shipping clerk for an oil company, a clerk for a gas station, and a plant man for an oil company.

4511 THACKERAY PL NE

Historic name: Unknown Secondary building: Non

Contributing Parcel: 8818400145 Year Built: ca. 2009 Style: No Style

Status: Non Contributing Architect/Builder: Unknown/Unknown

Plat: UNIVERSITY HILL TRS,

block 2 lots 6

Description

Built ca. 2009 according to the King County Assessor, this 2-story house features a concrete foundation supporting the platform structure. Vertical boards clad the building. The building features a flat roof with eaves. Windows are aluminum.

Cultural Data

This building was constructed outside of the period of significance for the historic district.

4514 THACKERAY PL NE

Historic name: Harrison,

Year Built: ca. 1909

Status: Non Contributing

Thomas, House

Secondary building: None Style: Craftsman Architect/Builder: Unknown/Unknown

Parcel: 8818400295

Plat: UNIVERSITY HILL TRS,

block 3 lots 4

Description

Built ca. 1909 according to the King County Assessor, this 1.5 story Craftsman style house features a concrete foundation supporting the platform structure. Horizontal board clads the building. The building features a front gable roof. Windows are vinyl. While the house retains elements of its Craftsman style, alterations have diminished its integrity.

WALLINGFORD-MERIDIAN STREETCAR HISTORIC DISTRICT

Name of Property County and State

Cultural Data

The 1910 Census listed Thomas D. Harrison as the owner and occupant of the house. Thomas worked as a lawyer for a clerk. The 1920 and 1930 census records listed Edwin Gilbert as the owner and occupant of the house. Edwin was born in Canada and immigrated in 1883. Edwin worked as a dentist for a general practice. The 1940 Census listed a John Gilbert as the owner and occupant of the house. John was born in Canada and worked as a dentist with their own practice.

4516 THACKERAY PL NE

Historic name: Unknown Year Built: ca. 1949 Status: Non Contributing

Secondary building: None Style: Minimal Traditional Architect/Builder: Unknown/Unknown

Parcel: 8818400300 Plat: UNIVERSITY HILL TRS,

block 3 lots 5

Description

Built ca. 1949 according to the King County Assessor, this 1 story Minimal Traditional style house features a concrete foundation supporting the platform structure. Horizontal board clads the building. The building features a hip roof. Windows are vinyl.

Cultural Data

This building was constructed outside of the period of significance for the historic district.

4517 THACKERAY PL NE

Historic name: Wilson, Harry, Year Built: ca. 1923 Status: Contributing

House

Secondary building: Style: Craftsman Architect/Builder: Unknown/Unknown

Parcel: 8818400150 Plat: UNIVERSITY HILL TRS.

block 2 lots 7

Description

Built ca. 1923 according to the King County Assessor, this 1 story Craftsman style bungalow features a unknown foundation supporting the platform structure. Horizontal board and coursed shingles clad the building. The building features a clipped gable roof with bargeboards and brackets. Windows are wood. A full-width clipped gable porch is supported by short wood posts on tall brick piers.

Cultural Data

The 1930 Census listed Harry L. Wilson the owner and occupant of the house. Harry worked as a salesman for an electric company. The 1940 Census listed Stephen Cain as the owner and occupant of the house. Stephen worked as a district man for a newspaper.

4520 THACKERAY PL NE

Historic name: Unknown Year Built: ca. 1948 Status: Non Contributing

Secondary building: Non Style: Minimal Traditional Architect/Builder: Unknown/Unknown

Parcel: 8818400305 Plat: UNIVERSITY HILL TRS,

block 3 lots 6

Description

Built ca. 1948 according to the King County Assessor, this 2-story Minimal Traditional style house features a concrete foundation supporting the platform structure. Horizontal board clads the building. The building features a front gable roof. Windows are vinyl.

Cultural Data

This building was constructed outside of the period of significance for the historic district.

OMB No. 1024-0018

Name of Property County and State

4521 THACKERAY PL NE

Historic name: Hecht, Year Built: ca. 1922 Status: Contributing

Howard, House

Secondary building: None Style: Craftsman Architect/Builder: Unknown/Unknown

Parcel: 8818400155 Plat: UNIVERSITY HILL TRS,

block 2 lots 8

Description

Built ca. 1922 according to the King County Assessor, this 1.5 story Craftsman style house features a concrete foundation supporting the platform structure. Wood clapboards clad the building. The building features a front gable roof with bargeboards and brackets. Windows are wood. A partial-width recessed porch has a short wood post on a brick pier.

Cultural Data

The 1930 Census listed Howard Hecht as the owner and occupant of the house. Howard worked as a credit man for a loans and mortgage company.

4525 THACKERAY PL NE

Historic name: Unknown Year Built: ca. 1913 Status: Contributing Secondary building: Style: Colonial Revival Architect/Builder: Unknown/Unknown

Parcel: 8818400160 Plat: UNIVERSITY HILL TRS,

block 2 lots 9

Description

Built ca. 1913 according to the King County Assessor, this 1.5 story Colonial Revival style house features a unknown foundation supporting the platform structure. Wood clapboards clad the building. The building features a cross gable roof with eave returns. Windows are multi-lite wood. A partial-width porch is supported by cladding-wrapped posts.

Cultural Data

The 1930 and 1940 census records listed Ralph Krause as the owner and occupant of the house. Ralph worked as a lumberman for a mill.

4526 THACKERAY PL NE

Historic name: Oden, Arthur, Year Built: ca. 1910 Status: Non Contributing

House

Secondary building: Non Style: No Style Architect/Builder: Contributing Unknown/Unknown

Parcel: 8818400310 Plat: UNIVERSITY HILL TRS,

arcer. 0010-00310 Flat. ONIVERSITE TILE TRO

block 3 lots 7

Description

Built ca. 1910 based on Census data, this 1.5 story, house features a unknown foundation supporting the platform structure. Horizontal board clads the building. The building features a front gable roof with decorative bargeboards. Windows are vinyl. A partial-width front porch has wood posts. A basement-level 2-car garage with a large deck has been added to the front of the house.

Cultural Data

The 1910 and 1920 census records listed Arthur L. Oden as the owner and occupant of the house. Arthur worked as a salesman for a retail hardware. The 1930 Census listed H. J. Eschwig as the owner and occupant of the house. They worked as a carpenter for a general work. The 1940 Census listed Eva Dowman the owner and occupant of the house. Eva worked as a manager for apartments.

4529 THACKERAY PL NE

Historic name: Eckford, Year Built: ca. 1911 Status: Contributing

OMB No. 1024-0018

Name of Property County and State

Walter, House

Secondary building: None Style: Classical Revival Architect/Builder:
Unknown/Unknown

Parcel: 8818400165 Plat: UNIVERSITY HILL TRS,

block 2 lots 10

Description

Built ca. 1911 according to the King County Assessor, this 1 story Classical Revival style bungalow features a unknown foundation supporting the platform structure. Horizontal board clads the building. The building features a hip roof with boxed eaves. Windows are wood. A partial-width recessed porch is present on the main elevation.

Cultural Data

The 1920 Census listed Walter S Eckford as the owner and occupant of the house. Walter worked as a pipe fitter in shipyards. The 1940 Census listed J. H. Josephson as the renter of the house. They were born in Sweden and worked as a tailor from their own home.

4530 THACKERAY PL NE

Historic name: Unknown Year Built: ca. 1920 Status: Contributing Secondary building: None Style: Craftsman Architect/Builder: Unknown/Unknown

Parcel: 8818400315 Plat: UNIVERSITY HILL TRS,

block 3 lots 8

Description

Built ca. 1920 according to the King County Assessor, this 1 story Craftsman style bungalow features a concrete foundation supporting the platform structure. Wood clapboards clad the building. The building features a cross gable roof. Windows are wood. A full-width recessed porch has squat tapered posts on tall brick piers. Stepped brick cheek walls flank the front steps.

Cultural Data

The 1930 and 1940 census records listed Elbert Barker as the owner and occupant of the house. Elbert worked as a salesman for a life insurance company and then a salesman of automobiles.

4533 THACKERAY PL NE

Historic name: Plamondon, Year Built: ca. 1923 Status: Contributing

Patrick, House

Secondary building: None Style: Colonial Revival Architect/Builder: Unknown/Unknown

Parcel: 8818400170 Plat: UNIVERSITY HILL TRS.

block 2 lots 11

DIOCK 2 IOIS

Description

Built ca. 1923 according to the King County Assessor, this 1 story Colonial Revival style bungalow features a concrete foundation supporting the platform structure. Horizontal board clads the building. The building features a clipped gable roof. Windows are wood. A partial-width clipped gable porch is supported by wood pillars.

Cultural Data

The 1930 and 1940 census records listed Patrick Norbert Plamondon as the owner and occupant of the house. Patrick worked as a representative for a text book publisher.

4534 THACKERAY PL NE

Historic name: Unknown
Secondary building: None
Style: Classical Revival
Style: Classical Revival
Architect/Builder:
Unknown/Unknown

Parcel: 8818400320 Plat: UNIVERSITY HILL TRS,

block 3 lots 9

OMB No. 1024-0018

Name of Property County and State

Description

Built ca. 1909 according to the King County Assessor, this 2-story Classical Revival style foursquare was constructed as a single-family building but converted to a multi-family dwelling. Wood clapboards and coursed shingles clad the building. The building features a hip roof with broad eaves and large corbels. A partial-width recessed porch shelters the front entrance. Windows are wood sash with decorative upper sashes.

Cultural Data

The 1910 Census listed W.G. Griffiths as the renter of the house. The 1920 Census listed Julia Ireland, a keeper for a boarding house; Gerald Adkins, an electrician in a shipyard born in England who immigrated in 1877; and Ella Wakefield, a teacher for a public school. The 1930 Census listed William Crosby as the renter of the house. William worked as a painter of houses. The 1940 Census listed a Lillian as the owner and occupant of the house. Lillian worked as a saleslady in real estate.

4535 THACKERAY PL NE

Historic name: DeKalb, John, Year Built: ca. 1906

House

Secondary building:

Contributing

Parcel: 8818400175

Style: Classical Revival

Plat: UNIVERSITY HILL TRS,

block 2 lots 12

Description

Built ca. 1906 according to the King County Assessor, this 2-story Classical Revival style house features a concrete foundation supporting the platform structure. Horizontal board clads the building. The building features a hip roof with boxed eaves. Windows are wood. A gabled porch is supported by wood posts. A bay window is a prominent feature on the main elevation. A basement/street-level garage is present at the front of the lot.

Cultural Data

The 1910 Census listed John C. DeKalb as the owner and occupant of the house. John worked as a solicitor for a wholesale grocery. The 1920, 1930, and 1940 census records listed Franklin Hackman as the owner and occupant of the house. Franklin worked as a lawyer for a general practice then an insurance office.

4536 THACKERAY PL NE

Historic name: Unknown
Secondary building: None

Year Built: ca. 1923
Status: Contributing
Architect/Builder:
Unknown/Unknown

Parcel: 8818400325 Plat: UNIVERSITY HILL TRS,

block 3 lots 10

Description

Built ca. 1923 according to the King County Assessor, this 1 story Craftsman style bungalow features a unknown foundation supporting the platform structure. Horizontal board clads the building. The building features a side gable roof with bargeboards and brackets. Windows are wood. A full-width recessed porch is present on the main elevation.

Cultural Data

The 1930 Census listed Monroe Moss as the renter of the house. Monroe worked as a manager for a laundry. The 1940 Census listed Arthur Loucks the renter of the house. Arthur worked as a packer at a transfer company.

4538 THACKERAY PL NE

Historic name: Foster, Year Built: ca. 1908 Status: Contributing

Thomas, House

Secondary building:

Contributing

Parcel: 8818400330

Style: Classical Revival

Architect/Builder: Unknown/Unknown

Status: Contributing

Architect/Builder:

Unknown/Unknown

Plat: UNIVERSITY HILL TRS,

block 3 lots 11

OMB No. 1024-0018

Name of Property County and State

Description

Built ca. 1908 according to the King County Assessor, this 2-story Classical Revival style house features a concrete foundation supporting the platform structure. Coursed wood shingles clad the building. The building features a hip roof with broad eaves and brackets. Windows are wood. A full-width hipped porch has wood posts on a shingle-clad porch wall.

Cultural Data

The 1910 and 1920 census records listed Thomas Foster as the owner and occupant of the house. Thomas worked as a detective for the United States, an agent for the U.S. Secret Service. The 1930 and 1940 census records listed Alfred Bennett as the owner and occupant of the house. Alfred was born in Canada and worked as a display manager for a retail store.

4541 THACKERAY PL NE

Historic name: McCarthy, Year Built: ca. 1924 Status: Contributing

Timothy, House

Secondary building: None Style: Craftsman Architect/Builder: Unknown/Unknown

Parcel: 8818400180 Plat: UNIVERSITY HILL TRS,

block 2 lots 13

Description

Built ca. 1924 according to the King County Assessor, this 1.5 story Craftsman style house features a concrete foundation supporting the platform structure. Horizontal board clads the building. The building features a clipped gable roof. Windows are wood. A partial-width gabled porch is supported by paired wood posts on battered brick piers. A basement-level garage is present on the main elevation.

Cultural Data

The 1930 and 1940 census records listed Timothy McCarthy as the owner and occupant of the house. Thomas worked as a clerk for the U.S. Postal Service.

4545 THACKERAY PL NE

Historic name: O'Brien, John Year Built: ca. 1906 Status: Contributing

and Ella, House
Secondary building: Style: Craftsman Architect/Builder:
Contributing Unknown/Unknown

Parcel: 8818400185 Plat: UNIVERSITY HILL TRS,

block 2 lots 14

Description

Built ca. 1906 according to the King County Assessor, this 1 story Craftsman style bungalow features a concrete foundation supporting the platform structure. Horizontal board clads the building. The building features a hip roof with broad eaves and brackets. Windows are wood. A partial-width gabled porch with wood posts on a porch wall. A square corner bay is present on the main elevation.

Cultural Data

The 1910, 1920, 1930 and 1940 census records listed John and Ella O'Brien as the owners and occupants of the house. John was born in Ireland and worked as an operator for a telegraph.

4546 THACKERAY PL NE

Historic name: Kemper, Leo, Year Built: ca. 1906 Status: Non Contributing

House

Secondary building: Non Style: Classical Revival Architect/Builder:

Contributing

Parcel: 8818400335 Plat: UNIVERSITY HILL TRS,

block 3 lots 12

Unknown/Unknown

OMB No. 1024-0018

Name of Property County and State

Description

Built ca. 1906 according to the King County Assessor, this 1.5 story Classical Revival style house features a concrete foundation supporting the platform structure. Cement fiber board clads the building. The building features a side gable roof. Windows are aluminum. The house has been significantly altered.

Cultural Data

The 1910 Census listed Alton Spofford as the renter of the house. Alton worked as a bookkeeper for an iron works. The 1920, 1930, and 1940 census records listed Leo Kemper as the owner and occupant of the house. Leo worked as a mechanic for a dry goods store, a interior decorator of houses, and a painter for a department store.

4549 THACKERAY PL NE

Historic name: Unknown Secondary building: Non

Contributing

Parcel: 8818400190

Year Built: ca. 1906 Style: Prairie

Plat: UNIVERSITY HILL TRS,

block 2 lots 15-16

Description

Built ca. 1906 according to the King County Assessor, this 2-story Prairie style house features a concrete foundation supporting the platform structure. Horizontal board clads the building. The building features a hip roof with boxed eaves and a frieze board above the 2nd story windows. Windows are wood. A partial-width porch has battered piers.

Cultural Data

The 1920 Census listed Lauritis Osterud as the owner and occupant of the house. They were born in Norway and immigrated in 1861. They worked as a contractor for houses. The 1930 Census listed Etta Iverson as the renter of the house. Etta was born in Norway and immigrated in 1890. Etta worked as a housework for a private home. The 1940 Census listed Nena Osterud as the renter of the house. Nena worked as a dietician for the County hospital.

4550 THACKERAY PL NE

Historic name: Unknown Secondary building: None

Parcel: 8818400340

Year Built: ca. 1922 Style: Colonial Revival

Plat: UNIVERSITY HILL TRS.

block 3 lots 13

Description

Built ca. 1922 according to the King County Assessor, this 1.5 story Colonial Revival style house features a concrete foundation supporting the platform structure. Horizontal board clads the building. The building features a side gable roof with a gabled dormer. Windows are wood. A partial-width gabled porch hood is carried on large corbels. A basement-level garage is present on the main elevation.

Cultural Data

The 1930 Census listed Melvin Sylliaagen as the owner and occupant of the house. Melvin worked as a civil engineer for building construction. The 1940 Census listed Alexander Fleming as the owner and occupant of the house. Alexander worked as an examiner at an insurance company.

4553 THACKERAY PL NE

Historic name: Rogers, Boyd,

House

Secondary building:

Contributing

Parcel: 8818400195

Year Built: ca. 1919

Style: Craftsman

Plat: UNIVERSITY HILL TRS,

block 2 lots 16-17

Status: Contributing Architect/Builder:

Unknown/Unknown

Status: Contributing Architect/Builder:

Unknown/Unknown

Status: Contributing

Architect/Builder: Unknown/

Boyd N. Rodgers

OMB No. 1024-0018

Name of Property County and State

Description

Built ca. 1919 according to the King County Assessor, this 1.5 story Craftsman style house features a unknown foundation supporting the platform structure. Horizontal board clads the building. The building features a front gable roof with bargeboards, brackets, and decorative craftsman bracing in the gable end. Windows are wood. A full-width gabled porch is supported by squat wood pillars on brick piers.

Cultural Data

The 1920 and 1930 census records listed Boyd Rogers as the owner and occupant of the house. Boyd worked as a cabinet maker with their own shop. The 1940 Census listed Gehard Pearson as the owner and occupant of the house. Gehard worked as a machinist for a marine company.

4554 THACKERAY PL NE

Historic name: Starlund, C. T., Year Built: ca. 1909 Status: Contributing

House

Secondary building: Style: Craftsman Architect/Builder: Contributing Unknown/Unknown

Parcel: 8818400345 Plat: UNIVERSITY HILL TRS,

block 3 lots 14

Description

Built ca. 1909 according to the King County Assessor, this 2-story Craftsman style domestic - single to multi building features a unknown foundation supporting the platform structure. Horizontal board clads the building. The building features a pyramidal hip roof. Windows are wood.

Cultural Data

The 1910 Census listed C. T. Starlund as the owner and occupant of the house. Starlund was born in Sweden and immigrated in 1880. They worked as a merchant for a general store. The 1930 Census listed William W. Ball as the owner and occupant of the house. William worked as a maker for a trunks. The 1940 Census listed George Elliott as the renter of the house. George worked as a salesman at an insurance company.

4558 THACKERAY PL NE

Historic name: Hipkoe, Max, Year Built: ca. 1909 Status: Contributing

House

Secondary building: Style: Craftsman Architect/Builder: Unknown/Unknown

Parcel: 8818400345 Plat: UNIVERSITY HILL TRS,

block 3 lots 15

Description

Built ca. 1909 according to the King County Assessor, this 2-story Craftsman style house features a concrete foundation supporting the platform structure. Wood clapboards clad the building. The building features a complex roof with bargeboards, brackets, and rafter tails. Windows are wood sash with some decorative upper sashes. A recessed porch is supported by a wood pillar on a low porch wall.

Cultural Data

The 1910, 1920, 1930, and 1940 census records listed Max Hipkoe as the owner and occupant of the house. Max was born in Germany and immigrated in 1884. Max worked as an accountant and later a purchasing agent for the University of Washington.

4702 THACKERAY PL NE

Historic name: Burkland, Year Built: ca. 1908 Status: Contributing

John, House

Secondary building: Style: Classical Revival Architect/Builder: Contributing Unknown/Unknown

Parcel: 8818400355 Plat: UNIVERSITY HILL TRS,

OMB No. 1024-0018

Name of Property County and State

block 4 lots 1

Description

Built ca. 1908 according to the King County Assessor, this 2-story Classical Revival style foursquare house features a concrete foundation supporting the platform structure. Wood clapboards and coursed shingles clad the building. The building features a hip roof with broad eaves and rafter tails. Windows are vinyl but in the original openings. A partial-width hipped porch is supported by wood pillars on a low porch wall.

Cultural Data

The 1910 Census listed John Burkland as the owner and occupant of the house. John was born in Sweden and immigrated in 1883. John worked as a carpenter for a house. The 1920, 1930, and 1940 census records listed Charles Larson as the owner and occupant of the house. Charles was born in Sweden and immigrated in 1892. Charles worked as a proprietor for a hotel, then an engineer for a steam railroad, and a house cleaner at homes.

4703 THACKERAY PL NE

Historic name: Nilsen, Ole, Year Built: ca. 1911 Status: Contributing

House

Secondary building: Style: Craftsman Architect/Builder: Unknown/Unknown

Contributing

Parcel: 8818400435 Plat: UNIVERSITY HILL TRS,

block 5 lots 1

Description

Built ca. 1911 according to the King County Assessor, this 2-story Craftsman style house features a concrete foundation supporting the platform structure. Wood clapboards and coursed wood shingles clad the building. The building features a front gable roof with broad eaves and large brackets. Windows are wood, multi-lite (28 lites) over one, sash. Projecting wood sills with decorative brackets highlight the corner windows on the second story. A full-width recessed porch is supported by square wood pillars with large brackets.

Cultural Data

The 1920 Census listed Ole Nilsen as the owner and occupant of the house. Ole was born in Norway and immigrated in 1891. Ole worked as a manager for a gas engine company. The 1930 Census listed Robert Schaal as the owner and occupant of the house. Robert worked as a salesman for a furnace company. The 1940 Census listed Edward Wagenknecht as the owner and occupant of the house. Edward worked as a professor with a state university.

4704 THACKERAY PL NE

Historic name: Unknown Year Built: ca. 1911 Status: Contributing Secondary building: None Style: Classical Revival Architect/Builder: Unknown/Unknown

Parcel: 8818400360 Plat: UNIVERSITY HILL TRS.

block 4 lots 2

Description

Built ca. 1911 according to the King County Assessor, this 2-story Classical Revival style foursquare house features a concrete foundation supporting the platform structure. Horizontal board clads the building. The building features a hip roof with boxed eaves. Windows are wood. A partial-width hipped porch is supported by wood pillars. A basement-level garage is present on the main elevation.

Cultural Data

The 1930 Census listed Jesse Kimmel as the renter of the house. Jesse worked as a carpenter for a builder. The 1940 Census listed Boyd Mason the owner and occupant of the house. Boyd worked as a mail carrier for the US government.

4707 THACKERAY PL NE

Historic name: Unknown Year Built: ca. 1909 **Status: Contributing** Architect/Builder: Secondary building: None Style: Craftsman Unknown/Unknown

OMB No. 1024-0018

Name of Property County and State

Parcel: 8818400440 Plat: UNIVERSITY HILL TRS,

block 5 lots 2

Description

Built ca. 1909 according to the King County Assessor, this 1.5 story Craftsman style house features a unknown foundation supporting the platform structure. Wood clapboards, coursed wood shingles, and stucco with half-timbering clad the building. The building features a front gable roof with bargeboards and brackets. Windows are vinyl in the original openings. A partial-width gabled porch is supported by wood posts.

Cultural Data

The 1910 Census listed E. Banks Ansley as the owner and occupant of the house. They worked as a bookkeeper for a bank. The 1920 Census listed Errett Pierce as the owner and occupant of the house. Errett worked as an agent for a railroad. The 1920 Census listed Robert Wilson as a renter of the house. Robert worked as an agent for an insurance company. The 1930 and 1940 census records listed Will Jones as the owner and occupant of the house. Will worked as a dentist at the U.S. Veterans Bureau.

4710 THACKERAY PL NE

Historic name: Unknown Secondary building: Non

Contributing

Parcel: 8818400365

Year Built: ca. 1911 Style: Craftsman

Plat: UNIVERSITY HILL TRS.

block 4 lots 3

Status: Contributing Architect/Builder: Unknown/Unknown

Description

Built ca. 1911 according to the King County Assessor, this 2-story Craftsman style foursquare house features a concrete foundation supporting the platform structure. Wood clapboards and stucco clad the building. The building features a hip roof with boxed eaves. Windows are wood. Corner bay windows are present at the second story. A partial-width porch is supported by wood pillars on a porch wall.

Cultural Data

The 1920 Census listed Philo Zimmerman as the renter of the house. Philo worked as a bookkeeper for a bond company. The 1930 Census listed Ollie Schulz the owner and occupant of the house. Ollie worked as a manager for a postal telegraph. The 1940 Census listed Allie Schulz as the owner and occupant of the house.

4711 THACKERAY PL NE

Historic name: Unknown Secondary building:

Contributing

Parcel: 8818400445

Year Built: ca. 1912

Style: Craftsman

Plat: UNIVERSITY HILL TRS,

block 5 lots 3

Description

Built ca. 1912 according to the King County Assessor, this 1.5 story Craftsman style house features a unknown foundation supporting the platform structure. Horizontal board clads the building. The building features a front gable roof with bargeboards and brackets. Windows are wood. A partial-width gabled porch has wood pillars.

Cultural Data

The 1920 Census listed Joseph Corbin as the renter of the house. Joseph worked as a retail merchant of automobile tires. The 1930 Census listed Elmer Olson as the renter of the house. Elmer worked as a plumber for a repair shop. The 1940 Census listed H. O. Ullern as the owner and occupant of the house. They worked as an oil refiner for an oil company.

4714 THACKERAY PL NE

Historic name: Unknown Secondary building: None Year Built: ca. 1920 **Style: Craftsman**

Status: Non Contributing Architect/Builder:

Unknown/Unknown

Status: Contributing

Burkland/Unknown

Architect/Builder: John A.

Parcel: 8818400370 Plat: UNIVERSITY HILL TRS, OMB No. 1024-0018

Name of Property County and State

block 4 lots 4

Description

Built ca. 1920 according to the King County Assessor, this 2-story Craftsman style house features a concrete foundation supporting the platform structure. Horizontal board clads the building. The building features a front gable roof. Windows are wood. A second story addition constructed between 2008 and 2011 obscures the original bungalow form of the house.

Cultural Data

The 1930 and 1940 census records listed Samuel Wright as the owner and occupant of the house. Samuel worked as a lawyer for a general practice.

4715 THACKERAY PL NE

Historic name: Pearl, Morris,

House

Secondary building: None

Parcel: 8818400450

Style: Classical Revival

Year Built: ca. 1912

Plat: UNIVERSITY HILL TRS. block 5 lots 4

Description

Built ca. 1912 according to the King County Assessor, this 2-story Classical Revival style foursquare house features a unknown foundation supporting the platform structure. Horizontal board clads the building. The building features a hip roof with broad boxed eaves and modillions. Windows are vinyl. A partial-width hipped porch has wood pillars with brackets.

Cultural Data

The 1920 Census listed Morris Pearl as the owner and occupant of the house. Morris was born in Austria and immigrated in 1889. Morris worked as a tailor with their own shop. The 1930 Census listed Rosetta Cook as the owner and occupant of the house. Rosetta worked as a teacher for a public school. The 1940 Census listed Harold Halvorson as the renter of the house.

4718 THACKERAY PL NE

Historic name: Keeler, Otis,

House

Secondary building: None

Year Built: ca. 1920

Style: Craftsman

Status: Contributing

Status: Contributing

Architect/Builder: Unknown/Unknown

Architect/Builder: Unknown/Unknown

Parcel: 8818400375 Plat: UNIVERSITY HILL TRS,

block 4 lots 5

Description

Built ca. 1920 according to the King County Assessor, this 2-story Craftsman style house features a concrete foundation supporting the platform structure. Shingles clads the building. The building features a front gable roof. Windows are wood. A 2nd story addition obscures the original bungalow form.

Cultural Data

The 1930 Census listed Otis Keeler as the owner and occupant of the house. Otis worked as a manager for wholesale lumber. The 1940 Census listed Clinton Schenk as the renter of the house.

4719 THACKERAY PL NE

Historic name: Unknown Year Built: ca. 1909 Status: Contributing Architect/Builder: Secondary building: None **Style: Craftsman** Unknown/Unknown

Parcel: 8818400455 Plat: UNIVERSITY HILL TRS.

block 5 lots 5

Description

Built ca. 1909 according to the King County Assessor, this 2-story Craftsman style house features a unknown foundation

OMB No. 1024-0018

WALLINGFORD-MERIDIAN STREETCAR HISTORIC DISTRICT

Name of Property

KING COUNTY, WA

OMB No. 1024-0018

County and State

supporting the platform structure. Wood clapboards, stucco, and half-timbering clad the building. The building features a front gable roof with bargeboards and brackets. Windows are 1:1 wood sash. A partial-width gabled porch has wood pillars on a battered porch wall.

Cultural Data

The 1910 Census listed C.F. Knutell as the owner and occupant of the house. They worked as a contractor for a house. The 1920 Census listed Edward E. Barnett as the renter of the house. Edward worked as a manager for a plow company. The 1940 Census listed Felix Layne as the owner and occupant of the house. Felix worked as a master plumber in the building industry.

4723 THACKERAY PL NE

Historic name: Unknown Year Built: ca. 1912 **Status: Contributing** Secondary building: None **Style: Classical Revival** Architect/Builder: Unknown/Unknown

Parcel: 8818400460 Plat: UNIVERSITY HILL TRS,

block 5 lots 6

Description

Built ca. 1912 according to the King County Assessor, this 1 story Classical Revival style bungalow features a unknown foundation supporting the platform structure. Asbestos clads the building. The building features a hip roof with boxed eaves. Windows are wood. A partial-width hipped porch is supported by paneled pillars on a porch wall.

Cultural Data

The 1920 Census listed John Fair as the renter of the house. John was born in Canada and immigrated in 1890. John worked as a bookkeeper for a street railway. The 1930 Census listed Louis Erdahl as the renter of the house. Louis worked as a clerk for a navy yard. The 1940 Census listed Frank Duncan as the renter of the house. Frank worked as a truck driver for a milk products company.

4724 THACKERAY PL NE

Historic name: Feely, William, Year Built: ca. 1922 Status: Contributing

House

Secondary building: Non Architect/Builder: Style: No Style Contributing Unknown/Unknown

Plat: UNIVERSITY HILL TRS, Parcel: 8818400380

block 4 lots 6

Description

Built ca. 1922 according to the King County Assessor, this 2-story Craftsman style foursquare house features a concrete foundation supporting the platform structure. Asbestos clads the building. The building features a hip roof with boxed eaves Windows are wood. A full-width hipped porch with wood pillars.

Cultural Data

The 1930 Census listed William Feely as the owner and occupant of the house. William worked as a manager for wholesale lumber. The 1940 Census listed Herbert Burrington the renter of the house. Herbert worked as a rubber worker at a paper mill equipment company.

4726 THACKERAY PL NE

Historic name: Hurley, Henry, Year Built: ca. 1920 **Status: Non Contributing**

House

Architect/Builder: Secondary building: Non Style: No Style

Contributing Unknown/Unknown

Parcel: 8818400385 Plat: UNIVERSITY HILL TRS,

block 4 lots 7

Description

Built ca. 1920 according to the King County Assessor, this 2-story, house features a concrete foundation supporting the

WALLINGFORD-MERIDIAN STREETCAR HISTORIC DISTRICT

Name of Property

KING COUNTY, WA

OMB No. 1024-0018

County and State

platform structure. Horizontal board clads the building. The building features a hip roof. Windows are vinyl. There are additional added windows altering the appearance of the main elevation.

Cultural Data

The 1920 Census listed Henry S. Hurley as the owner and occupant of the house. Henry worked as a dentist for a general practice. The 1930 Census listed Amos Lovett as the renter of the house. Amos formerly worked as an agent for an agricultural company. The 1940 Census listed Charles E. Hess as the renter of the house. Charles worked as a mechanic at a public utility.

4727 THACKERAY PL NE

Historic name: Unknown Secondary building: None

Year Built: ca. 1920 Style: Craftsman

Status: Contributing Architect/Builder: Unknown/Unknown

Status: Non Contributing

Status: Non Contributing

Architect/Builder:

Unknown/Unknown

Parcel: 8818400465

Plat: UNIVERSITY HILL TRS, block 5 lots 7

Description

Built ca. 1920 according to the King County Assessor, this 1 story Craftsman style bungalow features a unknown foundation supporting the platform structure. Shingles clads the building. The building features a side gable roof. Windows are wood. A partial-width gabled porch features wood pillars on battered piers with brackets.

Cultural Data

The 1930 and 1940 census records listed Arthur Taylor the owner and occupant of the house. Arthur worked as a pharmacist at the U.S. Veterans Bureau.

4730 THACKERAY PL NE

Historic name: Huntley,

Henry, House

Secondary building: Non

Contributing

Parcel: 8818400390

Year Built: ca. 1911

Style: Classical Revival

Architect/Builder: Unknown/Unknown

Plat: UNIVERSITY HILL TRS,

block 4 lots 8

Description

Built ca. 1911 according to the King County Assessor, this 1.5 story Classical Revival style house features a concrete foundation supporting the platform structure. Cement fiber board clads the building. The building features a hip roof with broad eaves. Windows are vinyl. A full-width recessed porch is supported by wood pillars. A basement/street-level garage is present at the front of the lot.

Cultural Data

The 1920 Census listed Henry Huntley as the owner and occupant of the house. Henry worked as a machinist with their own shop. The 1930 Census listed Lorin McHenry as the owner and occupant of the house. Lorin worked as an aviator for a school. The 1940 Census listed Maurice Stansby as the renter of the house. Maurice worked as an assistant technologist for the U.S. fisheries.

4731 THACKERAY PL NE

Historic name: Unknown Secondary building: Non

Contributing

Parcel: 8818400470

Year Built: ca. 1924 Style: Craftsman

Plat: UNIVERSITY HILL TRS,

block 5 lots 8

Description

Built ca. 1924 according to the King County Assessor, this 2-story Craftsman style house features a unknown foundation supporting the platform structure. Horizontal board clads the building. The building features a front gable roof. Windows are wood. A large addition and a deck extension over the street-level garage significantly altered the building.

Name of Property County and State

Cultural Data

The 1930 Census listed Bess Kennedy as the owner and occupant of the house. Bess worked as a clerk for a church. The 1940 Census listed Evelyn Green as the owner and occupant of the house. Evelyn was born in Canada and worked as a nurse at a physician's office.

4734 THACKERAY PL NE

Historic name: Unknown Secondary building:

Contributing Parcel: 8818400395 Year Built: ca. 1923 Style: Colonial Revival

Plat: UNIVERSITY HILL TRS.

block 4 lots 9 & 10

Description

Built ca. 1923 according to the King County Assessor, this 1.5 story Colonial Revival style house features a concrete foundation supporting the platform structure. Asbestos clads the building. The building features a clipped gable roof. Windows are wood.

The plan, cladding, and windows remain intact.

Cultural Data

The 1930 Census listed Daniel Lothrop as the owner and occupant of the house. Daniel worked as a teacher for a public school. The 1940 Census listed Henry Brakel as the owner and occupant of the house. Henry worked as a professor with the State of Washington.

4735 THACKERAY PL NE

Historic name: Unknown Secondary building:

Contributing

Parcel: 8818400475

Year Built: ca. 1908

Style: No Style

Plat: UNIVERSITY HILL TRS,

block 5 lots 9

Description

Built ca. 1908 according to the King County Assessor, this 1.5 story, house features a concrete foundation supporting the platform structure. Horizontal board clads the building. The building features a front gable roof. Windows are wood. A partial-width recessed porch is present on the front elevation. A basement/street-level garage is present at the front of the lot.

Cultural Data

The 1910 and 1940 census records listed Daniel Daly as the owner and occupant of the house. Daniel worked as a timber cruiser.

4739 THACKERAY PL NE

Historic name: Unknown Secondary building: None

Parcel: 8818400480

Year Built: ca. 1914 Style: Craftsman

Status: Contributing Architect/Builder: Unknown/Unknown

Plat: UNIVERSITY HILL TRS,

block 5 lots 10

Description

Built ca. 1914 according to the King County Assessor, this 1 story Craftsman style bungalow features a unknown foundation supporting the platform structure. Shingles clads the building. The building features a front gable roof. Windows are wood. A partial-width porch is supported by wood pillars on brick piers.

Cultural Data

The 1930 Census listed Eyvind Melsom as the owner and occupant of the house. Eyvind was born in Norway and immigrated in 1913. Eyvind worked as a foreman for an automobile shop. The 1940 Census listed Hugh Benton as the

OMB No. 1024-0018

KING COUNTY, WA

Status: Contributing

Status: Contributing Architect/Builder:

Unknown/Unknown

Architect/Builder: Unknown/Unknown

WALLINGFORD-MERIDIAN STREETCAR HISTORIC DISTRICT

Name of Property County and State

owner and occupant of the house. Hugh worked as a lawyer as owner of the business.

4741 THACKERAY PL NE

Historic name: Unknown Year Built: ca. 1911 Status: Non Contributing

Secondary building: None Style: Craftsman Architect/Builder: Unknown/Unknown

Parcel: 8818400485 Plat: UNIVERSITY HILL TRS,

block 5 lots 11

Description

Built ca. 1911 according to the King County Assessor, this 1.5 story Craftsman style house features a concrete foundation supporting the platform structure. Asbestos clads the building. The building features a front gable roof. Windows are wood. Large windows in the gable end and other alterations diminish the house's integrity.

Cultural Data

The 1930 Census listed AR Wilson as the renter of the house. They were born in Canada and immigrated in 1890. They worked as a mechanic for a tool making company. The 1940 Census listed Victor Lafrenz as the renter of the house. Victor worked as a clerk for the U.S. Postal Service.

4742 THACKERAY PL NE

Historic name: Lothrop, Year Built: ca. 1917 Status: Contributing

Daniel, House

Secondary building: Non Style: Dutch Colonial Revival Architect/Builder:
Contributing Unknown/Unknown

Parcel: 8818400405 Plat: UNIVERSITY HILL TRS.

block 4 lots 10 & 11

Description

Built ca. 1917 according to the King County Assessor, this 2-story Dutch Colonial Revival style house features a concrete foundation supporting the platform structure. Horizontal board clads the building. The building features a gambrel roof. Windows are wood.

Cultural Data

The 1920 and 1940 census records listed Daniel Lothrop as the owner and occupant of the house. Daniel worked as a teacher for a high school and later a principal.

4746 THACKERAY PL NE

Historic name: Kreitle, Year Built: ca. 1924 Status: Contributing

Herbert, House

Secondary building: Style: No Style Architect/Builder: Contributing Unknown/Unknown

Parcel: 8818400415 Plat: UNIVERSITY HILL TRS,

block 4 lots 12

Description

Built ca. 1924 according to the King County Assessor, this 1 story, house features a unknown foundation supporting the platform structure. Horizontal board clads the building. The building features a clipped gable roof. Windows are wood.

Cultural Data

The 1930 Census listed Herbert Kreitle as the owner and occupant of the house. Herbert worked as a merchant for a dry goods store. The 1940 Census listed Donald Clarke as the renter of the house. Donald worked as a contractor in building construction.

4747 THACKERAY PL NE

Historic name: Bruner, Year Built: ca. 1921 Status: Contributing

OMB No. 1024-0018

KING COUNTY, WA

KING COUNTY, WA Name of Property County and State

George, HOuse

Secondary building: Architect/Builder: Style: Colonial Revival Contributing Unknown/Unknown

Parcel: 8818400490 Plat: UNIVERSITY HILL TRS,

block 5 lots 12

Description

Built ca. 1921 according to the King County Assessor, this 1 story Colonial Revival style bungalow features a concrete foundation supporting the platform structure. Horizontal board clads the building. The building features a clipped gable roof. Windows are wood. A partial-width clipped gable roof has paired wood posts. A detached garage is present at the back of the lot.

Cultural Data

The 1930 and 1940 census records listed George Bruner as the owner and occupant of the house. George worked as an electrician for a hotel.

4749 THACKERAY PL NE

Historic name: Barton, Henry, Year Built: ca. 1908 **Status: Contributing**

House

Secondary building: Non Style: Craftsman Architect/Builder: Unknown/Unknown

Contributing

Parcel: 8818400495 Plat: UNIVERSITY HILL TRS,

block 5 lots 13

Description

Built ca. 1908 according to the King County Assessor, this 1.5 story Craftsman style domestic - single to multi building features a unknown foundation supporting the platform structure. Coursed wood shingles and fiber cement board clad the building. The building features a front gable roof with bargeboards and brackets. Windows are wood. A wraparound wood porch is supported by wood posts on a low porch wall.

Cultural Data

The 1910 and 1920 census records listed Henry Barton as the owner and occupant of the house. Henry was born in Ireland and immigrated in 1852. Henry worked as a laborer for a saw mill. The 1920 Census listed Andrew Barton as a renter of the house. Andrew worked as a clerk for a dry goods store. The 1930 and 1940 census records listed Lillian Longabaugh as the owner and occupant of the house.

4750 THACKERAY PL NE

Historic name: Unknown Year Built: ca. 1921 **Status: Non Contributing** Architect/Builder: Secondary building: Non Style: Craftsman

Contributing

Parcel: 8818400420 Plat: UNIVERSITY HILL TRS,

block 4 lots 13

Description

Built ca. 1921 according to the King County Assessor, this 1 story Craftsman style bungalow features a unknown foundation supporting the platform structure. Asbestos clads the building. The building features a side gable roof. A partial-width gabled porch is supported by wood pillars. A basement/street-level garage is present at the front of the lot.

Unknown/Unknown

Cultural Data

The 1930 Census listed Corwin Shank as the owner and occupant of the house. Corwin worked as a lawyer. The 1940 Census listed Carl Wagoner as the renter of the house. Carl worked as a physician at a private practice.

4752 THACKERAY PL NE

Year Built: ca. 1916 Historic name: Unknown **Status: Non Contributing** Secondary building: None Style: No Style Architect/Builder: Unknown/Unknown

OMB No. 1024-0018

Name of Property County and State

Parcel: 8818400425 Plat: UNIVERSITY HILL TRS,

block 4 lots 14

Description

Built ca. 1916 according to the King County Assessor, this 1 story, house features a unknown foundation supporting the platform structure. Horizontal board clads the building. The building features a hip roof. Windows are vinyl. The cladding and windows have been extensively changed.

Cultural Data

The 1920 Census listed Ralph Moore as the renter of the house. Ralph worked as a mechanic for a dental. The 1930 Census listed Archie Rude as the owner and occupant of the house. Archie worked as a salesman for a mail advertising. The 1940 Census listed Frederick Baker as the renter of the house. Frederick worked as a mechanic for airplanes.

4755 THACKERAY PL NE

Historic name: Unknown Secondary building:

Contributing

Parcel: 8818400500

Year Built: ca. 1909

Style: Classical Revival

Plat: UNIVERSITY HILL TRS,

block 5 lots 14

Description

Built ca. 1909 according to the King County Assessor, this 1 story Classical Revival style bungalow features a concrete foundation supporting the platform structure. Wood clapboards clad the building. The building features a hip roof with boxed eaves and a frieze board. Windows are vinyl. A partial-width recessed porch has a wood pillar on a low porch wall. There is a bay window on the main elevation. A two-car basement-level garage is present at the front of the lot.

Cultural Data

The 1920 Census listed Charles Bushnell as the owner and occupant of the house. Charles worked as a cargo checker of a port of Seattle. The 1930 Census listed Arthur Cornelius as the owner and occupant of the house. Arthur worked as a clerk for a city. The 1940 Census listed Samuel Morley as the owner and occupant of the house. Samuel worked as a mail carrier for the U.S. government.

4757 THACKERAY PL NE

Historic name: Wilson, Robert

and Margaret, House

Secondary building: Non

Contributing

Parcel: 8818400505

Year Built: ca. 1909

Style: No Style

Plat: UNIVERSITY HILL TRS.

block 5 lots 15

Description

Built ca. 1909 according to the King County Assessor, this 2-story house was built as a single-family house and converted to a multi-family dwellins. Asbestos clads the building. The building features a hip roof. Windows are vinyl.

Cultural Data

The 1910 Census listed Robert Wilson as the owner and occupant of the house. Robert was born in Canada and was self-employed. The 1920 Census listed Margaret E. Wilson as the owner and occupant of the house. Margaret was born in Canada immigrated in 1879. The 1930 Census listed Clifford Heliker as the renter of the house. Clifford worked as a postman at the US Postal Service. The 1940 Census listed Francis Hill as the renter of the house. Francis worked as a waitress at a restaurant.

WALLINGFORD AVENUE N

4609 WALLINGFORD AVE N

Historic name: Unknown Secondary building: None

Year Built: ca. 1921 Style: Classical Revival Status: Contributing Architect/Builder:

Status: Contributing Architect/Builder:

Unknown/Unknown

Status: Non Contributing

Architect/Builder:

Unknown/Unknown

OMB No. 1024-0018

KING COUNTY, WA

KING COUNTY, WA Name of Property County and State

Unknown/Unknown

OMB No. 1024-0018

Plat: LAKE UNION 2ND ADD, Parcel: 4083802300

block 14 lots 18-19-20

Description

Built ca. 1921 according to the King County Assessor, this 1 story Classical Revival bungalow features a concrete foundation supporting the platform structure. Raked cedar shakes clad the building. The building features a hip roof with boxed eaves. The front entrance is located within a shallow hipped projection with a hipped porch hood. Windows are wood multi-lite over one sash.

Cultural Data

The 1930 Census listed Joe Tuiett as the owner of the house. Joe worked as a manager at a warehouse. A woman named Alice (last name illegible) was listed as the owner and occupant of the house in the 1940 Census.

4610 WALLINGFORD AVE N

Historic name: Creutzer, John

A. and Hilma, House

Secondary building:

Contributing

Parcel: 4083802380

Year Built: ca. 1912 Status: Contributing

> Architect/Builder: Unknown/Unknown

Plat: LAKE UNION 2ND ADD,

block 15 lots 9-10

Style: Craftsman

Description

Built ca. 1913 according to a city directory listing in 1913, this 1.5 story Craftsman style house features a concrete foundation supporting the platform structure. Shingles clads the building. The building features a side gable roof with a shallow shed dormer on the main elevation. Windows are wood.

Cultural Data

John A. and Hilma Creutzer were listed at the address in the 1913 city directory. The 1920 Census listed John A. Creutzer as the owner and occupant of the building. John was born in Sweden and immigrated in 1895. John worked as an architect and its possible he designed this house. By 1922, the Creutzers had moved next door to 4618 Wallingford Avenue N. The 1930 Census listed Morlen Moe as the renter of the house. Morlen worked as a bookkeeper for an automobile shop. The 1940 Census listed Francis Benolken as the owner of the house. Francis worked as a pharmacist at a retail drug store.

4615 WALLINGFORD AVE N

Historic name: Preston.

Year Built: ca. 1918

Status: Contributing

Daniel, House Secondary building:

Style: Craftsman

Architect/Builder:

Contributing

Unknown/Unknown

Parcel: 4083802185

Plat: LAKE UNION 2ND ADD,

block 14 lots 1-2

Description

Built ca. 1918 according to the King County Assessor, this 1.5 story Craftsman bungalow features a concrete foundation supporting the platform structure. Shingles clad the building. The building features a cross gable roof with broad eaves and brackets. The front porch is supported by wood posts on brick piers. Windows are wood with some leaded glass upper lites.

Cultural Data

The 1920 Census listed Daniel Preston as the owner and occupant of the house. Daniel worked as a planer in shipyards. The 1930 and 1940 census records listed Rex Alexander as the owner and occupant of the house; he worked an accountant for a steel works.

4618 WALLINGFORD AVE N

Year Built: ca. 1921 Historic name: Creutzer, John **Status: Contributing**

Name of Property County and State

A. and Hilma, House

Secondary building: None Style: Tudor Revival Architect/Builder: Unknown/J.

Creutzer

OMB No. 1024-0018

KING COUNTY, WA

Parcel: 4083802390 Plat: LAKE UNION 2ND ADD,

block 15 lots 9-10

Description

Built ca. 1921 according to the King County Assessor, this 1.5 story Tudor Revival style house features a concrete foundation supporting the platform structure. Coursed wood shingles clad the building. The building features a clipped side gable roof with minimal eaves and rake boards. The front slope of the roof is marked by a complex dormer—two narrow gabled dormers with a shed dormer hyphen between the two. A gabled porch hood on large brackets shelters the front door, which is a replacement door. Windows are wood multi-lite sash, a mix of fixed and casement windows.

Cultural Data

John A. and Hilma Creutzer were listed at the address in the 1922 city directory; they had previously lived next door at 4610 Wallingford Avenue N. John was an architect and designed the house. The Creutzers continued to live in the house until at least 1929 when John died. The 1930 Census listed Lee Matthias as the household head with a household size of 2. They rented the house. Lee was born in California and worked as a draftsman for an oil company.

4700 WALLINGFORD AVE N

Historic name: Mann, Frank, Year Built: ca. 1917 Status: Contributing

House

Secondary building: None Style: Prairie Architect/Builder: Unknown/D.

Masilotti

Parcel: 4083801595 Plat: LAKE UNION 2ND ADD,

block 10 lots 11 TO 14

Description

Built ca. 1917 according to the King County Assessor, this 2-story Prairie style foursquare house features a concrete foundation supporting the platform structure. Wood clapboards and coursed wood shingles clad the building. The building features a pyramidal hip roof with boxed eaves. A partial-width hipped porch with square posts on brick piers shelters the front entrance. Windows appears to be wood and original.

Cultural Data

The 1920 and 1930 census records listed Frank Mann as the owner of the house and the operator of a garage for an auto company and later a proprietor of a gas station.

4706 WALLINGFORD AVE N

Historic name: Ashton, Year Built: ca. 1918 Status: Non Contributing

William, House

Contributing

Secondary building: Non Style: No Style Architect/Builder: Unknown/D.

Masilotti

Parcel: 4083801590 Plat: LAKE UNION 2ND ADD.

block 10 lots 11 TO 14

Description

Built ca. 1918 according to the King County Assessor, this 1.5 story house features a concrete foundation supporting the platform structure. Wood lap siding and coursed wood shingles clad the building. The building features a side gable roof. Windows are wood and replacement fixed sash. The front porch appears to have been infilled and obscures original details. A basement/street-level garage is present at the front of the lot.

Cultural Data

The 1920 Census listed William Ashton as owner of the house and employed as an operator for a telegraph. The 1930 Census listed William McClaskey as owner of the house and employed as a salesman for a real estate office. The 1940 Census listed Maurice Golb as the household head with a household size of 5. They rented the house. The household head was born in Russia. The household head worked as a sales manager for an office equipment company.

Name of Property County and State

4710 WALLINGFORD AVE N

Historic name: Unknown Year Built: ca. 1920 Status: Non Contributing Secondary building: Non Style: No Style Architect/Builder: Unknown/D.

Contributing

Parcel: 4083801555 Plat: LAKE UNION 2ND ADD,

block 10 lots 7 TO 14

Description

Built ca. 1923 according to the King County Assessor, this 1 story, house features a concrete foundation supporting the platform structure. Brick and vinyl siding clad the building. The building features a front gable roof. Windows are aluminum sash. The original front porch has been infilled.

Masilotti

Cultural Data

The 1920 and 1930 census records listed William Short as the owner and occupant of the house. William was born in Scotland and immigrated in the 1900s. William worked as a president for a Federal Labor and later a vice president for a bank. The 1940 Census listed Hugh Worthington as the owner of the house and employed as a draftsman at a glue factory.

4714 WALLINGFORD AVE N

Historic name: Owen, Charles, Year Built: ca. 1920 Status: Contributing

House

Secondary building: Style: Craftsman Architect/Builder: Unknown/D.

Contributing Masilotti

Parcel: 4083801535 Plat: LAKE UNION 2ND ADD,

block 10 lots 7-8-9-10

Description

Built ca. 1920 according to the King County Assessor, this 1.5 story Craftsman bungalow features a concrete foundation supporting the platform structure. Wood clapboards and coursed wood shingles clad the building. The building features a front gable roof with slim bargeboards and brackets. A partial-width gabled front porch has wood posts with a wood balustrade. A basement/street-level garage is located below the porch. Windows are vinyl replacements in original openings.

Cultural Data

The 1920 Census listed Charles Owen as the owner of the building. Charles worked as a jeweler for a jewelry store. The 1930 Census listed Richard Luke as renter of the house. Richard worked as a grocer for a grocery store. The 1940 Census listed Benjamin Scribner as the owner of the house and employed as a clerk at a post office.

4718 WALLINGFORD AVE N

Historic name: King, Susan, Year Built: ca. 1923 Status: Contributing

House

Secondary building: None Style: Colonial Revival Architect/Builder: Unknown/D.

Masilotti

Parcel: 4083801515 Plat: LAKE UNION 2ND ADD,

block 10 lots 7-8-9-10

Description

Built ca. 1923 according to the King County Assessor, this 1.5 story Colonial Revival bungalow features a concrete foundation supporting the platform structure. Wood clapboards clad the building with coursed shingles in the gable end and dormers. The building features a clipped side gable roof with boxed eaves and bargeboards. A clipped gable dormer is present on the main elevation. A clipped gabled front porch has tapered posts on brick piers. A wood balustrade extends between the brick piers. Windows are wood, primarily multi-lite over one, sash.

Cultural Data

The 1930 and 1940 census records listed Susan King as owner and occupant of the house. Susan worked as a fitter for a department store and later in alterations.

OMB No. 1024-0018

KING COUNTY, WA

Name of Property County and State

4912 WALLINGFORD AVE N

Historic name: Jarvis, Emil, Year Built: ca. 1911 Status: Contributing

House

Secondary building: Style: Craftsman Architect/Builder: Jud Contributing Yoho/Anton Wickstrom

Parcel: 4083800240 Plat: LAKE UNION 2ND ADD,

block 2 lots 8-9-10

Description

Built ca. 1911 according to the King County Assessor, this 1.5 story Craftsman style house features a concrete foundation supporting the platform structure. Wood lap siding clads the building. The building features a front gable roof with broad eaves, bargeboards, and brackets. A full-width recessed porch is supported by wood posts on a low balustrade. Windows are wood, multi-lite over one, sash protected by storm windows. A basement/street-level garage is present below the porch on the main elevation.

Cultural Data

The 1920 Census listed Emil Jarvis as the owner of the owner of the house; they worked as a public accountant. The 1930 Census listed William Morgan as renter of the house and employed as an assistant freight agent for a steam ship company. The 1940 Census listed Alfred Strandrud as the owner of the house and employed as an engineer for the railroad.

4915 WALLINGFORD AVE N

Historic name: Linden, Year Built: ca. 1916 Status: Contributing

Stephen, House

Secondary building: Style: Craftsman Architect/Builder:

Contributing Unknown/Odin H. Sundt

Parcel: 4083800340 Plat: LAKE UNION 2ND ADD,

block 3 lots 1-2-3-4

Description

Built ca. 1916 according to the King County Assessor, this 1.5 story, house features a concrete foundation supporting the platform structure. Asbestos shingles clad the building. The building features a side gable roof with brackets. A full-width recessed porch has wrought iron supports. Windows are wood, multi-lite over one, sash. A detached single-car garage is present at the rear of the lot.

Cultural Data

The 1920 Census listed Stephen J. Linden as the owner of the house; Stephen worked as a machinist for a shop. The 1940 Census listed Thomas Maxwell as the owner of the house and employed as a boiler foreman at a railroad shop.

4916 WALLINGFORD AVE N

Historic name: Peek, William, Year Built: ca. 1916 Status: Non Contributing

House

Secondary building: Non Style: Craftsman Architect/Builder:

Contributing Unknown/Anton Wickstrom

Parcel: 4083800235 Plat: LAKE UNION 2ND ADD,

block 2 lots 8-9-10

Description

Built ca. 1916 according to the King County Assessor, this 2.5 story Craftsman style house features a concrete foundation supporting the platform structure. Horizontal wood boards clad the building. The building features a gable roof. Windows are wood. The house was originally a 1.5 story Craftsman bungalow and a large second story addition has obscured all original detailing.

Cultural Data

The 1920 Census listed William Peek as the owner of the building and employed as a proprietor for a grocery store. The 1930 Census listed J. Hope as the renter of the house and employed as a salesman for a flour mill. The 1940 Census

OMB No. 1024-0018

KING COUNTY, WA

WALLINGFORD-MERIDIAN STREETCAR HISTORIC DISTRICT

Name of Property County and State

listed Obert Mori as owner of the house and employed as a branch manager at a telegraph company.

4917 WALLINGFORD AVE N

Historic name: Davidson, Bruce and Nellie, House

Year Built: ca. 1916

Status: Contributing

OMB No. 1024-0018

KING COUNTY, WA

Secondary building: None

Style: Craftsman Architect/Builder: Unknown/Unknown

Parcel: 4083800345 Plat: LAKE UNION 2ND ADD,

block 3 lots 1-2-3-4

Description

Built ca. 1916 according to the King County Assessor, this 1.5 story Craftsman style house features a concrete foundation supporting the platform structure. Brick clads the first story of the building with staggered shingles on the gable ends and dormers. The building features a cross gable roof with rafter tails, brackets, and bargeboards. A full-width gabled front porch is supported by paired wood posts on a heavy lintel. Windows are fixed wood.

Cultural Data

Bruce and Nellie Davidson were the first known occupants of the house by 1916. Bruce was the superintendent for the Rainier Laundry Company. The 1920 and 1930 census records listed Charles McConaghy as the owner of the house. The 1940 Census listed Anthony Mustacich as the owner of the house (he purchased it in 1938). Anthony worked as an assistant accountant for a wholesale gasoline company.

WOODLAWN AVENUE N

4515 WOODLAWN AVE N

Historic name: Unknown

Secondary building: Contributing

Parcel: 6865200835

Year Built: ca. 1914 Style: Dutch Colonial Revival

Plat: PORTERFIELDS ADD,

block 17 lots 1

Description

Built ca. 1914 according to the King County Assessor, this 1.5 story Dutch Colonial Revival style house features a concrete foundation supporting the platform structure. Wood lap siding clads the building. The building features a gambrel roof with a shed roof dormer on the main elevation. A gabled porch hood with eave returns on modillions shelters the front entrance. Windows are wood sash. A detached single car garage is present at the rear of the lot.

Cultural Data

The 1930 Census listed George Woodruff as the owner of the house and employed as a timber investigator for a lumber company. The 1940 Census listed John Gilman as the owner of the house and employed as a marine surveyor.

4602 WOODLAWN AVE N

Historic name: Unknown Secondary building: None

Year Built: ca. 1910 Style: Craftsman Status: Contributing Architect/Builder: Unknown/Unknown

Status: Contributing

Unknown/Unknown

Architect/Builder:

Parcel: 4083802100 Plat: LAKE UNION 2ND ADD,

block 13 lots 13-14-15

Description

Built ca. 1910 according to the King County Assessor, this 1 story Craftsman style house features a concrete foundation supporting the platform structure. Asbestos shingles clad the building. The building features a front gable roof with slim bargeboards and brackets. A partial-width gabled porch features wood posts on a low porch wall. A basement/street-level garage is present on the main elevation below the porch. Windows are 1:1 wood sash.

Cultural Data

The 1920 Census listed Martin Baker as the owner of the building and as a dentist. The 1930 Census listed James

WALLINGFORD-MERIDIAN STREETCAR HISTORIC DISTRICT

Name of Property County and State

Pollock as the owner of the house and as a salesman for cosmetics. The 1940 Census listed Delbert Cram as the owner of the house. Delbert was a minister at a church.

4606 WOODLAWN AVE N

Historic name: Gust, Year Built: ca. 1910 Status: Contributing

Frederick, House

Secondary building: None Style: Craftsman Architect/Builder: Unknown/Unknown

Parcel: 4083802095 Plat: LAKE UNION 2ND ADD,

block 13 lots 13-14-15

Description

Built ca. 1910 according to the King County Assessor, this 1.5 story Craftsman bungalow features a concrete foundation supporting the platform structure. Wood clapboards clad the. The building features a front gable roof with broad eaves and large brackets and bargeboards. A corner square bay window with a gabled roof is present on the main elevation. A gabled roof porch is supported by wood posts on a low porch wall. Windows are mostly wood sash.

Cultural Data

The 1920 Census listed Frederick Gust as owner of the house and as a florist for a floral company. The 1930 Census listed Frank Ludwig as the owner of the house. The 1940 Census listed Christian Thorson as the owner of the house. Christian worked as a dispatcher for the street railway.

4607 WOODLAWN AVE N

Historic name: Unknown Year Built: ca. 1928 Status: Contributing Secondary building: None Style: Tudor Revival Architect/Builder: Unknown/Unknown

Parcel: 6865200830 Plat: PORTERFIELDS ADD.

block 16 lots 12

Description

Built ca. 1928 according to the King County Assessor, this 1.5 story Tudor Revival style house features a concrete foundation supporting the platform structure. Raked cedar shakes clad the building. The building features a side gable roof with a pedimented gabled dormer. A partial width recessed porch had a curved header. Windows are a mix of fixed vinyl and original wood multi-lite sash.

Cultural Data

The 1930 Census listed Albert Bates as the renter of the house and employed as a bookkeeper for a fuel company. The 1940 Census listed Lyle Wilson as the renter of the house and employed as a salesman of automobile parts and supplies.

4612 WOODLAWN AVE N

Historic name: De Vere, Year Built: ca. 1918 Status: Non Contributing

Raymond, House

Secondary building: None Style: Craftsman Architect/Builder: Unknown/Unknown

Parcel: 4083802065 Plat: LAKE UNION 2ND ADD,

block 13 lots 10-11-12

Description

Built ca. 1918 according to the King County Assessor, this 2 story Craftsman bungalow features a concrete foundation supporting the platform structure. Fiber cement board clads the house. The roof has been raised to accommodate a full second story. The building features a front gable roof. A corner square bay window with a gabled roof is present on the main elevation. A gabled roof porch shelters the front door. Windows are wood replacements. Before alterations, this house was a mirror image design of its next door neighbor 4616 Woodlawn Avenue N.

Cultural Data

The 1920 Census listed Raymond De Vere as the owner of the building and employed as an electrician for an auto repair

OMB No. 1024-0018

KING COUNTY, WA

WALLINGFORD-MERIDIAN STREETCAR HISTORIC DISTRICT

Name of Property County and State

company. The 1930 Census listed John Slesk as the owner of the house and employed as a machinist for a dry dock. The 1940 Census then listed Florence Slesk as the owner of the house.

4613 WOODLAWN AVE N

Historic name: Pealer, Year Built: ca. 1916 Status: Contributing

William, House

Secondary building: None Style: Classical Revival Architect/Builder: Unknown/Unknown

Parcel: 6865200775 Plat: PORTERFIELDS ADD,

block 16 lots 1

Description

Built ca. 1916 according to the King County Assessor, this 1 story Classical Revival style bungalow features a concrete foundation supporting the platform structure. Wood drop siding clads the building. The building features a front gable roof with slim bargeboards. A partial-width shed roof porch with square posts and classical capitals shelters the front entrance. Windows are wood multi-lite over one sash. A carport is attached to the building.

Cultural Data

The 1920 Census listed William Pealer as the owner of the house and employed as a shipping clerk for a grocery store. The 1930 Census listed Frank Baxter as renter of the house and employed as a building carpenter.

4616 WOODLAWN AVE N

Historic name: Collins, John Year Built: ca. 1911 Status: Contributing

and Lydia, House

Secondary building: Style: Craftsman Architect/Builder: Unknown/Unknown

Parcel: 4083802060 Plat: LAKE UNION 2ND ADD,

block 13 lots 9 THRU 12

Description

Built ca. 1911 according to the King County Assessor, this 1.5 story Craftsman bungalow features a concrete foundation supporting the platform structure. Wood clapboards clad the building with coursed shingles in the gable ends. The building features a front gable roof with broad eaves and large brackets and bargeboards. Two large gabled dormers project from one roof slope. A corner square bay window with a gabled roof is present on the main elevation. A gabled roof porch is supported by wood posts. Windows are primarily multi-lite over one wood sash. A detached garage is present at the rear of the lot front N 47th Street. This house is a mirror image design of its next door neighbor 4612 Woodlawn Avenue N.

Cultural Data

The 1920 Census listed John Collins as owner of the house; John worked as a builder for houses. The 1930 Census listed Lydia Collins as the owner and occupant of the house. The 1940 Census listed Lydia Collins as renter of the house.

4802 WOODLAWN AVE N

Historic name: Benson, Isaac, Year Built: ca. 1916 Status: Contributing

House

Secondary building: None Style: Classical Revival Architect/Builder:

Unknown/Unknown

Parcel: 4083800710 Plat: LAKE UNION 2ND ADD,

block 5 lots 13 TO 16

Description

Built ca. 1916 according to the King County Assessor, this 1.5 story Classical Revival style house features a concrete foundation supporting the platform structure. Wood clapboards clad the building. The building features a front gable roof with broad eaves and large brackets. A corner hexagonal bay window with a hip roof is present on the main elevation. A shed roof porch is supported by wood posts with classical capitals. Windows are 1:1 wood sash.

OMB No. 1024-0018

KING COUNTY, WA

WALLINGFORD-MERIDIAN STREETCAR HISTORIC DISTRICT

Name of Property

KING COUNTY, WA

OMB No. 1024-0018

County and State

Cultural Data

The 1920 Census listed Isaac Benson as the owner of the house and employed as a foreman in a shipyard. The 1930 Census listed Myron Liuk as the owner of the house; Myron worked as a grocer for a grocery store. The 1940 Census listed Fred Nyquist as the renter of the house. Fred was born in Sweden.

4806 WOODLAWN AVE N

Year Built: ca. 1916 **Status: Contributing Historic name: Unknown** Architect/Builder: Secondary building: None **Style: Craftsman** Unknown/Unknown

Parcel: 4083800715 Plat: LAKE UNION 2ND ADD,

block 5 lots 13 TO 16

Description

Built ca. 1916 according to the King County Assessor, this 1.5 story Craftsman style house features a concrete foundation supporting the platform structure. Wood clapboards clad the building along the first story with coursed shingles in the gable end. The building features a front gable roof with bargeboards and brackets. Shed roof dormers project from the roof slopes. A gabled bay window is present on the main elevation. A gabled porch has brackets and wood posts. Windows are 1:1 wood sash. It is a mirror image of 4808 Woodlawn Avenue N.

Cultural Data

The 1920 Census listed Elov Larson as the renter of the house. Eloy was born in Sweden and immigrated in 1905. Eloy worked as a proprietor of a restaurant. The 1920 Census listed Oscar D. Silow as the renter of the house. Oscar was born in Sweden and immigrated in 1906. He worked as a sailor - first mate for a fish boat. The 1930 Census listed Victor Lafreuz as the renter of the house. Victor worked as a clerk at the U.S. Postal Service. The 1940 Census listed John Johnson as renter of the house.

4808 WOODLAWN AVE N

Year Built: ca. 1916 Historic name: Easter, **Status: Contributing**

William, House

Secondary building: None Style: Craftsman Architect/Builder: Unknown/Unknown

Plat: LAKE UNION 2ND ADD. Parcel: 4083800720

block 5 lots 13 TO 16

Description

Built ca. 1916 according to the King County Assessor, this 1.5 story Craftsman style house features a concrete foundation supporting the platform structure. Wood clapboards clad the building along the first story with coursed shingles in the gable end. The building features a front gable roof with bargeboards and brackets. Shed roof dormers project from the roof slopes. A gabled bay window is present on the main elevation. A gabled porch has brackets and wood posts. Windows are 1:1 wood sash. It is a mirror image of 4806 Woodlawn Avenue N.

Cultural Data

The 1920 Census listed William Easter as the owner of the house and employed as a salesman for a grocery store. The 1940 Census listed John Foley as the renter of the house and employed as a blacksmith.

4903 WOODLAWN AVE N

Historic name: Unknown Year Built: ca. 1925 **Status: Contributing** Architect/Builder: Secondary building: None Style: Tudor Revival Unknown/Unknown

Parcel: 6865200056 Plat: PORTERFIELDS ADD.

block 1 lots 11-12

Description

Built ca. 1925 according to the King County Assessor, this 1.5 story Tudor Revival style house features a concrete foundation supporting the platform structure. Combed cedar shakes clad the building. The building features a clipped cross gable roof. The front entrance is sheltered beneath a shallows gabled projection and features a round arched door.

Name of Property

KING COUNTY, WA

OMB No. 1024-0018

County and State

Windows are wood sash with leaded glass.

Cultural Data

The 1930 Census listed Charles E. Smith as the household head with a household size of 2. They owned the house. The household head was born in Canada-French. The household head immigrated in 1926. The household head worked as a retail salesman for a gas station.

The 1940 Census listed Charles E. Smith as the household head with a household size of 2. They owned the house. The household head was born in Canada. The household head worked as a machinist for a motion picture industry.

4906 WOODLAWN AVE N

Historic name: Unknown Secondary building: Non

Contributing

Parcel: 4083800555

Year Built: ca. 1910 Style: Minimdal

Plat: LAKE UNION 2ND ADD,

block 4 lots 13-14-15

Status: Contributing Architect/Builder: Unknown/Unknown

Description

Built ca. 1910 according to the King County Assessor, this 1.5 story Minimal Traditional style house features a concrete foundation supporting the platform structure. Raked cedar shakes clad the building. The building features a front gable roof with minimal eaves. The partial-width gabled front porch shelters the front entrance. Windows are wood. The house was originally a Craftsman style bungalow but heavily remodeled in 1945 outside the period of significance.

Cultural Data

The 1910 Census listed F.F. Nolan as the renter of the building and employed as a laborer for a contractor. The 1920 Census listed Martin Larson as owner of the building and employed as a janitor. The 1930 Census listed John Looney as the owner of the house. John was born in Ireland and immigrated in 1905. John worked as a layer of sewer pipe. The 1940 Census listed Emily Vukovich as the owner of the house. Emily worked as a cook at a restaurant.

4907 WOODLAWN AVE N

Historic name: MacPherson,

Edward, House

Secondary building: None

Year Built: ca. 1926

Style: Tudor Revival

Status: Contributing

Architect/Builder: Unknown/Unknown

Parcel: 6865200057 Plat: PORTERFIELDS ADD,

block 1 lots 11-12

Description

Built ca. 1926 according to the King County Assessor, this 1.5 story Tudor Revival style house features a concrete foundation supporting the platform structure. Wood clapboards clad the house. The building features a cross gable roof with minimal eaves. A small gabled porch hood with brackets shelters the front door. Windows are wood with leaded lites. A rounded arch window is present in the gable end on the main elevation. A basement level garage is present on the main elevation.

Cultural Data

The 1930 Census listed Edward MacPherson as the owner of the house and employed as an engineer for a marine company. The 1940 Census listed John Sjursen as the renter of the house. John was born in Norway and worked as a truck driver in the commercial hauling industry.

4912 WOODLAWN AVE N

Historic name: Unknown

Secondary building: None

Year Built: ca. 1906 Style: Classical Revival **Status: Contributing** Architect/Builder: Unknown/Unknown

Parcel: 4083800510 Plat: LAKE UNION 2ND ADD.

block 4 lots 9 THRU 12

WALLINGFORD-MERIDIAN STREETCAR HISTORIC DISTRICT

County and State

KING COUNTY, WA

OMB No. 1024-0018

Name of Property

Description

Built ca. 1906 according to the King County Assessor, this 1 story Classical Revival style bungalow features a brick foundation supporting the platform structure. Wood lap siding clads the building. The building features a front gable roof. A partial-width gabled front porch has classical columns. Windows are multi-lite wood sash.

Cultural Data

The 1910 Census listed Mark E. James as the owner of the house and employed as a lawyer. Charles C. James was listed as a renter in the house in 1910 as well; Charles worked as a clerk for a S.E. company. The 1920 Census listed Nicholas Anderberg as the owner of the building. Nicholas was born in Sweden and immigrated in 1885. Nicholas worked as a city policeman. The 1930 Census listed George Efring as the renter of the house. George worked as a carpet layer for a furniture store. The 1940 Census listed Pat Hennessy as the renter of the house. Pat was born in Canada and worked as a longshoreman.

4916 WOODLAWN AVE N

Historic name: Unknown Year Built: ca. 1906 Status: Contributing Secondary building: None Style: Craftsman Architect/Builder: Unknown/Unknown

Parcel: 4083800535 Plat: LAKE UNION 2ND ADD,

block 4 lots 11-12

Description

Built ca. 1906 according to the King County Assessor, this 1.5 story Craftsman style house was constructed as a single family dwelling but converted to multifamily. Wood lap siding clads the building. The building features a side gable roof with bargeboards and brackets. A shed roof dormer projects from the slope of the roof facing Woodlawn Avenue N. A partial-width gabled front porch with wood-clad porch supports shelters the front entrance. Windows are a mix of wood single hung sash and casements. Storm windows protect the original windows. Windows are wood.

Cultural Data

The 1930 Census listed Anna Savage as the household head with a household size of 5. They owned the house. Anna was born in Lithuania and immigrated in 1886.

WALLINGFORD-MERIDIAN STREETCAR HISTORIC DISTRICT

Name of Property

KING COUNTY, WA

County and State

8. State	ement of Significance			
Applicable National Register Criteria (Mark "x" in one or more boxes for the criteria qualifying the property for National Register listing.)		Areas of Significance (Enter categories from instructions.)		
	To Translat Register neurigi,	ARCHITECTURE		
XA	Property is associated with events that have made a significant contribution to the broad patterns of our history.	COMMUNITY PLANNING AND DEVELOPMENT		
В	Property is associated with the lives of persons significant in our past.			
x c	Property embodies the distinctive characteristics			
X	of a type, period, or method of construction or represents the work of a master, or possesses high artistic values, or represents a significant	Period of Significance		
	and distinguishable entity whose components lack individual distinction.	1901 - 1941		
D	Property has yielded, or is likely to yield, information important in prehistory or history.	Significant Dates		
		1901 – Green Lake Streetcar, start of service		
		1907 - Wallingford Streetcar, start of service		
Critori	a Considerations	1908 - Meridian Streetcar, start of service		
(Mark "x" in all the boxes that apply.)		1937 - Green Lake Streetcar, ceased service		
Prope	rty is:	1940 - Wallingford Streetcar, ceased service		
A	Owned by a religious institution or used for	1941 - Meridian Streetcar, ceased service		
	religious purposes.	Significant Person		
В	removed from its original location.	(Complete only if Criterion B is marked above.) N/A		
c	a birthplace or grave.			
D	a cemetery.	Cultural Affiliation N/A		
E	a reconstructed building, object, or structure.			
F	a commemorative property.			
G	less than 50 years old or achieving significance	Architect/Builder		
	within the past 50 years.	Jud Yoho, Stephen Berg, William Barr, Ellsworth		
		Storey, Edward L. Merritt, Charles Haynes,		
		Breitung & Buchinger, Gardner Gwinn,		

(Provide at least **one** paragraph for each area of significance.)

WALLINGFORD-MERIDIAN STREETCAR HISTORIC DISTRICT Name of Property	KING COUNTY, WA County and State		

Statement of Historical Significance

The Wallingford-Meridian Streetcar Historic District is significant under National Register Criteria A and C at the local level of significance in the areas of Architecture and Community Planning and Development, for the period of 1901 to 1941. The period begins in 1901, which coincides with the construction date of the oldest extant property in its original location within the district (4508 Bagley Avenue N, built ca. 1901) as well as the inauguration of street car service in the area, and ends in 1941, the last year streetcars were in operation within the proposed district. Streetcar lines accessing the district switched to motorized buses and trackless trolleys beginning in 1937; a transition completed in Wallingford in 1941 and throughout the city by 1944. The historic district is significant as a "Streetcar Suburb" under the multiple property listing "Historic Residential Suburbs in the United States, 1830—1960." The district is a residential neighborhood of contiguous residential subdivisions that are interrelated by their cohesive design. The majority of the properties constructed within the district were built after the arrival of the streetcar lines in the area and were in fact advertised for their proximity to public transit. The street features (e.g. street widths, lack of alleys), mix of popular architectural styles, and the clustering of apartment buildings on blocks closest to transit lines and the business district reflect this subtype of suburb.

The historic district meets the registration requirements for the Streetcar Suburb property type under the "Historic Residential Suburbs in the United States, 1830—1960" with its retention of the aforementioned physical features of a streetcar suburb. The district is significant under Criterion A as a Streetcar Suburb in the area of significance of Community Planning and Development as it represents residential development in Seattle spurred largely by population growth and located on then less expensive land outside the city center through the construction and use of streetcar lines. The historic district also is significant under Criterion C as a Streetcar Suburb in the area of significance of Architecture as the district reflects a period of intense growth in the city of Seattle and contains a wide variety of architectural styles popular in the Pacific Northwest during the first decades of the twentieth century.

Historical Background

The historic district is located within Seattle's Wallingford neighborhood. This neighborhood is located on a hill overlooking the north shores of Lake Union and is roughly bounded by Interstate 5 to east, Lake Union to the south, Stone Way N and Aurora Avenue N to the west, and N and NE 50th streets to the north. Like the historic district, Wallingford has largely been shaped by transportation connections due in part to its location between key early communities on the north side of Seattle—Ballard to the west and the University of Washington to the east—and close to north-south routes connecting downtown Seattle with cities, and later its own suburbs, to the north.

The area that would become Wallingford was largely wooded until the late nineteenth century, when development began primarily along the northern shores of Lake Union. The lake's waterfront was cleared of timber by 1887, with many of the hills north of the lake cleared by 1890. 16 Non-industrial development (i.e. residences and commercial buildings) extended north from the lake, but still within close proximity to the shoreline. Edgewater and Latona, small communities, emerged near the northern shores of the lake, particularly after the Seattle, Lake Shore & Eastern Railroad connected the lake to communities to the west and downtown via a trestle bridge in 1887. A large area north of the city, including what would become Wallingford, was incorporated within the City of Seattle in 1891. This annexation initiated a significant amount of platting activity between Lake Union and Green Lake although development did not immediately follow. By 1890 until 1900, the area that would become Wallingford was considered quite affordable in comparison to prices in the Queen Anne and Capitol Hill neighborhoods. A 1900 advertisement of real estate for sale indicated an entire block of 20 lots in the historic district's Lake Union 2nd Addition were priced at \$1,200 while two lots in Queen Anne were listed for \$1,100, and three lots near 20th Avenue and E Madison Street on Capitol Hill were listed as "cheap" for \$750.17

Streetcar line development in and through the area, following early plats, stimulated additional platting and the actual residential and commercial development within the plats. Real estate prices also increased with streetcar access. Development in the early 1900s only increased as the University of Washington campus to the east of Wallingford was selected as the location for a world's fair in 1909, the Alaska-Yukon-Pacific Exposition. The streetcar line that ran along NE 40th Street, south of the district, provided direct access to the fair and increased the number of residents and visitors passing through Wallingford on their way to the fair. Industrial development along the northern shores of Lake Union also pushed residential development further north as the Seattle Gas Light Company established its Lake Union facility in 1906 and a

OMB No. 1024-0018

Thomas Veith, "A Preliminary Sketch of Wallingford's History: 1855-1985" (2005), https://www.seattle.gov/Documents/Departments/Neighborhoods/HistoricPreservation/HistoricResourcesSurvey/context-wallingford.pdf, 10.

[&]quot;Something Attractive," The Seattle Daily Times, February 24, 1900: 3.

WALLINGFORD-MERIDIAN STREETCAR HISTORIC DISTRICT

KING COUNTY, WA
County and State

ADDITIONAL DOCUMENTATION

Section: Maps Page: 284

canal was dredged connecting Lake Washington, Lake Union, and Puget Sound beginning in 1911. During the 1910s, as the full channel was opened for ship traffic in 1917 reshaping development along the neighborhood's south edge, residential development in the historic district reached peak levels. The opening of the canal transformed Lake Union into a boatbuilding and marine industry center. Some of those who lived in Wallingford and the historic district worked in these lake-based industries, according to the census data.

The name "Wallingford Hill" for the area appeared in real estate advertisements in *The Seattle Times* and *The Seattle Post-Intelligencer* by 1908 as the Wallingford Avenue streetcar line was complete. By 1912, the Wallingford name for the neighborhood gained traction as it was used to brand two area churches: Wallingford Church (1414 N 42nd Street) and Wallingford Hill Baptist Mission (1929 N 45th Street). Prior to this point, "Wallingford" only appeared in city directories as a surname or a street address. John Wallingford, Jr., was a real estate developer who purchased a large tract of land north of Lake Union in 1888. In 1913, a newly constructed joint fire and police station at the southwest corner of N 45th Street and Densmore Avenue N, was named Wallingford Fire and Police Station (NRHP listed in 1983).

Seattle's population boomed in the 1920s and residential construction responded with the volume of construction within the historic district nearly reaching the level of the 1910s. Wallingford experienced a significant continued effort to infill its plats during this period. Apartment construction, providing greater density to the growing neighborhood, also occurred during this period, with many three- to four-story apartment blocks constructed near streetcar lines. Commercial construction also fleshed out key commercial corridors in the neighborhood, including N and NE 45th Street, Stone Way N, and the corner of N 40th Street and Wallingford Avenue N, a key transfer point, just south of the historic district, between the Wallingford and Meridian streetcar lines.²⁰

Wallingford has weathered changes over the last century—the removal of the streetcar lines in favor of motorized bus routes, industrial changes and remediation along Lake Union, and the effects of post-war suburbanization. The neighborhood has rebounded through revitalization and significant investment in the last 50 years.

Wallingford-Meridian Streetcar Neighborhood

Within the larger Wallingford neighborhood, the Wallingford-Meridian Streetcar neighborhood (aka Wallingford Historic District – North) is a residential area located immediately north of Wallingford's primary commercial corridor, N and NE 45th Street. The oldest property in the district was constructed in 1901 and most of the buildings in the proposed district were constructed prior to 1923, when Seattle adopted a new and sweeping zoning ordinance codifying use rather than construction quality.

Development in the district can largely be divided into four periods: 1901-1941, 1942-1956, 1957-1985, and 1986-present. The period between 1900 and 1941 is the district's period of significance and represents the district's initial construction and establishment as a streetcar suburb in Seattle. The 1942-1956 period had limited development, but reflects key transportation changes affecting the neighborhood and the impacts of the automobile. Between 1957 and 1985, the Wallingford neighborhood's population decreased—due to smaller family sizes, migration of young families to Seattle exurbs, 21 the Boeing Bust which impacted the economy of the entire region, and the closure of the Lake Union gas plant in 1956—resulting in the shuttering or reorganization of neighborhood schools.

After significant rehabilitation efforts to key institutions in the neighborhood and changing attitudes toward exurban living, the population decline was reversed, and Wallingford continued as a thriving residential area in Seattle.

Streetcar and Suburban Development, 1900-1941

This period reflects the first intensive wave of development in the district, building off the extensive platting that occurred in the Wallingford neighborhood. Key contributors to the growth of the district included the establishment and construction of neighborhood schools and transportation routes as well as the 1909 world's fair hosted at the University of Washington campus to the east—the Alaska-Yukon-Pacific Exposition (AYPE). The proposed historic district reflects a later wave of streetcar suburban development in Seattle, aligning with the consolidation of many streetcar lines under the Seattle Electric

¹⁸ "Wallingford Hill," *The Seattle Daily Times*, May 15, 1908: 20; "Wallingford Hill," *The Seattle Post-Intelligencer*, October 14, 1908: 15; "Wallingford Hill," *The Seattle Post-Intelligencer*, February 23, 1909: 15.

¹⁹ Paul Dorpat, "Wallingford, John Jr. (1833-1913)," *Historylink.org the Free Online Encyclopedia of Washington State History* (June 4, 2001), https://www.historylink.org/File/3463 (accessed December 17, 2021).

²⁰ Veith, "A Preliminary Sketch of Wallingford's History: 1855-1985," 60-68.

²¹ An "exurb" is a small, typically prosperous, community located beyond the suburbs of a city.

WALLINGFORD-MERIDIAN STREETCAR HISTORIC DISTRICT

KING COUNTY, WA
County and State

ADDITIONAL DOCUMENTATION

Section: Maps Page: 285

Company and the expansion of municipal utilities.²² Early streetcar suburbs developed in the 1880s and 1890s with the establishment of the Seattle, Lake Shore & Eastern Railroad and included Ballard, Fremont, Edgewater, Latona, and Ravenna.

Although much of the Wallingford neighborhood was platted between the 1880s and 1890s, the area remained sparsely developed the further north from the shores of Lake Union one traveled. Porterfield's Addition (1888), Lake Union 2nd Addition (1889), and the Baltimore Addition (1891) were the plats located within the district by 1900. By 1901 the Green Lake streetcar line extended north from downtown and Lake Union and looped around Green Lake. This line logged to the east along N 45th Street to run north along Interlake Avenue N, the historic district's west edge. 23 Real estate classifieds in The Seattle Daily Times advertised lots in the Lake Union 2nd Addition for their proximity to the new Green Lake streetcar line.²⁴ According to a 1905 Baist's Real Estate atlas of the area, there were approximately 72 buildings existing in the area bounded by N and NE 45th Street to the south, Interlake Avenue N to the west, N and NE 50th Street to the north, and 5th Avenue N to the east.25 Development at the turn of the century was still predominately located along the northern shores of Lake Union and close to the University of Washington campus to the east. Although portions of this area were platted in the 1880s and 1890s, larger, undivided acreages still remained. E. Brown retained 13 acres; E. L. Nichol, 5 acres; the W. P. Boyd Estate retained adjoining 10 acre and 20 acre parcels; and A. Schmidt, 10 acres. A new primary school was constructed in Wallingford at the southeast corner of 45th and Wallingford, just a half block from the district's southern boundary, in 1904—the NRHP-listed Interlake School, provided a school further north and west than the Latona School at 5th Avenue N and N 42nd Street. The few houses constructed in the area by 1905 predominately reflect Classical Revival architecture and simple forms, mostly 1-story bungalows.

Between 1905 and 1910, the number of buildings within the district more than doubled. Four plats were filed in the district in the course of four years on the eastern half of the district: University Hill Tracts (1905), University Hill Tracts 2nd Division (1906), Daniels' University Grove (1907), and Smiths University Addition (1908). The University Hill Tracts and University Hill Tracts 2nd Division—which encompassed the former W. P. Boyd Estate—were sold by Norman Bruen and Charles Best of the University Investment Company, who advertised the lots for their low price, views towards Lake Union and the University of Washington, and proximity to the university campus. Daniels' University Grove, sold by Leonard Daniels, advertised its lots as fronting the newly completed N and NE 45th Street streetcar line, within walking distance of the university, and within close proximity to multiple schools. Smith's University Addition encompassed the 5 acres previously owned by E. L. Nichol. These new plats, plus the establishment of neighborhood amenities and improvements, spurred on residential construction in the neighborhood. It is clear the neighborhood's growth followed the arrival of the streetcar lines, a key element of streetcar suburbs. Houses constructed between 1905 and 1910 continued to be predominately 1 and 1.5 stories in height, but new architectural trends began to appear. The Craftsman style arrived in the district by 1906 on a few houses, but these houses were still quite modest expressions of the new style.

In addition to the residences constructed, the Home of the Good Shepherd was established in 1907 with a campus between Meridian Avenue N and Sunnyside Avenue N and N 47th Street and N 50th Street—on acreage formerly owned by E. Brown.²⁷ The Home of the Good Shepherd was operated by sisters of the Good Shepherd Order and provided shelter, education, and guidance to young girls.²⁸ They also operated a commercial laundry to generate revenue. St. Benedict Roman Catholic Parish was founded in the area in 1906 and began meeting in the district in 1907 when the basement of their building at the northwest corner of N 49th Street and Wallingford Avenue was completed.²⁹ Lincoln High School was also a boon to the neighborhood when it opened in 1907, located at N 44th Street and Interlake Avenue N. The Elim Swedish Baptist Church was established in the area in 1903 and they constructed a new church building in the historic district between 1911 and 1913 at 2410 N 46th Street. Like many other congregations in Wallingford, this congregation was established by a group of

²² Veith, "A Preliminary Sketch of Wallingford's History: 1855-1985," 14-16.

²³ Ellis Morrison and Robinson A., "Morrison and Robinson's City of Seattle Vicinity," (1901), National Association for Olmsted Parks, map reference no. 02690-06 1901.

²⁴ Something Attractive," *The Seattle Daily Times*, February 24, 1900: 3; "Room Rental Agency," classified, *The Seattle Daily Times*, February 3, 1900: 20.

²⁵ G. Wm. Baist, *Baist's Real Estate Atlas of Surveys of Seattle, Wash*. (Philadelphia, PA: G. W. Baist, 1905), plates 16-17. Available via Seattle Public Library's "Seattle Maps and Atlases" digital collection.

²⁶ McClelland, Ames, and Pope, "Historic Residential Suburbs in the United States, 1830-1960," Section E, Page 5.

The Home of Good Shepherd, now the Good Shepherd Center, is listed in the National Register of Historic Places.

Toby Harris, "Home of the Good Shepherd," *HistoryLink.org the Free Online Encyclopedia of Washington State History* (May 29, 2002), https://www.historylink.org/file/3837 (accessed November 5, 2021).

²⁹ St. Benedict Catholic Church, "Mission & History," *St. Benedict Catholic Church*, https://parish.stbens.net/missionandhistory (accessed November 18, 2021).

WALLINGFORD-MERIDIAN STREETCAR HISTORIC DISTRICT

KING COUNTY, WA
County and State

ADDITIONAL DOCUMENTATION

Section: Maps Page: 286

immigrants, in this case Swedish immigrants.

The selection of Seattle for the 1909 World's Fair set in motion citywide improvements in preparation. Wallingford received many of these improvements, including grading, curbing, and sidewalks for Bagley, Corliss, Sunnyside, Eastern, and Meridian avenues between 1907 and 1909. The completion of streetcar lines connecting the district with other neighborhoods spurred development in order to supplement the existing Green Lake Line along Interlake Avenue N. Streetcar line tracks were laid east along N and NE 45th Street from Meridian Avenue N to the University District in 1907 and by 1908 connected with the Wallingford Avenue Line along Wallingford Avenue N. The Wallingford Avenue Line of the Seattle Electric Company also began service in January 1907. The Wallingford Avenue line ran south through the neighborhood and then west along the north edge of Lake Union to connect with neighborhoods to the west and downtown Seattle with the loop from the depot going to Pike, then Westlake, Fremont, Ewing Street, Wallingford Avenue, then to North 45th Street and Latona Avenue.³⁰ The Wallingford line was extended in 1909 to the AYPE grounds, but was cut back to NE 14th Avenue after the fair. NE 14th Avenue remained its northern terminus until May 16, 1928, when the new University loop between 43rd and 45th streets opened. By 1911 an extension of the line ran east from Wallingford Avenue N along N and NE 40th Street towards the University District.³¹ The Meridian Line with service through Wallingford began in July 1908 and was extended in 1909 to run north along Meridian Avenue N to N 56th Street and then north along Latona Avenue Ne to NE 65th Street.³² The Meridian Line was originally called Wallingford & 65th but changed to Meridian in the same year it opened.³³

In 1910, when the U.S. Federal Census was taken, there were just over 200 residences within the district. Of these 203 residences, 23-perecent were rentals while 72-percent were owner-occupied (5-percent did not have information). ³⁴ In the same year, the Wallingford Commercial Club was founded to promote Wallingford businesses, particularly along its emerging commercial corridor on N and NE 45th Street. ³⁵ The district's residents were largely white and U.S.- or European-born. The 1910 census lists the broad range of occupations held by residents within the district. Commerce was the main area of employment and included office workers, salespeople, professionals (accountants, architects, engineers), and specialty business employees (auto garages, bakers, tailors, and butchers). Industry in 1910 consisted mostly of trades people (painters, carpenters, brick layers) as well as people working in extraction (logging or mining), maritime-related jobs, and manufacturing. Other occupational fields were represented within the district, including government (fire/postal/police workers), education (teachers), religious, funerary, defense, healthcare, recreation and culture, and subsistence workers.

By 1910, the Craftsman style was firmly established as the dominant architectural style for the rapidly growing neighborhood. Earlier Craftsman houses often just had craftsman details, like brackets in the gable ends, applied to simple forms. But the publication of many plan books—including architect V. W. Voorhees' *Western Home Builder* (1907) and Jud Yoho's *Bungalow Magazine* (1912-1916) and *Craftsman Bungalow* (1916)— boosted the construction of more highly decorative and larger Craftsman style houses. A mixture of materials (wood, stone, brick), decorative bargeboards, massive brackets and knee bracing, porches with battered piers, began to appear on more and more new construction houses within the district.

The boosterism of the period and civic and infrastructure improvements appeared successful as the district's population and density increased over the next decade. The Fremont drawbridge (NRHP listed in 1982) opened in 1916; although west of the growing Wallingford neighborhood, it provided access to downtown Seattle. The University Bridge (NRHP listed in 1982) opened in 1919, east of the district, but provided access to East Lake and Capitol Hill. By 1920, the district had grown significantly, both in population and the number of residential buildings (472 buildings). The rental to owner-occupied ratio of the residences in the district remained very similar to that from 1910. Of the 472 residences, 22-perecent were rentals and 77.5-percent were owner-occupied (roughly .5-percent did not have information). The same range of occupations was represented within the district in 1920 and the neighborhood remained largely white and of Euro-American descent.

In the midst of the historic district's growth, the City of Seattle established the Seattle Zoning Commission, via Ordinance 40407 in 1920. The commission began surveying the city to report to City Council on a recommended zoning or districting ordinance. Prior to this survey, there were a series of building ordinances that predominately focused on fire prevention and established "classes" of buildings, based on construction materials and techniques. After the Zoning Commission completed

Leslie Blanchard, The Street Railway Era in Seattle: A Chronicle of Six Decades (Forty Fort, PA: Harold E. Cox, 1968), 116.

Charles D. Raymer & Co., Raymer's Dictionary of Greater Seattle (Seattle, WA: Chas. D. Raymer & Co., 1908).

³² Virgil Bogue, engineer, "Map of the City of Seattle and Adjacent Territory, Map No. 1" (1911), prepared for the Municipal Plans Commission, City of Seattle Municipal Archives.

³³ Blanchard, The Street Railway Era in Seattle, 116.

³⁴ 1910 U.S. Census.

³⁵ Folke Nyberg and Victor Steinbrueck, "Wallingford: An Inventory of Buildings and urban Design Resources" (2005), prepared for Historic Seattle Preservation and Development Authority.

WALLINGFORD-MERIDIAN STREETCAR HISTORIC DISTRICT

KING COUNTY, WA
County and State

ADDITIONAL DOCUMENTATION

Section: Maps Page: 287

their survey, the City Council adopted Ordinance 45382 (i.e. the Zoning Ordinance) in 1923, which divided the city into districts and rather than just focusing on building materials, also began also regulating the use, heights, and size of buildings, and restricting the location of trades and industries.³⁶ The 1923 Zoning Ordinance largely documented existing uses. Over 75-percent of the historic district was constructed in or prior to 1923 when Ordinance 45382 was adopted to regulate, restrict, and limit building uses, sizes, and locations. The land within the historic district was classified as within a First Residence zone with the exception of the Home of the Good Shepherd, which was classified as a Second Residence zone. First Residence districts allowed the following uses:

- Single family dwellings
- Public schools
- Private schools i.e., schools with prescribed courses of study given and graded in a manner similar to public schools or are of a higher degree
- Churches
- Parks and playgrounds (including park buildings)
- Art gallery or library building
- · Private conservatories for plants or flowers
- Railroad and shelter stations

The significant buildout of the Wallingford neighborhood by the mid-1920s was noted in *The Seattle Daily Times* on October 25, 1925. Property values skyrocketed in 1925, with business property along N and NE 45th Street, at the south edge of the historic district, valued at roughly \$50 a front foot in early 1925, increasing by five-fold to \$250 a front foot by the end of October 1925.³⁷ The historic district's location within Wallingford on the main east—west thoroughfare between Ballard and Fremont to the west and the University District to the east as well as adjoining the North Trunk Highway (now Aurora Avenue and Highway 99) to the west made it and the larger Wallingford neighborhood an ideal location for new construction in the quickly growing city. The *Times* article further states that the neighborhood, including the historic district, was "rapidly reaching the point of saturation—that is virtually every available building lot is occupied by a home. It is the home center of the metropolis."³⁸

News coverage also highlighted the recent zoning ordinance, stating that no hotels or apartment houses existed in the neighborhood outside of the one-half block commercial zones along Wallingford Avenue N between N 34th and N 45th streets and along N 45th Street between Stone Way N and 1st Avenue NE. Despite this advertising, apartment houses and hotels did exist within the neighborhood as many pre-dated the 1923 Zoning Ordinance. But the Wallingford Commercial Club began to petition the Zoning Commission to rezone part of the neighborhood to allow for additional apartment home construction in blocks adjacent to N and NE 45th Street to continue to grow the community. Several apartment buildings within the historic district adjacent N 45th Street, as well as the courtyard apartments along N 48th Street were built between 1925 and 1929 and contributed to this effort to support increased density adjacent the commercial core. The rise of the automobile was evident in the garages constructed at both single- and multi-family residences. The community also petitioned for additional access to downtown, seeking construction of a high bridge, rather than another draw bridge, over the ship canal.

By 1930, most of the available lots in the historic district had been built out. Streetlights lit portions of the neighborhood and it was a thriving residential area in the city. The Wallingford neighborhood, inclusive the historic district, had a population of over 50,000. The efforts of the Commercial Club (and other neighborhoods, politicians, and business owners) for a high bridge connection with downtown came to fruition in the 1930s. Work began on the Aurora Avenue Bridge (officially named the George Washington Memorial Bridge) in 1929 after a route over the ship canal was selected. In the midst of bridge construction, Seattle City Council adopted an ordinance in June 1930 approving an extension of the Aurora Avenue speedway/highway through Woodland Park. The Aurora Bridge opened to auto traffic in February 1932 and the highway in 1933.³⁹

Seattle Municipal Archives, "Research Historic Land Use and Zoning," Seattle Municipal Archives, https://www.seattle.gov/cityarchives/search-collections/research-tips-and-tools/researching-land-use-and-zoning (accessed November 5, 2021).

^{37 &}quot;Wallingford Grows Rapidly: Population Exceeds 50,000," The Seattle Daily Times, October 25, 1925: 7.

³⁸ Ibid.

Kit Oldham, "Seattle City Council Votes to Build Aurora Avenue Through Woodland Park on June 30, 1930," *The Free Online Encyclopedia of Washington State History* (February 17, 2007), https://www.historylink.org/File/8093 (accessed November 15, 2021).

WALLINGFORD-MERIDIAN STREETCAR HISTORIC DISTRICT

KING COUNTY, WA
County and State

ADDITIONAL DOCUMENTATION

Section: Maps Page: 288

The completion of the speedway along the west edge of Wallingford made the neighborhood more physically accessible. However, it spurred a shift in transportation away from the streetcars that had shaped the early development of both Wallingford and the historic district. Highway access to the neighborhood, along with the steady increase in personal automobile ownership and use, altered the landscape of the neighborhood and led to the decline and, ultimately, cessation of streetcar traffic to and through the district and neighborhood.

In the midst of these transportation changes and the nationwide Great Depression, the historic district had an over 10-percent increase in the number of rental households, from 22-percent of houses in the district occupied by renters in 1920 to 33percent in 1930. This contrasts with the city-wide rental rate of just under 50-percent of dwelling units occupied by renters. 40 The U.S. Government had been encouraging home ownership to middle class families for years, but it still remained out of financial reach for most urban and working-class families and individuals as banks often required a 50-percent down payment, interest only payments, and repayment in full after 5-7 years.⁴¹ Under President Franklin D. Roosevelt, the Home Owners' Loan Corporation (HOLC) was established in 1933, which purchased mortgages on the brink of foreclosure and issued new mortgages with longer repayment schedules that were also amortized (i.e. payments included both principal and interest). The HOLC had lower interest rates and required borrowers to maintain regular payment schedules, so the HOLC was naturally concerned about the risk of borrowers defaulting on their loans. The HOLC incorporated an appraisal process in its lending practices, requiring an assessment of the houses, condition of the surrounding neighborhood, and neighborhood demographics, including race. They created color-coded maps, or residential security maps, to demonstrate the "risk" associated with loans in particular neighborhoods. Higher risk levels corresponded with areas near noxious industrial operations or having greater numbers of people of color and lower incomes. An area of southern Wallingford near the gas plant located on the shore of Lake Union was shaded red (redlined) on the maps. This area is not within and is some distance away from the historic district.

Congress then passed the National Housing Act of 1934, establishing the Federal Housing Administration (FHA) which insured bank mortgages. The FHA continued the exclusionary practices of the HOLC in its appraisal process. According to Richard Rothstein in his book *The Color of Law,* "The FHA judged that properties would probably be too risky for insurance if they were in racially mixed neighborhoods or even in white neighborhoods near black ones that might possibly integrate in the future." These practices encouraged real estate agents, developers, and residents to write racially restrictive covenants to prevent their neighborhoods from being "redlined." Although there is no evidence that there were any formal restrictive covenants in the historic district, it is clear that de facto segregation was at play in Seattle and Wallingford. Few individuals of color resided within the boundaries of the district and much of the Wallingford area received a "B" or "still desirable" ranking on the 1936 residential security map and was described as follows:

The residents are practically 100% American of moderate means, with annual incomes of \$1500 to \$3000. The homes are both modern and seem-modern in type, with a sprinkling of old-style residents. The district is predominately residential in character and densely settled. It is a very popular district to desirable tenants and the permanent type of home owners. The residences are being maintained in from fair to good conditions.⁴⁴

In comparison to other areas of Seattle, Wallingford was not unique in its lack of racial diversity. The Phinney Ridge and Green Lake area, north of the historic district, was also ranked as "B" and was also noted for its white residents. Ballard, also ranked "B," was noted as the "Scandinavian" section of Seattle. Three "B" ranked neighborhoods east of the University District—Windermere, Laurelhurst, and Hawthorne Hills—were noted for their racial restrictions. And the North Broadway and Capitol Hill area, with the exception of the western hillside, were also noted for not having racial problems or lower-income

⁴⁰ U.S. Department of Commerce, "Washington," in *Housing: General Characteristics, Part 1: United States Summary*, Volume II (Washington: United States Government Printing Office, 1943). Statistics were found in "Table 1—Occupied Dwelling Units" on page 731. Content available at https://www2.census.gov/library/publications/decennial/1940/housing-volume-2/housing-v2p5-ch10.pdf.

All Richard Rothstein, *The Color of Law: A Forgotten History of How Our Government Segregated America* (New York: Liveright Publishing Corporation, 2018), 63.

Rothstein, The Color of Law, 65.

⁴³ Catherine Silva, "Racial Restrictive Covenants: Enforcing Neighborhood Segregation in Seattle," *The Seattle Civil Rights & Labor History Project* (2009), https://depts.washington.edu/civilr/covenants_report.htm (accessed November 15, 2021).

Robert K. Nelson, LaDale Winling, Richard Marciano, Nathan Connolly, et al., "Mapping Inequality," *American Panorama*, ed. Robert K. Nelson and Edward L. Ayers, accessed November 15, 2021, https://dsl.richmond.edu/panorama/redlining/#loc=12/47.57/-122.359&city=seattle-wa&area=B3.

WALLINGFORD-MERIDIAN STREETCAR HISTORIC DISTRICT

KING COUNTY, WA
County and State

ADDITIONAL DOCUMENTATION

Section: Maps Page: 289

residents.45

Discussion around "trackless trolley" (i.e. trolleys or busses propelled by an electric current in a wire run above the street) or motorized bus systems in Seattle began in earnest in the 1920s, particularly as the city's municipal railway system had substantial debt. 46 The primary consideration by the city was the reduced cost of construction of the trackless trolley versus laying streetcar tracks. 47 Conversations about transforming public transportation gained traction in the 1930s and trackless trolley and bus routes began to supplant the older street car lines. The Green Lake Line was replaced by buses in 1937, followed by the Wallingford Line in 1940, and the Meridian Line in 1941. The transition to electric or motorized buses was completed in 1941 when the last streetcar ran in the city. 48 The city was able to apply to the federal government for financial assistance, via a \$10 million loan from the Reconstruction Finance Corporation, to implement their revised transportation program. The city removed streetcar tracks throughout the city and repaved streets between 1943 and 1944. The dominance of the automobile was reflected in particular in new commercial construction, with an emphasis on parking lots. A Safeway Store was constructed at 2205 N 45th Street in 1941 (demolished in 2005), adjacent the historic district, with an associated parking lot, reflecting the desire of customers to drive to the store.

From Streetcar to Automobile Suburb, 1942-1955

The popularity of the automobile was apparent by the mid-1930s with an increase in residential garage and replacement of the once ubiquitous streetcar lines with bus lines. Development around and within the historic district reflected the predominance of the car with commercial development along N and NE 45th Street emphasizing parking lots and residences featuring street-facing garages (rather than garages set towards the back of the lots). Garages grew in popularity in the 1920s and increased in the 1930s and 1940s.

In the midst of these transportation efforts, World War II raged abroad with a number of implications on the home front, including a housing shortage as the city's population surged to support the local defense industry. Between 1940 and 1950, Seattle's population increased 27-percent, from approximately 368,000 to over 467,500.⁴⁹ The number of renters in the historic district continued to increase during the depression years according to census records. By 1940, 40-percent of the houses within the district were renter-occupied, up 7-percent from 1930. This increase aligns with the city-wide increases in renter tenancy. By 1940, over 55-percent of the city's housing units were renter-occupied.⁵⁰

The automobile increasingly shaped the physical character of the commercial core along the south edge of the historic district and the surrounding Wallingford neighborhood in the post-WWII era. The commercial district began to increasingly cater to auto-oriented rather than pedestrian-oriented shopping and traffic. Wald's Foodland opened at Wallingford Avenue N and N 45th Street in 1950 (renamed Food Giant in 1953) adjacent the historic district; the store's main elevation was not only setback from the street further than adjacent commercial buildings to accommodate a parking lot but also a large rooftop sign to easily advertise to cars passing by. The status of N and NE 45th Street as an auto thoroughfare was cemented with the construction of the fast food hamburger stand Dick's Drive-in—the first stand in an expanding local chain of restaurants—in 1954.

Wallingford at the Turning Point, 1956-1985

Land use, transportation, and population changes in the surrounding Wallingford and Seattle neighborhoods impacted the historic district in the 1950s, 60s, and 70s. Furthermore, the financial losses of Boeing, a prime industry in Seattle, in 1971 sent a ripple effect of population and income decline through the city, neighborhood and historic district.

Land use changes include City Council's adoption of a new city land use ordinance (Ordinance 86300) in 1957, repealing the 1923 ordinance. Key elements of this new ordinance—later codified under Title 26, Zoning Code, in the Seattle Municipal Code—established requirements for off-street parking and reclassified zones. The First and Second districts of the 1923 Zoning Ordinance were now "low density residential area" and "high density residential area." Within those zoning categories, the historic district was rezoned primarily RS 5000 (single family residence high density zone) with portions along Meridian

Nelson, Winling, Marciano, Connolly, et al., "Mapping Inequality."

Walt Crowley, "Street Railways in Seattle," *The Free Online Encyclopedia of Washington State History* (October 2, 2020), https://www.historylink.org/File/2707 (accessed November 15, 2021).

^{47 &}quot;Urges Trackless Trolley for City," The Seattle Daily Times, August 18, 1921: 1.

Crowley, "Street Railways in Seattle,"

⁴⁹ U.S. Department of Commerce, "1950 Census of Population: Number of Inhabitants: Washington," Volume 1, 47-8, https://www2.census.gov/library/publications/decennial/1950/population-volume-1/vol-01-50.pdf. Statistics found in "Table 4 – Population of Urban Places of 10,000 or more from the Earliest Census to 1950."

U.S. Department of Commerce, "Washington," in Housing: General Characteristics, Part 1: United States Summary.

WALLINGFORD-MERIDIAN STREETCAR HISTORIC DISTRICT

KING COUNTY, WA
County and State

ADDITIONAL DOCUMENTATION

Section: Maps Page: 290

Avenue and the south side of N 46th Street backing up to the business district zoned RD 5000 (duplex residence high density zone). Within the historic district, the northeast corner of Meridian Avenue N and N 46th Street, the north side of N 46th Street between Interlake Avenue N and Meridian Avenue N, the south side of N 46th Street between Interlake and Densmore Avenues N, were rezoned RM (multiple residence low density zone). Multi-family infill construction within the historic district occurred largely within the RM zoned areas. In addition to regulating use, height, size, location, and parking for buildings and structures, the new zoning ordinance also emphasized the importance of stable property values, stating, "The economic stability of land use areas and conservation of building values are promoted and protected thereby." This reinforced the effects of ongoing exclusionary lending practices, and put into policy the exclusionary priority given to single family housing. Greater flexibility in property use was allowed for within the 1923 Zoning Ordinance, but severely limited with the 1957 Zoning Ordinance and associated Comprehensive Plan.

Continued transportation improvements affected the historic district and surrounding development. Plans for a Seattle Freeway (Interstate 5) began in 1951, with federal approval and funding occurring in October 1957. The right-of-way for the new freeway required the Washington State Highway Department to acquire a two-block swath of properties between 5th Avenue N and 7th Avenue N, abutting the eastern boundary of the historic district. All the properties in these two blocks were demolished or sold at auction; the sold properties were other salvaged or moved to new sites).⁵² All properties in the path of the freeway were deemed nuisances, regardless of condition.⁵³

The entire length of Interstate 5 through Seattle opened in 1965. Although this path abuts rather than bisects the district, the concrete highway restricted Wallingford's access to the University District, which had originally been a selling feature in the neighborhood's infancy. The ease of access to freeways, with Aurora Avenue/Highway 99 to the west and Interstate 5 to the east, made shopping farther outside of the neighborhood easier for residents.

Residential construction remained minimal in the historic district during the post-war years with a handful of apartment buildings constructed. As the population declined in the area, the value of Wallingford's proximity to the University of Washington reemerged. As enrollment boomed at the university, first with veterans utilizing the benefits from the G.I. Bill and then their children, the campus faced a severe housing shortage. Developers and property managers looked to surrounding neighborhoods to house students. Many single-family houses in Wallingford's neighborhood were converted to duplexes.⁵⁴ Property owners within the neighborhood pushed back against this effort, seeking to retain the single-family land use and complained to the City. Their efforts resulted in a prohibition on new duplexes in much of the neighborhood.⁵⁵

The coal-conversion "town-gas" plant on the northern shores of Lake Union—a key industry south of the district—closed in 1956. Although the closure of the plant eliminated the air pollution that had plagued the neighborhood south of N 40th St, the contaminated site faced an uphill battle to redevelopment and it served as a parking lot for years. Other closures in the district and the surrounding neighborhood included Interlake School as an elementary school in 1972, Home of the Good Shepherd in 1973, and Lincoln High School in 1981. Interlake was declared surplus in 1981 when Lincoln High School closed. The closure of these key institutions threatened to destabilize the neighborhood and district, but preservation and revitalization efforts turned many of these potential loses into gains for the district.

Proposals to turn the Home of the Good Shepherd (NRHP listed in 1978) site into a shopping center were defeated when neighborhood activism forced the City of Seattle to purchase the Home of the Good Shepherd property in 1976, later leasing the building to the Historic Seattle Preservation and Development Authority. The site west of the building was converted to a public park and playground, named Meridian Playground. Today, Historic Seattle operates the building, the Good Shepherd Center, as a multi-purpose community center, housing non-profit organizations, schools, small businesses, and a senior center.

The City of Seattle agreed to purchase the former gas plant on Lake Union from the gas company in 1962 and began the decade long process of remediating the site to convert it into a public park. Gas Works Park (NRHP listed in 2013) opened to the public in 1975 and remains a draw to the greater Wallingford neighborhood. The Interlake School (NRHP listed in 1983)

⁵¹ City of Seattle, "Ordinance No. 86300," Section 2.1, page 2, http://clerk.seattle.gov/~archives/Ordinances/Ord 86300.pdf.

Veith, "A Preliminary Sketch of Wallingford's History: 1855-1985;" Paula Becker, "Washington establishes an office for clearing the route of the Seattle Freeway (Interstate 5) on April 1, 1957," *Historylink.org the Free Online Encyclopedia of Washington State History* (December 1, 2002), https://www.historylink.org/File/4168 (accessed December 20, 2021).

⁵³ Becker, "Washington establishes an office..."

Joshua McNichols, "Wallingford Fought Developers Decades Before it Was Hip," *KUOW* (September 9, 2017), https://kuow.org/stories/wallingford-fought-developers-decades-it-was-hip/ (accessed November 16, 2021). bid.

WALLINGFORD-MERIDIAN STREETCAR HISTORIC DISTRICT

KING COUNTY, WA
County and State

ADDITIONAL DOCUMENTATION

Section: Maps Page: 291

was leased to a developer in 1982 who rehabilitated it and converted it to a mixed use building with retail, restaurant, and residential spaces. The Interlake School is now known as Wallingford Center.

In the 1990s, city planning introduced the urban village concept and over 25 blocks of the proposed historic district were designated as a Residential Urban Village (west of Sunnyside Avenue N, excluding the Good Shepherd Center, Meridian Playground and the lots east of it). This designation identified this area of Wallingford as able to accommodate additional growth with increased density. The urban village strategy intends to accommodate increases in population by concentrating density in identified neighborhoods. The Wallingford Neighborhood Plan (1994) noted rising real estate prices and property taxes for the neighborhood as it became an increasingly desirable place to live. The residential trends of the 1950s through 1970s were reversed by the 1990s after the key redevelopment projects were completed. High density residential construction has increased within the last two decades along the south and west edges of the historic district, aligning with the urban village designation and the increased density pressure near the proposed district's commercial corridors.

The Wallingford-Meridian Streetcar Historic District and the "Historic Residential Suburbs" MPD

The Wallingford-Meridian Streetcar Historic District is being nominated under the "Historic Residential Suburbs" Multiple Property Documentation (MPD) form and meets the guidelines for evaluation and registration specified in the document. The MPD defines a historic residential suburb as,

A geographic area, usually located outside the central city, that was historically connected to the city by one or more modes of transportation; subdivided and developed primarily for residential use according to a plan; and possessing a significant concentration, linkage, and continuity of dwellings on small parcels of land, roads and streets, utilities, and community facilities.⁵⁶

The Wallingford-Meridian Streetcar Historic District meets this definition as it applies to "a grouping of contiguous subdivisions that during the historic period collectively assumed a cohesive identity as a historic neighborhood or suburb." The district is a residential neighborhood that through historic events and associations has achieved a cohesive identity, is located along streetcar lines, and is a group of contiguous residential subdivision that are historically interrelated by design, planning, and historic association.

The Wallingford-Meridian Streetcar Historic District developed in the midst of a population and construction boom in Seattle and the establishment of streetcar lines into the area provided reasonably priced housing with easy access to downtown and the university district. The proposed district features a significant concentration of Craftsman bungalows, creating a cohesive visual identity within the neighborhood and reflecting the intense development that occurred in just a few decades.

Application of the "Historic Residential Suburbs" MPD's Registration Requirements

As noted in the "Statement of Historical Significance," the Wallingford-Meridian Streetcar Historic District is being nominated under National Register Criteria A and C.58

The district's significance under Criterion A, Community Planning and Development, under the MPD is justified because the Wallingford-Meridian Streetcar Historic District it reflects the rapid growth of Seattle at the beginning of the 20th century, necessitating increased housing stock further away but still connected to the downtown core.

The district's significance under Criterion C, Architecture, under the MPD, is justified because the Wallingford-Meridian Streetcar Historic District—with its numerous Craftsman and Colonial Revival bungalows and foursquares as well as later more elaborate bungalows and period Revival homes—reflects the concentrations of suburban houses that were developed along streetcar lines for working-class and middle-income home buyers at the turn of the 20th century. The Wallingford-Meridian Historic District is an important collection of early 20th century housing in Seattle.

The district retains its historic integrity achieved during the period of significance (1901-1941); alterations to the neighborhood since the period of significance have not substantially diminished the district's ability to convey its significance. Its integrity is

⁵⁶ McClelland, Ames, and Pope, "Historic Residential Suburbs in the United States, 1830-1960," Section F, 44.

⁵⁷ Ibid.

⁵⁸ Ibid., Section 6, 58-60.

WALLINGFORD-MERIDIAN STREETCAR HISTORIC DISTRICT

KING COUNTY, WA
County and State

ADDITIONAL DOCUMENTATION

Section: Maps Page: 292

conveyed through the district's location, design, setting, materials, workmanship, feeling, and association.

The district's **location** remains intact, with the size, shape, and orientation of blocks and lots consistent since the period of significance. Although transportation to the district has changed—with the removal of the streetcar car lines and an increased orientation towards the automobile—these alterations have not diminished the integrity of the district.

The **design** of the district remains largely intact with the arrangement and hierarchy of streets and blocks as well the collection of residences exhibiting a mix of popular architectural styles, mainly the Craftsman style, during the period of significance. The district's pattern of single and multiple family, as well as religious facility, development remains evident. While common alterations throughout the district include window and porch changes, small additions, and some demolitions, they do not detract from the overall design character and quality of the district.

The **setting** within the district remains largely intact, which is residential in character with a few institutional buildings (e.g., churches). The residential properties are primarily single-family in form, but there are several multiple family residences within the district, primarily sited within close proximity to the former streetcar lines along N and NE 45th Street, Meridian Avenue N, and Interlake Avenue N. The setting around the district has changed with the growth of the neighborhood's commercial corridor along N and NE 45th Streets transitioning single family buildings to commercial use and replacing them with low-rise commercial buildings. Commercial development along Stone Way N has also replaced single family dwellings along the street.

The district retains many of its original **materials**, from buildings to the roadway, sidewalks, street trees, and curbing. Most contributing resources retain key exterior cladding and window materials related to their original construction, which are primarily wood (horizontal siding and shingles), brick, and stucco. Resources that do not retain original materials typically have modern materials, including vinyl siding and windows or cement fiber board siding.

The original **workmanship** within the historic district remains largely intact and is evident in the design and quality of the buildings, conveying the skills of the architects and builders who design and built them.

The historic district retains a remarkable historic **feeling**. When walking or driving through the district, the arrangement of streets, lot sizes, variety and quality of architecture, and proximity to commercial corridors (and former streetcar lines) convey patterns of suburban life in the early twentieth century.

The district retains integrity of **association** as the plats remain in continued majority residential use and continue to anchor the core development area associated with the growth of Wallingford. The organizational framework established by the plats and the buildings convey the period when they achieved importance and continue to reflect design principles.

Conclusion

The Wallingford-Meridian Streetcar Historic District provides an excellent example of a streetcar suburb in the city of Seattle, representing community planning and residential development in response to streetcar construction as the city's population and physical footprint expanded. The district also continues to reflects a wide variety of architectural styles, but the Craftsman style in particular, popular in the Pacific Northwest during the first decades of the twentieth century. Due to these associations, and the district's ability to convey them, the Wallingford-Meridian Streetcar Historic District is eligible for listing in the National Register of Historic Places under Criteria A and C in the areas of Community Planning and Development and Architecture under the Multiple Property Documentation "Historic Residential Suburbs in the United States, 1830-1960."

WALLINGFORD-MERIDIAN STREETCAR HISTORIC DISTRICT

KING COUNTY, WA
County and State

ADDITIONAL DOCUMENTATION

Section: Maps Page: 293

9. Major Bibliographical References

Bibliography (Cite the books, articles, and other sources used in preparing this form.)

- Baist, G. Wm. *Baist's Real Estate Atlas of Surveys of Seattle, Wash*. Philadelphia, PA: G. W. Baist, 1905. Plates 16-17. Available via Seattle Public Library's "Seattle Maps and Atlases" digital collection.
- Becker, Paula. "Washington establishes an office for clearing the route of the Seattle Freeway (Interstate 5) on April 1, 1957."

 Historylink.org the Free Online Encyclopedia of Washington State History. December 1, 2002.

 https://www.historylink.org/File/4168. Accessed December 20, 2021.
- Blanchard, Leslie. The Street Railway Era in Seattle: A Chronicle of Six Decades. Forty Fort, PA: Harold E. Cox, 1968.
- Bogue, Virgil, engineer. "Map of the City of Seattle and Adjacent Territory, Map No. 1." 1911. Prepared for the Municipal Plans Commission, City of Seattle Municipal Archives.
- Charles D. Raymer & Co. Raymer's Dictionary of Greater Seattle, Seattle, WA: Chas. D. Raymer & Co., 1908.
- City of Seattle. "Ordinance No. 86300." Section 2.1, page 2. http://clerk.seattle.gov/~archives/Ordinances/Ord_86300.pdf.
- ---. "Tree in the Public Right of Way." *City of Seattle, Seattle Map Server.*https://gisrevprxy.seattle.gov/arcgis/rest/services/ext/WM_CityGISLayers/MapServer/3. Accessed October 15, 2021.
- Crowley, Walt. "Street Railways in Seattle." *Historylink.org the Free Online Encyclopedia of Washington State History*. October 2, 2020. https://www.historylink.org/File/2707. Accessed November 15, 2021.
- Dorpat, Paul. "Wallingford, John Jr. (1833-1913)." *Historylink.org the Free Online Encyclopedia of Washington State History*. June 4, 2001. https://www.historylink.org/File/3463. Accessed December 17, 2021.
- Gowans, Alan. *The Comfortable House: North American Suburban Architecture, 1890-1930.* Cambridge, MA: The MIT Press, 1986.
- Harris, Toby. "Home of the Good Shepherd." *HistoryLink.org the Free Online Encyclopedia of Washington State History*. May 29, 2002. https://www.historylink.org/file/3837. Accessed November 5, 2021.
- McAlester, Virginia & Lee. A Field Guide to American Houses. New York: Alfred A. Knopf, 2006.
- McAlester, Virginia. A Field Guide to American Houses. New York: Alfred A. Knopf, 2013.
- McClelland, Linda Flint, David L. Ames, and Sarah Dillard Pope. "Historic Residential Suburbs in the United States, 1830-1960." Multiple Property Documentation Form.
- McNichols, Joshua. "Wallingford Fought Developers Decades Before it Was Hip." *KUOW.* September 9, 2017. https://kuow.org/stories/wallingford-fought-developers-decades-it-was-hip/. Accessed November 16, 2021.
- Morrison, Ellis, and Robinson A. "Morrison and Robinson's City of Seattle Vicinity." 1901. National Association for Olmsted Parks. Map reference no. 02690-06_1901.
- Nelson, Robert K., LaDale Winling, Richard Marciano, Nathan Connolly, et al. "Mapping Inequality." *American Panorama*. Ed. Robert K. Nelson and Edward L. Ayers. Accessed November 15, 2021. https://dsl.richmond.edu/panorama/redlining/#loc=12/47.57/-122.359&city=seattle-wa&area=B3.
- Nyberg, Folke, and Victor Steinbrueck. "Wallingford: An Inventory of Buildings and urban Design Resources." 2005. Prepared for Historic Seattle Preservation and Development Authority.
- Oldham, Kit. "Seattle City Council Votes to Build Aurora Avenue Through Woodland Park on June 30, 1930." *The Free Online Encyclopedia of Washington State History*. February 17, 2007. https://www.historylink.org/File/8093. Accessed November 15, 2021.
- Ore, Janet. The Seattle Bungalow: People and Houses, 1900-1940. Seattle: University of Washington Press, 2006.
- "Room Rental Agency." Classified. The Seattle Daily Times. February 3, 1900: 20.
- Rothstein, Richard. *The Color of Law: A Forgotten History of How Our Government Segregated America.* New York: Liveright Publishing Corporation, 2018.

WALLINGFORD-MERIDIAN STREETCAR HISTORIC DISTRICT

KING COUNTY, WA
County and State

ADDITIONAL DOCUMENTATION

Section: Maps Page: 294

- Scheltema, Gajus, and Heleen Westerhuijs, eds. *Exploring Historic Dutch New York*. New York: Museum of the City of New York/Dover Publications, 2011.
- Seattle Municipal Archives. "Research Historic Land Use and Zoning." Seattle Municipal Archives.

 https://www.seattle.gov/cityarchives/search-collections/research-tips-and-tools/researching-land-use-and-zoning.

 Accessed November 5, 2021.
- Sheridan, Mimi, AICP. "Seattle Apartment Buildings, 1900-1957, MPS." Multiple Property Listing. No. 64501031. https://wisaard.dahp.wa.gov/api/resultgroup/187724/doc?token=undefined.
- Silva, Catherine. "Racial Restrictive Covenants: Enforcing Neighborhood Segregation in Seattle." *The Seattle Civil Rights* & Labor History Project. 2009. https://depts.washington.edu/civilr/covenants_report.htm. Accessed November 15, 2021.
- "Something Attractive." The Seattle Daily Times. February 24, 1900: 3;
- St. Benedict Catholic Church. "Mission & History." St. Benedict Catholic Church. https://parish.stbens.net/missionandhistory.

 Accessed November 18, 2021.
- Swope, Caroline T. Classic Houses of Seattle: High Style to Vernacular, 1870-1950. Portland, OR: Timber Press, Inc., 2005.
- "Urges Trackless Trolley for City." The Seattle Daily Times. August 18, 1921: 1.
- U.S. Department of Commerce. "1950 Census of Population: Number of Inhabitants: Washington." Volume 1, 47-8. https://www2.census.gov/library/publications/decennial/1950/population-volume-1/vol-01-50.pdf.
- ---. "Washington." In *Housing: General Characteristics, Part 1: United States Summary*. Volume II. Washington: United States Government Printing Office, 1943. https://www2.census.gov/library/publications/decennial/1940/housing-volume-2/housing-v2p5-ch10.pdf.
- U.S. Department of Commerce, Bureau of the Census. *Fifteenth Census of the United States (1930)*. Washington, King County, Seattle City. Districts 33, 35, 49, 51, 52, 54.
- ---. Fourteenth Census of the United States (1920). Washington, King County, Seattle City. Districts 69, 70, 71, 123.
- ---. Sixteenth Census of the United States (1940). Washington, King County, Seattle City. Districts 40-85, 40-86, 40-89, 40-90, 40-91.
- ---. Thirteenth Census of the United States (1910). Washington, King County, Seattle City. Districts 170, 178, 179, and 180.
- Veith, Thomas. "A Preliminary Sketch of Wallingford's History: 1855-1985." 2005.

 https://www.seattle.gov/Documents/Departments/Neighborhoods/HistoricPreservation/HistoricResourcesSurvey/context-wallingford.pdf.
- "Wallingford Grows Rapidly: Population Exceeds 50,000." The Seattle Daily Times. October 25, 1925: 7.
- "Wallingford Hill." The Seattle Daily Times. May 15, 1908: 20.
- ---. The Seattle Post-Intelligencer. February 23, 1909: 15.
- ---. The Seattle Post-Intelligencer. October 14, 1908: 15.
- Washington State Department of Archaeology and Historic Preservation. "Collegiate Gothic: 1910-1950." Washington State Department of Archaeology and Historic Preservation. https://dahp.wa.gov/historic-preservation/historic-buildings/architectural-style-guide/collegiate-gothic. Accessed January 18, 2019.

Previous documentation on file (NPS):

_preliminary determination of individual listing (36 CFR 67 has been
requested)
previously listed in the National Register
previously determined eligible by the National Register
designated a National Historic Landmark

Primary location of additional data:

	•
	State Historic Preservation Office
	Other State agency
	Federal agency
Χ	Local government

X University

WALLINGFORD-MERIDIAN STREETCAR HISTORIC DISTRICT

KING COUNTY, WA
County and State

Section: Maps Progression: Maps Progression: Maps Progression: Progression Progression: Progress	DOCUMENTAT age: 295 : American Buildings Survey # : American Engineering Record # : American Landscape Survey #	#	Name	other of repository:	
Historic Resources	Survey Number (if assigne	ed): N/A			
10. Geographical D)ata				
Acreage of Proper (Do not include previous	ty 104.7 ly listed resource acreage.)				
Latitude/Longitude (enter coordinates to 6 d					
1 47.665042	-122.339119	3	47.661900	-122.322756	
Latitude	Longitude	La	titude	Longitude	
2 <u>47.664853</u> Latitude	122.322882 	4 	47.661638 titude	-122.340514 Longitude	

Verbal Boundary Description (Describe the boundaries of the property.)

The north edge starts at the middle of the intersection of Woodlawn Avenue N and N 50th Street, extends east along the center line of N 50th Street to the intersection with the center line of 1st Avenue NE, continues east along the center line of NE 50th Street to the intersection with the center line of 5th Avenue NE.

See Map.

Boundary Justification (Explain why the boundaries were selected.)

The boundary encompasses the area shaped by the underlying plats and unique connection to three streetcar lines during the period of significance, and through the duration of most of the construction within the historic district. Development along and the role of bounding arterials physically distinguished the historic district from surrounding development.

11. Form Prepared By				
name/title Katie Pratt, Spencer Howard; Historic Wallingfo	rd volunteers			
organization Northwest Vernacular, Inc.	date February 18, 2022			
street & number 3377 Bethel Rd SE Suite 107 #318	telephone <u>360.813.0772</u>			
city or town Port Orchard	state WA zip code 98366			
e-mail <u>katie@nwvhp.com</u>				

ACKNOWLEDGEMENTS

Historic Wallingford volunteers who conducted field survey, historical research, and/or technical support include Rhonda Bush, Cathryn Campbell, Vanessa Chin, Linda Korbus, Polly Lenssen, Patrick Long, Julie Martin, Sarah Martin, Nicole McKernan, Mike Ruby, and Linda Sewell.

Appreciation is extended to many neighbors and to 4Culture for financially supporting this nomination process.

WALLINGFORD-MERIDIAN STREETCAR HISTORIC DISTRICT

KING COUNTY, WA

County and State

ADDITIONAL DOCUMENTATION

Section: Maps Page: 296

Additional Documentation

	List of Maps				
	List of Maps		Map 25.	Parcels, west	308
Map 1.	Vicinity	284	Map 26.	Parcels, east	309
Map 2.	Vicinity detail	285	Map 27.	Census, household size	310
Мар 3.	USGS topographic	286	Map 28.	Census, tenure	311
Map 4.	USGS topographic detail	287	Map 29.	Census, trade	312
Map 5.	Resource status, west	288	Map 30.	Census, industry	313
Мар 6.	Resource status, east	289	Map 31.	Census, place of birth	314
Мар 7.	Streetcar lines	290	Map 32.	Census, lodgers	315
Мар 8.	Redlining, 1936 Federal Housing Administra	a- 291	Map 33.	Census, women head of households	316
	tion Map		Мар 34.	Photograph key.	319
Map 9.	Construction by period of significance				
		292			
Map 10.	Decade built	293			
Map 11.	Classification	294			
Map 12.	Plan alterations	295			
Map 13.	Window alterations	296			
Map 14.	Cladding alterations	297			
Map 15.	Plats	298			
Map 16.	Zoning, 1923	299			
Map 17.	Zoning, 1957	300			
Map 18.	Stories	301			
Map 19.	Architects	302			
Map 20.	Builders	303			
Map 21.	1919 Sanborns	304			
Map 22.	1946 Sanborns	305			
Map 23.	Architectural styles	306			

WALLINGFORD-MERIDIAN STREETCAR HISTORIC DISTRICT

County and State

KING COUNTY, WA

ADDITIONAL DOCUMENTATION

Section: Maps Page: 297

Map 24. 1936 aerial

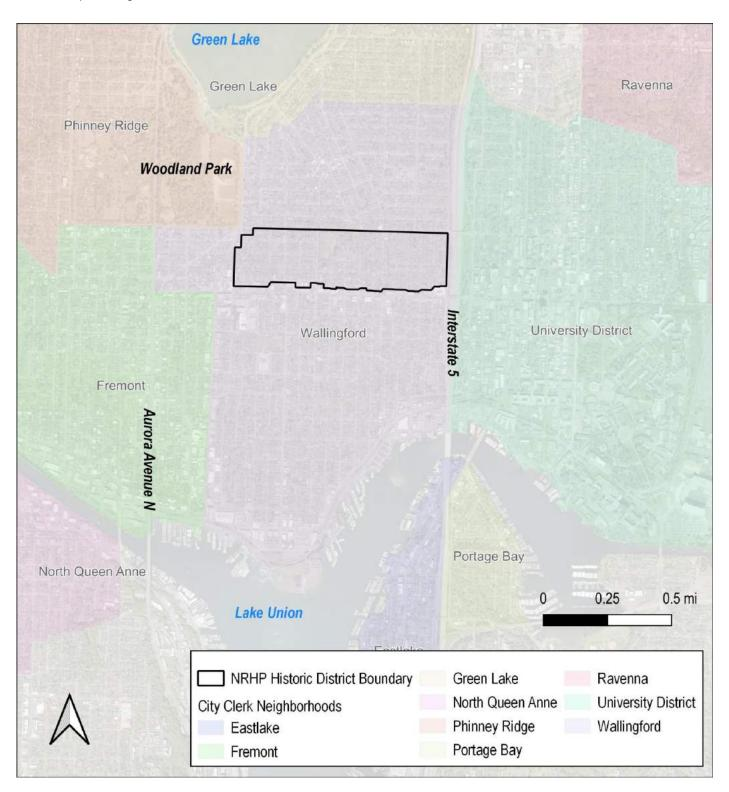
307

WALLINGFORD-MERIDIAN STREETCAR HISTORIC DISTRICT

KING COUNTY, WA County and State

ADDITIONAL DOCUMENTATION

Section: Maps Page: 298



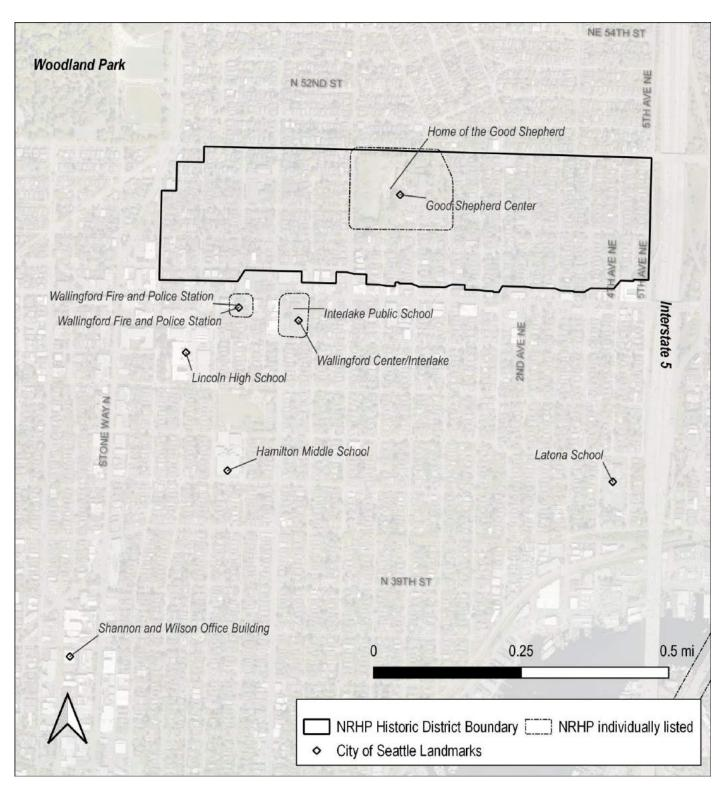
Map 1. Vicinity

WALLINGFORD-MERIDIAN STREETCAR HISTORIC DISTRICT

KING COUNTY, WA County and State

ADDITIONAL DOCUMENTATION

Section: Maps Page: 285



Map 2. Vicinity detail

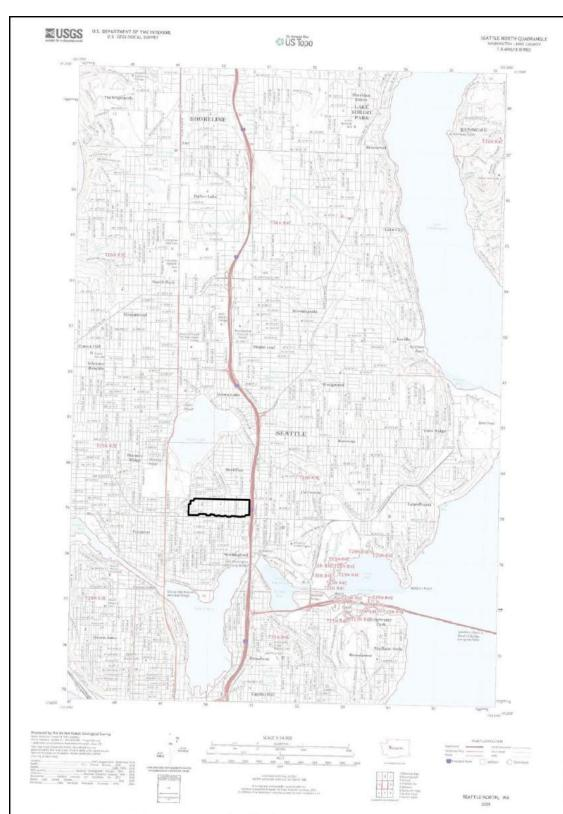
WALLINGFORD-MERIDIAN STREETCAR HISTORIC DISTRICT

KING COUNTY, WA

County and State

ADDITIONAL DOCUMENTATION

Section: Maps Page: 286



The location for the historic district is called out on the map.

Map 3. USGS topographic

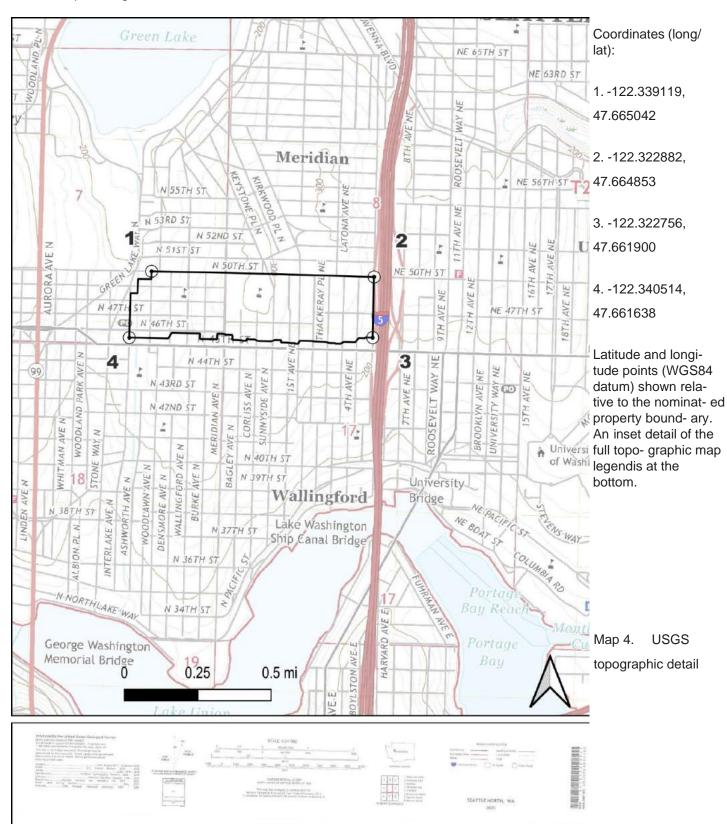
WALLINGFORD-MERIDIAN STREETCAR HISTORIC DISTRICT

KING COUNTY, WA

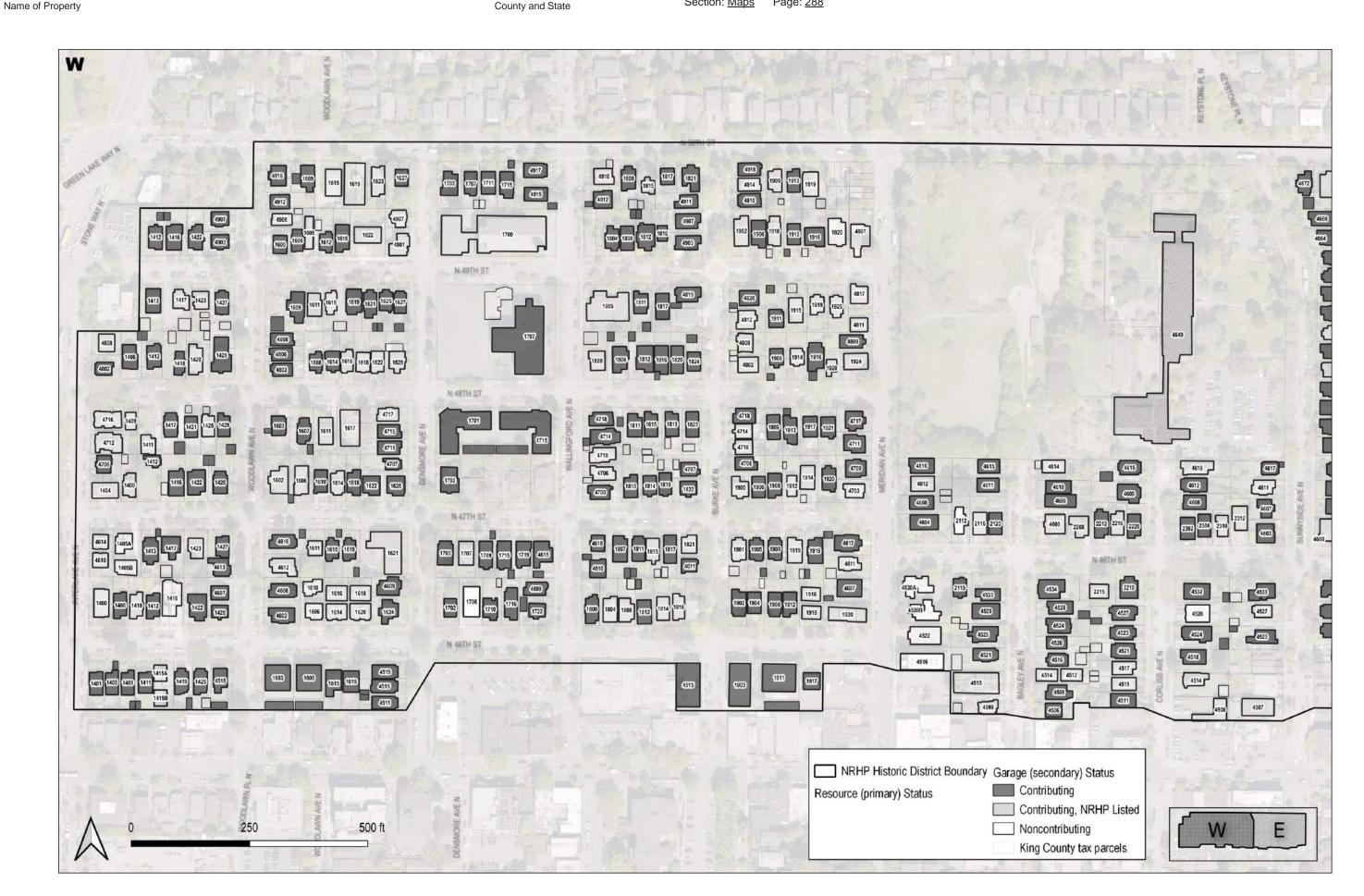
County and State

ADDITIONAL DOCUMENTATION

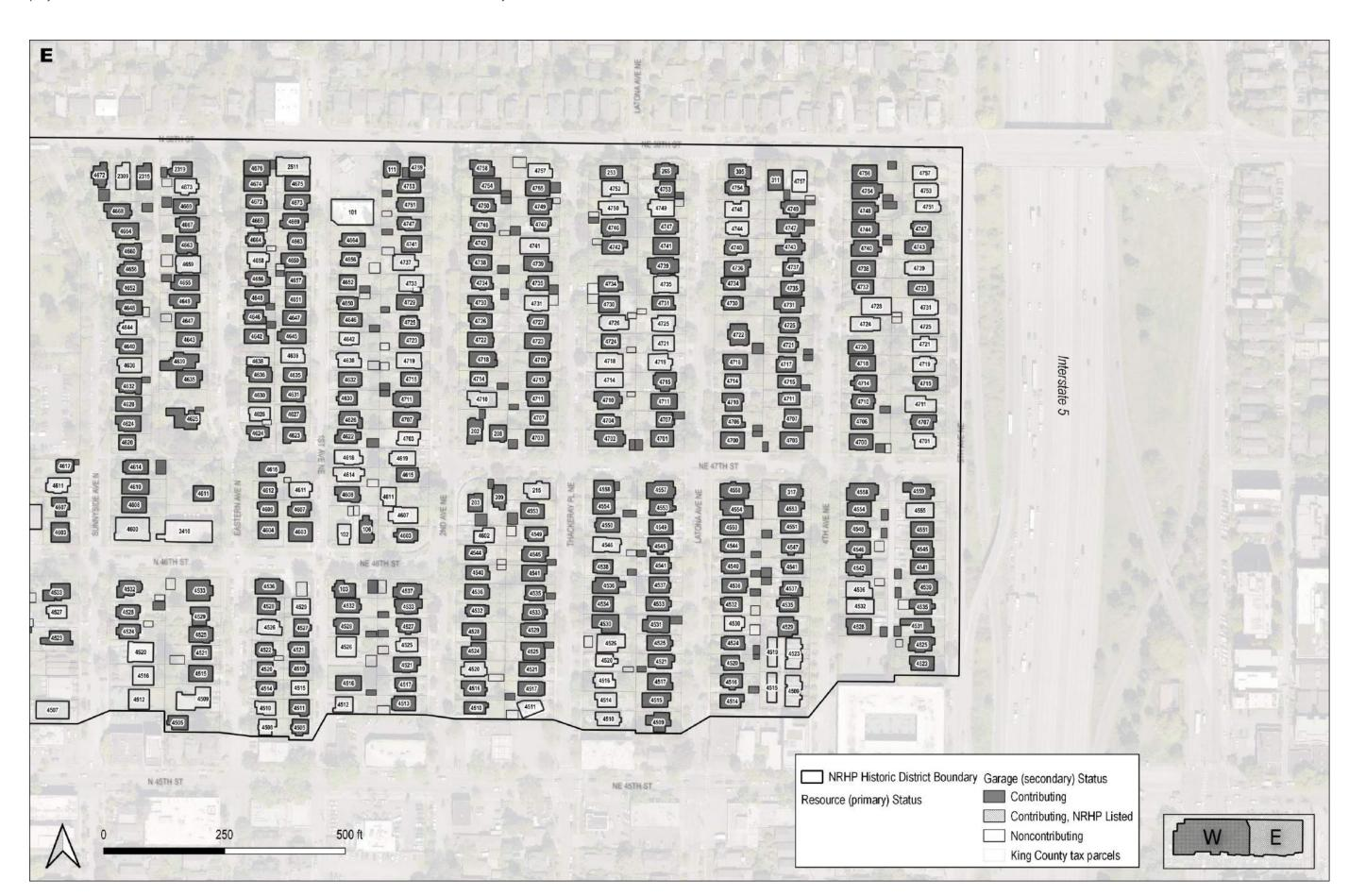
Section: Maps Page: 287



County and State



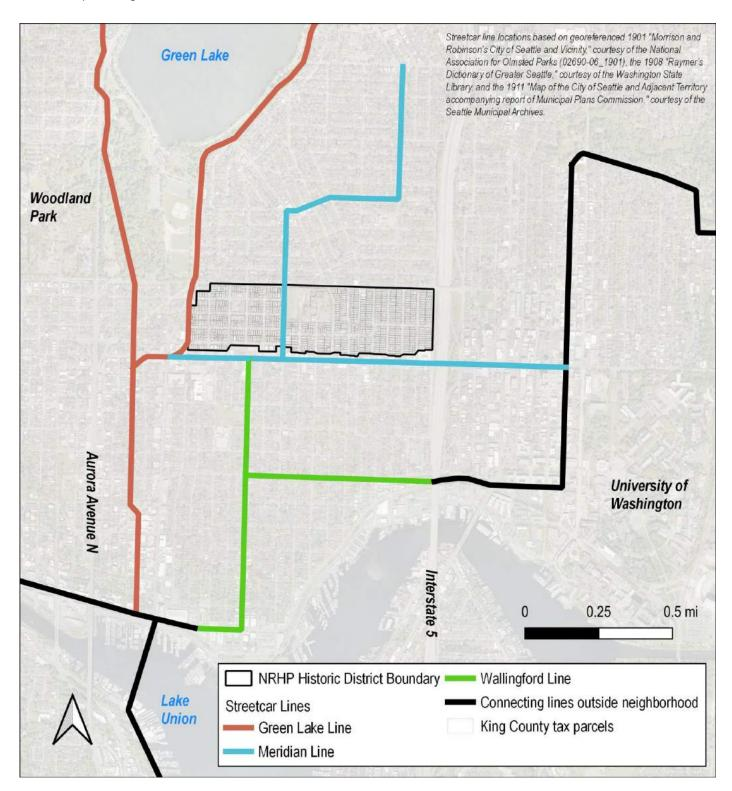
County and State



WALLINGFORD-MERIDIAN STREETCAR HISTORIC DISTRICT

KING COUNTY, WA County and State

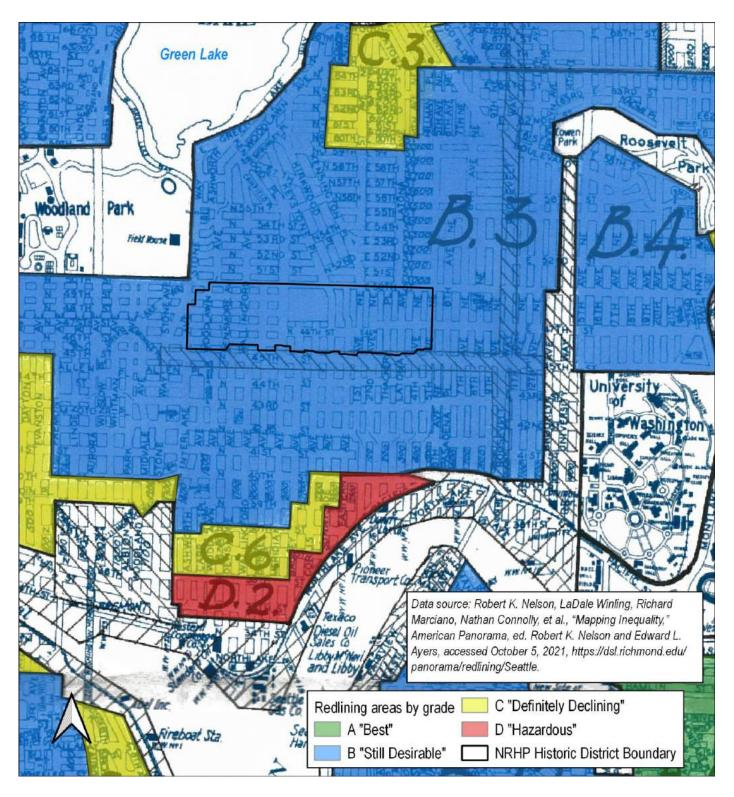
ADDITIONAL DOCUMENTATION



Map 7. Streetcar lines

KING COUNTY, WA County and State

ADDITIONAL DOCUMENTATION



Map 8. Redlining, 1936 Federal Housing Administration Map

KING COUNTY, WA County and State

ADDITIONAL DOCUMENTATION



Map 9. Construction by period of significance

KING COUNTY, WA

County and State

ADDITIONAL DOCUMENTATION



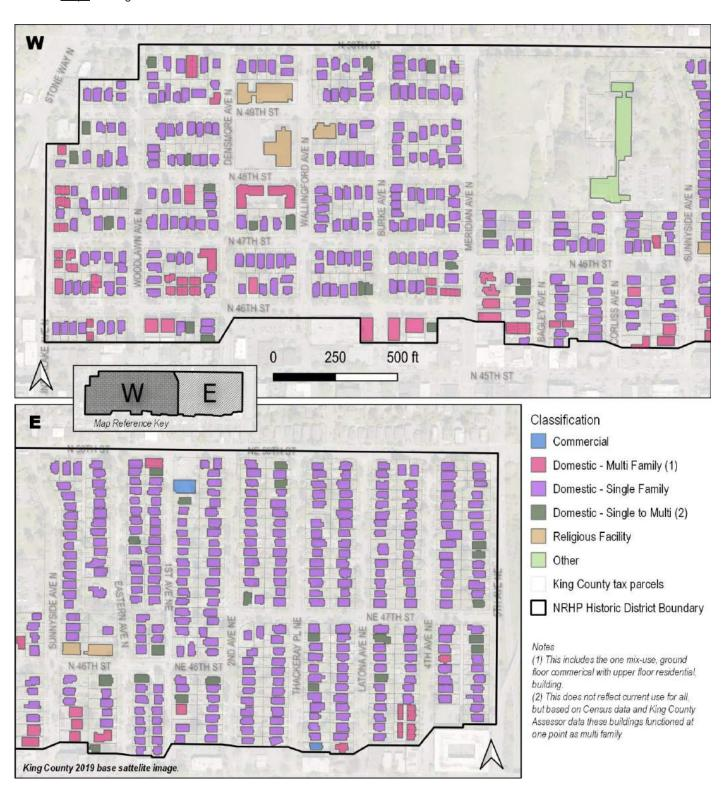
Map 10. Decade built

WALLINGFORD-MERIDIAN STREETCAR HISTORIC DISTRICT

KING COUNTY, WA

County and State

ADDITIONAL DOCUMENTATION



Map 11. Classification

KING COUNTY, WA

County and State

ADDITIONAL DOCUMENTATION



Map 12. Plan alterations

WALLINGFORD-MERIDIAN STREETCAR HISTORIC DISTRICT

ADDITIONAL DOCUMENTATION

Section: Maps Page: 296

KING COUNTY, WA

County and State

Note for the purpose of this map, "plan alterations" refers to additions expand-ing the building's original building envelope that are observable from the publicright of way or aerials.

WALLINGFORD-MERIDIAN STREETCAR HISTORIC DISTRICT

KING COUNTY, WA

County and State

ADDITIONAL DOCUMENTATION



Map 13. Window alterations

KING COUNTY, WA

County and State

ADDITIONAL DOCUMENTATION



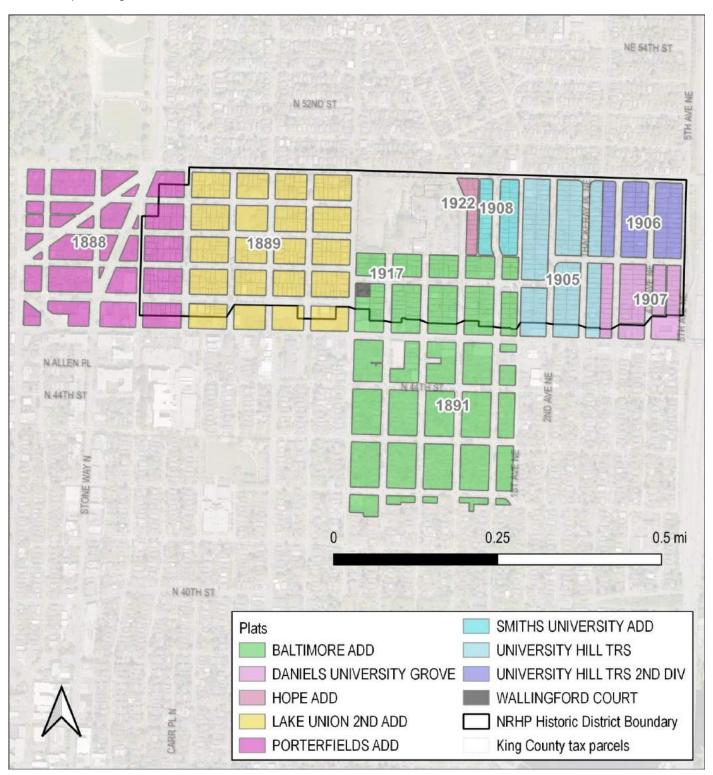
Map 14. Cladding alterations

WALLINGFORD-MERIDIAN STREETCAR HISTORIC DISTRICT

KING COUNTY, WA

County and State

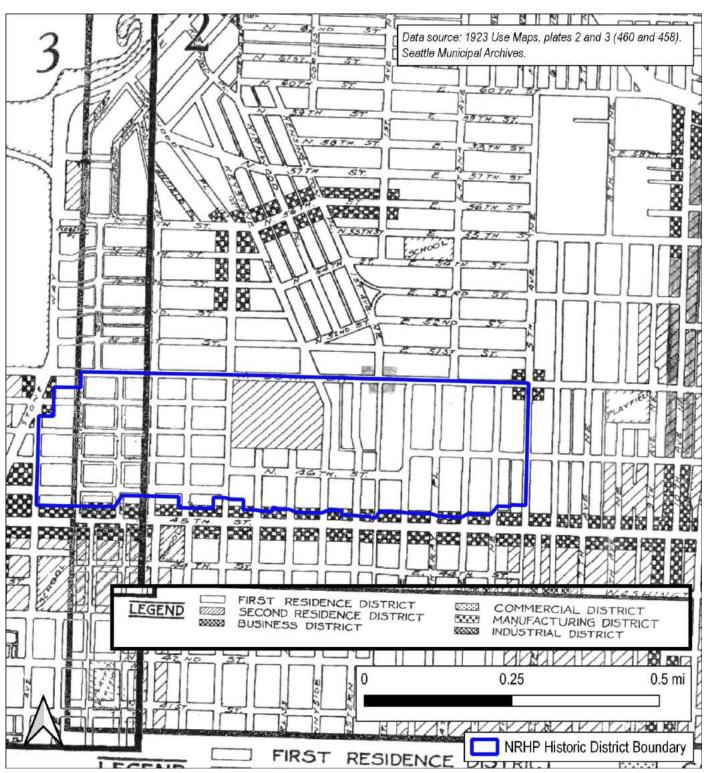
ADDITIONAL DOCUMENTATION



WALLINGFORD-MERIDIAN STREETCAR HISTORIC DISTRICT

KING COUNTY, WA
County and State

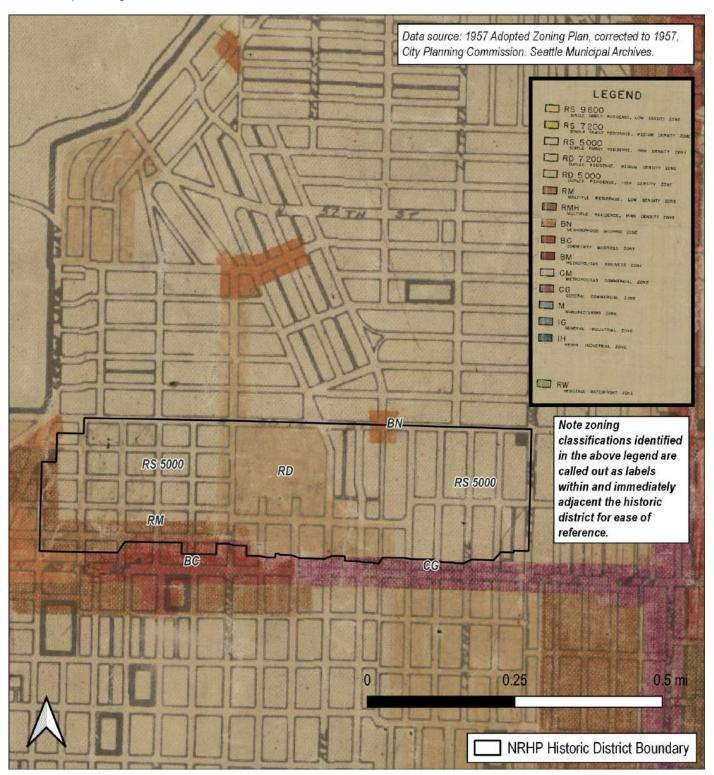
ADDITIONAL DOCUMENTATION



KING COUNTY, WA

County and State

ADDITIONAL DOCUMENTATION



WALLINGFORD-MERIDIAN STREETCAR HISTORIC DISTRICT

KING COUNTY, WA

County and State

ADDITIONAL DOCUMENTATION

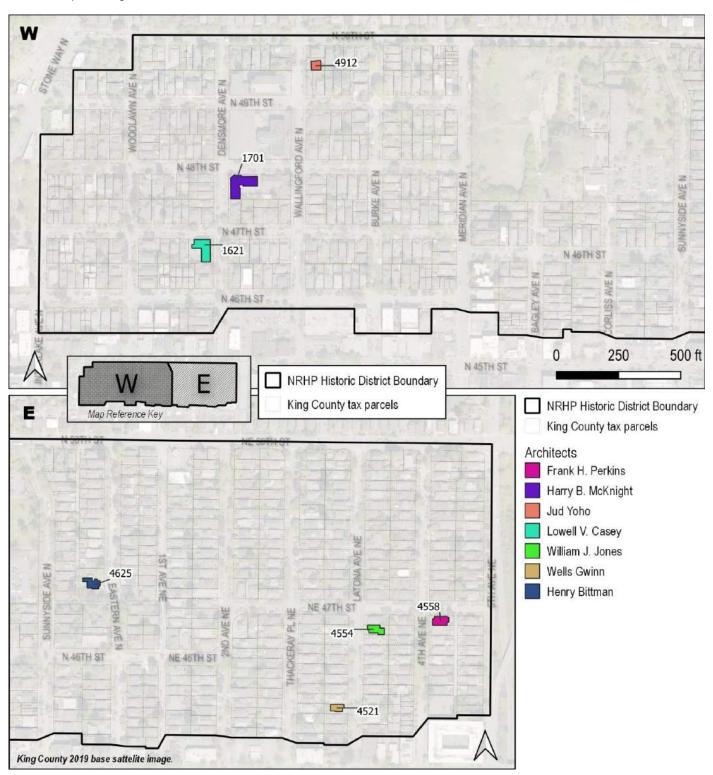


WALLINGFORD-MERIDIAN STREETCAR HISTORIC DISTRICT

KING COUNTY, WA

County and State

ADDITIONAL DOCUMENTATION

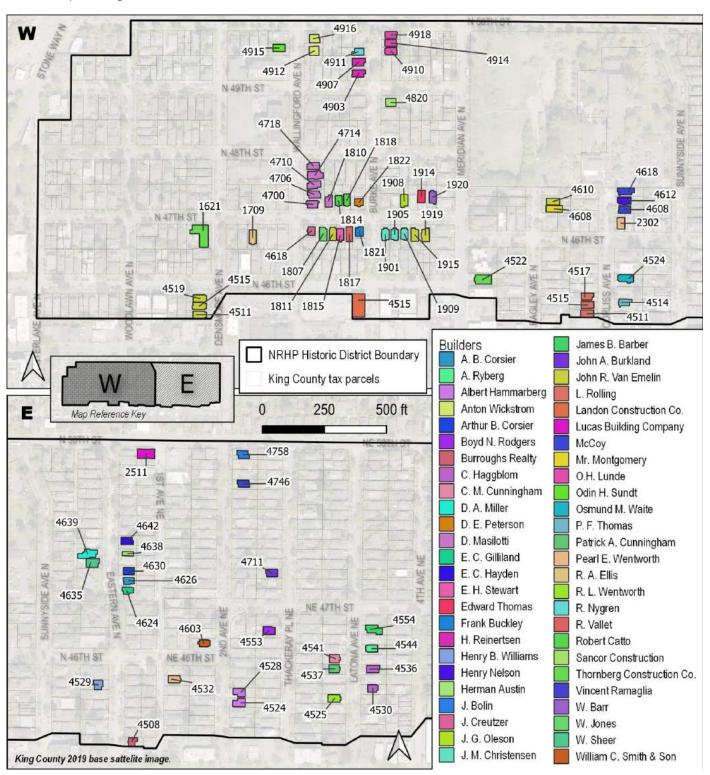


Map 19. Architects

KING COUNTY, WA

County and State

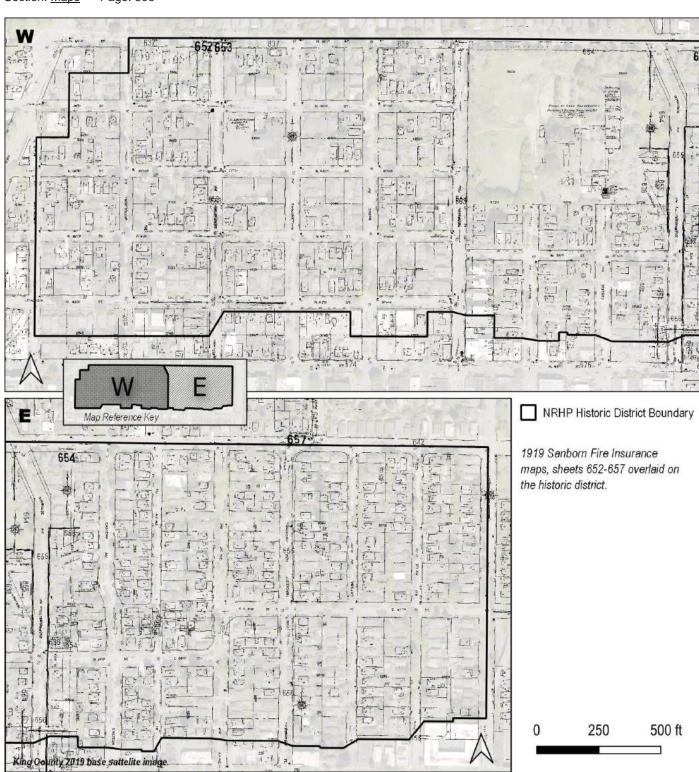
ADDITIONAL DOCUMENTATION



KING COUNTY, WA

County and State

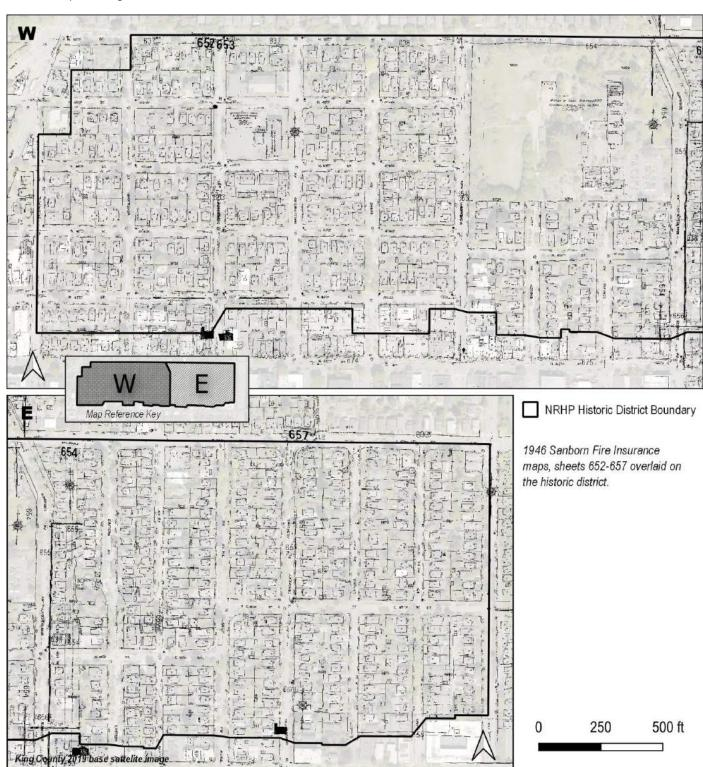
ADDITIONAL DOCUMENTATION



KING COUNTY, WA

County and State

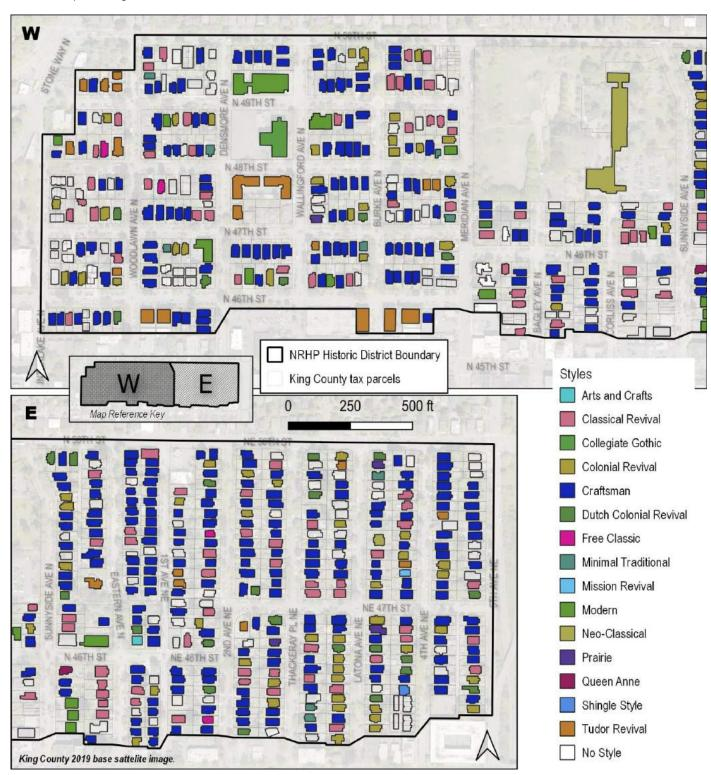
ADDITIONAL DOCUMENTATION



KING COUNTY, WA

County and State

ADDITIONAL DOCUMENTATION

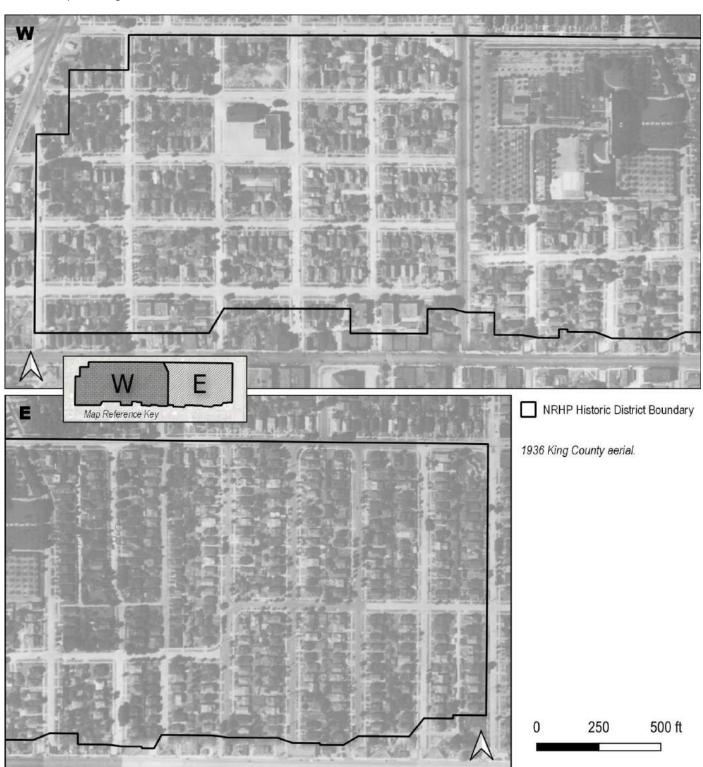


Map 23. Architectural styles

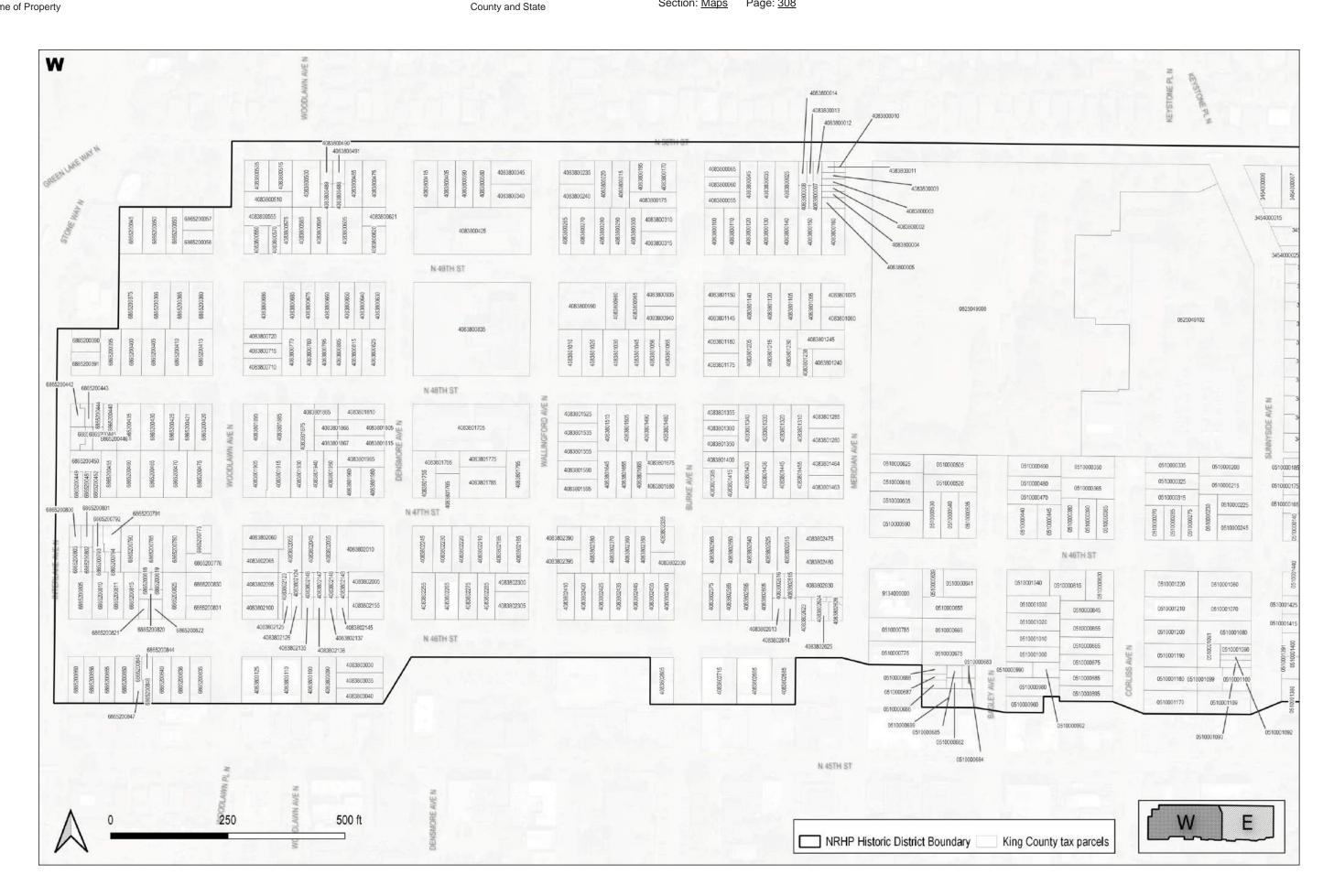
KING COUNTY, WA

County and State

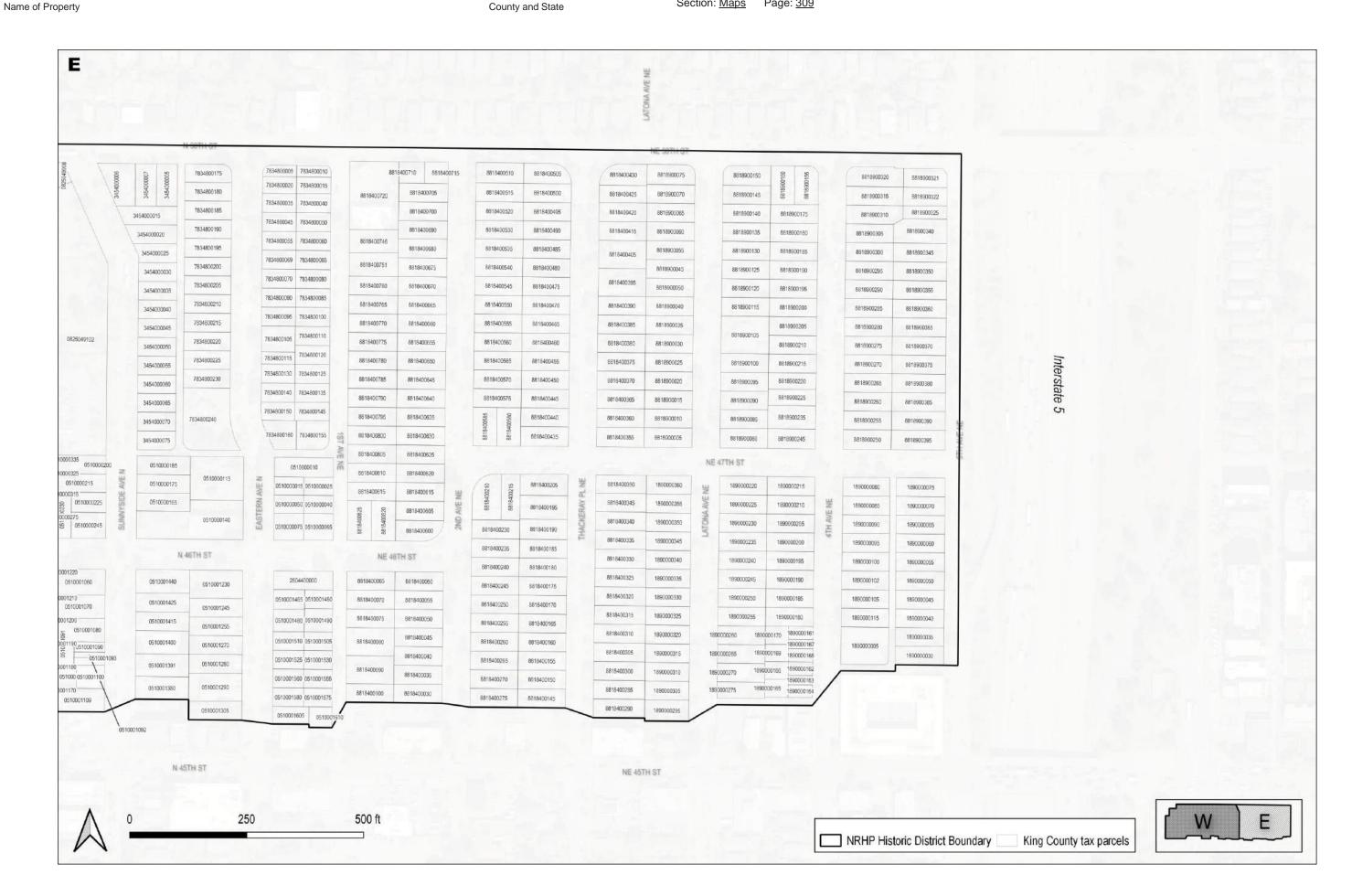
ADDITIONAL DOCUMENTATION Section: Maps Page: 308



Map 25. Parcels, west



Map 26. Parcels, east



KING COUNTY, WA County and State

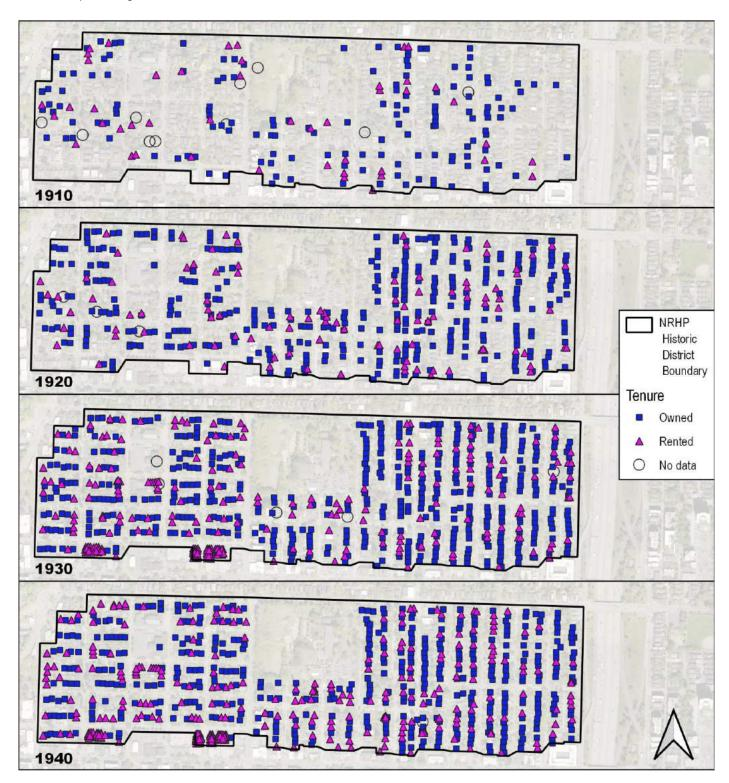
ADDITIONAL DOCUMENTATION



WALLINGFORD-MERIDIAN STREETCAR HISTORIC DISTRICT

KING COUNTY, WA County and State

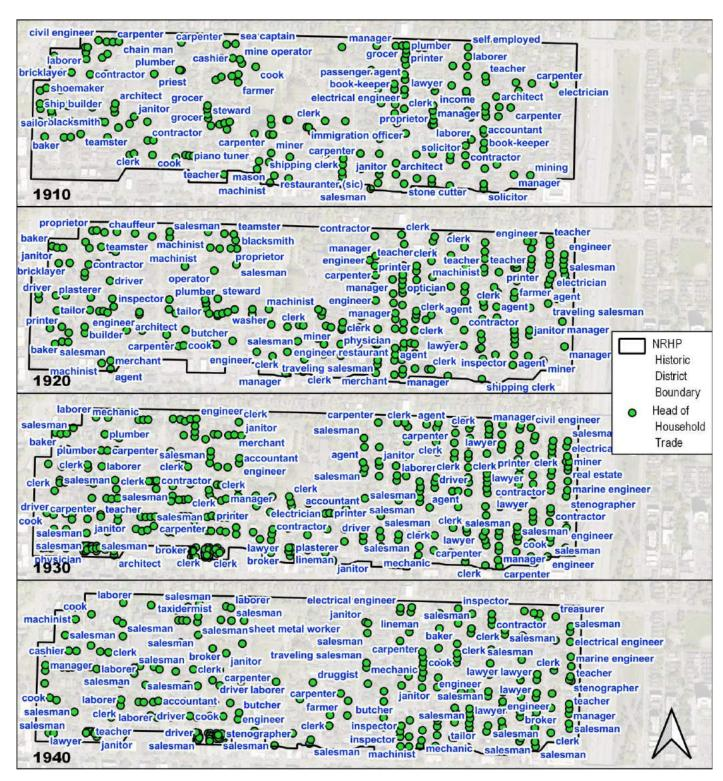
ADDITIONAL DOCUMENTATION



KING COUNTY, WA

County and State

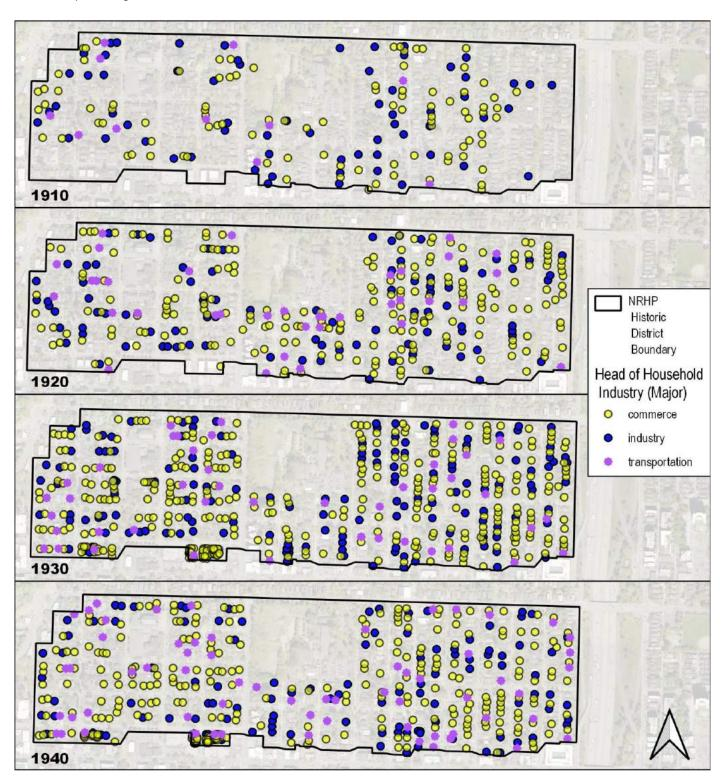
ADDITIONAL DOCUMENTATION



WALLINGFORD-MERIDIAN STREETCAR HISTORIC DISTRICT

KING COUNTY, WA County and State

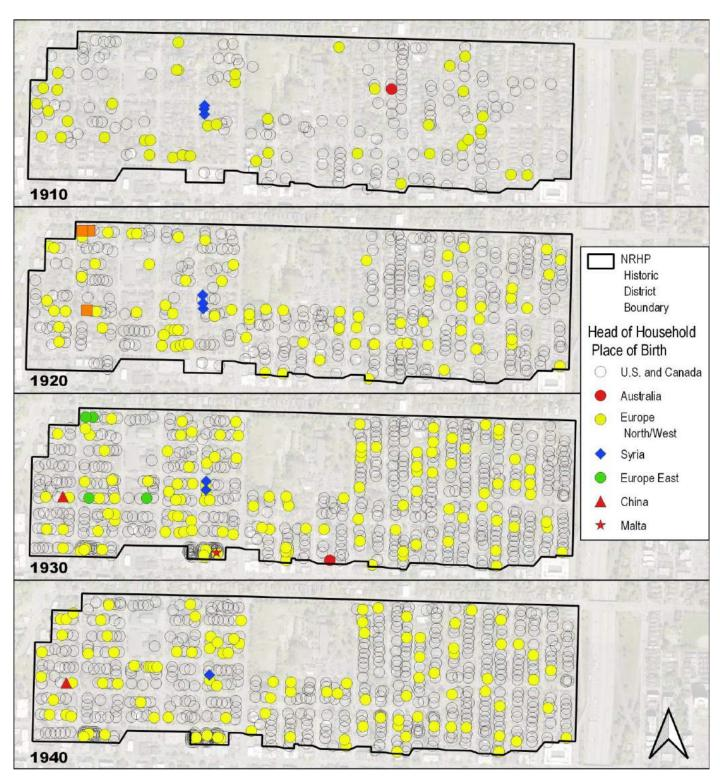
ADDITIONAL DOCUMENTATION



KING COUNTY, WA

County and State

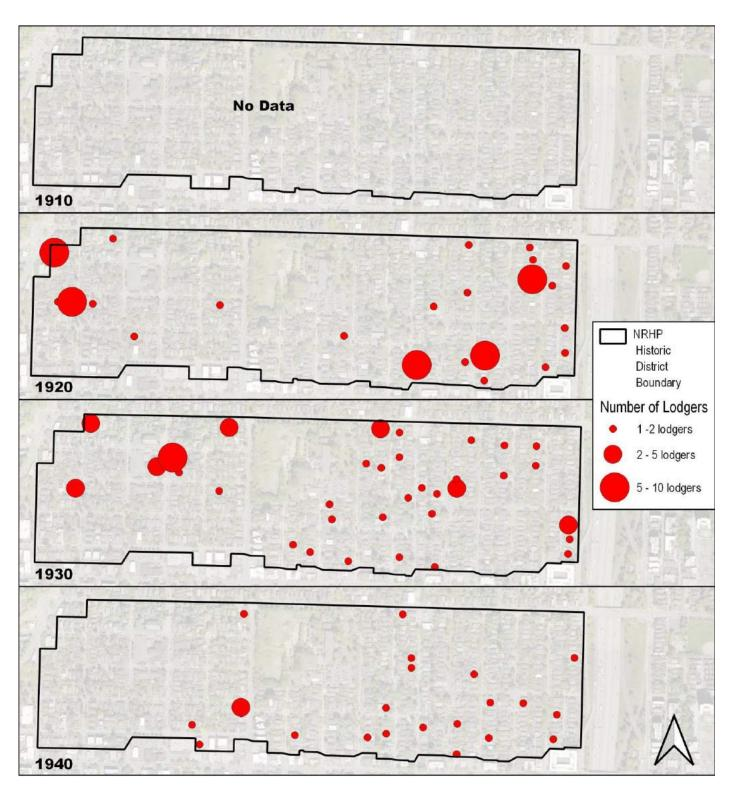
ADDITIONAL DOCUMENTATION



Map 31. Census, place of birth

KING COUNTY, WA County and State

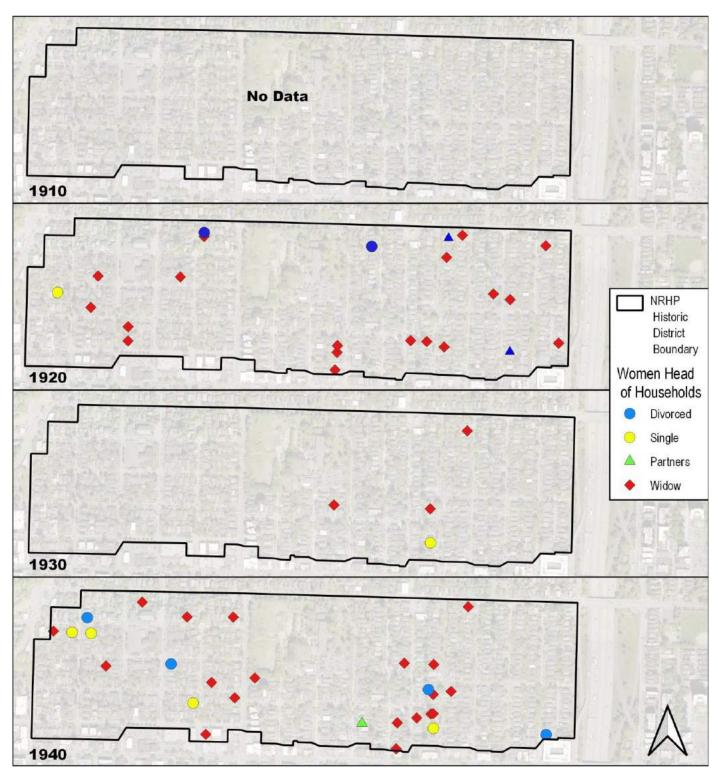
ADDITIONAL DOCUMENTATION



Map 32. Census, lodgers

KING COUNTY, WA County and State

ADDITIONAL DOCUMENTATION



Map 33. Census, women head of households

WALLINGFORD-MERIDIAN STREETCAR HISTORIC DISTRICT

KING COUNTY, WA County and State

Photographers: Historic Wallingford volunteers, date photographed: 11/6-21/2020.

PHOTOGRAPHS

Section: Contemporary Photographs Page: 317

List of Photographs

WA_King County_Wallingford-Meridian_Streetcar_HD_0001.

County_Wallingford-Meridian_Streetcar_HD_0002.

WA_King County_Wallingford-Meridian_Streetcar_HD_0003.

N 46th Street, looking southeast. 320 WA_King 4802 Interlake Avenue N, looking east. 320 WA_King County_Wallingford-Meridian_Streetcar_HD_0003.

WA_King County_Wallingford-Meridian_Streetcar_HD_0004. Intersection of Woodlawn Avenue N and N 49th

Street, looking east. 321

WA_King County_Wallingford-Meridian_Streetcar_HD_0005. 1603 N 48th Street, looking south. 322

WA_King County_Wallingford-Meridian_Streetcar_HD_0006.

WA_King County_Wallingford-Meridian_Streetcar_HD_0007.

County_Wallingford-Meridian_Streetcar_HD_0008.

1426 N 47th Street, looking northeast.

322
1603 N 46th Street, looking south. 323 WA_King
4519 Densmore Avenue N, looking southwest.

323

WA_King County_Wallingford-Meridian_Streetcar_HD_0009. Intersection of N 50th Street and Densmore Ave-

nue N, looking east. 324

WA_King County_Wallingford-Meridian_Streetcar_HD_0010. 1711 50th Street, looking south. 324 WA_King County_Wallingford-Meridian_Streetcar_HD_0011. 1703 N 49th Street, front entrance detail, looking

west. 325

WA_King County_Wallingford-Meridian_Streetcar_HD_0012. 1715 N 48th Street, looking southeast. 325

WA_King County_Wallingford-Meridian_Streetcar_HD_0013. 4700 Wallingford Avenue N, looking northeast.

326

WA_King County_Wallingford-Meridian_Streetcar_HD_0014.

WA_King County_Wallingford-Meridian_Streetcar_HD_0015.

County_Wallingford-Meridian_Streetcar_HD_0016.

WA_King County_Wallingford-Meridian_Streetcar_HD_0017.

WA_King County_Wallingford-Meridian_Streetcar_HD_0017.

1807 N 47th Street, looking east. 326

1722 N 46th Street, looking southwest. 327

4514 Burke Avenue N, looking southwest. 327

1903 N 46th Street, looking south. 328 WA_King

County_Wallingford-Meridian_Streetcar_HD_0018. 1911 N 46th Street, looking southwest. 328

WA_King County_Wallingford-Meridian_Streetcar_HD_0019. 4611 Burke Avenue N, looking northwest. 329WA_King County_Wallingford-Meridian_Streetcar_HD_0020. 1905 N 47th Street, looking southwest. 329 WA_King County_Wallingford-Meridian_Streetcar_HD_0021. 4903 Burke Avenue N, looking northwest.

330

WA_King County_Wallingford-Meridian_Streetcar_HD_0022. 1906 N 49th Street, looking northeast. 330 WA_King County_Wallingford-Meridian_Streetcar_HD_0023. 4707 Densmore Avenue N, looking northwest.

Map 33. Census, women head of households 331

WA_King County_Wallingford-Meridian_Streetcar_HD_0024. 1921 N 48th Avenue, looking southwest. 331 WA_King County_Wallingford-Meridian_Streetcar_HD_0025. 4616 Meridian Avenue N, looking east. 332 WA_King

WALLINGFORD-MERIDIAN STREETCAR HISTORIC DISTRICT

KING COUNTY, WA
County and State

County_Wallingford-Meridian_Streetcar_HD_0026. 4604 Meridian Avenue N, looking east. 332 WA_King County_Wallingford-Meridian_Streetcar_HD_0027. 2120 N 46th Street, looking northwest. 333 WA_King County_Wallingford-Meridian_Streetcar_HD_0028. Elim Baptist Church, looking north. 333

WA_King County_Wallingford-Meridian_Streetcar_HD_0029. 4524 Corliss Avenue N, looking east. 334

WA_King County_Wallingford-Meridian_Streetcar_HD_0030.
WA_King County_Wallingford-Meridian_Streetcar_HD_0031.
WA_King County_Wallingford-Meridian_Streetcar_HD_0032.

4624 Sunnyside Avenue N, looking east. 334
4672 Sunnyside Avenue N, looking east. 335
Intersection of N 50th Street and Sunnyside Avenue Avenue Avenue N, looking east. 335

nue N, looking southeast. 335

WA_King County_Wallingford-Meridian_Streetcar_HD_0033. N 50th Street looking east. 336

WA_King County_Wallingford-Meridian_Streetcar_HD_0034. 4646 Eastern Avenue N, looking southeast.

336

WALLINGFORD-MERIDIAN STREETCAR HISTORIC DISTRICT

KING COUNTY, WA
County and State

PHOTOGRAPHS

Section: Contemporary Photographs Page: 318

WA_King County_Wallingford-Meridian_Streetcar_HD_0035. 4536 Eastern Avenue N, looking east. 337 WA_King County_Wallingford-Meridian_Streetcar_HD_0036. 4618 1st Avenue Ne, looking northeast. 337 WA_King County_Wallingford-Meridian_Streetcar_HD_0037. 4626 1st Avenue NE, looking southeast. 338 WA_King County_Wallingford-Meridian_Streetcar_HD_0038. 4669 1st Avenue NE, looking northwest. 338 WA_King County_Wallingford-Meridian_Streetcar_HD_0039. Intersection of 2nd Avenue NE and NE 50th

Street, looking southwest. 339

WA King County Wallingford-Meridian Streetcar HD 0040. Intersection of NE 46th Street and 2nd Avenue

NE, looking northwest. 339

WA_King County_Wallingford-Meridian_Streetcar_HD_0041. 4536 2nd Avenue NE, looking east. 340

WA_King County_Wallingford-Meridian_Streetcar_HD_0042. NE 47th Street and 2nd Avenue NE looking

northeast. 340

WA_King County_Wallingford-Meridian_Streetcar_HD_0043. Intersection of NE 47th Street and Thackeray

Place NE, looking northeast. 341

WA_King County_Wallingford-Meridian_Streetcar_HD_0044. 4558 Latona Avenue NE, looking southeast.

341

WA_King County_Wallingford-Meridian_Streetcar_HD_0045. 4554 Latona Avenue NE, looking east. 342WA_King County Wallingford-Meridian Streetcar HD 0046. 4540 Latona Avenue NE, looking east. 342 WA King County Wallingford-Meridian Streetcar HD 0047. 4533 Latona Avenue NE, looking west. 343 WA King 4524 Latona Avenue County_Wallingford-Meridian_Streetcar_HD_0048. NE, looking east. 343 WA King County Wallingford-Meridian Streetcar HD 0049. 4520 Latona Avenue NE, looking 344 WA King east. County_Wallingford-Meridian_Streetcar_HD_0050. 4517 Latona Avenue NE, looking west. 344 WA_King County Wallingford-Meridian Streetcar HD 0051. 4703 4th Avenue NE, looking west. 345

WA_King County_Wallingford-Meridian_Streetcar_HD_0052. 4706 4th Avenue NE, looking southeast. 345WA_King County_Wallingford-Meridian_Streetcar_HD_0053. 4740 4th Avenue NE, looking east. 346

WA_King County_Wallingford-Meridian_Streetcar_HD_0054. Intersection of 5th Avenue NE and NE 50th

Street, looking southwest. 346

WA_King County_Wallingford-Meridian_Streetcar_HD_0055. Intersection of NE 47th Street and 5th Avenue

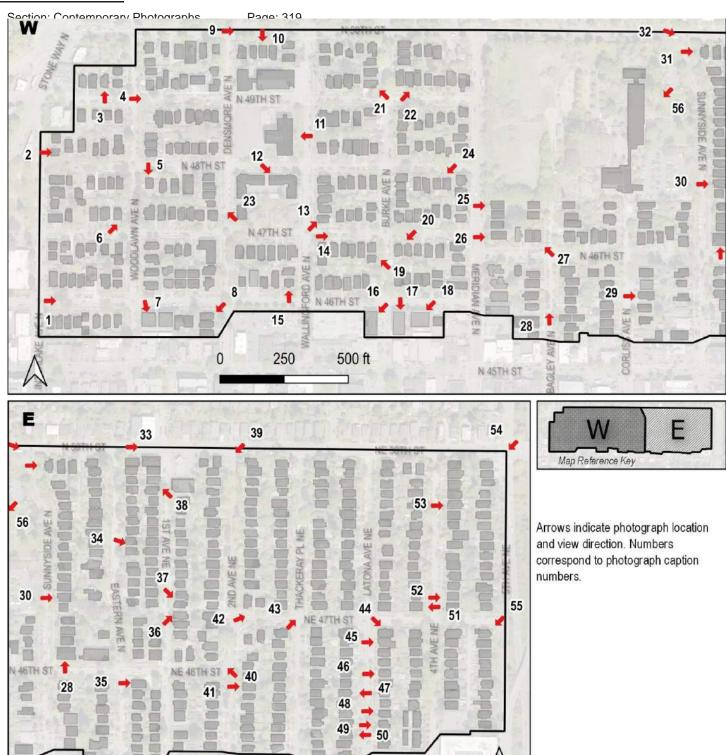
NE, looking southwest. 347

WA_King County_Wallingford-Meridian_Streetcar_HD_0056. Good Shepherd, looking southwest. 347

KING COUNTY, WA

County and State

PHOTOGRAPHS



Map 34. Photograph key.

WALLINGFORD-MERIDIAN STREETCAR HISTORIC DISTRICT

KING COUNTY, WA County and State

PHOTOGRAPHS

Section: <u>Historic Photographs</u> Page: <u>320</u>



WA_King County_Wallingford-Meridian_Streetcar_HD_0001.

N 46th Street, looking southeast.

WALLINGFORD-MERIDIAN STREETCAR HISTORIC DISTRICT

KING COUNTY, WA County and State



WALLINGFORD-MERIDIAN STREETCAR HISTORIC DISTRICT

KING COUNTY, WA County and State

PHOTOGRAPHS

Section: <u>Historic Photographs</u> Page: <u>321</u>



 $WA_King\ County_Walling for d-Meridian_Street car_HD_0003.$

1422 N 49th Street, looking north.



WA_King County_Wallingford-Meridian_Streetcar_HD_0004. Street, looking east.

Intersection of Woodlawn Avenue N and N 49th

WALLINGFORD-MERIDIAN STREETCAR HISTORIC DISTRICT

KING COUNTY, WA County and State

PHOTOGRAPHS

Section: <u>Historic Photographs</u> Page: <u>322</u>




WA_King County_Wallingford-Meridian_Streetcar_HD_0005.

1603 N 48th Street, looking south.

WALLINGFORD-MERIDIAN STREETCAR HISTORIC DISTRICT

KING COUNTY, WA

County and State



WALLINGFORD-MERIDIAN STREETCAR HISTORIC DISTRICT

KING COUNTY, WA County and State

PHOTOGRAPHS

Section: <u>Historic Photographs</u> Page: <u>323</u>



WA_King County_Wallingford-Meridian_Streetcar_HD_0007.

1603 N 46th Street, looking south.

WALLINGFORD-MERIDIAN STREETCAR HISTORIC DISTRICT



WALLINGFORD-MERIDIAN STREETCAR HISTORIC **DISTRICT**

KING COUNTY, WA County and State

PHOTOGRAPHS

Section: Historic Photographs Page: 324




 $WA_King\ County_Walling for d-Meridian_Street car_HD_0009.$ Avenue N, looking east.

Intersection of N 50th Street and Densmore

WALLINGFORD-MERIDIAN STREETCAR HISTORIC DISTRICT

KING COUNTY, WA

County and State



WALLINGFORD-MERIDIAN STREETCAR HISTORIC **DISTRICT**

KING COUNTY, WA County and State

PHOTOGRAPHS

Section: Historic Photographs Page: 325



WA_King County_Wallingford-Meridian_Streetcar_HD_0011. west.

1703 N 49th Street, front entrance detail, looking

WALLINGFORD-MERIDIAN STREETCAR HISTORIC



WALLINGFORD-MERIDIAN STREETCAR HISTORIC DISTRICT

KING COUNTY, WA
County and State

PHOTOGRAPHS

Section: <u>Historic Photographs</u> Page: <u>326</u>



WA_King County_Wallingford-Meridian_Streetcar_HD_0013.

4700 Wallingford Avenue N, looking northeast.

WALLINGFORD-MERIDIAN STREETCAR HISTORIC **DISTRICT**




WALLINGFORD-MERIDIAN STREETCAR HISTORIC DISTRICT

KING COUNTY, WA County and State

PHOTOGRAPHS

Section: <u>Historic Photographs</u> Page: <u>327</u>



WA_King County_Wallingford-Meridian_Streetcar_HD_0015.

1722 N 46th Street, looking north.

WALLINGFORD-MERIDIAN STREETCAR HISTORIC DISTRICT



WALLINGFORD-MERIDIAN STREETCAR HISTORIC DISTRICT

KING COUNTY, WA
County and State

PHOTOGRAPHS

Section: <u>Historic Photographs</u> Page: <u>328</u>



WA_King County_Wallingford-Meridian_Streetcar_HD_0017.

1903 N 46th Street, looking south.

WALLINGFORD-MERIDIAN STREETCAR HISTORIC DISTRICT



WALLINGFORD-MERIDIAN STREETCAR HISTORIC DISTRICT

KING COUNTY, WA
County and State

PHOTOGRAPHS

Section: <u>Historic Photographs</u> Page: <u>329</u>



WA_King County_Wallingford-Meridian_Streetcar_HD_0019.

4611 Burke Avenue N, looking northwest.

WALLINGFORD-MERIDIAN STREETCAR HISTORIC DISTRICT



WALLINGFORD-MERIDIAN STREETCAR HISTORIC DISTRICT

KING COUNTY, WA
County and State

PHOTOGRAPHS

Section: <u>Historic Photographs</u> Page: <u>330</u>



WA_King County_Wallingford-Meridian_Streetcar_HD_0021.

4903 Burke Avenue N, looking northwest.

WALLINGFORD-MERIDIAN STREETCAR HISTORIC DISTRICT



WALLINGFORD-MERIDIAN STREETCAR HISTORIC DISTRICT

KING COUNTY, WA County and State

PHOTOGRAPHS

Section: <u>Historic Photographs</u> Page: <u>331</u>



WA_King County_Wallingford-Meridian_Streetcar_HD_0023.

4707 Densmore Avenue N, looking northwest.

WALLINGFORD-MERIDIAN STREETCAR HISTORIC DISTRICT



WALLINGFORD-MERIDIAN STREETCAR HISTORIC DISTRICT

KING COUNTY, WA County and State

PHOTOGRAPHS


Section: <u>Historic Photographs</u> Page: <u>332</u>



WA_King County_Wallingford-Meridian_Streetcar_HD_0025.

4616 Meridian Avenue N, looking east.

WALLINGFORD-MERIDIAN STREETCAR HISTORIC DISTRICT



WALLINGFORD-MERIDIAN STREETCAR HISTORIC DISTRICT

KING COUNTY, WA County and State

PHOTOGRAPHS

Section: <u>Historic Photographs</u> Page: <u>333</u>



WA_King County_Wallingford-Meridian_Streetcar_HD_0027.

2120 N 46th Street, looking northwest.

WALLINGFORD-MERIDIAN STREETCAR HISTORIC DISTRICT



WALLINGFORD-MERIDIAN STREETCAR HISTORIC DISTRICT

KING COUNTY, WA County and State

PHOTOGRAPHS

Section: <u>Historic Photographs</u> Page: <u>334</u>



WA_King County_Wallingford-Meridian_Streetcar_HD_0029.

4524 Corliss Avenue N, looking east.

WALLINGFORD-MERIDIAN STREETCAR HISTORIC DISTRICT



WALLINGFORD-MERIDIAN STREETCAR HISTORIC DISTRICT

KING COUNTY, WA County and State

PHOTOGRAPHS

Section: <u>Historic Photographs</u> Page: <u>335</u>



WA_King County_Wallingford-Meridian_Streetcar_HD_0031.

4672 Sunnyside Avenue N, looking east.



WA_King County_Wallingford-Meridian_Streetcar_HD_0032. Avenue N, looking southeast.

Intersection of N 50th Street and Sunnyside

WALLINGFORD-MERIDIAN STREETCAR HISTORIC DISTRICT

KING COUNTY, WA
County and State

PHOTOGRAPHS

Section: <u>Historic Photographs</u> Page: <u>336</u>



WA_King County_Wallingford-Meridian_Streetcar_HD_0033.

N 50th Street looking east.

WALLINGFORD-MERIDIAN STREETCAR HISTORIC DISTRICT



WALLINGFORD-MERIDIAN STREETCAR HISTORIC DISTRICT

KING COUNTY, WA County and State

PHOTOGRAPHS

Section: <u>Historic Photographs</u> Page: <u>337</u>



WA_King County_Wallingford-Meridian_Streetcar_HD_0035.

4536 Eastern Avenue N, looking east.

WALLINGFORD-MERIDIAN STREETCAR HISTORIC DISTRICT

KING COUNTY, WA

County and State



WALLINGFORD-MERIDIAN STREETCAR HISTORIC DISTRICT

KING COUNTY, WA
County and State

PHOTOGRAPHS

Section: <u>Historic Photographs</u> Page: <u>338</u>



WA_King County_Wallingford-Meridian_Streetcar_HD_0037.

4626 1st Avenue NE, looking southeast.

WALLINGFORD-MERIDIAN STREETCAR HISTORIC DISTRICT



WALLINGFORD-MERIDIAN STREETCAR HISTORIC DISTRICT

KING COUNTY, WA County and State

PHOTOGRAPHS

Section: <u>Historic Photographs</u> Page: <u>339</u>



WA_King County_Wallingford-Meridian_Streetcar_HD_0039. Street, looking southwest.

Intersection of 2nd Avenue NE and NE 50th



WA_King County_Wallingford-Meridian_Streetcar_HD_0040. looking northwest.

Intersection of NE 46th Street and 2nd AvenueNE,

WALLINGFORD-MERIDIAN STREETCAR HISTORIC DISTRICT

KING COUNTY, WA County and State

PHOTOGRAPHS

Section: <u>Historic Photographs</u> Page: <u>340</u>



WA_King County_Wallingford-Meridian_Streetcar_HD_0041.

4536 2nd Avenue NE, looking east.



WA_King County_Wallingford-Meridian_Streetcar_HD_0042. northeast.

NE 47th Street and 2nd Avenue NE looking

WALLINGFORD-MERIDIAN STREETCAR HISTORIC DISTRICT

KING COUNTY, WA
County and State

PHOTOGRAPHS

Section: <u>Historic Photographs</u> Page: <u>341</u>



 $WA_King\ County_Wallingford-Meridian_Streetcar_HD_0043.$ Place NE, looking northeast.

Intersection of NE 47th Street and Thackeray

WALLINGFORD-MERIDIAN STREETCAR HISTORIC DISTRICT



WALLINGFORD-MERIDIAN STREETCAR HISTORIC DISTRICT

KING COUNTY, WA
County and State

PHOTOGRAPHS

Section: <u>Historic Photographs</u> Page: <u>342</u>



WA_King County_Wallingford-Meridian_Streetcar_HD_0045.

4554 Latona Avenue NE, looking east.

WALLINGFORD-MERIDIAN STREETCAR HISTORIC DISTRICT



WALLINGFORD-MERIDIAN STREETCAR HISTORIC DISTRICT

KING COUNTY, WA
County and State

PHOTOGRAPHS

Section: <u>Historic Photographs</u> Page: <u>343</u>



WA_King County_Wallingford-Meridian_Streetcar_HD_0047.

4533 Latona Avenue NE, looking west.

WALLINGFORD-MERIDIAN STREETCAR HISTORIC DISTRICT



WALLINGFORD-MERIDIAN STREETCAR HISTORIC DISTRICT

KING COUNTY, WA
County and State

PHOTOGRAPHS

Section: <u>Historic Photographs</u> Page: <u>344</u>



WA_King County_Wallingford-Meridian_Streetcar_HD_0049.

4520 Latona Avenue NE, looking east.

WALLINGFORD-MERIDIAN STREETCAR HISTORIC DISTRICT



WALLINGFORD-MERIDIAN STREETCAR HISTORIC DISTRICT

KING COUNTY, WA County and State

PHOTOGRAPHS

Section: <u>Historic Photographs</u> Page: <u>345</u>



WA_King County_Wallingford-Meridian_Streetcar_HD_0051.

4703 4th Avenue NE, looking west.

WALLINGFORD-MERIDIAN STREETCAR HISTORIC DISTRICT

KING COUNTY, WA

County and State



WALLINGFORD-MERIDIAN STREETCAR HISTORIC DISTRICT

KING COUNTY, WA County and State

PHOTOGRAPHS

Section: <u>Historic Photographs</u> Page: <u>346</u>



 $WA_King\ County_Walling for d-Meridian_Street car_HD_0053.$

4740 4th Avenue NE, looking east.



WA_King County_Wallingford-Meridian_Streetcar_HD_0054. Street, looking southwest.

NPS Form 10-900 OMB No. 1024-0018


PHOTOGRAPHS

Section: <u>Historic Photographs</u> Page: <u>347</u>



WA_King County_Wallingford-Meridian_Streetcar_HD_0055. NE, looking southwest.

Intersection of NE 47th Street and 5th Avenue



WA_King County_Wallingford-Meridian_Streetcar_HD_0056.

Good Shepherd, looking southwest.

United States Department of the Interior National Park Service / National Register of Historic Places Registration Form

LAKE UNION - UNIVERSITY HILL ADDITIONS HISTORIC DISTRICT

Name of Property

KING COUNTY, WA

OMB No. 1024-0018

County and State	

Property Owner: (Complete this item at the request of the SHPO or FPO.)			
· · · · · · · · · · · · · · · · · · ·			
name Over 50 property owners.			
street & number	telephone		
city or town	state	zip code	

Paperwork Reduction Act Statement: This information is being collected for applications to the National Register of Historic Places to nominate properties for listing or determine eligibility for listing, to list properties, and to amend existing listings. Response to this request is required to obtain a benefit in accordance with the National Historic Preservation Act, as amended (16 U.S.C.460 et seq.).

Estimated Burden Statement: Public reporting burden for this form is estimated to average 18 hours per response including time for reviewing instructions, gathering and maintaining data, and completing and reviewing the form. Direct comments regarding this burden estimate or any aspect of this form to the Office of Planning and Performance Management. U.S. Dept. of the Interior, 1849 C. Street, NW, Washington, DC.